

2021 Annual Report





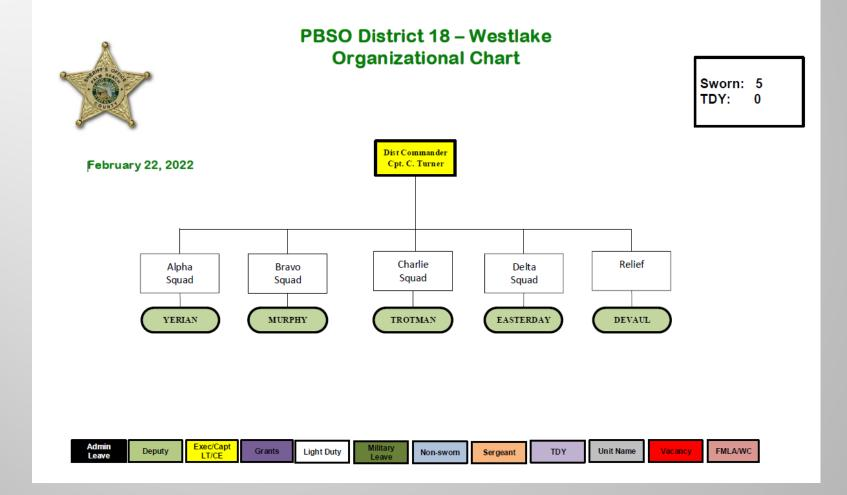
Palm Beach County Sheriff's Office District 18 - City of Westlake

Table of Contents

- 1. Cover Page
- 2. Table of Contents
- 3. Organizational Chart
- 4. Annual Numbers
- 5. Calls for Service
- 6. Person Crime
- 7. Property Crime Burglaries
- 8. Map of Burglaries
- 9. Property Crime Stolen Vehicles and Vehicle Recoveries
- 10. Map of Stolen Vehicles and Recoveries

- 11. Property Crime Theft and Vandalism
- 12. Map of Theft and Vandalism
- 13. Accidents
- 14. Traffic Citations, Warnings, and Stops
- 15. Arrests & NTAs
- 16. Community Service
- 17. Questions

Organizational Chart



Annual Numbers

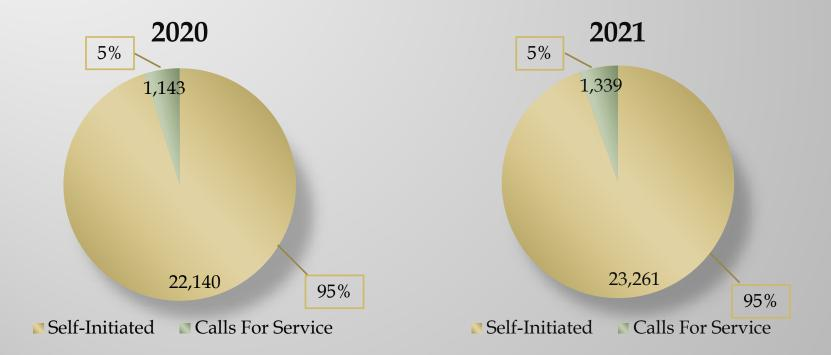
Data Source: Motorola P1

		Annual				
Crime		2020	2021		+/-	Percent Change
Person	Homicide	0	0	-	0	N/C
	Robbery	0	0	-	0	N/C
	Sexual Assault	2	1	•	-1	-50%
	Shooting	0	0	-	0	N/C
	Stabbing	0	0	-	0	N/C
Property	Burglary Business	0	0	-	0	N/C
	Burglary Construction	3	10		7	233%
	Burglary Residential	0	0	-	0	N/C
	Burglary Vehicle	0	0	-	0	N/C
	Larceny	6	4	•	-2	-33%
	Stolen Vehicle	3	1	•	-2	-67%
	Stolen Vehicle Recovery	0	0	-	0	N/C
	Vandalism	2	3	•	1	50%
Statistics	Arrests and NTAs	17	38		21	124%
	Traffic Crashes (3's & 4's)	43	53		10	23%
	Total CAD Incidents	23,283	24,600		1317	6%
	Traffic Stop (1050)	678	853		175	26%
	Business/Residence (1061)	21,462	22,408	٠	946	4%
	CAD Inc.(less 1050 & 1061)	1,143	1,339	•	196	17%
FIR	Total FIR's	116	144		28	24 %
	Gang FIR's	0	0		20	24 %
	Truant FIR's	0	0		0	N/C
		-	-		-	
	FIR's (Less truant & gang)	116	144	_	28	24 %

The information in this report is based on beats within the district. Miscellaneous incident Type codes: PPI, RED, REPO, RMS, TEST and WEL are excluded from the total CAD incidents. FIR data is collected from the FIR track application. This report is dynamic and subject to change.

Calls for Service Data Source: Motorola P1

Self-Initiated Calls equal the total number of traffic stops and business/residence checks. Calls for Service includes all other calls.





Data Source: Motorola P1

Person Crime





Burglaries



Map of Burglaries

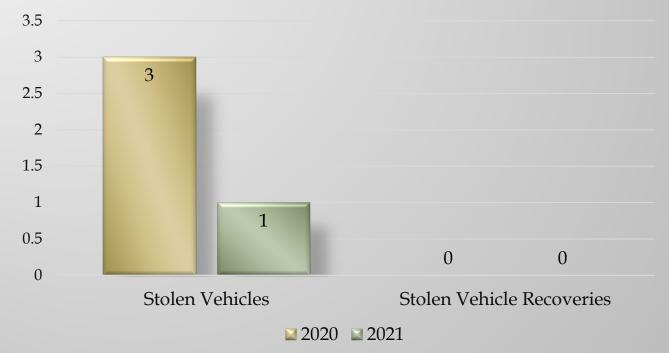
Data Source: Crimeview Dashboard



BURGLARY - ALL OTHER

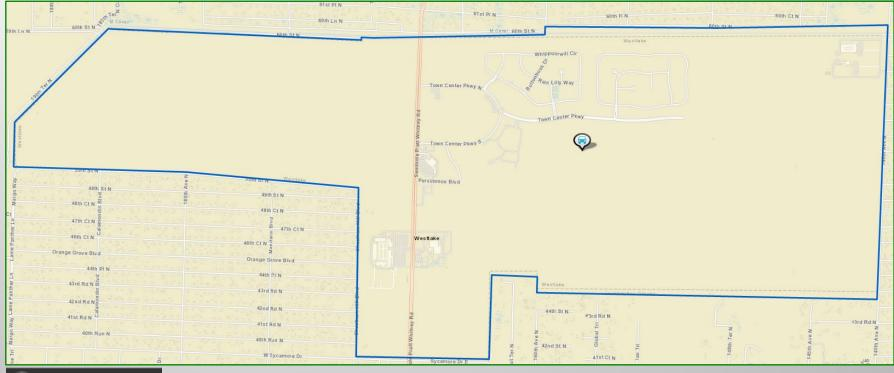


Stolen Vehicles and Recoveries



Map of Stolen Vehicles and Recoveries

Data Source: Crimeview Dashboard



MOTOR VEHICLE THEFT



Theft and Vandalism



≥ 2020 ≥ 2021

Map of Theft and Vandalism

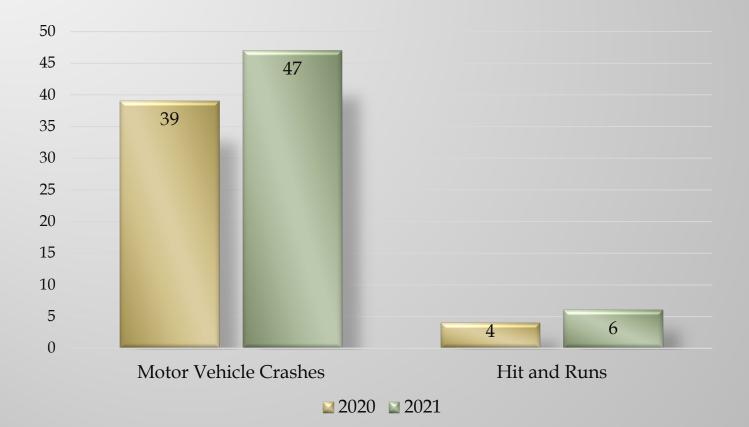
Data Source: Crimeview Dashboard





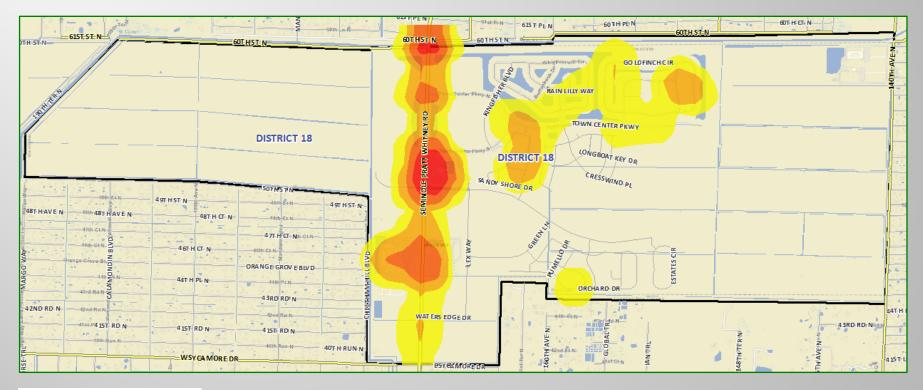


Data Source: Motorola P1



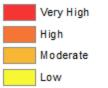
Map of Accidents

Data Source: Crimeview Desktop



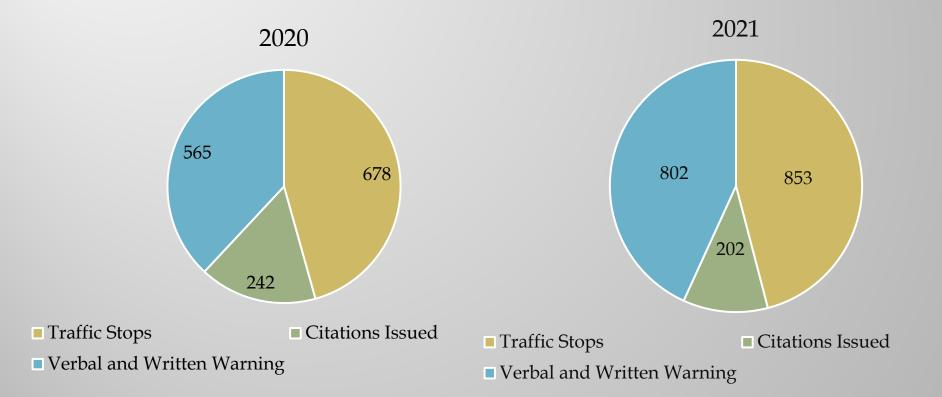
Hot Spot of

Concentration of Incidents



Traffic Citations, Warnings, and Stops

Data Source: Motorola P1

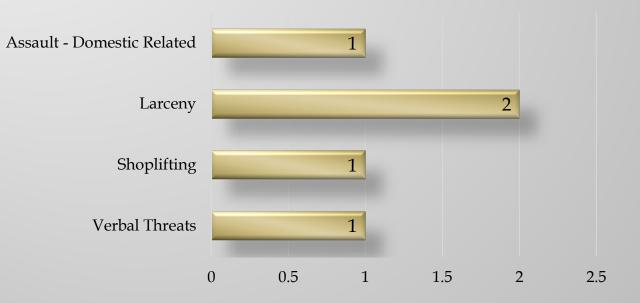




Data Source: PALMS

Arrest & NTA total: 30

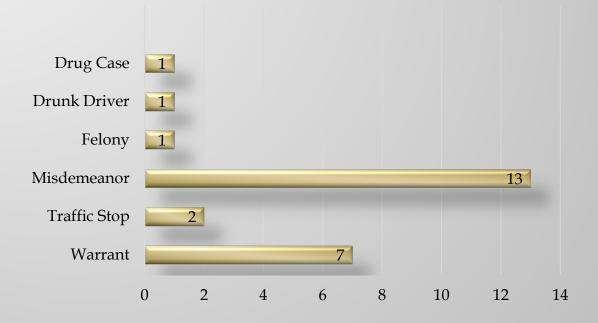
Person and Property Crime Arrests (5)





Data Source: PALMS

Miscellaneous Crime Arrests (25)







PowerPoint and research completed by: Criminal Intelligence Analyst Allison Frankiewicz Crime Analysis Unit