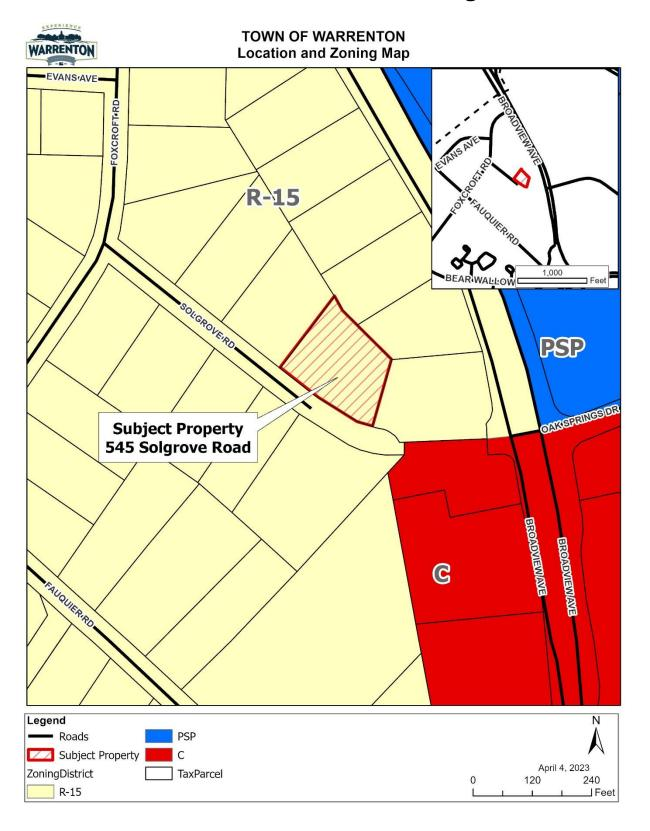
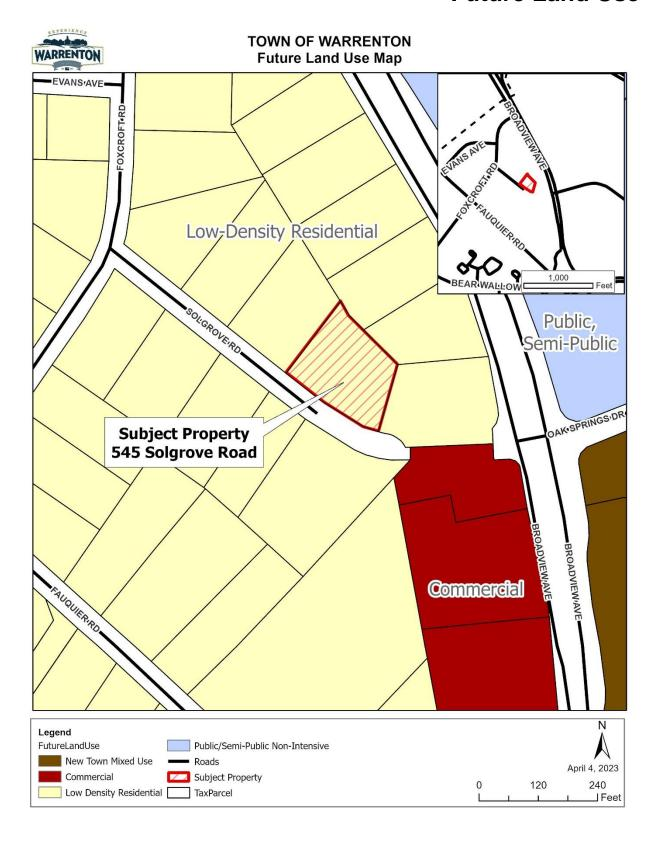
## **Zoning and Location**



#### **Future Land Use**



## **Existing Conditions**



#### **Comprehensive Plan**

# **Desired Outcome Map**

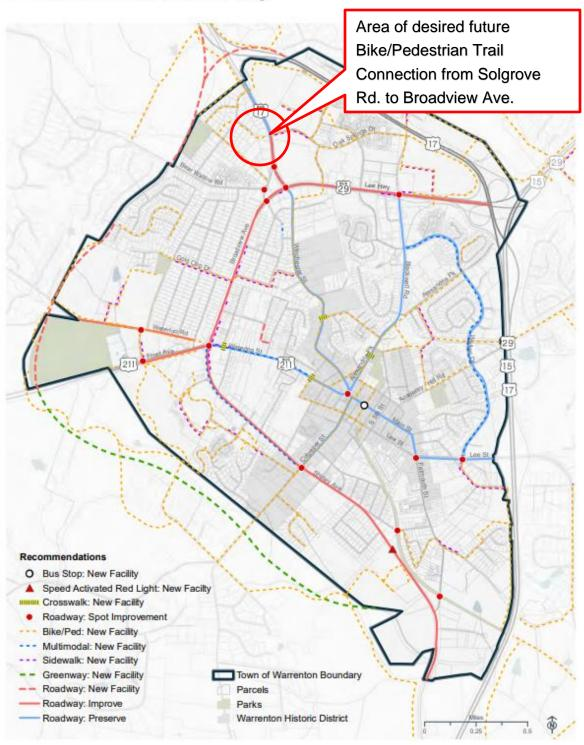


Figure 5-1: Town of Warrenton Transportation Plan map.