

1 SW Columbia Street, Ste 1600 Portland, OR 97204 Phn - (503)222-3651 (800)929-3651 Fax - (877)242-3513

#### PUBLIC RECORD REPORT FOR NEW SUBDIVISION OR LAND PARTITION

THIS REPORT IS ISSUED BY THE ABOVE-NAMED COMPANY ("THE COMPANY") FOR THE EXCLUSIVE USE OF:

Ken Allen Properties 16998 Greentree Ave Lake Oswego , OR 97034 Phone: Fax:

 Date Prepared
 : June 20, 2024

 Effective Date
 : 8:00 A.M on June 11, 2024

 Order No.
 : 7019-4177418

 Subdivision
 :

The information contained in this report is furnished by First American Title Insurance Company (the "Company") as an information service based on the records and indices maintained by the Company for the county identified below. This report is not title insurance, is not a preliminary title report for title insurance, and is not a commitment for title insurance. No examination has been made of the Company's records, other than as specifically set forth in this report. Liability for any loss arising from errors and/or omissions is limited to the lesser of the fee paid or the actual loss to the Customer, and the Company will have no greater liability by reason of this report. This report is subject to the Definitions, Conditions and Stipulations contained in it.

#### REPORT

A. The Land referred to in this report is located in the County of Washington, State of Oregon, and is described as follows:

As fully set forth on Exhibit "A" attached hereto and by this reference made a part hereof.

B. As of the Effective Date, the tax account and map references pertinent to the Land are as follows:

As fully set forth on Exhibit "A" attached hereto and by this reference made a part hereof.

C. As of the Effective Date and according to the Public Records, we find title to the land apparently vested in:

As fully set forth on Exhibit "B" attached hereto and by this reference made a part hereof

D. As of the Effective Date and according to the Public Records, the Land is subject to the following liens and encumbrances, which are not necessarily shown in the order of priority:

As fully set forth on Exhibit "C" attached hereto and by this reference made a part hereof.

#### EXHIBIT "A" (Land Description Map Tax and Account)

A portion of Document Number 2015-081254, located in the Southeast One-Quarter of Section 35, Township 2 South, Range 1 West, Willamette Meridian, City of Tualatin, Washington County, Oregon, and being more particularly described as follows:

Commencing at an iron pipe located at the Center One-Quarter corner of said Section 35; thence along the north line of the Southeast One-Quarter of said Section 35, South 88°38'39" East 294.08 feet to the northerly extension of the east line of Document Number 2023-028948, Washington County records; thence leaving said north line, along the northerly extension of said east line, South 01º34'14" West 17.00 feet to a line parallel with and 17.00 feet southerly of the north line of said Southeast One-quarter and the Point of Beginning; thence along said parallel line, South 88°38'39" East 85.03 feet to the west line of Document Number 2023-033824, Washington County records; thence along said west line, South 01°09'30" West 199.22 feet to an angle point; thence continuing along said west line, South 51°52'23" East 77.30 feet to the south line of said Deed; thence along said south line, South 88°57'06" East 109.43 feet to the southeast corner thereof; thence along the east line of said Deed, North 01°20'04" East 244.91 feet to a line parallel with and 17.00 feet southerly of the north line of said Southeast One-Ouarter; thence along said parallel line, South 88°38'39" East 346.88 feet; thence leaving said parallel line, South 01º21'21" West 47.35 feet; thence North 88º38'39" West 20.00 feet; thence South 01º34'46" West 500.25 feet; thence along a non-tangent curve to the right (with a radial bearing of North 37º18'52" West) with a Radius of 220.50 feet, a Central Angle of 12º20'05", an Arc Length of 47.47 feet, and a Chord of South 58°51'11" West 47.38 feet; thence South 65°01'13" West 162.89 feet; thence along a curve to the left with a Radius of 297.00 feet, a Central Angle of 25°33'33", an Arc Length of 132.49 feet, and a Chord of South 52°14'26" West 131.39 feet; thence along a reverse curve to the right with a Radius of 64.50 feet, a Central Angle of 44°21'28", an Arc Length of 49.94 feet, and a Chord of South 61°38'24" West 48.70 feet; thence along a reverse curve to the left with a Radius of 64.50 feet, a Central Angle of 22º47'30", an Arc Length of 25.66 feet, and a Chord of South 72º25'23" West 25.49 feet: thence along a reverse curve to the right with a Radius of 40.00 feet, a Central Angle of 58°15'43". an Arc Length of 40.67 feet, and a Chord of North 89°50'31" West 38.94 feet; thence along a reverse curve to the left with a Radius of 194.00 feet, a Central Angle of 36°57'36", an Arc Length of 125.14 feet, and a Chord of North 79°11'27" West 122.99 feet to a point of non-tangency; thence North 00°38'15" East 67.14 feet; thence North 88°41'18" West 219.01 feet; thence North 01°18'42" East 14.97 feet to the south line of Document Number 2021-097551, Washington County records; thence along said south line, South 88°41'18" East 150.03 feet to the southeast corner thereof; thence along the east line of said Deed, and the east line of Document Number 2022-035715 and 2023-028948, North 01°34'14" East 659.18 feet to the Point of Beginning.

Map No.: 2S135D000106 Tax Account No.: R560208

#### EXHIBIT "B" (Vesting)

Horizon Community Church, an Oregon nonprofit corporation

#### EXHIBIT "C" (Liens and Encumbrances)

- 1. City liens, if any, of the City of Tualatin.
- 2. Statutory powers and assessments of Clean Water Services.
- Easement, including terms and provisions contained therein: Recording Information: In Favor of: For: Affects: August 14, 1948 as <u>Volume 288, Page 14</u> The Pacific Telephone and Telegraph Company, a California corporation pole line and anchor and incidental purposes as described therein
- 4. Abutter's rights of ingress and egress to or from State Highway have been relinquished in the document recorded October 11, 1951 as Volume 325, Page 0577.
- Restrictive Covenant to Waive Remonstrance, pertaining to Customarily (commonly) Accepted Farm or Forestry Practices including the terms and provisions thereof Recorded: July 07, 2003 as Fee No. 2003 110030
- Easement, including terms and provisions contained therein: Recording Information: In Favor of: For: Affects: Affects:
  Line County and incidental purposes
  Line County and incidental purposes
- Restrictive Covenant to Waive Remonstrance, pertaining to Motor Vehicle Access including the terms and provisions thereof Recorded: July 09, 2003 as Fee No. 2003 111269
- 8. Deed of Trust and assignment of rents.
  Grantor/Trustor: Horizon Community Church, an Oregon nonprofit corporation
  Grantee/Beneficiary: Church Extension Plan, an Oregon nonprofit corporation
  Trustee: Ticor Title Insurance Company
  Amount: \$10,271,041.00
  Recorded: May 23, 2022
  Recording Information: Fee No. 2022 034444 (affects additional property)

**Note:** This Deed of Trust contains Line of Credit privileges. If the current balance owing on said obligation is to be paid in full in the forthcoming transaction, confirmation should be made that the beneficiary will issue a proper request for full reconveyance.

#### NOTE: Taxes for the year 2023-2024 PAID IN FULL

Tax Amount: Map No.: Property ID: Tax Code No.:

\$6,263.66 2S135D000106 R560208 (not segregated and covers additional property) 088.15

#### DEFINITIONS, CONDITIONS AND STIPULATIONS

- 1. **Definitions.** The following terms have the stated meaning when used in this report:
  - (a) "Customer": The person or persons named or shown as the addressee of this report.
  - (b) "Effective Date": The effective date stated in this report.
  - (c) "Land": The land specifically described in this report and improvements affixed thereto which by law constitute real property.
  - (d) "Public Records": Those records which by the laws of the state of Oregon impart constructive notice of matters relating to the Land.

#### 2. Liability of the Company.

- (a) THIS REPORT IS NOT AN INSURED PRODUCT OR SERVICE OR A REPRESENTATION OF THE CONDITION OF TITLE TO REAL PROPERTY. IT IS NOT AN ABSTRACT, LEGAL OPINION, OPINION OF TITLE, TITLE INSURANCE COMMITMENT OR PRELIMINARY REPORT, OR ANY FORM OF TITLE INSURANCE OR GUARANTY. THIS REPORT IS ISSUED EXCLUSIVELY FOR THE BENEFIT OF THE APPLICANT THEREFOR, AND MAY NOT BE USED OR RELIED UPON BY ANY OTHER PERSON. THIS REPORT MAY NOT BE REPRODUCED IN ANY MANNER WITHOUT FIRST AMERICAN'S PRIOR WRITTEN CONSENT. FIRST AMERICAN DOES NOT REPRESENT OR WARRANT THAT THE INFORMATION HEREIN IS COMPLETE OR FREE FROM ERROR, AND THE INFORMATION HEREIN IS PROVIDED WITHOUT ANY WARRANTIES OF ANY KIND, AS-IS, AND WITH ALL FAULTS. AS A MATERIAL PART OF THE CONSIDERATION GIVEN IN EXCHANGE FOR THE ISSUANCE OF THIS REPORT, RECIPIENT AGREES THAT FIRST AMERICAN'S SOLE LIABILITY FOR ANY LOSS OR DAMAGE CAUSED BY AN ERROR OR OMISSION DUE TO INACCURATE INFORMATION OR NEGLIGENCE IN PREPARING THIS REPORT SHALL BE LIMITED TO THE FEE CHARGED FOR THE REPORT. RECIPIENT ACCEPTS THIS REPORT WITH THIS LIMITATION AND AGREES THAT FIRST AMERICAN WOULD NOT HAVE ISSUED THIS REPORT BUT FOR THE LIMITATION OF LIABILITY DESCRIBED ABOVE. FIRST AMERICAN MAKES NO REPRESENTATION OR WARRANTY AS TO THE LEGALITY OR PROPRIETY OF RECIPIENT'S USE OF THE INFORMATION HEREIN.
- (b) No costs (including, without limitation attorney fees and other expenses) of defense, or prosecution of any action, is afforded to the Customer.
- (c) In any event, the Company assumes no liability for loss or damage by reason of the following:
  - (1) Taxes or assessments which are not shown as existing liens by the records of any taxing authority that levies taxes or assessments on real property or by the Public Records.
  - (2) Any facts, rights, interests or claims which are not shown by the Public Records but which could be ascertained by an inspection of the land or by making inquiry of persons in possession thereof.
  - (3) Easements, liens or encumbrances, or claims thereof, which are not shown by the Public Records.
  - (4) Discrepancies, encroachments, shortage in area, conflicts in boundary lines or any other facts which a survey would disclose.
  - (5) (i) Unpatented mining claims; (ii) reservations or exceptions in patents or in Acts authorizing the issuance thereof, (iii) water rights or claims or title to water.
  - (6) Any right, title, interest, estate or easement in land beyond the lines of the area specifically described or referred to in this report, or in abutting streets, roads, avenues, alleys, lanes, ways or waterways.
  - (7) Any law, ordinance or governmental regulation (including but not limited to building and zoning laws, ordinances or regulations) restricting, regulating, prohibiting or relating to (i) the occupancy, use or enjoyment on the land; (ii) the character, dimensions or location of any improvement now or hereafter erected on the land; (iii) a separation in ownership or a change in the dimensions or area of the land or any parcel of which the land is or was a part; or (iv) environmental protection, or the effect of any violation of these laws, ordinances or governmental regulations, except to the extent that a notice of the enforcement thereof or a notice of a defect, lien or encumbrance resulting from a violation or alleged violation affecting the land has been recorded in the Public Records at the effective date hereof.
  - (8) Any governmental police power not excluded by 2(d)(7) above, except to the extent that notice of the exercise thereof or a notice of a defect, lien or encumbrance resulting from a violation or alleged violation affecting the land has been recorded in the Public Records at the effective date hereof.
  - (9) Defects, liens, encumbrances, adverse claims or other matters created, suffered, assumed, agreed to or actually known by the Customer.
- 3. **Charge.** The charge for this report does not include supplemental reports, updates or other additional services of the Company.



First American Title Insurance Company 1 SW Columbia Street, Ste 1600 Portland, OR 97204

#### **Illegal Restrictive Covenants**

Please be advised that any provision contained in this document, or in a document that is attached, linked, or referenced in this document, that under applicable law illegally discriminates against a class of individuals based upon personal characteristics such as race, color, religion, sex, sexual orientation, gender identity, familial status, disability, national origin, or any other legally protected class, is illegal and unenforceable by law.



#### First American Title Insurance Company

1 SW Columbia Street, Ste 1600 Portland, OR 97204 Phone: (503)222-3651 / Fax: (877)242-3513

PR: NWEST

**Ofc:** 7019 (1011)

#### **Final Invoice**

То:	Ken Allen Properties 16998 Greentree Ave	Invoice No.: Date:	1011 - 7019176323 06/20/2024
	Lake Oswego, OR 97034	Our File No.: Title Officer: Escrow Officer:	7019-4177418 Dona Lane
		Customer ID:	AD9364988
RE:	Attention:Ken AllenYour Ref.:Property:23370 SW Boones Ferry Road, Tualatin, OR 97062	Liability Amounts	

**Buyers:** 

Sellers: Horizon Community Church

Description of Charge		<b>Invoice Amount</b>
Guarantee: Subdivision/Plat Certificate		\$275.00
	INVOICE TOTAL	\$275.00

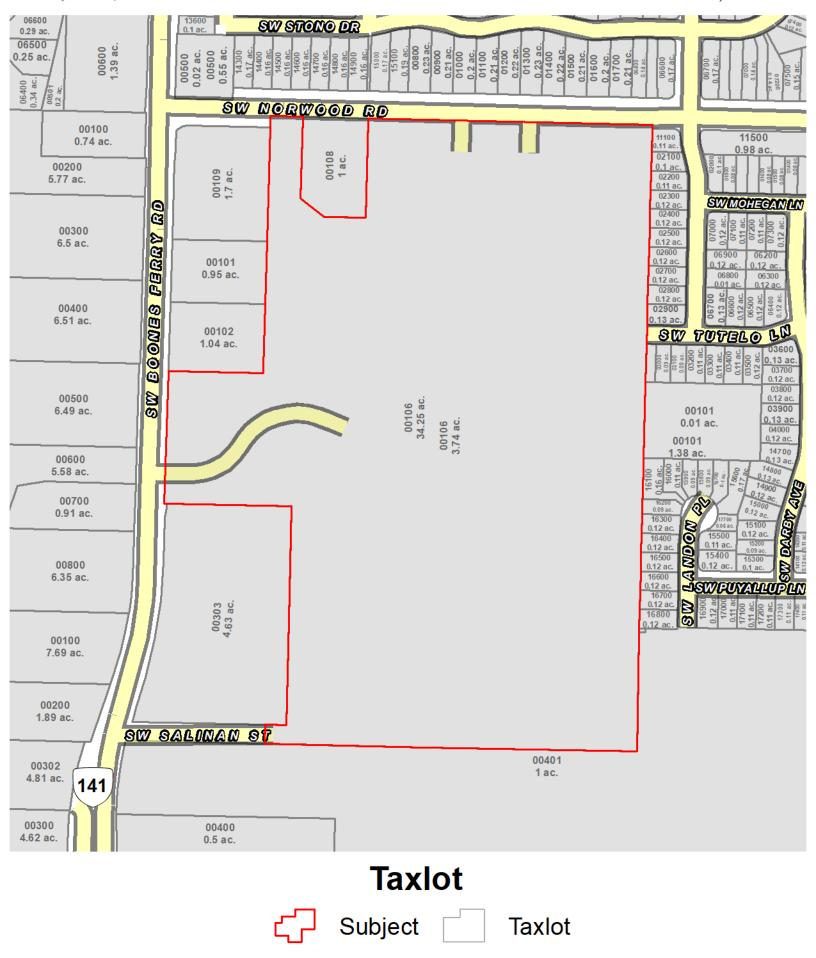
**Comments:** 

#### Thank you for your business!

To assure proper credit, please send a copy of this Invoice and Payment to: Attention: Accounts Receivable Department To pay electronically go to, https://firstam.us/paytitleinvoice, or mail check to PO Box 31001-2281 Pasadena, CA 91110-2281

2S135D0-00106 23370 SW Boones Ferry Rd Tualatin, OR 97062





6 / 2 0 / 2 0 2 4 DEst American Table Lowarese Company noises on expression implied warmanies respecting the Lefermation and assumes no responsibility for errors or omissions. FIRST AMERICAN, the Engle log, and Echological Test AMERICAN, the Engle log and test AMERICAN, the Engle log and Echological Test AMERICAN, the Engle log and test AMERICAN

#### Washington County, Oregon 2015-081254

09/25/2015 09:58:47 AM Stn=18 K GRUNEWALD \$40.00 \$11.00 \$5.00 \$20.00 \$76.00

I, Richard Hobernicht, Director of Assessment and Taxation and Ex-Officio County Clerk for Washington County, Oregon, do hereby certify that the within instrument of writing was received and recorded in the book of records of said county.

> Richard Hobernicht, Director of Assessment and Taxation, Ex-Officio

APN: 2S1328B00700

Statutory Quitclaim Deed

File No.: NCS-744201-STLO (LS) Date: 09/04/2015



After recording return to: First American Title Ins. Co. ATTN: Lisanne Schraer; 8182 Maryland Ave., Ste. 400 St. Louis, MO 63105

Until a change is requested all tax statements shall be sent to: Horizon Community Church 23370 SW Boones Ferry Rd. Tualatin, OR 97062

File No.: NCS-744201-STLO (LS) Date: September 04, 2015

 THIS SPAC	CE RESERVE	ED FOR REC	CORDER'S	USE	
				;	

D-DQ

#### STATUTORY QUITCLAIM DEED

Horizon Community Church, an Oregon nonprofit corporation who acquired title as Grace Community Church of the Assemblies of God, Inc., an Oregon non-profit corporation, Grantor, releases and quitclaims to Horizon Community Church, an Oregon nonprofit corporation, all rights and interest in and to the following described real property:

LEGAL DESCRIPTION: Real property in the County of Washington, State of Oregon, described as follows:

See Exhibit "A" attached hereto and made part hereof.

The true consideration for this conveyance is \$0.00. (Here comply with requirements of ORS 93.030)

Statutory Quitclaim Deed - continued File No.: NCS-744201-STLO (LS)

BEFORE SIGNING OR ACCEPTING THIS INSTRUMENT, THE PERSON TRANSFERRING FEE TITLE SHOULD INQUIRE ABOUT THE PERSON'S RIGHTS, IF ANY, UNDER ORS 195.300, 195.301 AND 195.305 TO 195.336 AND SECTIONS 5 TO 11, CHAPTER 424, OREGON LAWS 2007, SECTIONS 2 TO 9 AND 17, CHAPTER 855, OREGON LAWS 2009, AND SECTIONS 2 TO 7, CHAPTER 8, OREGON LAWS 2010. THIS INSTRUMENT DOES NOT ALLOW USE OF THE PROPERTY DESCRIBED IN THIS INSTRUMENT IN VIOLATION OF APPLICABLE LAND USE LAWS AND REGULATIONS. BEFORE SIGNING OR ACCEPTING THIS INSTRUMENT, THE PERSON ACQUIRING FEE TITLE TO THE PROPERTY SHOULD CHECK WITH THE APPROPRIATE CITY OR COUNTY PLANNING DEPARTMENT TO VERIFY THAT THE UNIT OF LAND BEING TRANSFERRED IS A LAWFULLY ESTABLISHED LOT OR PARCEL, AS DEFINED IN ORS 92.010 OR 215.010, TO VERIFY THE APPROVED USES OF THE LOT OR PARCEL, TO DETERMINE ANY LIMITS ON LAWSUITS AGAINST FARMING OR FOREST PRACTICES, AS DEFINED IN ORS 30.930, AND TO INQUIRE ABOUT THE RIGHTS OF NEIGHBORING PROPERTY OWNERS, IF ANY, UNDER ORS 195.300, 195.301 AND 195.305 TO 195.336 AND SECTIONS 5 TO 11, CHAPTER 424, OREGON LAWS 2007, SECTIONS 2 TO 9 AND 17, CHAPTER 855, OREGON LAWS 2009, AND SECTIONS 2 TO 7, CHAPTER 8, OREGON LAWS 2010.

Dated this 24 day of September, 2015.

Horizon Community Church, an Oregon nonprofit corporation who acquired title as Grace Community Church of the Assemblies of God, Inc., an Oregon non-profit corporation

By: sell. Senior Pastor Stan Rus By:

William Stine, Secretary-Treasurer

STATE OF Oregon, ) Ulikanus ) County of Washington )

This instrument was addrowledged before me on this \_\_\_\_\_\_ day of \_\_\_\_\_\_\_, 2015 by Stan Russell and William Stine, the Senior Pastor and Secretary-Treasurer respectively for Horizon Community Church, an Oregon nonprofit Corporation, FKA Grace Community Church of the Assemblies of God, Inc., an Oregon non-profit corporation on behalf of said corporation.

arse

Notary Public for Oregon My commission expires:



Page 2 of 8

Statutory Quitclaim Deed - continued File No.: NCS-744201-STLO (LS)

Exhibit "A"

PARCEL I:

TRACT 1:

A TRACT OF LAND LYING IN THE SOUTHEAST ONE-QUARTER OF SECTION 35, TOWNSHIP 2 SOUTH, RANGE 1 WEST OF THE WILLAMETTE MERIDIAN, IN THE COUNTY OF WASHINGTON AND STATE OF OREGON, DESCRIBED AS FOLLOWS:

BEGINNING AT THE NORTHEAST CORNER OF THE SOUTHWEST ONE-QUARTER OF THE SOUTHEAST ONE-QUARTER OF SAID SECTION 35;

THENCE EAST 676.0 FEET TO A POINT ON THE WESTERLY RIGHT OF WAY LINE OF THE R.H. BALDOCK FREEWAY:

THENCE SOUTHERLY ALONG SAID WESTERLY RIGHT OF WAY LINE 675.0 FEET TO A POINT ON THE NORTHERLY LINE OF LOT 4, TUALATIN ORCHARD TRACT [PLAT BOOK 6, PAGE 0022], WASHINGTON COUNTY, OREGON; THENCE WESTERLY ALONG SAID NORTHERLY LINE AND ITS EXTENSION THEREOF 490.0 FEET TO THE SOUTHEAST CORNER OF PARCEL I AS DESCRIBED IN DEED TO JAMES KING & CO., AN OREGON CORPORATION, RECORDED APRIL 25, 1975 IN BOOK 1020, PAGE 0386, DEED RECORDS OF WASHINGTON COUNTY, OREGON:

THENCE NORTH 0° 14' EAST 330.0 FEET TO THE NORTHEAST CORNER OF SAID KING TRACT; THENCE SOUTH 89° 53' 45" WEST ALONG THE NORTHERLY LINE OF SAID KING TRACT 1380.12 FEET TO A POINT ON THE EASTERLY RIGHT OF WAY LINE OF STATE HIGHWAY 217 (SW BOONES FERRY ROAD);

THENCE NORTHERLY ALONG THE EASTERLY RIGHT OF WAY LINE TO A POINT ON THE SOUTH LINE OF THAT TRACT OF LAND CONVEYED TO KENNETH L. FURROW, ET UX, RECORDED MARCH 25, 1970 IN BOOK 774, PAGE 0864, DEED RECORDS OF WASHINGTON COUNTY, OREGON;

THENCE EAST 1280 FEET TO A POINT ON THE WEST LINE OF THAT TRACT OF LAND CONVEYED TO THE CITY OF TUALATIN, RECORDED JULY 12, 1971 IN BOOK 825, PAGE 0873, DEED RECORDS OF WASHINGTON COUNTY, OREGON (SAID POINT BEING 16.5 FEET SOUTH OF THE NORTHWEST CORNER OF SAID CITY OF TUALATIN TRACT);

THENCE SOUTH ALONG SAID WEST LINE EXTENDED 660.0 FEET; THENCE EAST 16.5 FEET;

THENCE NORTH 16.5 FEET TO THE POINT OF BEGINNING.

SAVE AND EXCEPT PARCELS A, B, C, & D AS FOLLOWS:

PARCEL A:

BEGINNING AT A POINT WHICH IS 295 FEET NORTH OF THE SOUTHWEST CORNER OF THE NORTHWEST ONE-QUARTER OF THE SOUTHEAST ONE-QUARTER OF SECTION 35, TOWNSHIP 2 SOUTH, RANGE 1 WEST OF THE WILLAMETTE MERIDIAN, IN THE COUNTY OF WASHINGTON AND STATE OF OREGON; THENCE EAST 380 FEET TO A POINT; THENCE SOUTH 575 FEET TO A POINT; THENCE WEST TO A POINT IN THE CENTER OF SOUTHWEST BOONES FERRY ROAD (STATE HIGHWAY NO. 217);

Page 3 of 8

Statutory Quitclaim Deed - continued File No.: NCS-744201-STLO (LS)

ز

#### THENCE IN A NORTHERLY DIRECTION ALONG THE CENTER LINE OF SOUTHWEST BOONES FERRY ROAD TO THE POINT OF BEGINNING.

PARCEL B:

BEGINNING AT A POINT WHICH IS 295 FEET NORTH OF THE SOUTHWEST CORNER OF THE NORTHWEST ONE-QUARTER OF THE SOUTHEAST ONE-QUARTER OF SECTION 35, TOWNSHIP 2 SOUTH, RANGE 1 WEST OF THE WILLAMETTE MERIDIAN, IN THE COUNTY OF WASHINGTON AND STATE OF OREGON;

THENCE EAST 740 FEET TO A POINT;

THENCE SOUTH 625 FEET TO THE TRUE POINT OF BEGINNING;

THENCE NORTH 625 FEET TO A POINT;

THENCE WEST 360 FEET TO A POINT;

THENCE SOUTH 575 FEET TO A POINT;

THENCE WEST TO A POINT IN THE CENTER OF SOUTHWEST BOONES FERRY ROAD (STATE HIGHWAY NO. 217);

THENCE IN A SOUTHERLY DIRECTION TO THE NORTHWEST CORNER OF THAT CERTAIN TRACT OF LAND CONVEYED TO GEORGE H. ANDREWS BY BARGAIN AND SALE DEED, RECORDED APRIL 25, 1975 IN BOOK 1020, PAGE 0383, RECORDS OF WASHINGTON COUNTY, OREGON;

THENCE EAST ALONG THE NORTH LINE OF THE SAID ANDREWS TRACT TO THE POINT OF BEGINNING.

PARCEL C:

A PORTION OF PARCEL I OF THOSE CERTAIN TRACTS OF LAND IN THE SOUTHEAST ONE-QUARTER OF SECTION 35, TOWNSHIP 2 SOUTH, RANGE 1 WEST OF THE WILLAMETTE MERIDIAN, IN THE COUNTY OF WASHINGTON AND STATE OF OREGON, CONVEYED TO GRACE COMMUNITY CHURCH OF THE ASSEMBLIES OF GOD, INC., BY DEED RECORDED JUNE 12, 2001 AS FEE NO. 2001 055727, WASHINGTON COUNTY, OREGON, DEED RECORDS, SAID PORTION BEING MORE PARTICULARLY DESCRIBED AS FOLLOWS:

BEGINNING AT A POINT ON THE SOUTH LINE OF PARCEL II, SAID DOCUMENT RECORDED JUNE 12, 2001 AS FEE NO. 2001 055727, WHICH POINT BEARS NORTH 89° 38' 45" EAST 284.71 FEET FROM THE SOUTHWEST CORNER THEREOF, AND RUNNING THENCE ALONG SAID SOUTH LINE TO THE SOUTHEAST CORNER OF SAID PARCEL II, NORTH 89° 38' 45" EAST 465.03 FEET; THENCE SOUTH 00° 09' 07" EAST 972.37 FEET TO A POINT ON THE NORTH LINE OF THAT CERTAIN TRACT OF LAND CONVEYED TO GRACE COMMUNITY CHURCH BY DEED RECORDED JANUARY 11, 2002 AS FEE NO. 2002 004397, SAID DEED RECORDS; THENCE SOUTH 89° 36' 05" WEST ALONG SAID NORTH LINE, 281.60 FEET; THENCE NORTH 00° 00' 00" EAST 452.22 FEET; THENCE NORTH 60° 00' 00" WEST 212.13 FEET; THENCE NORTH 60° 00' 00" WEST 212.13 FEET; THENCE NORTH 00° 05' 57" WEST 98.50 FEET; THENCE NORTH 30° 00' 00" EAST 121.00 FEET; THENCE NORTH 30° 00' 00" EAST 101.39 FEET;

THENCE NORTH 30° 00' 00" WEST 125.27 FEET TO THE POINT OF BEGINNING.

PARCEL D:

Page 4 of 8

Statutory Quitclaim Deed - continued File No.: NCS-744201-STLO (LS)

A PORTION OF PARCEL I OF THOSE CERTAIN TRACTS OF LAND IN THE SOUTHEAST ONE-QUARTER OF SECTION 35, TOWNSHIP 2 SOUTH, RANGE 1 WEST OF THE WILLAMETTE MERIDIAN, IN THE COUNTY OF WASHINGTON AND STATE OF OREGON, CONVEYED TO GRACE COMMUNITY CHURCH OF THE ASSEMBLIES OF GOD, INC., BY DEED RECORDED JUNE 12, 2001 AS FEE NO. 2001 055727, WASHINGTON COUNTY, OREGON, DEED RECORDS, SAID PORTION BEING MORE PARTICULARLY DESCRIBED AS FOLLOWS:

BEGINNING AT THE SOUTHEAST CORNER OF THAT CERTAIN TRACT OF LAND CONVEYED TO GRACE COMMUNITY CHURCH BY DEED RECORDED JANUARY 11, 2002 AS FEE NO. 2002 004397, SAID DEED RECORDS, AND RUNNING THENCE ALONG THE BOUNDARY OF SAID PARCEL I, NORTH 89° 34' 49" EAST 485.62 FEET, NORTH 15° 44' 54" EAST 690.21 FEET, SOUTH 89° 35' 49" WEST 674.70 FEET, SOUTH 08° 09' 07" EAST 36.50 FEET, AND SOUTH 69° 38' 49" WEST 16.50 FEET;

THENCE SOUTH 00° 09' 07" EAST 313.47 FEET TO A POINT ON THE NORTH LINE OF SAID DOCUMENT RECORDED JANUARY 11, 2002 AS FEE NO. 2002 004397;

THENCE ALONG THE BOUNDARY THEREOF, NORTH 89° 36' 05" EAST 16.50 FEET AND SOUTH 00° 08' 37" EAST 313.16 FEET TO THE POINT OF BEGINNING.

THE LEGAL DESCRIPTION WAS CREATED PRIOR TO JANUARY 01, 2008.

TRACT 2:

BEGINNING AT A POINT ON THE NORTH LINE OF THE SOUTHEAST ONE-QUARTER OF SECTION 35, TOWNSHIP 2 SOUTH, RANGE 1 WEST OF THE WILLAMETTE MERIDIAN, IN THE COUNTY OF WASHINGTON AND STATE OF OREGON, EAST 551 FEET FROM THE CENTER OF SAID SECTION 35;

THENCE EAST ALONG THE ONE-QUARTER SECTION LINE 752.5 FEET;

THENCE SOUTH PARALLEL TO THE WEST LINE OF SAID SOUTHEAST ONE-QUARTER 676.5 FEET TO A POINT;

THENCE WEST PARALLEL TO THE NORTH LINE OF SAID SOUTHEAST ONE-QUARTER 752.5 FEET TO A POINT;

THENCE NORTH PARALLEL WITH THE WEST LINE OF SAID SOUTHEAST ONE-QUARTER 676.5 FEET TO THE POINT OF BEGINNING.

TOGETHER WITH A PORTION OF PARCEL I OF THOSE CERTAIN TRACTS OF LAND IN THE SOUTHEAST ONE-QUARTER OF SECTION 35, TOWNSHIP 2 SOUTH, RANGE 1 WEST OF THE WILLAMETTE MERIDIAN, IN THE COUNTY OF WASHINGTON AND STATE OF OREGON, CONVEYED TO GRACE COMMUNITY CHURCH OF THE ASSEMBLIES OF GOD, INC., BY DEED RECORDED JUNE 12, 2001 AS FEE NO. 2001 055727, WASHINGTON COUNTY, OREGON, DEED RECORDS, SAID PORTION BEING MORE PARTICULARLY DESCRIBED AS FOLLOWS:

BEGINNING AT A POINT ON THE SOUTH LINE OF PARCEL II, SAID DOCUMENT RECORDED JUNE 12, 2001 AS FEE NO. 2001 055727, WHICH POINT BEARS NORTH 89° 38' 45" EAST 284.71 FEET FROM THE SOUTHWEST CORNER THEREOF, AND RUNNING THENCE ALONG SAID SOUTH LINE TO THE SOUTHEAST CORNER OF SAID PARCEL II, NORTH 89° 38' 45" EAST 465.03 FEET;

THENCE SOUTH 00° 09' 07" EAST 972.37 FEET TO A POINT ON THE NORTH LINE OF THAT CERTAIN TRACT OF LAND CONVEYED TO GRACE COMMUNITY CHURCH BY DEED RECORDED APN: 25132BB00700

Statutory Quitclaim Deed - continued File No.: NCS-744201-STLO (LS)

JANUARY 11, 2002 AS FEE NO. 2002 004397, SAID DEED RECORDS; THENCE SOUTH 89° 36' 05" WEST ALONG SAID NORTH LINE, 281.60 FEET; THENCE NORTH 00° 00' 00" EAST 452.22 FEET; THENCE NORTH 60° 00' 00" WEST 212.13 FEET; THENCE NORTH 00° 05' 57" WEST 98.50 FEET; THENCE NORTH 30° 00' 00" EAST 121.00 FEET; THENCE NORTH 30° 00' 00" EAST 101.39 FEET; THENCE NORTH 30° 00' 00" WEST 125.27 FEET TO THE POINT OF BEGINNING.

THE LEGAL DESCRIPTION WAS CREATED PRIOR TO JANUARY 01, 2008.

#### TRACT 3:

BEGINNING AT A POINT WHICH IS 295 FEET NORTH OF THE SOUTHWEST CORNER OF THE NORTHWEST QUARTER OF THE SOUTHEAST QUARTER OF SECTION 35, TOWNSHIP 2 SOUTH, RANGE 1 WEST, OF THE WILLAMETTE MERIDIAN, IN THE COUNTY OF WASHINGTON AND STATE OF OREGON;

THENCE EAST 740 FEET TO A POINT;

THENCE SOUTH 625 FEET TO THE TRUE POINT OF BEGINNING;

THENCE NORTH 625 FEET TO A POINT;

THENCE WEST 360 FEET TO A POINT;

THENCE SOUTH 575 FEET TO A POINT;

THENCE WEST TO A POINT IN THE CENTER OF SOUTHWEST BOONES FERRY ROAD (STATE HIGHWAY NO. 217);

THENCE IN A SOUTHERLY DIRECTION TO THE NORTHWEST CORNER OF THAT CERTAIN TRACT OF LAND CONVEYED TO GEORGE H. ANDREWS BY BARGAIN AND SALE DEED, RECORDED APRIL 25, 1975, IN BOOK 1020, PAGE 0383, RECORDS OF WASHINGTON COUNTY, OREGON; THENCE EAST ALONG THE NORTH LINE OF THE SAID ANDREWS TRACT TO THE POINT OF BEGINNING.

THE LEGAL DESCRIPTION WAS CREATED PRIOR TO JANUARY 01, 2008.

TRACT 4:

A TRACT OF LAND IN THE SOUTHEAST ONE-QUARTER OF SECTION 35, TOWNSHIP 2 SOUTH, RANGE 1 WEST OF THE WILLAMETTE MERIDIAN, IN THE COUNTY OF WASHINGTON AND STATE OF OREGON, BEING MORE PARTICULARLY DESCRIBED AS FOLLOWS:

BEGINNING AT A POINT ON THE NORTH LINE OF THE SOUTHEAST ONE-QUARTER OF SECTION 35, TOWNSHIP 2 SOUTH, RANGE 1 WEST OF THE WILLAMETTE MERIDIAN, IN THE COUNTY OF WASHINGTON AND STATE OF OREGON, 294 FEET EAST OF AN IRON BAR MARKING THE CENTER OF SAID SECTION;

THENCE EAST ALONG SAID NORTH LINE, 257 FEET TO A POINT;

THENCE SOUTH PARALLEL TO THE WEST LINE OF THE SOUTHEAST ONE-QUARTER OF SAID SECTION 35, A DISTANCE OF 660 FEET TO A POINT;

THENCE WEST PARALLEL TO THE NORTH LINE OF SAID SOUTHEAST ONE-QUARTER OF SECTION 35, A DISTANCE OF 257 FEET;

THENCE NORTH PARALLEL TO THE WEST LINE OF SAID SOUTHEAST ONE-QUARTER 660 FEET TO THE POINT OF BEGINNING.

Page 6 of 8

APN: 2S132BB00700

Statutory Quitclaim Deed • continued File No.: NCS-744201-STLO (LS)

ALSO, THAT PORTION OF THOSE CERTAIN LANDS DESCRIBED OF RECORD IN BOOK 731, PAGE 0454, LYING SOUTH OF, ALONG AND WITHIN 16-1/2 FEET OF THE SOUTH BOUNDARY OF THE TRACT ABOVE DESCRIBED.

**EXCEPTING THEREFROM THE FOLLOWING:** 

A TRACT OF LAND IN THE SOUTHEAST ONE-QUARTER OF SECTION 35, TOWNSHIP 2 SOUTH, RANGE 1 WEST OF THE WILLAMETTE MERIDIAN, IN THE COUNTY OF WASHINGTON AND STATE OF OREGON, BEING MORE PARTICULARLY DESCRIBED AS FOLLOWS:

BEGINNING AT A 5/8 INCH ROD AND CAP ON THE CENTER LINE OF SECTION 35, TOWNSHIP 2 SOUTH, RANGE 1 WEST OF THE WILLAMETTE MERIDIAN, IN THE COUNTY OF WASHINGTON AND STATE OF OREGON, SITUATED NORTH 89°41'41" EAST, 379.00 FEET FROM THE MONUMENT MARKING THE CENTER OF SAID SECTION 35; THENCE NORTH 89° 41' 41" EAST, 172.00 FEET TO A 5/8 INCH ROD AND CAP; THENCE SOUTH 0° 05' 16" EAST, 262.00 FEET PARALLEL WITH THE WEST LINE OF THE SOUTHEAST ONE-QUARTER OF SAID SECTION 35 TO A 5/8 INCH ROD AND CAP; THENCE SOUTH 89° 41' 41" WEST, 110.00 FEET TO A 5/8 INCH ROD AND CAP; THENCE SOUTH 89° 41' 41" WEST, 110.00 FEET TO A 5/8 INCH ROD AND CAP; THENCE NORTH 53° 03' 41" WEST, 77.67 FEET TO A 5/8 INCH ROD AND CAP; THENCE NORTH 0° 05' 16" WEST 215.00 FEET TO THE POINT OF BEGINNING.

ALSO EXCEPTING THEREFROM THAT CERTAIN PARCEL OF LAND DESCRIBED IN DEED TO WILLIAM GORDON MOORE RECORDED AUGUST 03, 1972 IN BOOK 880, PAGE 0735, RECORDS OF WASHINGTON COUNTY, OREGON.

THE LEGAL DESCRIPTION WAS CREATED PRIOR TO JANUARY 01, 2008.

PARCEL II:

A TRACT OF LAND LOCATED IN THE NORTHEAST ONE-QUARTER OF SECTION 25, TOWNSHIP 2 SOUTH, RANGE 1 WEST OF THE WILLAMETTE MERIDIAN, IN THE CITY OF TUALATIN, COUNTY OF WASHINGTON, AND STATE OF OREGON, BEING MORE PARTICULARLY DESCRIBED AS FOLLOWS:

BEGINNING AT A 2-INCH IRON PIPE ON THE WEST LINE OF THE NORTHEAST ONE-QUARTER OF SAID SECTION MARKING THE NORTHWEST CORNER OF LOT 105, SANDHURST NO. 2 [PLAT BOOK 47, PAGE 0032], A PLAT OF RECORD;

THENCE ALONG SAID ONE-QUARTER SECTION LINE NORTH 0° 09' 28" EAST, 230.00 TO THE TRUE POINT OF BEGINNING;

THENCE CONTINUING ALONG SAID LINE, NORTH 0° 09' 28" EAST, 661.34 FEET TO THE SOUTH RIGHT OF WAY LINE OF SOUTHWEST SAGERT STREET (COUNTY ROAD NO. 2430) AS WIDENED FOR THE SAGERT STREET OVERPASS CROSSING THE O.D.O.T. I-S HIGHWAY; THENCE ALONG SAID LINE, NORTH 83° 07' 49" EAST 443.75 FEET;

THENCE NORTH 89° 38' 02" EAST, 153.21 FEET TO A POINT ON THE WESTERLY RIGHT OF WAY LINE OF SOUTHWEST 72ND AVENUE AS PLATTED PER SAID SANDHURST NO. 2 [PLAT BOOK 47, PAGE 0032];

THENCE ALONG SAID LINE, SOUTH, A DISTANCE OF 210.00 FEET; THENCE LEAVING SAID LINE, WEST A DISTANCE OF 175.72 FEET;

Page 7 of 8

Page 8 of 8

THENCE SOUTH 63° 11' 36" WEST, 410.80 FEET TO THE POINT OF BEGINNING. THE LEGAL DESCRIPTION WAS CREATED PRIOR TO JANUARY 01, 2008.

THENCE SOUTH 57° 21' 18" WEST, 58.58 FEET; THENCE SOUTH 25° 27' 48" WEST, 81.30 FEET; THENCE SOUTH 4° 00' 00" EAST, 100.00 FEET; THENCE SOUTH 21° 45' 18" EAST, 65.00 FEET; THENCE SOUTH A DISTANCE OF 55.00 FEET;

APN: 251328800700

Statutory Quitclaim Deed - continued File No.: NCS-744201-STLO (LS)



#### **Neighborhood / Developer Meeting**

April 1, 2024

#### RE: 9300 SW Norwood Road Tualatin OR 97062 Proposed: Rezone from Institutional to RML (Medium Low Density Residential) with Comprehensive Plan Map Amendment and Subdivision for Residential Housing with Architectural Review

Dear Property Owner/Resident:

Westlake Consultants, Inc. is representing Norwood Horizon Holdings for the property located at 9300 SW Norwood Road, Tualatin, OR 97062. The site is approximately 9.3 acres in size and includes Tax Lot 108 (1 acre) and a portion of Tax Lot 106 (8.3 acres), both on Tax Map 2S135D – see maps provided on the reverse side of this letter – and visit our project website:

#### We're Listening | SW Norwood Rd NORWOODHOUSING.COM

As per the series of community meetings we have held since last August discussing this site, we will be applying for formal land use approvals (i) rezoning from Institutional to Medium Low Density Residential (RML), including a comprehensive plan map amendment, (ii) subdividing the site for residential homes, and (iii) architectural review of the proposed housing. Prior to applying to the City of Tualatin, we would like to take the opportunity to discuss the proposal in more detail with you.

You are invited to attend an in-person meeting:

#### Wednesday April 17<sup>th</sup>, 2024 7:00 p.m. In the Community Room at Marquis Tualatin 19805 SW Boones Ferry Road Tualatin, OR 97062

The purpose of this meeting is to provide a forum for the Applicant and surrounding Property Owners/Residents to review the proposal and to identify issues so that they can be considered before formal land use applications are submitted to the City. This meeting gives you the opportunity to share with us any special information you know about the property involved. We will attempt to answer questions which may be relevant to our project.

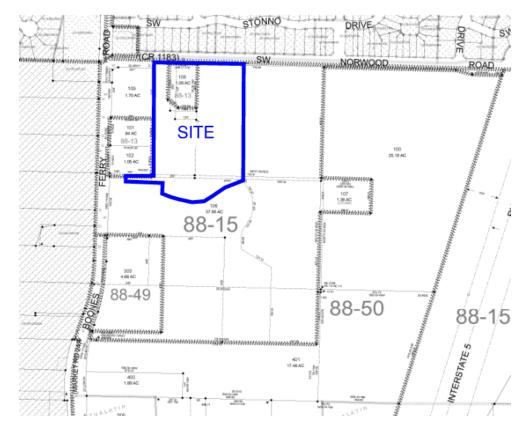
Please note this meeting will be an informational meeting on preliminary development plans. These plans may be altered prior to submittal of the applications to the City of Tualatin.

We look forward to more specifically discussing the proposal with you. Contact me at 503-684-0652 or <u>ksandblast@westlakeconsultants.com</u> if you have questions.

Sincerely,

Kenneth Sandblast, AICP Director of Planning

#### SITE LOCATION MAP



SITE ZONING MAP



2S135BD10200 ZHANG SHANE XUE YUAN & ZHANG YUAN	22604 SW 96TH DR	TUALATIN	OR	97062
2S135AC12300 ZACHER BRIAN M & ZACHER MICHAELA F	9325 SW QUINAULT LN	TUALATIN	OR	97062
2S135AC05900 YOUNG DOUGLAS A & YOUNG TERESA S	987 SOLANA CT	MOUNTAIN VIEW	CA	94040
2S135AC02200 YEE DONALD M & YEE PAMELA E	9105 SW STONO DR	TUALATIN	OR	97062
2S135AD04500 YARNELL AARON	22620 SW 87TH PL	TUALATIN	OR	97062
2S135AD04500 WORKMAN STEPHEN G & WORKMAN MARY B	8810 SW STONO DR	TUALATIN	OR	97062
2S135AD09800 WOOLSEY RANDY M & WOOLSEY DONNA J	8775 SW STONO DR	TUALATIN	OR	97062
2S135AC15700 WOODRUFF VIRGINIA C	22740 SW 93RD TER	TUALATIN	OR	97062
2S135AC16600 WONG JONATHAN D & WONG BETH J	9345 SW STONO DR	TUALATIN	OR	97062
2S135AD14900 WISER BRIAN R & LIRA MARIA ALEJANDRA	22845 SW 89TH PL	TUALATIN	OR	97062
2S135BC00400 WISER THOMAS WAYNE & WISER DIANE MARIE	22750 SW MIAMI DR	TUALATIN	OR	97062
2S135BD01900 WISE ROBERT C & WISE SUSAN M	9875 SW LUMBEE LN	TUALATIN	OR	97062
2S135AC03600 WILSON DAVID L & WILSON KAREN A	22750 SW 92ND PL	TUALATIN	OR	97062
2S135AD08400 WILLIAMS MEGANN E & WILLIAMS AUSTIN J	8830 SW STONO DR	TUALATIN	OR	97062
2S135D000108 WILLIAMS TOM K	9300 SW NORWOOD RD	TUALATIN	OR	97062
2S135BD01500 WHITT JASON & WHITT MELANIE	9745 SW IOWA DR	TUALATIN	OR	97062
2S135BD06600 WHITE RYAN K & WHITE BRENNA R	22930 SW ERIO PL	TUALATIN	OR	97062
2S135AD09500 WHEELER TERRANCE J & WHEELER LINDA K	8745 SW STONO DR	TUALATIN	OR	97062
2S135AD02200 WELCH RAYMOND P & WELCH PAMELA K	8575 SW MARICOPA DR	TUALATIN	OR	97062
2S135AD05700 WELBORN RANDALL J & JULIE ANN WELBORN LIV TRUST	22885 SW VERMILLION DR	TUALATIN	OR	97062
2S135AD07100 WEGENER RODNEY R	8882 SW STONO DR	TUALATIN	OR	97062
2S135AD08401 WASHINGTON COUNTY FACILITIES MGMT	169 N 1ST AVE #42	HILLSBORO	OR	97124
2S135AC02700 WADSWORTH ERIC & WADSWORTH WENDY	9265 SW STONO DR	TUALATIN	OR	97062
2S135CA00300 VUKANOVICH MARK	23155 SW BOONES FERRY RD	TUALATIN	OR	97062
2S135BD05100 VICTORIA WOODS OWNERS COMMITTEE	PO BOX 1282	TUALATIN	OR	97062
2S135AC01000 VETETO NANCY LIV TRUST	9220 SW STONO DR	TUALATIN	OR	97062
2S135CA00200 VENABLES JOHN V TRUST	6140 SW BOUNDARY ST APT 145	PORTLAND	OR	97221
2S135AC07300 VELAZQUEZ BRIAN A & VELAZQUEZ CHRISTINA RALSTON	9325 SW PALOUSE LN	TUALATIN	OR	97062
2S135AD12300 VANDERBURG SUSAN B & VANDERBURG JOHN TIMOTHY REV	/ 21715 SW HEDGES DR	TUALATIN	OR	97062
2S135AD05200 TURNER BENJAMIN & PERKINS EMILY A	22745 SW VERMILLION DR	TUALATIN	OR	97062
2S135AC12000 TURNBULL BRENT D	9340 SW IOWA DR	TUALATIN	OR	97062
2S135D000107 TUALATIN CITY OF	18880 SW MARTINAZZI AVE	TUALATIN	OR	97062
2S135D000109 TUALATIN HILLS CHRISTIAN CHURCH INC	23050 SW BOONES FERRY RD	TUALATIN	OR	97062
2S135BD01400 TROYER KENNETH A & VALERIE LEE REV LIV TRUST	24548 SW QUARRYVIEW DR	WILSONVILLE	OR	97070
2S135AC09000 TROTMAN NEIL	9385 SW IOWA DR	TUALATIN	OR	97062
2S135AC04200 TRIKUR MARTA LUIZA & TRIKUR SERGEY F	22775 SW 90TH PL	TUALATIN	OR	97062
2S135AD02600 TRICKETT AARON & TRICKETT HEATHER	22580 SW VERMILLION DR	TUALATIN	OR	97062
2S135AD15100 TRAN NICHOLAS	8983 SW STONO DR	TUALATIN	OR	97062
2S135AD02700 TOMPKINS TIMOTHY L & TOMPKINS RACHEL N	22570 SW VERMILLION DR	TUALATIN	OR	97062
2S135AD03000 TOLER E TRENT & TOLER ROSEANN T	22595 SW 87TH PL	TUALATIN	OR	97062
2S135BD10100 TOJONG EDWARD & TOJONG MARISSA	9549 SW IOWA DR	TUALATIN	OR	97062
2S135A000700 TIGARD-TUALATIN SCHOOL DISTRICT #23J	6960 SW SANDBURG ST	TIGARD	OR	97223

2S135AC0230	0 THURLEY CHRISTOPHER	9135 SW STONO DR	TUALATIN	OR	97062
	0 THORSTENSON PEDER H & THORNSTENSON KATHLEEN M	9580 SW IOWA DR	TUALATIN	OR	97062
	0 THOMPSON JOYCE A	9120 SW STONO DR	TUALATIN	OR	97062
	0 THOMAS SCOTT & THOMAS CARRIE	22770 SW MIAMI DR	TUALATIN	OR	97062
	0 TAYLOR FLORDELIZA J	22535 SW 94TH TER	TUALATIN	OR	97062
	0 TAYLOR BRENDA & TAYLOR JOE N	22885 SW 94TH TER	TUALATIN	OR	97062
	0 TAYLOR ARTHUR R & MANANDIL MYLYN	22675 SW VERMILLION DR	TUALATIN	OR	97062
	0 TAPASA HEIDI L & TAPASA TUUMAMAO	22605 SW 94TH TER	TUALATIN	OR	97062
	0 TAM AARON L M & TAM AMY	9250 SW IOWA DR	TUALATIN	OR	97062
	0 TAKALLOU MOJTABA B & AMINI AFSANEH	9625 SW IOWA DR	TUALATIN	OR	97062
	0 SYVERSON FAMILY LIV TRUST	8895 SW IOWA DR	TUALATIN	OR	97062
	0 SUTHERLAND STUART P & SUTHERLAND LEEANN N FAM TRU		TUALATIN	OR	97062
	0 STUART JAMES W & STUART HOLLY V	9235 SW IOWA DR	TUALATIN	OR	97062
	0 STRATTON GILLIAN M LIVING TRUST	9195 SW IOWA DR	TUALATIN	OR	97062
	0 STONE LEAH	8755 SW STONO DR	TUALATIN	OR	97062
	0 STIMSON TOM P & GUTIERREZ-STIMSON ERINN M	8894 SW STONO DR	TUALATIN	OR	97062
	0 STILLS DANNY T & STILLS DEBRA J	3498 CHAPARREL LOOP	WEST LINN	OR	97068
2S135BD0120	0 STACKLIE TIM & KAREN LIV TRUST	9655 SW IOWA DR	TUALATIN	OR	97062
	0 ST CLAIR DEBORAH J LIVING TRUST	9375 SW QUINAULT LN	TUALATIN	OR	97062
	0 SPENCER EVERETT & SPENCER LORRIE HEAPE	22830 SW 93RD TER	TUALATIN	OR	97062
	0 SPECHT-SMITH DANA LYNN & SPECHT DAVID LEE	9380 SW QUINAULT LN	TUALATIN	OR	97062
2S135BD0610	0 SPACKMAN KENT A & SPACKMAN DONNA J	22915 SW ERIO PL	TUALATIN	OR	97062
	0 SOMERTON RITA G & SOMERTON MARVIN	9375 SW IOWA DR	TUALATIN	OR	97062
2S135AC1150	0 SNODDY ROBERT B	9430 SW IOWA DR	TUALATIN	OR	97062
2S135AD1500	0 SMITH WILLIAM R & SMITH BARBARA J	22865 SW 89TH PL	TUALATIN	OR	97062
2S135BD0350	0 SMITH GREGORY D & LINDA S REV TRUST	9930 SW LUMBEE LN	TUALATIN	OR	97062
2S135AD0200	0 SIROIS TYSON & JARRARD LINDSEY	22500 SW PINTO DR	TUALATIN	OR	97062
2S135BD0340	0 SIMMONS LINDA C TRUST	22920 SW MIAMI PL	TUALATIN	OR	97062
2S135AD1000	0 SHOBAKEN THOMAS R	8795 SW STONO CT	TUALATIN	OR	97062
2S135AC0920	0 SHIPLEY HEATHER	9355 SW IOWA DR	TUALATIN	OR	97062
2S135AC0620	0 SHIMADA HIROSHI & SHIMADA ANGELIQUE	22645 SW 94TH TER	TUALATIN	OR	97062
2S135AC0540	0 SHEETZ DONALD K & MARY M SHEETZ REV LIV TRUST	9155 SW IOWA DR	TUALATIN	OR	97062
2\$135BC0090	0 SHEARER THOMAS M & CHERIE M SHEARER FAMILY TRUST	22595 SW MIAMI DR	TUALATIN	OR	97062
2S135D00010	2 SHAVLOVSKIY VITALIY & SHAVLOVSKIY NATALIA	32031 SW GUISS WAY	WILSONVILLE	OR	97070
3S102B00010	4 SHAMBURG SCOTT A	PO BOX 908	WILSONVILLE	OR	97070
2S135AC0120	0 SEPP JULIE & SEPP ROBERT	9150 SW STONO DR	TUALATIN	OR	97062
2S135AD112	0 SELIVONCHICK GREGORY A & SELIVONCHICK GEORGANNE	8945 SW IOWA DR	TUALATIN	OR	97062
2S135AD0320	0 SEKI KATSUMICHI & SEKI MIYUKI	22625 SW 87TH PL	TUALATIN	OR	97062
2S135AA0230	0 SCOTT THOMAS M	22436 SE PIMA AVE	TUALATIN	OR	97062
2S135AC0390	0 SCOTT JERRY MICHAEL & STAMBAUGH DEBRA R	9080 SW IOWA DR	TUALATIN	OR	97062
2S135AC0890	0 SCHWEITZ ERIC J & SCHWEITZ KAREN M	9390 SW SKOKOMISH LN	TUALATIN	OR	97062
2S135AD116	0 SCHULTZ LARRY & JOANN REV LIV TRUST	8890 SW IOWA DR	TUALATIN	OR	97062

	SCHREIBER FAMILY TRUST	22885 SW ERIO PL	TUALATIN	OR	97062
	SCHOTT DAVID M & SCHOTT COURTNEY A	22690 SW VERMILLION DR	TUALATIN	OR	97062
	SCHAFROTH J F & SCHAFROTH KATE R	8838 SW STONO DR	TUALATIN	OR	97062
	SAYLOR ERIC M & SAYLOR BRITTA M	22835 SW 90TH PL	TUALATIN	OR	97062
	SAWAI STUART T & SAWAI MARY JANE	8891 SW IOWA DR	TUALATIN	OR	97062
	SANDSTROM GLENN M		TUALATIN	OR	97062
	SABIDO ROBERT & SABIDO JENNIFER M		TUALATIN	OR	97062
2S135AC14200	RUDISEL A TRUST	PO BOX 1667	LAKE OSWEGO	OR	97035
2S135BC01300	ROSE THEODORE & ROSE SHANNON	22765 SW MIAMI DR	TUALATIN	OR	97062
	RONALD TY & RONALD JENNIFER	8870 SW STONO DR	TUALATIN	OR	97062
2S135AD00300	ROMINE CLAUDIA	22980 SW VERMILLION	TUALATIN	OR	97062
2S135AC08000	ROGERS JOHN & AGUILAR-NELSON LIZI	15309 NW DECATUR WAY	PORTLAND	OR	97229
	ROBERTS CHRISTOPHER T & ROBERTS KELLY J	9855 SW LUMBEE LN	TUALATIN	OR	97062
2S135CA00600	RILEY SHAWŅ O	23365 SW BOONES FERRY RD	TUALATIN	OR	97062
2S135BD03300	RICHTER FAMILY JOINT TRUST	22930 SW MIAMI PL	TUALATIN	OR	97062
2S135BC00700	RICHARDS MARK R & RICHARDS JILL E	22600 SW MIAMI DR	TUALATIN	OR	97062
2S135AC08700	RHONDES ERIK & RHODES MEGAN	9360 SW SKOKOMISH LN	TUALATIN	OR	97062
2S135AC03000	REYNHOLDS GLENN A & REYNHOLDS NANCY J	22795 SW 92ND PL	TUALATIN	OR	97062
2S135AC15400	REPCAK ROMAN & PARK-REPCAK ROBIN	22810 SW 93RD TER	TUALATIN	OR	97062
2S135AC06000	RAZ DOUGLAS JOHN	22685 SW 94TH TER	TUALATIN	OR	97062
2S135AD07200	RAY CYNTHIA P	8878 SW STONO DR	TUALATIN	OR	97062
2S135BC01400	RANSOM ANNIE M & RANSOM BRADLEY EDWARD	22785 SW MIAMI DR	TUALATIN	OR	97062
2S135AD09200	RAMKU FAMILY TRUST	14193 NW MEADOWRIDGE DR	PORTLAND	OR	97229
2S135AC09900	RAMIREZ JOSE ANTONIO & RAMIREZ SILVIA	22560 SW 94TH TER	TUALATIN	OR	97062
2S135AD12000	QIAN LIDONG & YANG YUYUAN	8815 SW STONO DR	TUALATIN	OR	97062
2S135BD03600	POWELL MATTHEW & POWELL LAUREN	22835 SW ENO PL	TUALATIN	OR	97062
	POTTLE KEITH W & POTTLE DARCY A	PO BOX 1996	TUALATIN	OR	97062
2S135CA00700	POTTER DYLAN D & POTTER MICHELLE P	23405 SW BOONES FERRY RD	TUALATIN	OR	97062
2S135AD10500	PITT CHARLES R	8883 SW IOWA DR	TUALATIN	OR	97062
2S135AC15500	PIRTLE JAMES L JR & PIRTLE LINDA L	22780 SW 93RD TER	TUALATIN	OR	97062
2S135AD05400	PIERCE KELLY JOANNE & PIERCE BRIAN LAWRENCE	8675 SW STONO DR	TUALATIN	OR	97062
2S135BD06400	PICKETT R DEAN & PICKETT E RAYLEA	22995 SW ERIO PL	TUALATIN	OR	97062
2S135AC07600	PFEIFER STEPHANIE B	22530 SW 93RD TER	TUALATIN	OR	97062
2S135BC01500	PETRIDES PAMELA LIVING TRUST & PETRIDES PHILLIP LIVING	22815 SW MIAMI DR	TUALATIN	OR	97062
2S135AD12200	PERRY JANETTE & PERRY KENNETH	8885 SW STONO DR	TUALATIN	OR	97062
2S135BD03800	PENA ZACHARY G & PENA TIFFANY R	22865 SW ENO PL	TUALATIN	OR	97062
2S135AC04400	PEEBLES CRAIG M & PEEBLES TANYA A	22840 SW 90TH PL	TUALATIN	OR	97062
2S135AC00800	PATTON ANDREW M & PATTON LINDSEY M	9270 SW STONO DR	TUALATIN	OR	97062
2S135AC11900	PAROSA JOSHUA DAVID	9360 SW IOWA DR	TUALATIN	OR	97062
	PARKER ETHAN T & PARKER JAMIE L	22855 SW ENO PL	TUALATIN	OR	97062
	P3 PROPERTIES LLC	PO BOX 691	WHITE SALMON	WA	98672
2S135BC00800	OWENS RICHARD D & OWENS VALERIE D	22580 SW MIAMI DR	TUALATIN	OR	97062

2S135	BD02800	OWENS CLINTON MICHAEL SHOOK	9965 SW LUMBEE LN	TUALATIN	OR	97062
2S135/	AC14400	OSTROWSKI MICHAEL J & OSTROWSKI SHERIE M	9370 SW STONO DR	TUALATIN	OR	97062
2S135/	AD02100	ORLANDINI ANTHONY J & ORLANDINI JUDY R	8555 SW MARICOPA DR	TUALATIN	OR	97062
28135	AC06300	O'NEAL DANNY F & O'NEAL JONI L	22625 SW 94TH TER	TUALATIN	OR	97062
2S135/	AD02300	OLIVERA APOLINAR & OLIVERA DEBBIE & WHITWORTH DAVID	22640 SW VERMILLION DR	TUALATIN	OR	97062
3S102	B000105	ODOMS LIVING TRUST	PO BOX 2446	TUALATIN	OR	97062
2S135/	AC03400	NOYES PATRICK A & THOMPSON CAMILLIA M	22810 SW 92ND PL	TUALATIN	OR	97062
2S135/	AD08700	NORTH DAVID P & NORTH BARBARA	8818 SW STONO DR	TUALATIN	OR	97062
2S135	BD06900	NGUYEN QUOC & NGUYEN DIANE	9660 SW IOWA DR	TUALATIN	OR	97062
2S135/	AD08800	NEWTON KYLE C & NEWTON HAILEY R	8814 SW STONO DR	TUALATIN	OR	97062
2S135/	AC09600	NEWBERRY GARY B & THOMPSON DONNA L	9295 SW IOWA DR	TUALATIN	OR	97062
2S135/	AC11100	NEULEIB TAMI R	9395 SW SKOKOMISH LN	TUALATIN	OR	97062
2S135/	AD02500	NELSON MICHAEL D & NELSON ASHLEY K	22590 SW VERMILLION DR	TUALATIN	OR	97062
2S135/	AD08500	NELSON KIRIN H	8826 SW STONO DR	TUALATIN	OR	97062
2S135/	AD08100	NELL ZACHARY D & NELL KENDRA	8842 SW STONO DR	TUALATIN	OR	97062
2S135	AC14600	NEILL RACHEL & HUSUM BRENT	9350 SW STONO DR	TUALATIN	OR	97062
2S135	AC03500	NEARY TIMOTHY & NEARY LUCY	22780 SW 92ND PL	TUALATIN	OR	97062
2S135	AC13200	MUSIAL LUKE & MUNSEY VICTORIA	22825 SW 94TH TER	TUALATIN	OR	97062
2S135	AD11800	MURPHY MICHAEL F & OLSON-MURPHY ANTONETTE K	8870 SW IOWA DR	TUALATIN	OR	97062
2S135	AC04600	MULGAONKER SHAILESH S	PO BOX 367	TUALATIN	OR	97062
2S135	AC08200	MUELLER RICHARD II & MUELLER MICHELLE	22660 SW 93RD TER	TUALATIN	OR	97062
2S135	AD09700	MOYES DUSTIN R & MOYES CAROL L	8765 SW STONO DR	TUALATIN	OR	97062
2S135	AC08500	MOSHOFSKY JOHN & MOSHOFSKY GINGER	9310 SW SKOKOMISH LN	TUALATIN	OR	97062
2S135	BD02500	MORRIS LARRY L & MORRIS JUANITA	22745 SW ENO PL	TUALATIN	OR	97062
2S135	AD07300	MORELAND BEVERLY H & MORELAND BEVERLY H LIV TRUST	753 KOTZY AVE S	SALEM	OR	97302
2S135	AC01700	MOORE DAVID C & MOORE TAMMY	8990 SW STONO DR	TUALATIN	OR	97062
2S135	AC14000	MOLLER THERESA	22825 SW 93RD TER	TUALATIN	OR	97062
2S135	BD10300	MOEN DEBORAH & MOEN ERIK	22572 SW 96TH DR	TUALATIN	OR	97062
2S135	BD04100	MIZE JOSHUA & MIZE CHRISTINE	22920 SW ENO PL	TUALATIN	OR	97062
2S135	BC01700	MILSTED MAURICE SCOTT & STOVER-MILSTED SUSAN LEE	22875 SW MIAMI DR	TUALATIN	OR	97062
2S135	AD08300	MILLER CAROLE D LIV TRUST	8834 SW STONO DR	TUALATIN	OR	97062
2S135	BD02000	MILLER JOHN LESLIE & PLATTEAU ASTRID S	22730 SW ENO PL	TUALATIN	OR	97062
2S135	BD10900	MILLER ROBERT F	22631 SW 96TH DR	TUALATIN	OR	97062
2S135	AC10300	MIKULA KATERINA	9330 SW PALOUSE LN	TUALATIN	OR	97062
2S135	AC07900	MICHELS ELIZABETH A	22590 SW 93RD TER	TUALATIN	OR	97062
2S135	AD01600	MICHAEL SCOTT CURTIS & MICHAEL TINA FRANCINE	8580 SW MARICOPA DR	TUALATIN	OR	97062
2S135	AC15100	MENES MARK A	9280 SW STONO DR	TUALATIN	OR	97062
2S135	AD04200	MCREYNOLDS CHRIS & MCREYNOLDS AUDREY	22720 SW 87TH PL	TUALATIN	OR	97062
2S135	AC04500	MCMANUS HEIDI	22820 SW 90TH PL	TUALATIN	OR	97062
2S135	CA00800	MCLEOD TRUST	23465 SW BOONES FERRY RD	TUALATIN	OR	97062
2S135	AC04900	MCLAUGHLIN NATHANIEL ANDREW & MCLAUGHLIN AREENA	8960 SW IOWA DR	TUALATIN	OR	97062
2S135	AD04900	MCKEAN AMY & MCKEAN RAYMOND	22685 SW VERMILLION DR	TUALATIN	OR	97062

2S135AC08300 MCGRADY ANDREA M	9260 SW SKOKOMISH LN	TUALATIN	OR	97062
2S135AC15800 MCGILCHRIST STEPHEN R & NYSTROM-GERDES ELIZABETH		TUALATIN	OR	97062
2S135AD09100 MCDONOUGH JOHN MICHAEL & MCDONOUGH MAUREEN CLA		TUALATIN	OR	97062
2S135AD15200 MCCALEB KEVIN L	8950 SW IOWA DR	TUALATIN	OR	97062
2S135AD11900 MCALLISTER DENNIS C & MCALLISTER RAGNHILD	8805 SW STONO DR	TUALATIN	OR	97062
2S135CD00400 MAST MARVIN R & JELI CARLENE M	23845 SW BOONES FERRY RD	TUALATIN	OR	97062
2\$135AD06400 MARTIN FAMILY TRUST	8986 SW STONO DR	TUALATIN	OR	97062
2S135AD04600 MARLEAU ALLISON P	22615 SW VERMILLION DR	TUALATIN	OR	97062
2S135AC04000 MARK HENRY & MARK CHRISTINE	22725 SW 90TH PL	TUALATIN	OR	97062
2S135AC01800 MARBLE AMANDA L TRUST	8989 SW STONO DR	TUALATIN	OR	97062
2S135AD00900 MALONEY CHERYL L	22820 SW VERMILLION DR	TUALATIN	OR	97062
2S135AD05900 MALONSON GARY D & MALONSON MARSHA L	22955 SW VERMILLION DR	TUALATIN	OR	97062
2S135AC10200 MAIER DARLA & MAIER THOMAS	9340 SW PALOUSE LN	TUALATIN	OR	97062
2S135BD00800 MAGNUSON BRENT R & MAGNUSON HEATHER A	9540 SW IOWA DR	TUALATIN	OR	97062
2S135BD07600 MAGNUSON BRENT R & MAGNUSON HEATHER A	9540 SW IOWA DR	TUALATIN	OR	97062
2S135AC13100 MADONDO JEFFRET & JOHNSON MORGAN IRENE	22795 SW 94TH TER	TUALATIN	OR	97062
2S135BC00600 MACDONALD BRIAN & MACDONALD AMELIA	22640 SW MIAMI DR	TUALATIN	OR	97062 97062
2S135AC06500 MACCLANATHAN MELANIE & MACCLANATHAN MICHAEL	22575 SW 94TH TER	TUALATIN	OR	97062 97062
2S135AD03100 LUSCOMBE BRUCE C TRUST	22605 SW 87TH PL	TUALATIN	OR	97062 97062
2S135CD00302 LUCINI JOHN W & GRACE N FAM TRUST	23677 SW BOONES FERRY RD	TUALATIN	OR	97062
2S135BD11000 LOVELACE LIVING TRUST	22659 SW 96TH DR	TUALATIN	OR	97062 97062
2S135BC00100 LORENZEN TYLER J & LORENZEN TATJANA	22839 SW 9011 DR 22820 SW MIAMI DR	TUALATIN	OR	97062
2S135BD02300 LOEN EMILY G	22655 SW ENO PL	TUALATIN	OR	97062
2S135BD02300 LOEN LIMET G 2S135BD01700 LIVERMORE MICHAEL G & LIVERMORE SHERYL D	9835 SW LIND FL	TUALATIN	OR	97002 97062
2S135BD05800 LINDAMAN LIVING TRUST	22805 SW ERIO PL	TUALATIN	OR	97062 97062
2S135AC08800 LIMING JEANNE E	9380 SW SKOKOMISH LN	TUALATIN	OR	97062 97062
2S135AD14400 LILLEY KRISTEN M & LILLEY NICHOLAS L	22800 SW 3KOKOMISH EN 22800 SW 89TH PL	TUALATIN	OR	97062 97062
2S135AD14400 LILLET KRISTEN M& LILLET NICHOLAS L 2S135AD15300 LEMON CHASE ANTHONY & LEMON HEIDI	8940 SW IOWA DR	TUALATIN	OR	97062 97062
2S135BD02700 LEEPER AVA J	9945 SW LUMBEE LN	TUALATIN	OR	97062 97062
2S135BD02700 LEE WILLIAM B REV LIV TRUST	37301 28TH AVE S UNIT 65	FEDERAL WAY	WA	97062 98003
2S135AD08600 LEE FLORENCE & YAM WAI LUN	8822 SW STONO DR	TUALATIN	OR	98003 97062
2S135AC05700 LATHROP JEFFREY A & LATHROP MARIA M	9265 SW IOWA DR	TUALATIN	OR	97062 97062
2S135AC03700 LATTROP JEFFRET A & LATTROP MARIA M 2S135AC13300 LARSON ANDREW & WISEMAN LEAH DANIELLE	22845 SW 94TH TER	TUALATIN	OR	97062 97062
2S135AC13500 LARSON ANDREW & WISEMAN LEAR DANIELLE 2S135AC14100 LARA SALVADOR	22845 SW 93RD TER	TUALATIN	OR	97062 97062
2S135AD05600 LAM DAVID & NGUYEN BETH NGOC BICH	8700 SW STONO DR	TUALATIN	OR	97062 97062
2S135AC06100 LACEY LONNIE D & LACEY LORI A	22665 SW 94TH TER		OR	
2S135BC01600 KREIS JOHN K	22835 SW 941H TER 22835 SW MIAMI DR	TUALATIN TUALATIN	OR	97062 97062
2S135AD09400 KNUDSON THOMAS & KNUDSON LINDA SALYERS	8725 SW STONO DR	TUALATIN	OR	97062 97062
2S135BD03200 KNOX FAMILY TRUST			OR	
2S135AD03200 KNOX FAMILT TRUST 2S135AD07800 KLOSSNER ANDREW J	22950 SW MIAMI PL 8854 SW STONO DR	TUALATIN TUALATIN	OR	97062 97062
2S135AD07600 KLOSSNER ANDREW J 2S135BD01300 KLEPS MARK G & KLEPS LINDSAY K	9675 SW IOWA DR	TUALATIN	OR	97062 97062
2S135AD03300 KLAUSS CYDNI M	22635 SW 87TH PL	TUALATIN	OR	97062 97062
	22033 3W 0/ 111 FL	1 UALATIN		51002

2S135AC10600	KIS JUAN ANTONIO & KIS CLAUDIA	22615 SW 93RD TER	TUALATIN	OR	97062
2S135BD10800	KIRK CHRISTINE A & HOFF JAMES A	22611 SW 96TH DR	TUALATIN	OR	97062
	KINNAMAN JEFFREY B & KINNAMAN JENNIFER D	8780 SW STONO DR	TUALATIN	OR	97062
2S135CD00200	KIMMEL RONALD A & KIMMEL REBECCA A	23605 SW BOONES FERRY RD	TUALATIN	OR	97062
2S135BD10700	KIM KYU & KIM MELISSA	22589 SW 96TH DR	TUALATIN	OR	97062
2S135BD00501	KHAN SOHAIL & FARZANA LIV TRUST	2919 BEACON HILL DR	WEST LINN	OR	97068
2S135BD00600	KHAN SOHAIL & FARZANA LIV TRUST	2919 BEACON HILL DR	WEST LINN	OR	97068
2S135AD07900	KERNER ROBERT	8850 SW STONO DR	TUALATIN	OR	97062
2S135AC11400	KERN KEVIN	9450 SW IOWA DR	TUALATIN	OR	97062
2S135AD03600	KENNEDY MICHAEL C & KENNEDY LINDA M	22735 SW 87TH PL	TUALATIN	OR	97062
2S135BC01200	KAUFFMAN FAMILY TRUST	22725 SW MIAMI DR	TUALATIN	OR	97062
2S135AD00500	KARIS ALEXANDER DONALD	22930 SW MANDAN DR	TUALATIN	OR	97062
2S135AD02900	KALATEH EBRAHIM SHIRDOOST & DOOST NOOSHIN NEZAM	22585 SW 87TH PL	TUALATIN	OR	97062
2S135AC13700	JORGENSEN HEATHER & JORGENSEN COLBIE	9375 SW STONO DR	TUALATIN	OR	97062
2S135AC16400	JOHNSON FLETCHER & JOHNSON CHRISTINA	9365 SW STONO DR	TUALATIN	OR	97062
2S135AC00900	JENKINS PHILIP D & JENKINS KRISTEN K	9240 SW STONO DR	TUALATIN	OR	97062
2S135AC05300	JASTRAM WILLIAM E & JASTRAM CHRISTINE A	9015 SW IOWA DR	TUALATIN	OR	97062
2S135AC10100	JACOBS JEFFREY W	9360 SW PALOUSE LN	TUALATIN	OR	97062
2S135AD03800	INGRAM CLIFFORD KEITH & INGRAM ELISABETH JOY	22785 SW 87TH PL	TUALATIN	OR	97062
2S135AD00800	HYRE TIMOTHY R & HYRE ANNILEE D	22840 SW VERMILLION DR	TUALATIN	OR	97062
2S135AC03300	HUMPHREY MARGIE LIV TRUST	22820 SW 92ND PL	TUALATIN	OR	97062
2S135AD10200	HUMPHREY SUSAN E	8801 SW STONO DR	TUALATIN	OR	97062
2S135AD07500	HUALA ROBIN PATRICK	14607 NE 57TH ST	BELLEVUE	WA	98007
2S135AC00500	HOWE WARREN & YUHAS-HOWE HEATHER	9495 SW NORWOOD RD	TUALATIN	OR	97062
	HORIZON COMMUNITY CHURCH	PO BOX 2690	TUALATIN	OR	97062
	HOOVER DAN M	8993 SW STONO DR	TUALATIN	OR	97062
2S135AC08600	HOLDBROOK-DADSON DENISE	9330 SW SKOKOMISH LN	TUALATIN	OR	97062
	HODGE KENNETH M	9235 SW STONO DR	TUALATIN	OR	97062
2S135BD04400	HINES MICHAEL A & HINES MARLENE R	9730 SW IOWA DR	TUALATIN	OR	97062
	HILL DEREK & HILL CYNTHIA	9600 SW IOWA DR	TUALATIN	OR	97062
	HICKOK TODD J & HICKOK MOLLY J	23855 SW BOONES FERRY RD	TUALATIN	OR	97062
	HEYER TRUST	22775 SW VERMILLION DR	TUALATIN	OR	97062
	HERRERA FERNANDO & HERRERA MARIA D	9360 SW STONO DR	TUALATIN	OR	97062
	HELMS DANIEL M	23035 SW BOONES FERRY RD	TUALATIN	OR	97062
	HEIRONIMUS JULIE A & VALLECK GEORGE D	22710 SW 90TH PL	TUALATIN	OR	97062
	HAUDBINE PATRICK E & HAUDBINE DELEE H	9215 SW STONO DR	TUALATIN	OR	97062
	HATCHER THOMAS W & HATCHER ELIZABETH A	22645 SW VERMILLION DR	TUALATIN	OR	97062
	HASLAM KENNETH A & HASLAM JESSICA J	22825 SW ERIO PL	TUALATIN	OR	97062
	HASBROOK WILLIAM B & HASBROOK TRICIA	22790 SW MIAMI DR	TUALATIN	OR	97062
	HARRISON LIV TRUST	8976 SW STONO DR	TUALATIN	OR	97062
	HANAWA IWAO & HANAWA LAURIE	3528 CHEROKEE CT	WEST LINN	OR S	97068
	HAMM STEVEN & HAMM SANDRA	22725 SW VERMILLION DR	TUALATIN	OR	97062
_0,00,000,00				<b></b>	JIUUL

2S135AD04100 HAMILTON GEORGE & ALICE TRUST	22740 SW 87TH PL	TUALATIN	OR	97062
2S135BD02200 HALLVIK BRUCE D & HALLVIK PAMELA S	22640 SW ENO PL	TUALATIN	OR	97062
2S135AC02100 HALL SCOTT & HALL BETH	9065 SW STONO DR	TUALATIN	OR	97062
2S135BD09800 HACKENBRUCK JERRY ALDEN & LINDA JOAN REV TRUST	22680 SW 96TH DR	TUALATIN	OR	97062
2S135BD11100 GUYETTE JONATHAN & GUYETTE REBECCA	22673 SW 96TH DR	TUALATIN	OR	97062
2S135AD10900 GUERRA FILEMON M JR & QUIRANTE MALINDA	8899 SW IOWA DR	TUALATIN	OR	97062
2S135AD05800 GRIFFITH DWIGHT A & GRIFFITH H KAY	22905 SW VERMILLION DR	TUALATIN	OR	97062
2S135AD06700 GRIFFITH NOEL T JR & GRIFFITH ANGELA R	8898 SW STONO DR	TUALATIN	OR	97062
2S135BC01100 GREGSON N DEAN & GREGSON DEBORAH U	22675 SW MIAMI DR	TUALATIN	OR	97062
2S135AD01700 GREEN JUSTIN J	8560 SW MARICOPA DR	TUALATIN	OR	97062
2S135BD06500 GRANDON JOINT TRUST	22980 SW ERIO PL	TUALATIN	OR	97062
2S135AC05200 GOUY PHIL	8995 SW IOWA DR	TUALATIN	OR	97062
2S135BD04800 GOODY GREGORY & GOODY BRITTANY	22830 SW ENO PL	TUALATIN	OR	97062
2S135AC04100 GOFORTH NATHAN L & TAAFFE JULIA C	22755 SW 90TH PL	TUALATIN	OR	97062
2S135AD14600 GLASS BRIAN D & GLASS LEAH M	8900 SW SWEEK DR #537	TUALATIN	OR	97062
2S135AC05000 GLAESER CHARLES W & GLAESER CHRISTA M	8955 SW IOWA DR	TUALATIN	OR	97062
2S135BD04200 GILLIHAN THOMAS M TRUST	22870 SW ENO PL	TUALATIN	OR	97062
2S135BC00500 GILLARD DAVID J & GILLARD SHELLIE S	22680 SW MIAMI DR	TUALATIN	OR	97062
2S135AC12200 GILCHRIST BEVERLY & GILCHRIST ROLAND T	9310 SW IOWA ST	TUALATIN	OR	97062
2S135AD04300 GILBERT CHRISTOPHER S & GILBERT TAYLOR A	22680 SW 87TH PL	TUALATIN	OR	97062
2S135AC12600 GIESS SIMONE ELISABETH & IVERSON SEAN PATRICK	9355 SW QUINAULT LN	TUALATIN	OR	97062
2S135AD11500 GIACCHI ROBYN M	8900 SW IOWA DR	TUALATIN	OR	97062
2S135AD14800 GHODS SHAWN M & GHODS JENNA N	22815 SW 89TH PL	TUALATIN	OR	97062
2S135AC09300 GEORGE TIMOTHY P & GEORGE BETHANY	9335 SW IOWA DR	TUALATIN	OR	97062
2S135BD02400 GEORGE REV LIV TRUST	22695 SW ENO PL	TUALATIN	OR	97062
2S135AD01800 GENSLER KRISTOPHER & GENSLER MARIAH	8540 SW MARICOPA DR	TUALATIN	OR	97062
2S135BD03100 GARRETT RYAN P & GARRETT KELLY E	22970 SW MIAMI PL	TUALATIN	OR	97062
2S135AC06600 GARIBAY JAIME	22555 SW 94TH TER	TUALATIN	OR	97062
2S135BD10400 GANEY DANIEL T & BELLINGHAM TAUNI A	22556 SW 96TH DR	TUALATIN	OR	97062
2S135AD01100 GAMACHE ROBERT R & GAMACHE CHERI M	22770 SW VERMILLION DR	TUALATIN	OR	97062
2S135AD06000 GALVER ROBERTO & GALVER PATRICIA BYRNE	22995 SW VERMILLION DR	TUALATIN	OR	97062
2S135AC12700 FULLER ERIC M & FULLER XIAOYAN	9365 SW QUINAULT LN	TUALATIN	OR	97062
2S135AC02400 FRY ALBERTA A TRUST	9175 SW STONO DR	TUALATIN	OR	97062
2S135AD04400 FRONIUS JOHN A & FRONIUS SUSAN A	22650 SW 87TH PL	TUALATIN	OR	97062
2S135BD03900 FRITTS MICHELLE M & FRITTS BRETT C	22945 SW ENO PL	TUALATIN	OR	97062
2S135AC02000 FRIBLEY SARAH E & FRIBLEY CHAD C	9005 SW STONO DR	TUALATIN	OR	97062
2S135AC01400 FRENCH RODERICK LEE & FRENCH THERESE LYNN	9080 SW STONO DR	TUALATIN	OR	97062
2S135AC09700 FRAZIER FAMILY LLC	22830 SW 89TH PL	TUALATIN	OR	97062
2S135AD14300 FRAZIER JOHN D IV & FRAZIER WANDA R	22830 SW 89TH PL	TUALATIN	OR	97062
2S135AC10800 FRAVEL LINDA SHAW TRUST	9365 SW SKOKOMISH LN	TUALATIN	OR	97062
2S135AC04700 FRANKS TERRENCE D	22730 SW 90TH PL	TUALATIN	OR	97062
2S135AC04700 FRANKS FERRENCE D 2S135AC03800 FRANCIS FRANK J & FRANCIS HELEN MARIE	9130 SW IOWA DR	TUALATIN	OR	97062
				07002

291354010700	FRANCIS KATHLEEN	9345 SW SKOKOMISH LN	TUALATIN	OR	97062
	FOSSE PATRICIA J & FOSSE RANDY C	22925 SW MANDAN DR	TUALATIN	OR	97062
	FORCE ROBERT B & FORCE JEANETTE M	9365 SW PALOUSE LN	TUALATIN	OR	97062
	FLETCHER CRAIG A & FLETCHER JENINE F	9840 SW LUMBEE LN	TUALATIN	OR	97062
	FITZHENRY VIRGINIA LIV TRUST	7015 SW FOXFIELD CT	PORTLAND	OR	97225
	FINDERS DEBRA P	9355 SW PALOUSE LN	TUALATIN	OR	97062
	FILANTRES GUST J & FILANTRES CYNTHIA K	9630 SW IOWA DR	TUALATIN	OR	97062
	FEUCHT DANIEL & BEVERLY LIV TRUST	22715 SW 87TH PL	TUALATIN	OR	97062
	FANT BRIAN ALAN & DEBORAH SPARCK TRUST	22680 SW ENO PL	TUALATIN	OR	97062
	FADLING JULIE H	22630 SW VERMILLION DR	TUALATIN	OR	97062
	ESZLINGER ERIC & ESZLINGER NATASHA	9395 SW QUINAULT LN	TUALATIN	OR	97062
	ERWERT EMILY	22915 SW 94TH TER	TUALATIN	OR	97062
	ERDMAN PAUL & ERDMAN PAMALA B	8862 SW STONO DR	TUALATIN	OR	97062
	ENNIS MARK & ENNIS BARBARA	9380 SW STONO DR	TUALATIN	OR	97062
	ELLIS FAMILY REV TRUST	9640 SW IOWA DR	TUALATIN	OR	97062
	ELLIOTT WESLEY & ELLIOTT TERRA	9521 SW IOWA DR	TUALATIN	OR	97062
	EISENSTEIN ETHAN & EISENSTEIN MEGAN	22750 SW VERMILLION DR	TUALATIN	OR	97062
	EGGERT BRENDA & EGGERT CHARLES	30000 SW 35TH DR	WILSONVILLE	OR	97070
	EDWARDS DANIELLE	22585 SW 93RD TER	TUALATIN	OR	97062
	EDELINE JENNIFER A & EDELINE SEAN M	9350 SW QUINAULT LN	TUALATIN	OR	97062
	EBERHARD JEFFERY D & TAAFFE CAROL E	22975 SW ERIO PL	TUALATIN	OR	97062
	EAKINS EILEEN G	22760 SW 93RD TERR	TUALATIN	OR	97062
	DUNN PATRICK P & DUNN CLARA I RUSINQUE	9380 SW PALOUSE LN	TUALATIN	OR	97062
	DUNN KARIN R	9500 SW IOWA DR	TUALATIN	OR	97062
	DUFFY RONALD E TRUST	9795 SW IOWA DR	TUALATIN	OR	97062 97062
	DOWNES ADRIAN & DOWNES CATHERINE	22945 SW MIAMI PL	TUALATIN	OR	97062
	DOW PETER J REV TRUST & SHERFY JENNIFER L REV TRUST		TUALATIN	OR	97062
	DOSS ANDREA & DOSS BRANDON	22580 SW 94TH TER	TUALATIN	OR	97062
	DITTMAN ADAM H & DITTMAN ELIZABETH A C	22785 SW 89TH PL	TUALATIN	OR	97062
	DIETRICH ROBERT & DIETRICH SUSAN	9650 SW IOWA DR	TUALATIN	OR	97062
	DICKMAN SCOTT D & CHEN WEIWEN	22955 SW ERIO PL	TUALATIN	OR	97062 97062
	DERIENZO NICHOLAS C & DERIENZO COURTNEY LEIGH	22755 SW 87TH PL	TUALATIN	OR	97062
	DEARDORFF CRAIG S & DEARDORFF ALBERTA	22595 SW 93RD TER	TUALATIN	OR	97062
	DAVIS JASON WAYNE	9180 SW STONO DR	TUALATIN	OR	97062
	DAVIS JASON WATNE DARLING LANCE F	22865 SW 94TH TER	TUALATIN	OR	97062
	CURTHOYS CAROL ANN REV LIV TRUST	8879 SW IOWA DR	TUALATIN	OR	97062
	CRUZ ALEJANDRO FRANCISCO	9270 SW SKOKOMISH LN	TUALATIN	OR	97062 97062
	CRONKRITE ERIK	9315 SW PALOUSE LN	TUALATIN	OR	97062
2S135AC11800		9380 SW IOWA DR	TUALATIN	OR	97062
	CRAWFORD JASON S	9563 SW IOWA DR	TUALATIN	OR	97062 97062
	CRANSTON MICHAEL S	8845 SW STONO DR	TUALATIN	OR	97062 97062
	CORRY FAMILY TRUST	22905 SW MIAMI DR	TUALATIN	OR	97062
20100001000					01002

291354011700	COOPER JULIE ANN LIV TRUST	9390 SW IOWA DR	TUALATIN	OR	97062
	CONFER ANDREW B	22575 SW 87TH PL	TUALATIN	OR	97062
	COMPTON MARC A & COMPTON JODY L	22151 SW ANTIOCH DOWNS CT	TUALATIN	OR	97062
	COMMUNITY PARTNERS FOR AFFORDABLE HOUSING	PO BOX 23206	TIGARD	OR	97281
	COLUMBIA REDEVELOPMENT LLC	201 WOODCREST CT	FRANKLIN	TN	37067
	COLE STEVEN W & ROBERTS ANDREA M	22850 SW ENO PL	TUALATIN	OR	97062
	COBB DANIEL Z & COBB ROSA	22770 SW 89TH PL	TUALATIN	OR	97062
2\$135AC07500		9295 SW PALOUSE LN	TUALATIN	OR	97062
	CLARK KURT C & CLARK TARA	3539 DIANNA WAY	WENATCHEE	WA	98801
	CHRISTENSEN STANFORD DEE & CAROL MAE REV INTERVIVO		TUALATIN	OR	97062
	CHILDS ROBERT M & CHILDS MARY J	22705 SW VERMILLION DR	TUALATIN	OR	97062
		9860 SW LUMBEE LN	TUALATIN	OR	97062
	CHASE HARRY M & CHASE CATHY LEE	8799 SW STONO DR	TUALATIN	OR	97062
	CHAN JOSEPH L	23156 BLAND CIR	WEST LINN	OR	97068
	CHAN CHEUK YEE CHAN REVOC LIV TRUST	22800 SE VERMILION DR	TUALATIN	OR	97062
	CHAMSEDDINE WAEL M & CHAMSEDDINE BECKY A	22900 SW ERIO PL	TUALATIN	OR	97062
	CHAMPAGNE PATRICK & ROY CELINE	8880 SW IOWA DR	TUALATIN	OR	97062
	CHAMBERLAND MATHEW & CHAMBERLAND JAMES W	8975 SW IOWA DR	TUALATIN	OR	97062
	CHAMBERLAIN JOHN & CHAMBERLAIN DEBRA	9000 SW GREENHILL LN	TUALATIN	OR	97062
	CHAFF HEIDI L	22626 SW 96TH DR	TUALATIN	OR	97062
2S135AC12400	CARNS STEVEN C	9335 SW QUINAULT LN	TUALATIN	OR	97062
2S135AC16300	CARDENAS FERNANDO	9340 SW QUINAULT LN	TUALATIN	OR	97062
2S135AD11100	CARBAJAL PEDRO & CARBAJAL REGINA	8925 SW IOWA DR	TUALATIN	OR	97062
2S135AD06900	CALKINS MICHAEL & CALKINS DIANE	8890 SW STONO DR	TUALATIN	OR	97062
2S135AC02900	CALDERON CAMIE M	22735 SW 92ND PL	TUALATIN	OR	97062
2S135AC14700	CAIS CARLY J	9340 SW STONO DR	TUALATIN	OR	97062
2S135AC12500	BURNS DANIEL D & KRILL DEANN R	9345 SW QUINAULT LN	TUALATIN	OR	97062
2S135AD07700	BURCHFIEL LARRY & BURCHFIEL DEBORAH	8858 SW STONO DR	TUALATIN	OR	97062
2S135BD04300	BURCHETT KENNETH T & JOY A JOINT LIV TRUST	9700 SW IOWA DR	TUALATIN	OR	97062
2S135AC03700	BUNCE MICHAEL R REVOC LIV TRUST & BUNCE DEBORAH J R	9150 SW IOWA DR	TUALATIN	OR	97062
2S135BD03000	BUICH ALEXANDER & BUICH CORRINE	22985 SW MIAMI PL	TUALATIN	OR	97062
2S135AC14900	BUHAY JASON & BUHAY MICHELLE	9300 SW STONO DR	TUALATIN	OR	97062
2S135BD00500	BUCKALEW LIVING TRUST	22943 SW BOONES FERRY RD	TUALATIN	OR	97062
2S135BD11200	BROWN KATHERINE MARIE & BROWN CHRISTOPHER DAVID	22683 SW 96TH DR	TUALATIN	OR	97062
2S135BD10500	BROADHURST CURTIS	22543 SW 96TH DR	TUALATIN	OR	97062
2S135AC15000	BRECK KOLTE TRISTON & BEATTIE DANIELLE NICOLE	9290 SW STONO DR	TUALATIN	OR	97062
2S135AD00700	BRASHEAR GREGORY A	22935 SW MANDAN DR	TUALATIN	OR	97062
	BOX MICHAEL L & BOX KATIE M	9370 SW PALOUSE LN	TUALATIN	OR	97062
2S135AC16500	BOSKET JOHN A & BOSKET JULIE L	9355 SW STONO DR	TUALATIN	OR	97062
2S135BD10600	BOHMAN FAMILY TRUST	22567 SW 96TH DR	TUALATIN	OR	97062
	BOELL DONALD B & BOELL PATRICIA J	22675 SW 87TH	TUALATIN	OR	97062
2S135CA00400	BOCCI JAMES A & BOCCI JULIA A	23205 SW BOONES FERRY RD	TUALATIN	OR	97062

2S135AC01500	BLACK JENNIFER O & BLACK DAVID O JR	9040 SW STONO DR	TUALATIN	OR	97062
2S135AD01300	BENNETT JASON M & MCALEER MARGUERITE T	22730 SW VERMILLION DR	TUALATIN	OR	97062
2S135AC12100	BEMROSE HEATHER LYNN	9320 SW IOWA DR	TUALATIN	OR	97062
2S135AD01400	BELL JAMES M & BELL EVA J	22710 SW VERMILLION DR	TUALATIN	OR	97062
2S135AD11400	BELL REV TRUST	8930 SW IOWA DR	TUALATIN	OR	97062
2S135AD04000	BEIKMAN STEPHEN & BEIKMAN MONIQUE	22760 SW 87TH PL	TUALATIN	OR	97062
2S135AD12400	BEEBE BRENT E & BEEBE SANDRA L	8895 SW STONO DR	TUALATIN	OR	97062
2S135BD02600	BEDDES CRISTINA & BEDDES AARON	22765 SW ENO PL	TUALATIN	OR	97062
2S135AD07000	BECKSTEAD BRIAN A & BECKSTEAD ZERELDA G	8886 SW STONO DR	TUALATIN	OR	97062
2S135AC13000	BECKER SUSAN	9405 SW QUINAULT LN	TUALATIN	OR	97062
2S135AD01900	BEAR ALISA ANN TRUST	8525 SW MARICOPA DR	TUALATIN	OR	97062
	BAZANT CHRISTINE LEE & BAZANT JOHN JOSEPH	36449 HWY 34	LEBANON	OR	97355
2S135AD00400	BAVARO EMILY EVELYN & BAVARO JOSHUA	22940 SW VERMILLION DR	TUALATIN	OR	97062
2S135BD09900	BATES-BLANCO FAMILY TRUST	22648 SW 96TH DR	TUALATIN	OR	97062
2S135AC15200	BANKS LANDON & BANKS MIRANDA	22850 SW 93RD TER	TUALATIN	OR	97062
2S135BC01900	BALLARD FAMILY TRUST	22925 SW MIAMI PL	TUALATIN	OR	97062
	BACA GREGORY R & BACA ELIZABETH R	16869 SW 65TH AVE #387	LAKE OSWEGO	OR	97035
	BABCOCK GAYLON	8680 SW STONO DR	TUALATIN	OR	97062
2S135D000400	AUTUMN SUNRISE LLC	8840 SW HOLLY LN	WILSONVILLE	OR	97070
2S135AC09400	AUSTIN MICHAEL P & AUSTIN ALLISON M	9325 SW IOWA DR	TUALATIN	OR	97062
	AUST JOSEPHINE A	8846 SW STONO DR	TUALATIN	OR	97062
	AUGEE JOEL L & AUGEE HEIDI M S	8905 SW IOWA DR	TUALATIN	OR	97062
2S135AC07800	ATKINS DANIEL J & ATKINS DAWNITA G	22570 SW 93RD TER	TUALATIN	OR	97062
2S135AC07700	ARCIGA MARCO A & ARCIGA VIRGINIA L	22550 SW 93RD TER	TUALATIN	OR	97062
2S135AC10900	ARCHULETA JOHN L & ARCHULETA ELISHA J	9385 SW SKOKOMISH LN	TUALATIN	OR	97062
	APLIN ALAN WHITNEY & APLIN PATRICIA ANN	22940 SW ENO PL	TUALATIN	OR	97062
2S135AD09300	ANTHIMIADES GEORGE T & ANTHIMIADES STEPHANIE J	8735 SW STONO DR	TUALATIN	OR	97062
2S135AC03200	ANDERSON SCOTT A & ANDERSON ANDREA N	22825 SW 92ND PL	TUALATIN	OR	97062
2S135AC08100	ANDERSON RICHARD J JR	22630 SW 93RD TER	TUALATIN	OR	97062
2S135CD00100	ALVSTAD RANDALL & ALVSTAD KAREN	23515 SW BOONES FERRY RD	TUALATIN	OR	97062
2S135AC01600	ALLISON VICKI R	8994 SW STONO DR	TUALATIN	OR	97062
2S135AD10600	ALLARD JOHN A & ALLARD KELCIE L	8885 SW IOWA DR	TUALATIN	OR	97062
	AGORIO DIANA	22790 SW 87TH PL	TUALATIN	OR	97062
2S135CD00300	AGHAZADEH-SANAEI MEHDI & ASIAEE NAHID	23745 SW BOONES FERRY RD	TUALATIN	OR	97062

# **MEETING NOTICE**

# at COMMUNITY ROOM - MARQUIS TUALATIN 19805 SW BOONES FERRY RD 7:00 pm WEDNESDAY APRIL 17, 2024

## PROPOSED:

REZONE TO "RML" w/ PLAN AMENDMENT, SUBDIVISION & ARCHITECTURAL REVIEW 2S-1-35D TAX LOTS 108 & 106 (Portion) MORE INFO: KEN SANDBLAST 503-684-0652



#### NEIGHBORHOOD MEETING AFFIDAVIT OF POSTING NOTICE

Ken Allen Name of Applicant Subject Property: Tax Lot(s) 106 (portion), 108 Tax Map(s) 2S135D Address or General Location: 9300 SW Norwood Road, Tualatin, OR

I, Ken Allen , do swear or affirm that I am (represent) the party initiating interest in a proposed Rezone (INST to RML) w/ Comp Plan Plan Map Amendment; Residential Subdivision w/ Architectural Review affecting the land located at 9300 SW Norwood Road, Tualatin, OR and that pursuant to applicable Tualatin Development Code, did on the 2nd day of April 2024 personally post the notice indicating that the site may be proposed for a Rezone (INST to RML) w/ Comp Plan Map Amendment; Residential Subdivision w/ Architectural Review application.

The sign was posted at \_\_\_\_\_ Frontage of site at 9300 SW Norwood Road, Tualatin, OR (Location of sign on property)

Map attached showing approximate sign notice location. (check if attached)


This 18 day of <u>JUNF</u> 20 24 KIN FAIV Signature

Subscribed and sworn to, or affirmed, before me this 18 day of June , 2024

STATE OF OREGON

SS

County of Washington Clacks



Sand ann	TO	Ewall
Jotary Public for the State of		

County of <u>Clackamas</u> My Commission expires: <u>September 19, 10</u>25

#### NEIGHBORHOOD MEETING AFFIDAVIT OF MAILING

Ken Allen \_\_\_\_\_ being duly sworn, depose and say that on the <u>1st</u> I. \_\_\_\_ , 2024 I caused to have mailed to each of the persons on the attached day of April list a notice of a meeting to discuss a proposed development at \_\_\_\_\_9300 SW Norwood Road, Tualatin , a copy of which notice so mailed is attached hereto and made a part hereof.

I further state that said notices were enclosed in envelopes plainly addressed to said persons and were deposited on the date indicated above in the United States Post Office with postage prepaid thereon.

STATE OF OREGON SS County of Washington Checkawas

Notary Public for the State of <u>Oregon</u> County of <u>Clackanes</u>

My Commission expires: September 19 2025

## APRIL 17TH, 2024 NEIGHBORHOOD DEVELOPER MEETING



## WWW.NORWOODHOUSING.COM KEN ALLEN, DEVELOPER




feedback@norwoodhousing.com norwoodhousing.com 

# NORWOOD AGENDA TONIGHT

OVERALL VIEW OF VISION
 REVIEW CONCEPT SITE PLANS

 SAMPLE HOUSING TYPES
 REVIEW OF APPLICATION
 TREE SUSTAINABILITY PLAN
 TRAFFIC IMPACTS & STUDY
 OPEN PUBLIC QUESTIONS

### WE LISTENED TO YOUR COMMENTS




## NORWOOD AGENDA TONIGHT

OVERALL VIEW OF VISION
 REVIEW CONCEPT SITE PLANS

 SAMPLE HOUSING TYPES
 REVIEW OF APPLICATION
 TREE SUSTAINABILITY PLAN
 TRAFFIC IMPACTS & STUDY
 OPEN PUBLIC QUESTIONS

### WE LISTENED TO YOUR COMMENTS

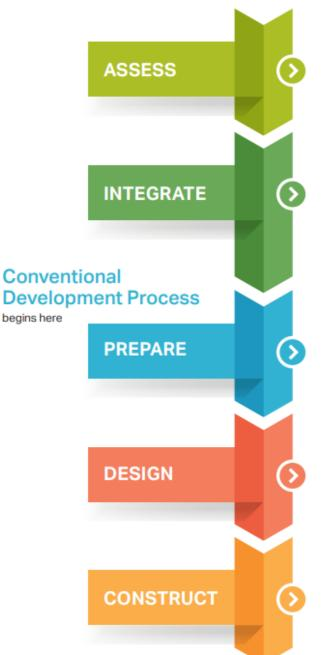


NORWOOD AGENDA TONIGHT

OVERALL VIEW OF VISION
 REVIEW CONCEPT SITE PLANS

 SAMPLE HOUSING TYPES
 REVIEW OF APPLICATION
 TREE SUSTAINABILITY PLAN
 TRAFFIC IMPACTS & STUDY
 OPEN PUBLIC QUESTIONS

## Sustainable Development Process



#### **SUSTAINABILITY** ECOLOGICAL Transportation patterns Topography Natural resources Soils/geothermal

Alternate modes Impact and capacity Paving materials Building materials

## COMMUNITY

Hydrologic Solar/wind

Health Livability Balance Habitat Multi-use Sustainability Long term

Zoning

Easements

DUE DILIGENCE Site/topography Code/parking

## ANALYSIS Market

Economic Transportation Code

#### PLANNING Schemes Concept plan Site plan

HORIZONTAL Streets Utilities Landscape

VERTICAL

Housing Commercial Retail Etc.

# NORWOOD AGENDA TONIGHT

1. OVERALL VIEW OF VISION 2. REVIEW CONCEPT SITE PLANS **3. SAMPLE HOUSING TYPES** 4. REVIEW OF APPLICATION 5. TREE SUSTAINABILITY PLAN 6. TRAFFIC IMPACTS & STUDY 7. OPEN PUBLIC QUESTIONS

## SUSTAINABLE PRINCIPLES

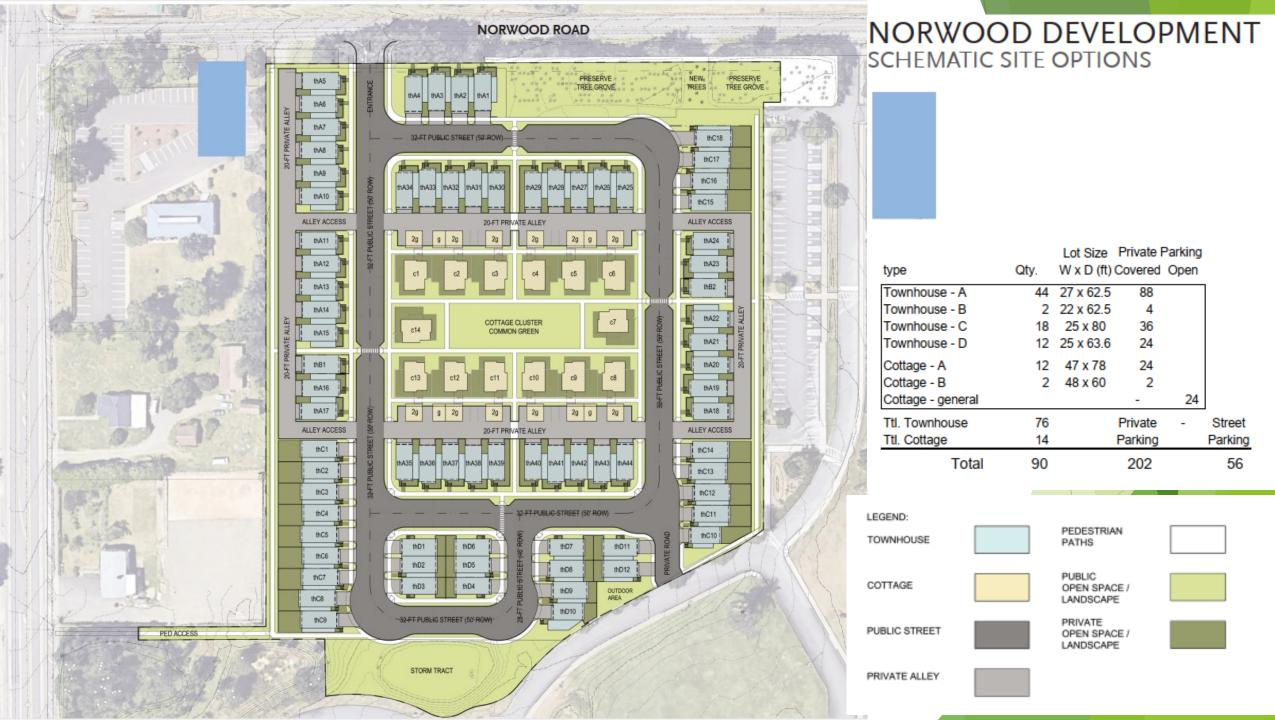
## Mix of land uses

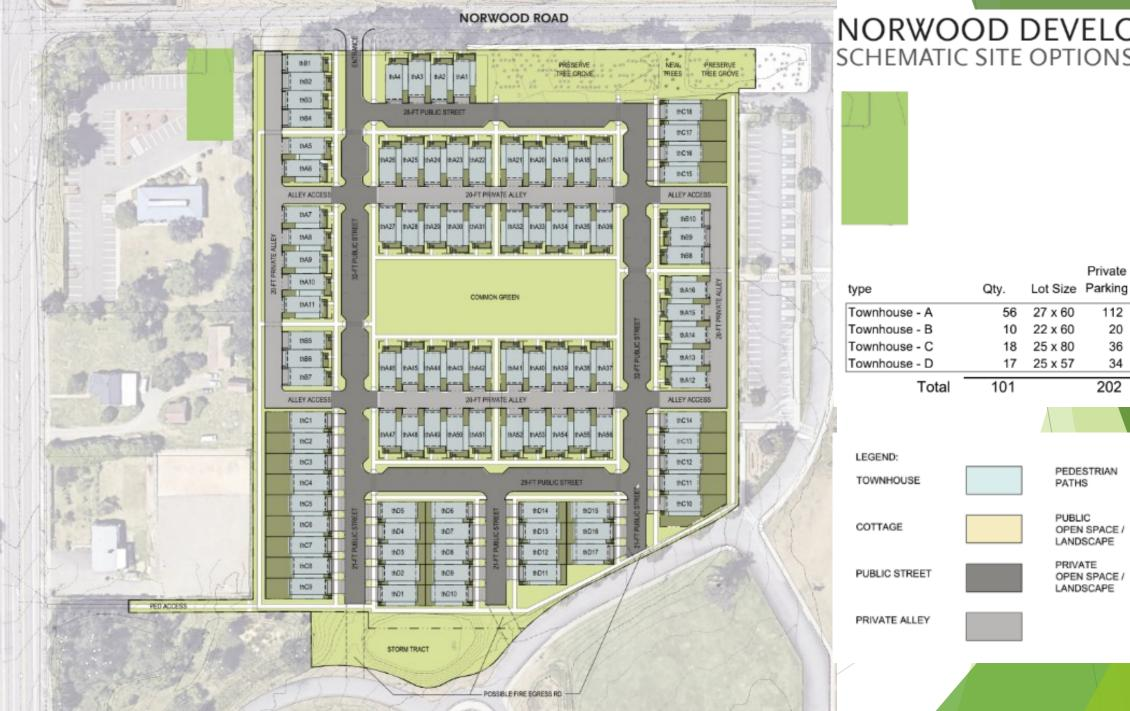
- Housing Choices
- Walkability
- Open Space
- Transportation
- Integrate Eco Systems
- Watershed Health
- Reuse, Recycle, Regenerate
- Green Building
- Work Together

## SUSTAINABLE PRINCIPLES

# GABE HEADRICK TO REVIEW HOUSING PLANS

# ATTAINABLE HOUSING OPTIONS ATTACHED TOWNHOMES DETACHED COTTAGE HOMES





## NORWOOD DEVELOPMENT SCHEMATIC SITE OPTIONS

Private

112

20

36

34

202

PEDESTRIAN

OPEN SPACE /

OPEN SPACE /

LANDSCAPE

LANDSCAPE

PRIVATE

PATHS

PUBLIC

Street

Parking

55



TOWNHOUSE C - STREET VIEW



COTTAGE CLUSTER VIEW

# REQUEST FROM CITY

KEN SANDBLAST TO REVIEW APPLICATION WITH CITY 1) DOWN ZONE TO RML 2) COMP PLAN AMENDMENT 3) SUBDIVISION AND ARCH REVIEW



Planning | Engineering | Surveying

## **Neighborhood / Developer Meeting**

April 1, 2024

RE: 9300 SW Norwood Road Tualatin OR 97062 Proposed: Rezone from Institutional to RML (Medium Low Density Residential) with Comprehensive Plan Map Amendment and Subdivision for Residential Housing with Architectural Review

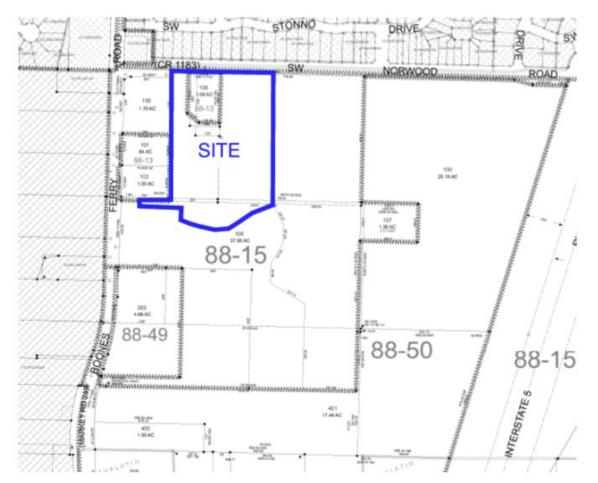
Dear Property Owner/Resident:

Westlake Consultants, Inc. is representing Norwood Horizon Holdings for the property located at 9300 SW Norwood Road, Tualatin, OR 97062. The site is approximately 9.3 acres in size and includes Tax Lot 108 (1 acre) and a portion of Tax Lot 106 (8.3 acres), both on Tax Map 2S135D – see maps provided on the reverse side of this letter – and visit our project website:

## We're Listening | SW Norwood Rd NORWOODHOUSING.COM

As per the series of community meetings we have held since last August discussing this site, we will be applying for formal land use approvals (i) rezoning from Institutional to Medium Low Density Residential (RML), including a comprehensive plan map amendment, (ii) subdividing the site for residential homes, and (iii) architectural review of the proposed housing. Prior to applying to the City of Tualatin, we would like to take the opportunity to discuss the proposal in more detail with you.

SITE LOCATION MAP









# TREE PRESERVATION

## TODD PRAGER TO REVIEW TREE PRESERVATION PLAN



# TRAFFIC IMPACT PLANNING

JENNIFER DANZIGER TO REVIEW TRAFFIC IMPACT PLAN Transportation
 Impact Analysis (TIA)
 Overview
 JENNIFER DANZIGER
 April 17, 2024

# **Topics of Today's Presentation**

- Why a Transportation Impact Study?
- Types of Studies
- Study requirements and assumptions
- Findings

# Why do a Traffic Study?

- A traffic study may be required by the City of Tualatin when a land development project or zone change is proposed.
- The purpose of the study is to demonstrate that the transportation facilities in the vicinity of the proposed development can accommodate the new traffic added by the proposed development.

# **Types of Studies**

- A *Trip Generation and Distribution Description* describes how much new traffic would be added by a proposed development and what routes it would use.
- A *Transportation Impact Analysis (TIA)* is a more detailed study that looks at how a proposed development would affect the safety and operations of the transportation network.
- A *Transportation Planning Rule (TPR) Analysis* examines the long-term impacts of a proposed zone change to ensure consistency between the land use and transportation elements of the City's Comprehensive Plan.

# When is a Traffic Study Required?

- A *Trip Generation and Distribution Description* is generally required for projects that will add more than 100 new vehicle trips per day to the transportation network.
- A *Transportation Impact Analysis (TIA)* is generally required for projects that will add more than 500 new vehicle trips per day or 60 new vehicles trips during busiest hours of the day (typically morning and evening commute times) to the transportation network.
- A *Transportation Planning Rule (TPR) Analysis* is required for a proposed zone change that will potentially generate more trips than the existing zoning.

# **General TIA Requirements**

- A study area defined by the affected agencies
  - All proposed site access points.
  - Intersections where more than 500 additional daily trips or 60 additional peak hour trips will be added by a proposed development.
  - Walking and cycling routes to nearby transit stops and schools.
- Traffic volumes Morning and Evening Peak Hours
  - Existing condition
  - Trip generation for proposed development using industry standard trip rates
  - Forecast conditions without and with the proposed project for the opening year of the development

# General TIA Requirements (continued)

## Safety

- Review of historical crashes in a study area
- Assessment of sight distance at accesses
- Evaluation of possible safety improvements such as turn lanes or a traffic signal
- Intersection Operations
  - Delays and capacity utilization which are compared to mobility standards established by the roadway/intersection owner (typically Tualatin, Washington County, or ODOT)
  - Queues at intersections and driveways that could affect operations and safety

# Data Collection

- Traffic Counts
  - Morning peak period typically 7:00 to 9:00 AM
  - Evening peak period typically 4:00 to 6:00 PM
  - Collected on a midweek day (Tues-Thurs) when school is in session
  - Busiest hour in each period is used for analysis
- Safety Data
  - Five years of reported crash data at each study intersection
  - Sight distance measurements at each proposed site access

# **General TPR Analysis Requirements**

## Traffic volumes

- Trip generation for existing zoning and proposed zoning based on a "reasonable worst-case" development scenario - this may not be what is proposed for the development
- Forecast conditions for the existing and proposed zoning for a planning year of the development that corresponds with the forecast year for the City's Transportation System Plan
- Intersection Operations



## THANK YOU

NEXT STEPS! CITY PLANNING COMMISSION REVIEW May & June 2024





The Norwood Project - Neighborhood Meeting 7:00 pm Wednesday, April 17, 2024 Community Room - Marquis Tualatin 19805 SW Boones Ferry Rd. Tualatin, OR 97062
--

# Sign-In Sheet

Name	Address	Phone	E-mail
JULE HERRONIMUS	78-20 5M GODTE	5 03715-7562	JUNUHE READLOOM
Julie Cooper	9390 SW IDWA DR-		îu dau înur e het mail em
A the Barnes			Durida hustras number of a
Damus O. Neal	22625 SW 9 gruterace,	503-512-2742	5U3-512-2792 DTCME 99 Q CONCaST WAT
Nick Parsons	23050 SIN BOONEDE The Bridge	971-23-228	The Bridged by reh NW FRI
Christel Veri	MAN	503-449-5696	SD3-449-5696 RE. VRALA & RONNERSDINC 1 - CON
Las No Cuil	12 CTG. NO olute	april 609	602 W22 finery Janah con
Linde Simmons	& impit Cusoffee	Et-169(E025)	liso/602/ Lesimonin is 2 1/ Et-199(602)
Hully Stuert	9238 SU Iowa Dr.	502-473-68	SUD-473289 hollutarmOSESMail.
Julie welborn	22885 SW Verwillion Dr	513 88596	513 8859633 rand yij we june com
Rose Toler	22595 SW 87MPL	503-475-56 43	503-475-56 43 rose, to ber @, gmail. co.
Holly Gray	11,9495 Sw Norwood Rd	714-554-35796	0
Attacher Juhas-Howe	5	14-293 3961	hyuhashowe Dad. com



## Neighborhood Meeting Notes The Norwood Project – 9300 SW Norwood Road, Tualatin

Meeting Date: Meeting Location:	Wednesday, April 17, 2024, 7:00 p.m. Community Room at Marquis Tualatin, 19805 SW Boones Ferry Rd			
Project Proposal:	Rezone of 8.3 acres from IN to RML to match existing 1 acre of RML land 95 units Residential Housing: Townhomes and Cottage Cluster New public streets with 28 and 32 feet of paving; on-street parking Private shared alley access easements Tree preservation on Norwood Road frontage			
Land Use Applications:				
	Rezone & Comprehensive Plan Amendment Subdivision			
	Architectural Review			
Project Team:	Ken Allen, Norwood Horizon Holdings, LLC (Applicant) Gabe Headrick, Steelhead Architecture (Design)			
	Ken Sandblast, Westlake Consultants, Inc. (Planning)			
	Todd Prager, Arborist (Tree Preservation) Jennifer Danziger, Lancaster Mobley (Traffic)			
Attendees:	A list of attendees is attached.			

## Ken Allen, Norwood Horizon Holdings, LLC – Project Developer/Applicant

Ken began the meeting at 7:00 p.m. and reviewed the agenda and explained the meeting format and process for the Q & A period. A slide show presentation provided visual representation of the project site and proposed housing. In addition, schematic illustrations of the proposed housing types (elevations), floor plans and site plan were posted in the meeting room for attendees to view.

Ken provided an overview of the community outreach that has occurred for The Norwood Project to date. Over the past year, multiple community meetings have been held to present ideas and gather input from neighbors and property owners in the vicinity of the proposed project. The project includes a proposed mix of Townhomes and Cottage Cluster units on the 9.3-acre site. As the developer, Ken explained that the approach to planning and development of the site involves key principles of sustainability, including taking into account the social, economic, and environmental factors throughout the process.

## Gabe Headrick, Steelhead Architecture

Gabe provided an overview of the proposed housing types and neighborhood design:

- Housing options in a variety of sizes, types.
- Townhomes that are "alley-loaded" with the garage located at the back side of the unit to allow for street parking in front.
- Units with front-loaded garages and private backyard space.
- Front stoops that will encourage neighbors to engage with each other.
- Common green space.
- Walkable neighborhood design—less car-centric.
- Cottage Cluster units ranging from 900 to 1,800 square feet, most with garages.
- Parking will accommodate needs on site—Townhomes will each have 2 spaces, Cottages will have 1 or 2. On-street parallel parking on streets and in some alleyways.
- The designs and elevations are <u>preliminary</u> but do provide an example of the massing on the site.

## Ken Sandblast, AICP -- Westlake Consultants, Inc.

Ken gave an overview of the Land Use applications that will be required for approval of the proposed project:

- Zone Change from Institutional (IN) to Residential Medium Low Density (RML) and Comprehensive Plan Map Amendment— The project site consists of 1 acre of land zoned RML and 8.3 acres currently zoned IN. The proposal includes rezoning the 8.3 acres to allow for housing development. This proposed zone change would reduce the intensity of the zoning on the 8.3-acre portion.
- The Comprehensive Plan Map Amendment is needed to ensure consistency with the City's overall land use plan.
- Subdivision—To create lots that meet the City's zoning requirements.
- Architectural Review—As this proposal includes some innovative design features, it may not meet the City's Clear and Objective standards. As a result, the project will likely require review by the Architectural Review Board.

## Todd Prager, Consulting Arborist -- Todd Prager & Associates, LLC

- Main focus is on preserving trees along Norwood Road frontage. In particular, it is important to avoid disturbance of the edges of the tree grove, as it has become a cohesive grouping of trees.
- Locating site access at the western end of the site's Norwood frontage will avoid disturbing the tree grove.

11

- The plan includes removal of the existing driveway into the site and planting new trees in that area.
- Norwood Road improvements could be an issue. As a result, Todd's recommendation is to move the sidewalk as far north as possible and place any public utilities under the sidewalk, rather than in an easement behind the sidewalk.

## Jennifer Danziger, Sr. Transportation Engineer – Lancaster Mobley

- A traffic study will be required by the City of Tualatin to demonstrate that transportation facilities in the vicinity of the proposed development can accommodate new traffic generated by the development in terms of volume and safety.
- The study will also look at thresholds for a turning lane and signal at Boones Ferry and Norwood, and will analyze the queuing impacts of these possible mitigation improvements.
- Data will be collected during the a.m. and p.m. peak hours on days that best represent the typical pattern of traffic for the area.
- Both the City of Tualatin and Washington County will be involved in the traffic analysis, as the roads are County roads.
- The traffic analysis will also take into account other planned projects that will be coming online in the future.
- A Transportation Planning Rule (TPR) Analysis will be required due to the proposed Zone Change and Comprehensive Plan Map Amendment. This analysis will examine long-term impacts of the proposed changes.

## **Issues/Questions and Responses**

## Q: (Julie Heironimus) Will you be taking into account the existing traffic heading to Wilsonville on Norwood? Will you use "tube" car counters?

A: (JD) We will do visual turning movement counts and they will capture cut-through traffic, as well as type of vehicle and pedestrians. (Tubes can't count those things.) (KA) We would like to have a signal at that location; Autumn Sunrise is also supportive of a signal at that location.

## Q: (Tim Neary) It is important to neighbors to have a second access point through Horizon. Will there be one?

(KA) We will be considering that and discussing it with Horizon School, however, in the event Horizon gives permission to allow access, there are issues of public traffic moving through private property. Typically, public traffic needs to stay on public streets.

(JD) A new signal at Boones Ferry / Norwood would take pressure off of the access point, reducing the need for a second access.

## Q: (Dan O'Neal) Does the traffic survey pay attention to type of vehicle?

(JD) Yes, we will track the vehicle classes; the data will be available in the report. (KA) Autumn Sunrise is putting a signal at Boones Ferry, south of Plambeck Terrace.

## Q: (Nick Parsons/Bridge Church) Will the sewer be coming up in Norwood for this project?

(KS) The sewer line will come from the south.

(KA) This information will be looked at and made available on the website.

## Q: (Cheryl Veall) I live on Norwood. People go to 65<sup>th</sup> to exit. Will traffic counts take those cars into consideration?

(JD) The City may ask for that to be done. The study will look at that route; if the thresholds are met, we will include it in the study.

(KA) The traffic study scoping letter will define that. If this proposed project is causing problems, changes may be made.

## Q: (Holly Stuart) Would it be appropriate to put the utilities where the driveway will be removed?

(TP) We would prefer to avoid any disturbance there as that could impact the existing trees.

(KS) The utilities serving the lots will be brought into the site where the new road is to be located.

## Q: Will the Sequoia trees be removed?

(KA) There will be some tree removal for the new road entrance into the site. Effort will be made to preserve as many trees as possible.

## Q: (Heather H.) When will the road improvements be done? I live at the NE corner of Norwood and Boones Ferry Rd.

(JD) If a signal goes in, there will be widening of the road. If the signal is not required, the road would remain one traffic lane in each direction.

(KS) Construction of site and road improvements could begin possibly next summer (2025); The project has 10-12 months of planning and engineering to be completed prior to any construction.

## Q: (Heather H.) Are road improvements done first, or are the homes built?

(KA) Once the land use decision is issued, it will have a set of Conditions of Approval that must be satisfied. Roadway improvements will be included as a condition of approval.

Both onsite and offsite improvements will be done concurrently. Construction of homes would not begin until road improvements are completed.

## Q: (Holly S.) Is the driveway on Norwood too close to Bridge Church?

(JD) Norwood is classified as a Collector and has driveway spacing requirements of 100-150 feet. If that requirement cannot be met, it's possible we could request an exception to the spacing in order to preserve the trees.

## Q: We should have a park there.

(KA) We are balancing green space with the economics of the project. It is our understanding that there is a park planned just across Boones Ferry that will serve the vicinity.

(GH) The proposed common green space will be available for all residents. The project includes a generous amount of green space in comparison to typical housing developments.

## Q: Is it possible to change the speed on Norwood? Having two different speeds causes issues.

(JD) As Norwood is a County road, they have the jurisdiction and would make that decision.

## Q: (Holly Gray) Will all of the kids go to Tualatin High School? Will there be a flashing light crossing put in?

The proposed project is located within the Sherwood School District, so residents will attend schools in that district.

(JD) A previous study looked at a possible midblock crossing. The City might look at that, but it would not be part of this project.

# Q: (Cheryl V.) Regarding parking, the Villebois development has a similar layout, and when cars park on both sides of the street, only one vehicle lane is passable. Will that be the case here?

(KS) The project includes streets with 32-feet-wide paving, which allows parking on both sides of the street and keeps both travel lanes passable.

(JD) The travel lanes would be 10 feet wide each, and there would be 6 feet for parking along each side of the road.

## Q: (Nick/Bridge Church) We have had some discussion about the roadway near the exit. Can the new road (entrance) be moved to the center of the site?

(KA) It is preferable to keep the new access/ street entrance away from the tree grove. (JD) The traffic study will look at queuing to determine if there are issues.

## Q: (Cheryl V.) If the plan for cottages doesn't work, when will we find out?

(KS) At this time, the plan is to move forward with the cottage cluster concept. The application package will include the details of the proposal and be available at the time of submittal to the City.

## Q: (Holly S.) Who will be reviewing the proposal? Are they informed?

(KA) All departments of the City of Tualatin will review the application package. In addition, Washington County will review the transportation aspects of the proposal.

# Q: (Julie H.) The four townhouse units on Norwood—are they still part of the plan? Will traffic block them in? The appearance along Norwood isn't as nice (with the homes instead of the trees).

(KS) There is a required setback that will keep the townhomes away from the road. If the trees can be preserved along Norwood, the homes will be behind them and not as visible from the road. Those townhomes will have driveways onto the new on-site street—they will not enter Norwood directly.

(JD) Sight distance for the new road intersection with Norwood will be evaluated.

## Q: It looks like a lot of trees are being removed.

(KA) The tree inventory has not been done yet and the specific trees needing to be removed have not been identified. We will attempt to save as many trees as possible.

The meeting concluded at approximately 8:45 p.m.



## **NORWOOD PROJECT**

9300 SW Norwood Road

Pre-Application Meeting Summary – February 28, 2024

Thank you for discussing your proposed project. Below you will find a summary of our discussion points. If there is anything else from our meeting that you wish to document, please respond with your notes as well. Thank you.

Please Note: TDC 32.110. [...] The pre-application conference is intended to be a tool to assist applicants in navigating the land use process, but is not intended to be an exhaustive review that identifies or resolves all potential issues, and does not bind or preclude the City from enforcing any applicable regulations or from applying regulations in a manner differently than may have been indicated at the time of the pre-application conference.

## **Required Land Use Reviews**

Submit all application materials electronically via eTrakit: <u>https://permits.ci.tualatin.or.us/eTrakit/.</u>

## Neighborhood/Developer Meeting

Holding a Neighborhood/Developer meeting is required for Plan Map Amendment (Zone Change) and Type II Subdivision applications.

Neighborhood/Developer meetings should generally be held no more than six months prior to application. This meeting is to be held in-person within the City of Tualatin boundaries. More detailed information about this meeting, is online here: <u>https://www.tualatinoregon.gov/planning/neighborhooddeveloper-meeting-information-packet</u>

Applicants are responsible for mailing and posting notice of the Neighborhood Developer meeting. The City can provide a list of addresses for your notice letters for a \$35 fee. Address list requests can be made by emailing: planning@tualatin.gov.

Be sure to email the meeting invite to planning@tualatin.gov.

## Plan Map Amendment (Zone Change):

Applicant-initiated Plan Map Amendment is a Type <u>IV-A</u> Lane Use process – See Tualatin Development Code Chapter <u>32.240</u>

- Decided by City Council
  - An advisory recommendation is sought with the Tualatin Planning Commission prior to a City Council hearing. The applicant team is invited to attend and share information at this meeting, as are members of the public, but it is not a formal hearing.
- Completeness Review: 30 Days
- Within 45-days of determining an application is complete, a public hearing date will be set before the City Council. Council meetings are held on the 2<sup>nd</sup> and 4<sup>th</sup> Monday of each month, beginning at 7:00 PM.

- Application packet: <a href="https://www.tualatinoregon.gov/planning/plan-map-amendment-pmaplan-text-amendment-pta-instructions">https://www.tualatinoregon.gov/planning/plan-map-amendment-pmaplan-text-amendment-pta-instructions</a>
  - Plan Map Amendment fees can be found in the Fee Schedule
- An example of a recent Plan Map Amendment application can be found on the Projects Page here: <u>https://www.tualatinoregon.gov/planning/pma-21-0001-tualatin-heights-apartments</u>
  - For Council recording and packets: <u>https://www.tualatinoregon.gov/citycouncil/city-council-meeting-358</u>

Plan Map Amendments require extensive narrative findings to the approval criteria listed in <u>TDC 33.070(5)</u> with supporting evidence including:

- Prove adequate capacity and improvements are identified within master plans for public sanitary sewer, stormwater, water, and transportation systems. If greater capacity or alternate improvements are required, identify those needs.
- A Transportation Planning Rule (TPR) analysis in support of the proposed upzone in residential density.
- Please work with us in advance of application submittal regarding this site to coordinate a plan that can be successful. This is especially needed for modifications compared to master plans of other special requests for consideration.
- A development agreement may be a consideration
- Further comments regarding the available systems are under Public Utilities below.
- Service provider letter from the Sherwood School District.
- Response to Oregon Statewide Planning Goals, Oregon Administrative Rules, Metro Chapter 3.07 Urban Growth Management Functional Plan
- Response to applicable Tualatin Development Code criteria;
  - <u>Chapter 32:</u> Procedures
  - o Chapter 33.070: Plan Amendments
  - Chapter 41: Medium Low Density Residential Zone (RML)
  - Chapter 49: Institutional Zone (IN)
- Response to applicable goals and policies (including housing development goals) found in the current <u>Housing Needs Analysis</u> and <u>Tualatin Comprehensive Plan</u> including Chapter 3 and 10 which states:
  - POLICY 1.1.3. Conduct the planning process with adequate input and feedback from citizens in each affected neighborhood
  - POLICY 3.1.1 DENSITY. Maintain a citywide residential density of at least eight (8) dwelling units per net acre.
  - Policy 3.2.1 Housing Type Diversity Support development of townhomes, duplexes, triplexes, quadplexes, cottages, courtyard housing, accessory dwelling units, single story units, senior housing, and extended family and multi-generational housing in all residential zoning districts.
  - GOAL 3.5 HOUSING AND TRANSPORTATION. Encourage development and redevelopment in Tualatin that supports all modes of transportation, including walking, biking and mass transit.
  - POLICY 3.7.1 ENVIRONMENTAL PROTECTION. Housing and residential growth policies will be evaluated for consistency with the environmental protection goals and policies of Chapter 7 (Parks, Open Space, and the Environment).
  - <u>Medium-Low Density Residential Planning District (RML)</u>: This district supports household living uses with a variety of housing types at moderately low densities. This district is primarily oriented toward middle housing types including attached dwellings, multi-family development, and manufactured dwelling parks.
  - <u>Institutional Planning District (IN)</u>: The purpose of this district is to provide an environment exclusively for, and conducive to, the development and operation of religious institutions,

schools, public parks, and related uses, in a manner that is harmonious with adjacent and nearby residential, commercial, or manufacturing planning districts and uses.

The district is intended to accommodate large-scale campus style developments, owned and operated by governmental or nonprofit entities, consisting of multiple structures or facilities, which may serve multiple purposes and provide multiple services to the community.

## **Subdivision**

Type II Land Use Decision – See Tualatin Development Code Chapter 32.220

- Decided by City Staff
- Completeness Review: 30 Days
- Staff issues Notice of Application after application is deemed complete:
  - o 14-Day Comment Period
  - $\circ$   $\;$  Those who comment gain standing for potential appeal
- Decision shared with applicant and property owner within 60 days of a complete application
  - Appeal Period: 14 Days
- Application Packet: <a href="https://www.tualatinoregon.gov/planning/partition-par-subdivision-sb-and-property-line-adjustment-pla-instructions">https://www.tualatinoregon.gov/planning/partition-par-subdivision-sb-and-property-line-adjustment-pla-instructions</a>
  - Subdivision fees can be found in the Fee Schedule
- Examples of Subdivision applications are found on the Projects Page: <a href="https://www.tualatinoregon.gov/projects?term">https://www.tualatinoregon.gov/projects?term</a> node tid depth=All&field project status value=All&fi eld project type tid=110&keys=

Criteria to address in the narrative submittal include:

#### Tualatin Development Code

TDC 32: Procedures TDC 33.110: Tree Removal TDC 36: Subdividing, Partitions, and Property Line Adjustments TDC 42: Medium Low Density Residential Zone (RML) TDC 73A: Site Design, 73B: Landscaping Standards, 73C: Parking Standards, and 73D: Waste and Recyclables Management Standards TDC 74: Public Improvement Requirements TDC 75: Access Management

#### **Required Service Provider Letters**

Clean Water Services will comment on additional natural resources, through their Review process. The Service Provider Letter from CWS is a requirement of a complete land use or Engineering permit submittal. For more information, see <u>https://dynamic.cleanwaterservices.org/Forms/PreScreen</u>. This letter will specify any required wetland and buffer mitigation.

Coordination with Tualatin Valley Fire & Rescue, the City's emergency and fire protection services, is required as part of a complete land use process. To obtain a service provider letter for proposed development, please work directly with TVF&R: <u>https://www.tvfr.com/FormCenter/Public-Records-7/Service-provider-permit-for-Tualatin-73</u>

Coordination with Republic Services, the City's waste disposal service, is required as part of the Architectural Review process. To obtain a service provider letter for proposed development, please work directly with Kelly Herrod, Operations Supervisor; <u>kherrod@republicservices.com</u> (503) 404-4181.

#### **Tree Removal**

- Tree removal, if proposed, is reviewed under the SB application.
- A tree preservation plan and a tree assessment report prepared by a certified arborist are required to address the approval criteria for tree removal found in <u>TDC 33.110(5)</u>.
- Trees have been a major concern raised by community members and decision-makers. While our code is broadly permissive on the issue of tree removal, documenting compliance with section is likely to be especially important.

#### **Highlighted Design Standards**

- Basalt Creek Parks & Recreation Plan identifies a 12' bike & pedestrian pathway off street in ROW along Norwood Road.
- Single Family Dwelling, Duplexes, Townhouses, Triplexes, Quadplexes, and Cottage Clusters following Clear and Objective Standards are subject to a Type I Architectural Review.
  - Architectural Review Single Family (ARSF) Application: <u>https://www.tualatinoregon.gov/planning/architectural-review-single-family-residential-arsf-application-information-packet</u>
  - The ARSF Type I review and associated fees are required for each building.
- <u>TDC Chapter 41</u> Medium Low Density Residential Zone (RML)
  - o <u>TDC 41.220 Housing Types</u>
    - Townhouse A dwelling unit constructed in a row of two or more attached units, where each dwelling unit is located on an individual lot or parcel and shares at least one common wall with an adjacent unit.
    - Cottage Cluster. A grouping of no fewer than four cottages per acre that includes a common courtyard, subject to the provisions of <u>Chapter 73A</u>.
  - o TDC 41.300 Development Standards
    - Densities, lot sizes, setbacks, structure heights, lot coverages, etc.
- <u>TDC Chapter 73A</u> Site Design Standards
  - <u>TDC 73A.110</u> Clear and Objective Residential (<u>Type I</u>) Design Standards
  - <u>TDC 73A.150</u> Clear and Objective (<u>Type I</u>) Cottage Cluster Design Standards
- <u>TDC Chapter 73B</u> Landscaping Standards
  - o <u>TDC 73B.080</u> Minimum Landscaping Standards for All Zones
  - o TDC 73B.090 Minimum Standards Trees and Plants
- <u>TDC Chapter 73C</u> Parking Standards
  - Attached is Tualatin's temporary guidance on Climate-Friendly and Equitable Communities parking mandates.
  - o <u>TDC 73C.130</u> Parking Lot and Driveway and Walkway Minimum Requirements
- <u>TDC Chapter 73D</u> Waste and Recyclables Management Standards
- <u>TDC Chapter 73G</u> Masonry Wall Standards
  - Masonry wall standards are broadly applicable, as described in TDC73G.020 where a subdivision or partition has access-restricted lot lines abutting arterials, collectors, and highways in the RL or RML zones.
  - Alternative masonry wall design proposals may be reviewed through the Architectural Review process in <u>TDC Chapter 33</u>. Approval or denial is based upon the criteria set forth in <u>TDC 33.020(5)</u>.

## **Public Utilities and Other Site Development**

## **Plan Map Amendment**

Submit:

- Supporting calculations and documents proving adequate capacity of existing public sewer, stormwater, water, and transportation systems including improvements identified within master plans or identify necessary improvements greater than current master plans.
- A Transportation Planning Rule (TPR) analysis in support of a proposed upzone of residential density.

#### Land Use For Any Division and Architectural Review Application Submittal Requirements:

Below is a summary of potential public facility requirements. Staff encourages applicants to coordinate with Engineering staff *before* submitting an Architectural Review application. Supply draft supporting materials with associated proposed plans to obtain staff feedback to further learn likely requirements and refine your submittals.

- Public Improvement Plans identifying existing and proposed public improvements required by TDC <u>74</u> and <u>75</u> with narrative demonstrating compliance with applicable sections.
- A traffic study per <u>TDC 74.440</u> is required to be provided by the applicant and furnished to the City as part of the development approval process in conformance with the City's traffic study guidelines: <u>https://www.tualatinoregon.gov/engineering/tualatin-traffic-study-requirements</u>.
  - Coordination and scoping with the City Engineer is required before submittal of the application. Mike McCarthy, City Engineer <u>mmccarthy@tualatin.gov</u> (please copy <u>tdoran@tualatin.gov</u>) or call (503) 691-3674.
  - City staff will coordinate with applicable agency/jurisdictions such as Washington County and ODOT
    - ODOT is likely to require proportional fee for an identified project at the SW Boones Ferry Road and I-5 interchange.
  - Show access easements between this development for adjacent lots to the west (east of SW Boones Ferry Road, south of SW Norwood Road).
- Hydraulic Modeling is required for over 48,300 square footage of new building area, 870 gallons/acre/day use, and/or more than 49 residential units. Hydraulic Modeling must verify adequate capacity of the existing public system as the current water master plan identifies potential deficiencies or it will indicate improvements required with the development. Requests are welcomed before submittal of the land use application to assist your understanding of requirements. Additional modeling after land use may be required. Request Hydraulic Modeling via eTrakit

<u>https://permits.ci.tualatin.or.us/eTrakit/.</u> When submitting a modeling application include:

- Requirements/alternatives allowed by TVF&R. Apply for a TVF&R service provider letter via <u>https://www.tvfr.com/FormCenter/Public-Records-7/Service-provider-permit-forTualatin-73</u>.
- Hydrant flow test results. Request testing using this link: <u>https://www.tualatinoregon.gov/publicworks/hydrant-flow-tests</u>. For questions contact Terrance Leahy, Water Division Manager, (503) 691-3095; <u>tleahy@tualatin.gov</u>.
- After submittal Staff will coordinate with you regarding any further fee payment per the current fee schedule.

#### **Required Public Street Improvements:**

• Per TDC 74.210, 74.420, 74.425, 74.430, public street dedication and improvements must meet the *preferred* street cross-sections. Exceptions to these standards may be granted by the City Engineer. To be granted an exception the alternate dedication and improvement must provide equivalent safety, mobility, and connectivity to the *preferred* standard and be justified due to existing development,

topographical, or other constraints. Staff recommends discussing a request for exemption before submittal of the application.

- Evaluate adjacent existing public sidewalks, driveways, and any ramps to assure conformance with ADA/PROWAG specifications and/or include with your proposal of improvement of any out of compliance locations.
- Dedication and up to full depth construction of public streets adequate to serve the development and provide connectivity.
  - Internal streets must match <u>Tualatin's Local Street cross-section</u>. Requested modifications under TDC <u>74.430</u> must be approved by the City Engineer.
  - SW Norwood Road is a Major Collector under Washington County jurisdiction:
    - Minimum ROW dedication of 45 feet from centerline (37 + 1 for Tualatin planter + 7 for the multi-use path).
    - The C-1 County standard includes a 5-foot-wide planter strip with a 5-foot-wide sidewalk.
    - The additional width enables the Tualatin requirements of a 6-foot-wide planter strip and 12-foot-wide multi-use path matching
      - Tualatin's Major Collector cross-section
      - Basalt Creek Parks & Recreation Plan.
    - <u>https://www.co.washington.or.us/LUT/Divisions/Engineering/ConsultantResources/upload/Modded-Ordinance-738-with-Exhibits.pdf</u>
- Any additional dedication and improvements as a result of an approved traffic study. This may include, but is not limited to:
  - Public access easements for the lots west of this site to cross through the development due access restrictions and traffic issues along SW Boones Ferry Road or as otherwise approved by Washington County and the City Engineer
  - A signal at SW Boones Ferry Road and SW Norwood Road may be required and TDT creditable
  - o Turn lanes at intersections
  - o Site access potentially relocated to the east
  - Potential sidewalk connections on south side of SW Norwood Road:
    - West to SW Boones Ferry Road
    - East to Autumn Sunrise subdivision
  - Crosswalk treatments (which may include an RRFB) with connecting ramps to the north side of SW Norwood Road
- Washington County TDT credits may be available per the <u>TDT manual</u> for excess capacity beyond requirements due to the project with greater dedication and constructed width and depth than a <u>Tualatin Local Street</u>. The <u>Amended Project List</u> includes Project Number 6030 for street widening on SW Norwood Road.
- Underground existing overhead utilities unless power lines are over 50kv (then associated existing utilities may be able to remain above).
  - Work directly with PGE regarding any existing lines and poles vs what they will require to serve your site.
  - Your conversations with PGE may result in their request of special circumstances. Please provide us PGE's response early so we can provide timely feedback.
- 8-foot-wide public utility easements adjacent to rights-of-way.
  - These may be enlarged to surround fire vaults or support franchises such as PGE.
  - Retaining walls must be located outside of PUEs.
  - SW Norwood Road must maintain slopes within the PUE per Washington County code.

#### Required Sanitary Sewer Improvements:

- Public sanitary sewer mains must be constructed within public streets, adjacent to the lot, and extended adequately to serve future development. A public easement for a line and access may be allowed through the development to improve likelihood of future development obtaining gravity service.
- Propose a local plan to show how this vicinity may be served by the public system.
  - Public sanitary sewer lines exist in SW Boones Ferry Road north of SW Norwood Road and within SW Norwood Road to the east of this site.
  - Gravity flow is required.
  - Propose construction of public lines in accordance with <u>TDC 74.620(2)</u>.
  - Prove the extension of the public sanitary system has adequate depth and slope to serve all adjacent unserved upstream lots and areas.
- Evaluate downstream sanitary sewer capacity including master plan capital projects to determine if thresholds of public pipe upsizing are met by your development:
  - o <u>Master plan</u>
  - Required upsizing would include staff coordination with Clean Water Services. Discussions would include availability of any SDC credits.

#### Required Stormwater Improvements:

- One public stormwater facility is preferred to serve all the improved and modified public streets required of this development.
  - The public facility should address any subdivided residential lots, however private facilities should address private development such as apartment complexes or condominiums.
  - Tualatin allows LIDA street swales within planter strips; however, this would require approval with Washington County for SW Boones Ferry Road and SW Norwood Road.
- Coordinate with Engineering staff as how to best serve the drainage basin. The preferred goal is one or few regional public facilities which may be within deeded tracts, right-of-way, or easements.
  - $\circ$  Propose construction of public lines in accordance with <u>TDC 74.630(3)</u>.
  - TDC <u>74.320</u>, <u>74.330</u>, and <u>74.350</u>, applicable easements and tracts will be required.
  - Storm drainage lines must be installed to serve each property in accordance with City standards.
  - The storm drainage calculations must confirm that adequate capacity exists to serve the site and upstream flows of the basin. Provide a local system plan enabling gravity flow for the vicinity.
  - Stormwater plans and calculations stamped by an Oregon registered, professional engineer in accordance with <u>TMC 3-5-390(1)</u> proving proposed systems:
    - Address runoff from all new and modified private impervious areas.
    - Show each non-residential or apartment complex lot addresses their own stormwater runoff within private onsite facilities on their respective lot prior to direct connection to the public stormwater system for proposed new and modified impervious areas.
    - Treat new and modified impervious areas in accordance with <u>CWS D&CS 4.08.1.d</u> meeting phosphorous removal in accordance with <u>TMC 3-5-350</u> per the design storm in accordance with <u>TMC 3-5-360</u> and <u>CWS D&CS 4.08.2</u>.
    - Detain in accordance with <u>TMC 3-5-220</u>, <u>TMC 3-5-230</u>, and <u>CWS D&CS 4.08</u>.
    - Accommodate hydromodification in accordance with <u>CWS D&CS 4.03.5</u>.
- Conveyance calculations must show capacity up to a 25-year storm event with 100-year overland flow to the Tualatin public stormwater system in accordance with <u>TDC 74.640</u> and <u>CWS D&CS 5.05.2.d</u>.
  - Downstream evaluation ¼ mile <u>TMC 3-5-210 Review of Downstream System</u> including focus on potential erosion concerns and solutions.
  - A maximum of 82% capacity within public lines.

- If a proposed water quality facility includes infiltration in the design, a Geotech/soil/infiltration report proving infiltration rates must be submitted for a complete land use application in accordance with <u>CWS</u> <u>D&CS 4.08.3</u>.
- Demonstrate compliance with the <u>Clean Water Services' Service Provider Letter</u> conditions sufficient to obtain a Stormwater Connection Permit Authorization Letter in accordance with <u>TDC74.650(2)</u> and <u>CWS</u> <u>D&CS 3.01.2(d)</u>.

#### **Required Water Improvements:**

- Public water mains exist within SW Boones Ferry Road and SW Norwood Road
- Construct mains as determined via the hydraulic modeling request within public streets
- Master plan

## **Post-Land Use Permit Requirements**

The below listed Engineering division permits will be required after land use approval. Engineering and associated agency permits (e.g. Clean Water Services) must be issued prior to a land division plat release to the County's queue and any Building division's permit issuance.

Apply for a Washington County facility permit and include a copy of plans within the Tualatin permit set: <a href="https://www.co.washington.or.us/LUT/Divisions/Operations/Permits/rowpermits.cfm">https://www.co.washington.or.us/LUT/Divisions/Operations/Permits/rowpermits.cfm</a>

Apply for Tualatin Engineering Division permits using eTrakit: <u>https://permits.ci.tualatin.or.us/eTrakit/</u>.

The initial Engineering permit(s) application(s) must include:

- Use NAVD 1988
- One combined 22" x 34" plan set of all applicable Engineering permits attached to one Engineering permit. Include a note with other associated Engineering permits indicating which application includes the set.
- Two 22" x 34" hard copies must be delivered
- Pay fees per the <u>fee schedule</u> for any Erosion Control permit. These will be calculated after entering your square feet of disturbance within eTrakit.
  - Any Water Quality or Public Works permit must include an associated engineering estimate and deposit per the <u>fee schedule</u>.
  - Obtain an Erosion Control permit for projects disturbing over 500 square feet. In addition to Tualatin's permit if the total disturbed area is:
  - Between one and five acres, submit plans adequate to obtain a National Pollution Discharge Elimination System (NPDES) 1200-CN Stormwater Discharge Permit from Clean Water Services as an agent of Oregon Department of Environmental Quality.
  - Over 5 acres, submit plans adequate to obtain a National Pollution Discharge Elimination System (NPDES) 1200-C Stormwater Discharge Permit from Oregon Department of Environmental Quality.
  - Obtain a Public Works Permit for construction involving public right-of-way, easements, and/or public utilities.
- Obtain a Water Quality Permit for construction of new private and public plus modification of existing public impervious areas. Include:
- All wetland mitigation/revegetation required by your Clean Water Services' Service Provider Letter,
- Tualatin Development Code (TDC) <u>74.630</u> and <u>74.650</u>,

- Tualatin Municipal Code (TMC) Additional Surface Stormwater Management Standards and Permanent On-Site Water Quality Facilities <u>3-5-200 through 3-5-430</u>,
- Public Works Construction Code (PWCC), and
  - o <u>Clean Water Services' Design & Construction Standards</u> (CWS) (D&CS) including, but not limited to, Chapter 4 (PDF) – Runoff Treatment and Control.
  - o Identify all new private stormwater facilities plus conveyance within a recorded maintenance agreement based on a staff provided template.

#### Fire

- Alex McGladrey, Tualatin Valley Fire & Rescue (503) 259-1420; <u>alexander.mcgladrey@tvfr.com</u>
- Flow testing: Terrance Leahy, Water Division Manager, (503) 691-3095; <a href="mailto:tleahy@tualatin.gov">tleahy@tualatin.gov</a>

#### Fees

- Current fee schedule: <u>https://www.tualatinoregon.gov/finance/fee-schedule</u>
- For calculating SDC fees, please work with Lauren Gonzalez, <a href="mailto:lgonzalez@tualatin.gov">lgonzalez@tualatin.gov</a>

## Interim Climate Friendly and Equitable Communities Policy

In response to Executive Order No. 20-04, DLCD's adoption of Climate-Friendly and Equitable Communities parking management mandates, and Tualatin's approved extension to adopt the applicable regulations by June 30, 2024; the City has instituted a temporary procedure for an applicant to apply regulations as provided in OAR 660-012-0400, OAR 660-012-0405, and OAR 660-012-0415 through OAR 660-012-0420 to a land use application prior to June 30, 2024. This guidance does not change any City ordinances.

**QUESTION:** How can an applicant seek relief from TDC 32.160 *Application Vesting* and TDC 73C.100 *Off-Street Minimum Parking Requirements*, under Executive Order No. 20-04 and Transportation Planning Rules Chapter 660, Division 12 for land use applications submitted prior to June 30, 2024?

**RESPONSE:** On January 22, 2024 the Tualatin City Council directed staff to begin a legislative amendment to remove citywide parking minimums, adopt parking maximums in certain areas, and add certain additional regulations for parking areas over ½ acre in size. An applicant may request application of OAR 660-012-0400, OAR 660-012-0405, and OAR 660-012-0415 through OAR 660-012-0420 to a land use application submitted prior to June 30, 2024.

## To submit a request:

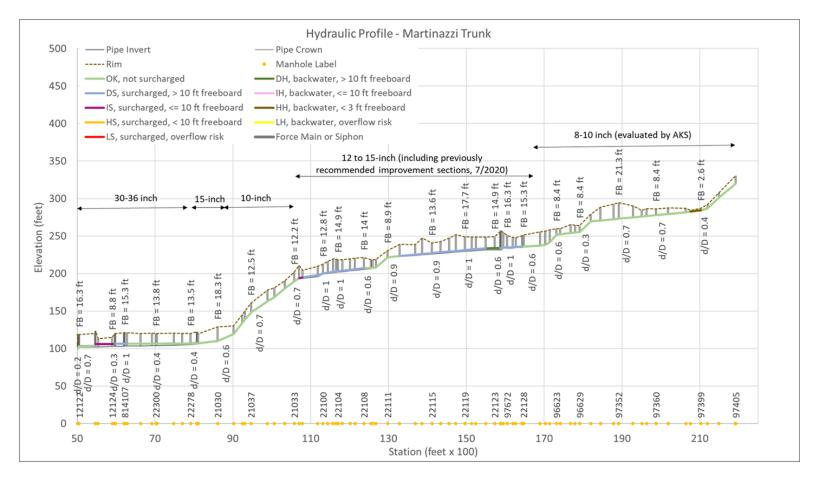
- 1. Discuss intent with assigned planner during the pre-application meeting or prior to application submittal.
- Provide narrative findings to address applicable sections of OAR 660-012-0400, OAR 660-012-0405, and OAR 660-012-0415 through OAR 660-012-0420 with your application submittal.
- 3. Written verification that the applicant desires that all applicable sections of OAR 660-012-0400, OAR 660-012-0405, and OAR 660-012-0415 through OAR 660-012-0420.

This temporary guidance is in effect until June 30, 2024 or until such time adoption of a legislative amendment to remove citywide parking minimums, adopt parking maximums in certain areas, and add certain additional regulations for parking areas over ½ acre in size takes effect.

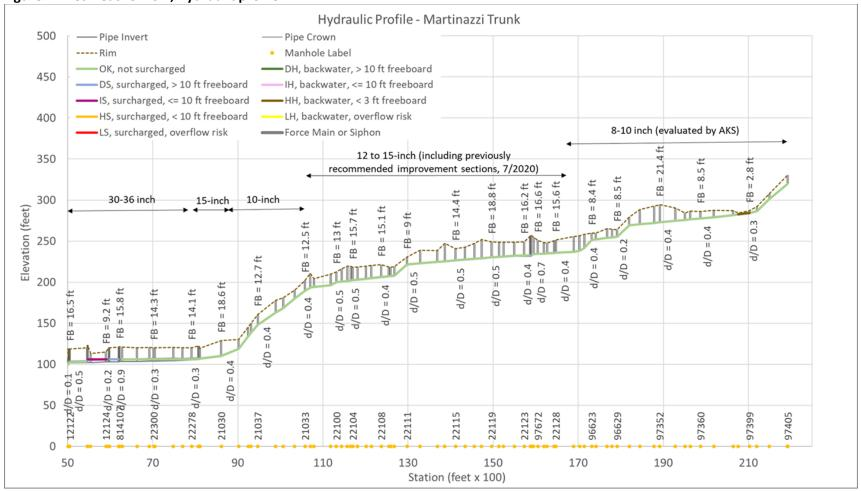
## Jacobs Quick Downstream Sanitary Sewer Capacity Review Based On AKS' Previous Norwood Apartments

Jacobs did a very quick review of downstream capacity with the flows (110 gpm) generated by AKS for the development property's previous proposal. Generally, they state the capacity in the system looks adequate with limited surcharge for wet weather conditions (10 feet of freeboard or greater with few exceptions) and flow within pipe crown for dry weather conditions (less than 80-percent flow depth). Here is a quick snapshot of the pipeline profile and hydraulic gradeline showing the risk categories typical for the City and Clean Water Services downstream system. The analysis includes the improvements previously recommended and document in the attached tech memo for the Martinazzi Trunk. They also included proposed peak flow from the Norwood pump station up to 240 gpm. There are a few pipe segments in the downstream Clean Water Services system with extremely flat slopes that show up slightly surcharged in dry weather conditions.

Typically, they spend more time to document this type of analysis in more detail.



## Jacobs Quick Downstream Sanitary Sewer Capacity Review Based On AKS' Previous Norwood Apartments



#### Figure 1. Wet weather flow, hydraulic profile.

Figure 2. Dry weather flow, hydraulic profile.

PMA 24-0004: Complete Application Notice October 2 2024 Page 2 of 2

File: PMA 24-0004

## **CERTIFICATION OF SIGN POSTING**



In addition to the requirements of TDC 32.150, the  $18'' \times 24''$  sign must display the meeting date, time, and address as well as a contact phone number.

As the applicant for the	project, I hereby
certify that on this day, CORR 2 201 sign(s) was/were posted on the subject property in	n accordance with
the requirements of the Tualatin Development Code and the Community Development Division.	
Applicant's Name: KEN ALLEN	-
(Please Print)	
Applicant's Signature:	

Date:



