

Parks and Recreation Master Plan Update (PTA 19-0003 / PMA 19-0003)



TUALATIN PARKS & RECREATION MASTER PLAN



PTA and PMA 19-0003
Parks and Recreation Master Plan Update

TUALATIN CITY COUNCIL
November 25, 2019



Tonight's Presentation

1. Objective
2. Proposed Plan Text Changes
3. Proposed Map Changes
4. Conclusion



Objective

- Update applicable elements of the Tualatin Development Code to be consistent with the Parks and Recreation Master Plan, updated in 2018, including:
 - The Community Plan;
 - The Development Code; and
 - Supporting Maps and Figures



Proposed Plan Text Changes

- Update Community Plan Chapter 15 to reflect most recent Parks and Recreation Master Plan and its community objectives.
- Update outdated code references to prior Parks Master Plan in various Chapters.
- Update Development Code Chapter 74 to align with current best practices.




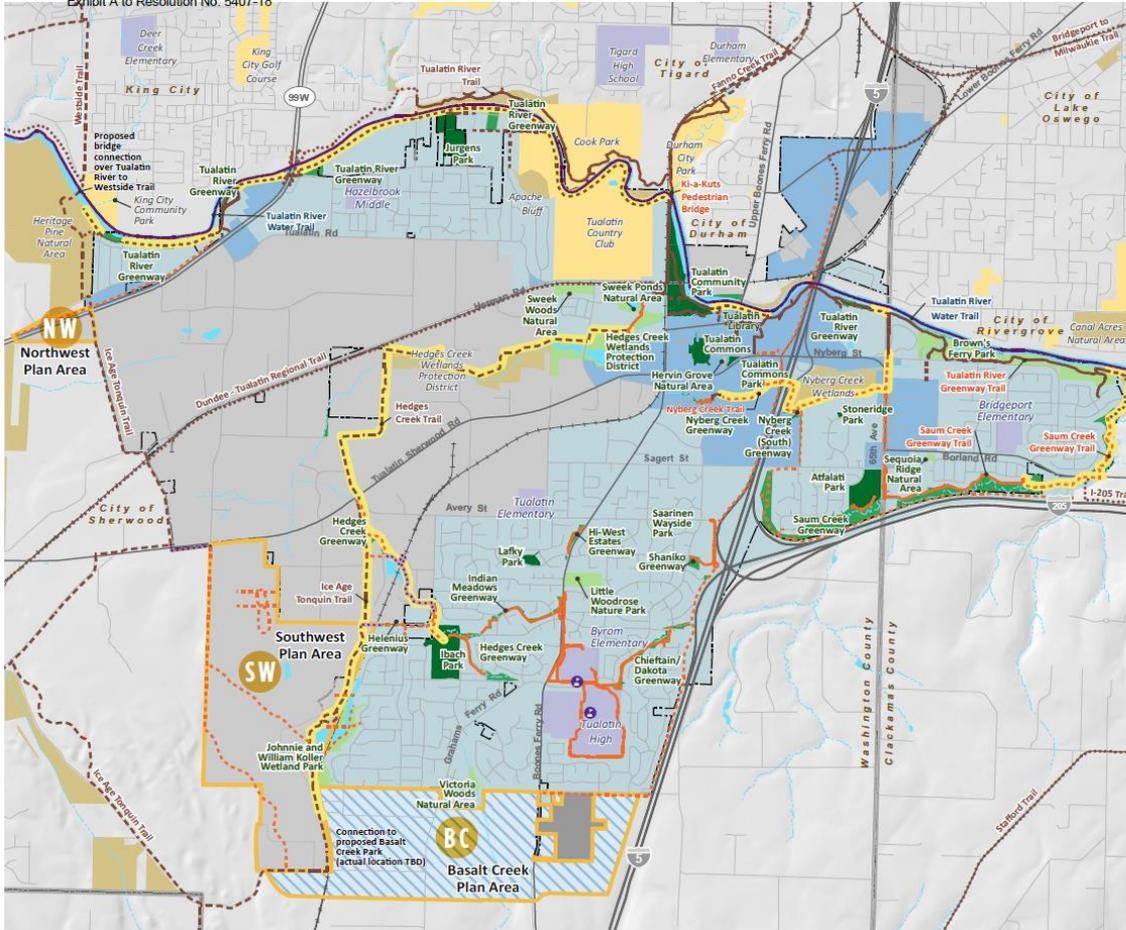
Proposed Map Changes

- Update Development Code Figure 11-4: Bicycle and Pedestrian Master Plan and Map 72-2: Greenway and Trail Development Plan consistent with Parks and Recreation Master Plan Map 3.
- Delete Figure 3-4: Recreation Resources (replaced by Master Plan Map 2, which is shown on existing TDC Map 72-3)
- Delete Map 74-1: Street Tree Plantings (replaced by updated code in Chapter 74).



Parks Master Plan Map 3

Exhibit A to Resolution No. 5407-18



Map 3: Existing, Planned, and Proposed Trails

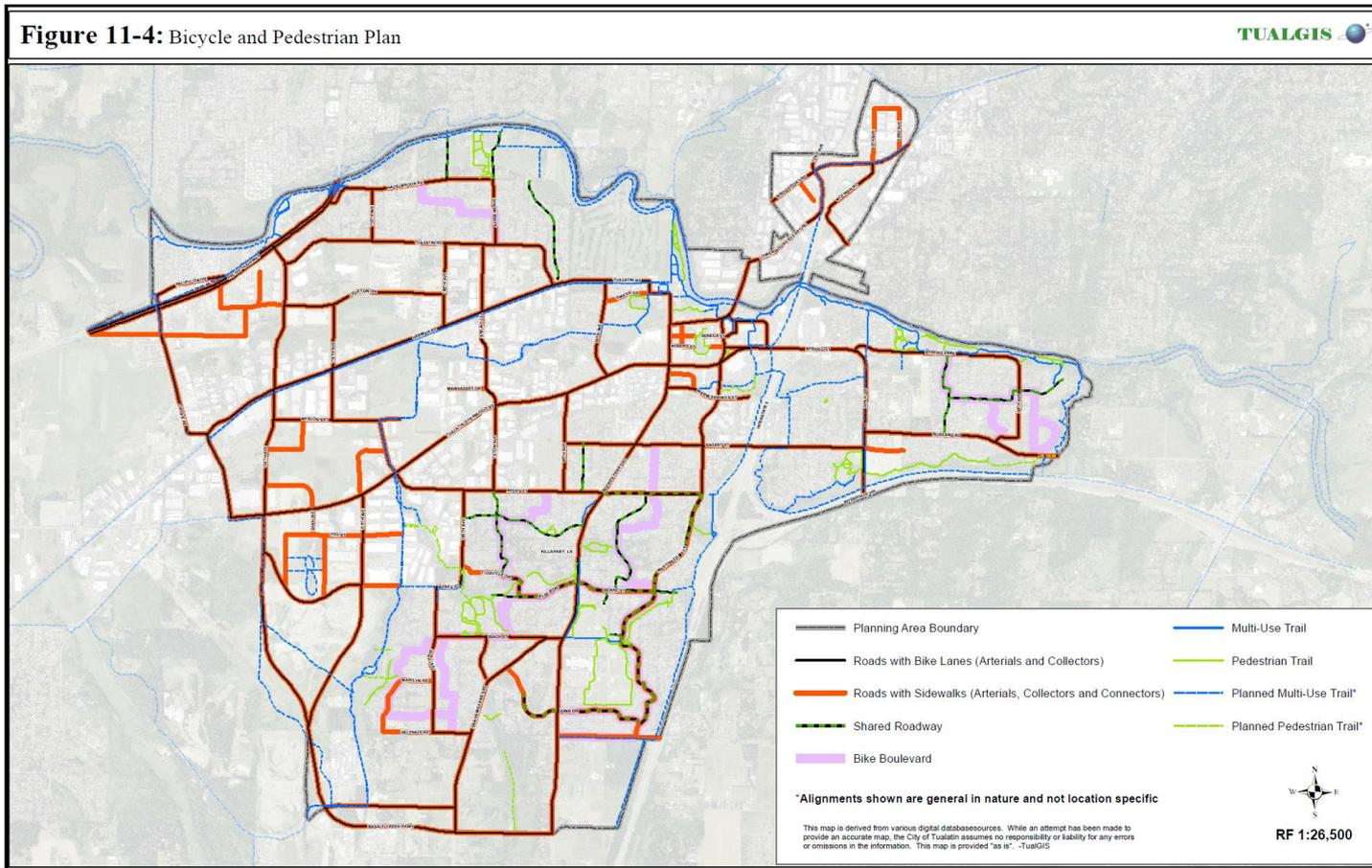
Tualatin Trails	Other Trails
— Existing Paths and Trails	— Priority Trail Segments
— Planned Paths and Trails	— Potential Trail Opportunity
Regional Trails	— Existing Tualatin River Water Trail
— Existing Multi-Use Trails	— Planned Multi-Use Trails
— Planned Multi-Use Trails	— Proposed Multi-Use Trails
Tualatin Park and Recreation Facilities	Other Park and Natural Areas
■ Parks	■ Other Developed Parks and Recreation Areas
■ Greenways	■ Other Greenways and Natural Areas
■ Natural Parks & Areas	■ Tigid-Tualatin District Schools
■ Shared Use Paths	
■ School Joint-Use Facilities	
Planning Areas	Land Uses
■ Plan Area	■ Residential
	■ Commercial
	■ Industrial
	■ Institutional
	■ Mixed Use: Residential, Commercial & Industrial
Base Map Features	
— Tualatin City Boundary	
— County Boundary	
— Freeways/Highways	
— Major Arterials	
— Local Streets	
— Railroads	
— Streams	
— Rivers and Waterbodies	
M I G Date: July 2018	
Sources: City of Tualatin, Parks and Recreation, 2017; Metro Regional Government, 2017; Oregon Spatial Data Library, State of Oregon, 2017.	
Disclaimer: This map is derived from various digital database sources. While an attempt has been made to provide an accurate map, the City of Tualatin, OR assumes no responsibility or liability for any errors or omissions in the information. This map is provided "as is."	

PTA and PMA 19-0003
Parks and Recreation Master Plan Update

TUALATIN CITY COUNCIL
November 25, 2019

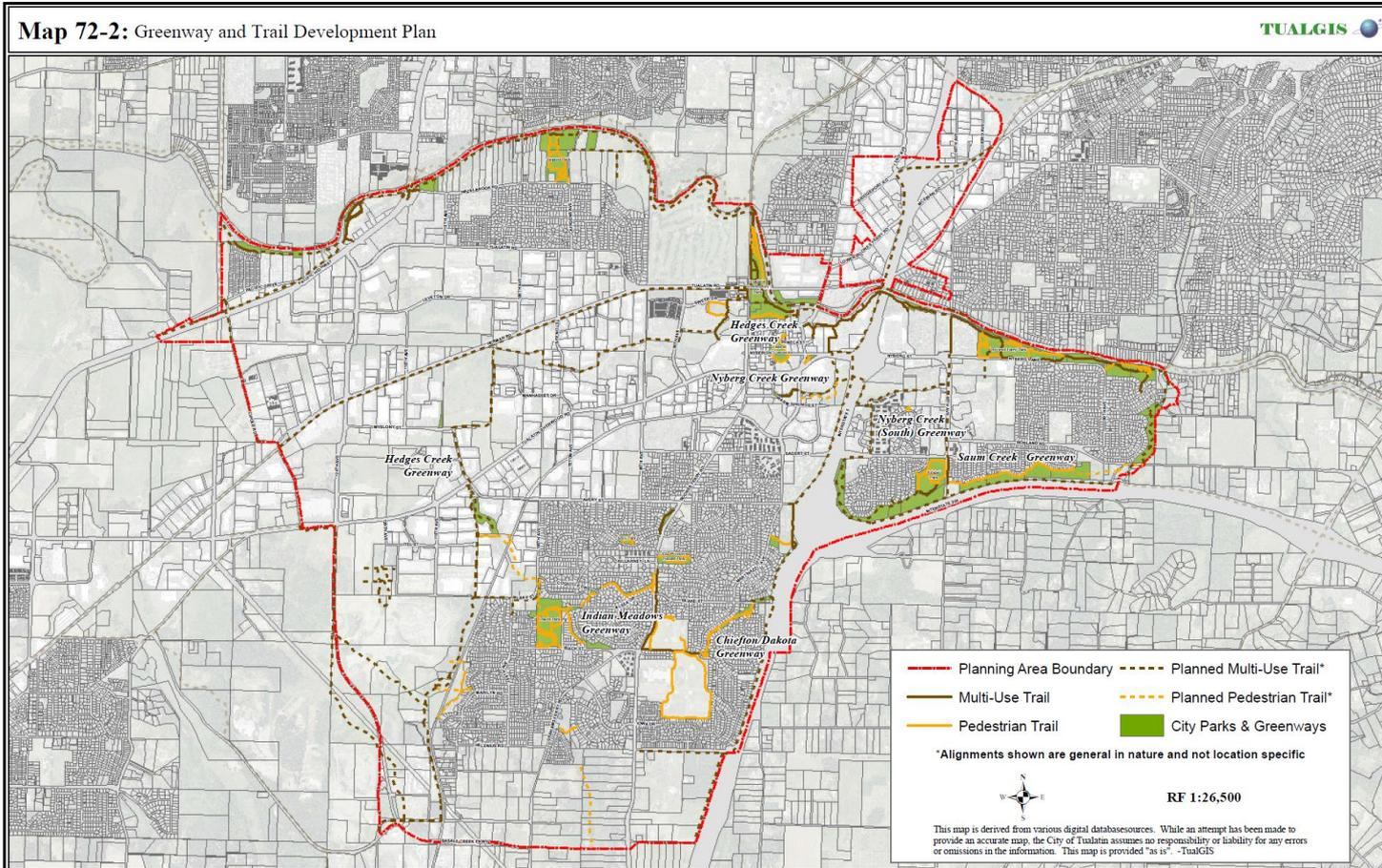


Map Change: Figure 11-4



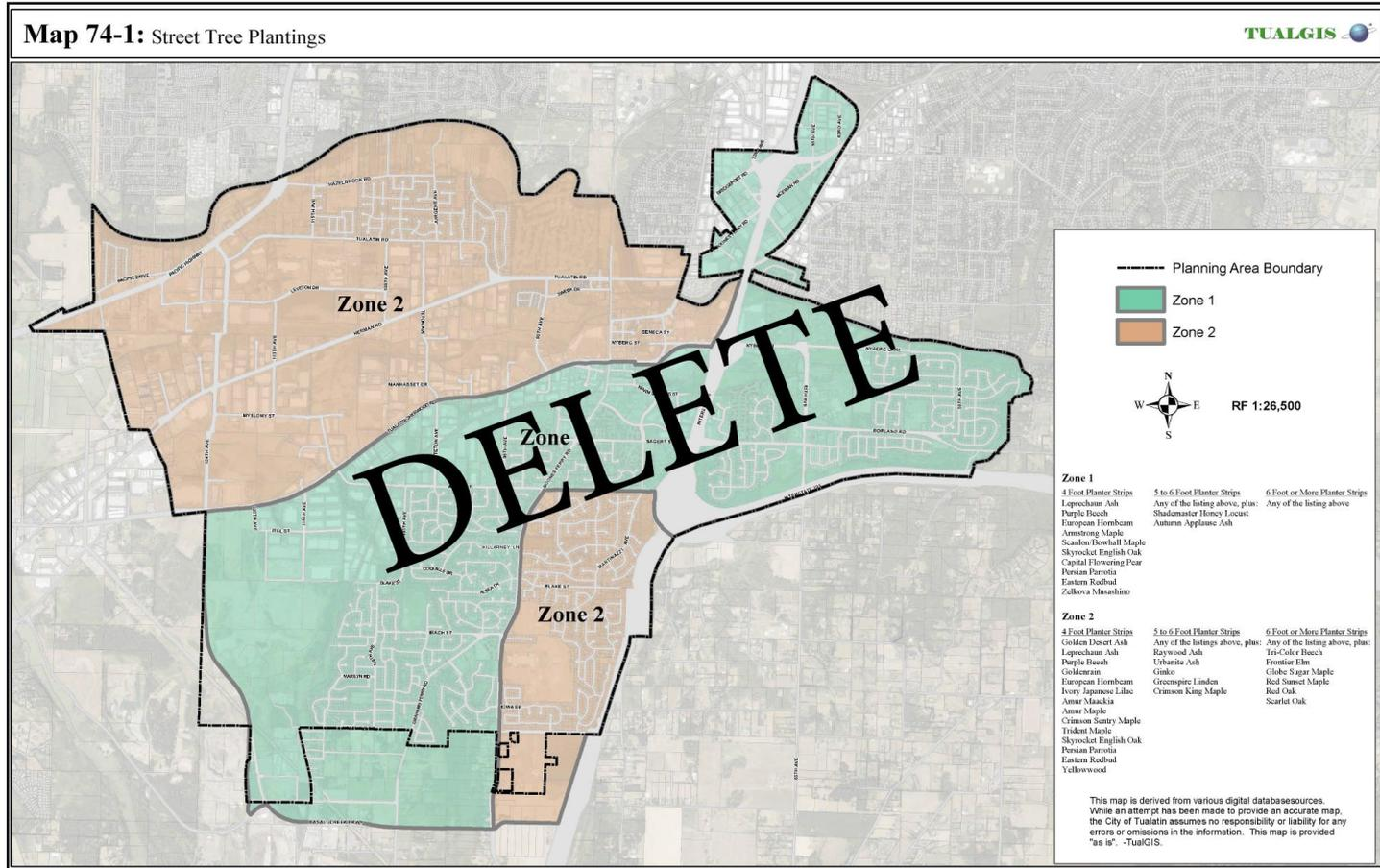


Map Change: Map 72-2





Map Change: Map 74-1





Conclusion

- The findings demonstrate that the proposal meets the applicable criteria.
- The Planning Commission has recommended that the City Council approve the proposed amendments (PTA-19-0003 and PMA 19-0003).
- Adoption of Ordinance No. 1427-19 would codify these amendments.
- Questions?