

FIFTH Annual Report

City Council
December 12, 2022

FIFTH Annual Report



- Tonight: update on 2022's completed projects
- Highlight upcoming projects: "Year of Construction"
- Next quarterly report: Spring 2023
- Monitor progress at TualatinMovingForward.com



Closing in on Program Completion



2018

May 15 Election Night – Measure 34-282 approved by voters

August 8 Bonds sold at a premium, providing additional program funds

September First project completed

2019

January Program manager on board; team in place

January-May Three more projects completed

2020

January-December 10 more projects completed;

8 projects underway

2021

January-December 6 more projects completed;

14 more projects underway

2022

January-December 4 more projects completed;

12 more projects underway





Program Management



City of Tualatin

Mike McCarthy, PE

Bond Program Director

Owner's Representative

Alta Planning + Design

Program Management & Engineering Team

Murraysmith Wallis

KPFF Alta P+D

Otak DKS

Day CPM MB&G

GRI UFS

Teragan ProPipe

Vac-x Cascade Corrosion

Public Engagement & Communication

Barney & Worth, Inc

Alta Planning + Design




24 Completed Projects and 12 More Underway





Built! – 95th Ave and Avery St






Near Tualatin Elementary School

- ✓ Coordination with school, parents, neighbors
- ✓ Install crosswalks with pedestrian-activated flashing beacons
- ✓ Upgrade intersections on 95th Ave at Avery St and Sagert St with better signage and traffic controls
- ✓ Add center turn lane on Avery St at 95th Ave
- ✓ Add new sidewalks and speed controls on 93rd Ave



Built! – Martinazzi Ave and Sagert St






- ✓ New traffic signals replace4-way stop at this busyintersection
- ✓ High-visibility crosswalks
- ✓ New sidewalks and curb ramps at all four corners
- ✓ Bike lanes restriped
- ✓ Improved access to transit stops



Built! – Tualatin Rd: Sweek Dr to Community Park





- ✓ Upgrade mid-block crosswalk with pedestrianactivated flashing beacons
- ✓ Sidewalk improvements for safer access to Community Park
- ✓ Improvements selected through community survey in 2020 and 2021



Built! – 50th Ave and Wilke St





- ✓ Measures to slow down traffic and enhance safety at sharp curve: signage, striping, tree trimming
- ✓ Add crosswalk with pedestrianactivated flashing beacons
- ✓ Improved access for students walking to school




Under Construction 2022-2023



Boones Ferry Corridor Sidewalk and Bike Lane Project

- ✓ Add missing sidewalk segments and repair existing sidewalks and paths
- ✓ Reconstruct curb ramps to meet accessibility standards
- ✓ Install new pedestrian-activated flashing beacons and crosswalks
- ✓ Create buffered bike lanes








Tualatin-Sherwood Rd/Nyberg St/I-5

- ✓ Add a third eastbound lane by reducing width of median
- ✓ Restripe existing lanes to improve traffic flow
- ✓ Redesign intersection of Nyberg St at Fred Meyer to provide more green light time at Tualatin-Sherwood Rd
- ✓ Install new signage to help drivers find best lane







Hwy 99 at Pony Ridge

- ✓ New asphalt walkway to close gaps on north side of Hwy 99W
- ✓ Provide safe connection to transit stops and signalized intersection at 124th Ave
- ✓ Public engagement, planning, design and ODOT coordination underway since 2019

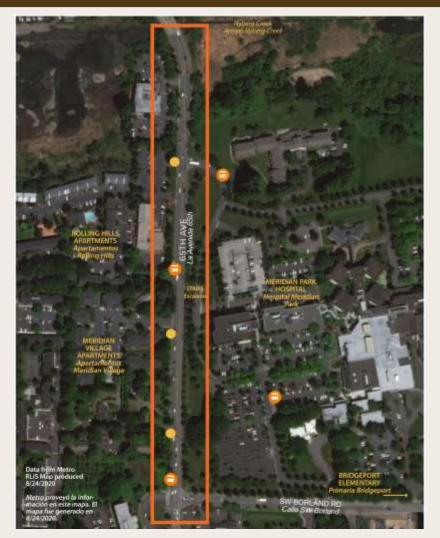






65th Ave Near Meridian Park Hospital

- ✓ Adds a new mid-block crosswalk connecting the west side with hospital on the east
- ✓ Provides a safe place to cross for hospital workers, patients and neighbors
- ✓ Crosswalk location coordinated with TriMet bus stops







Neighborhood Traffic Safety Projects

Avery St at Tualatin-Sherwood Rd: Fill a 300-foot sidewalk gap along the south side of Avery St.

Martinazzi Ave at Mohawk St: Install pedestrian-activated flashing beacons at the crosswalk across Martinazzi Ave.

67th/68th Ave loop at Stoneridge Park: Add pedestrian improvements as identified by community members Martinazzi Ave at Fred Meyer

Driveway: Upgrade corners and bus
stop to meet ADA standards

Sagert St Bridge/I-5 Walkway: Install improvements to help people walking and biking across the bridge

Boones Ferry Rd/84th Ave: Install pedestrian-activated flashing beacons at Boones Ferry Rd crosswalk



"Report Card" Monitors Progress



Tualatin Moving Forward Report Card – December 2022

BUILT (24 Projects)	ESTIMATED COST
50th Ave and Wilke St	\$122,000
90th Ave and Sweek Dr	\$115,000
90th Ave Near Kaiser Permanente	\$102,000
95th Ave and Avery St (Tualatin Elementary Scho	ol) \$1,100,000
115th Ave: Tualatin Rd to Hazelbrook Rd	\$15,100
Avery St: Boones Ferry Rd to Martinazzi Ave	\$31,100
Boones Ferry Rd at Arapaho St	\$100,000
Boones Ferry Rd at High School	\$616,000
Boones Ferry Rd at Siletz Dr	\$297,500
Boones Ferry Rd at Tualatin Commons	\$121,000
Borland Rd: Bridgeport Elementary to 60th Ave	\$104,600
Garden Corner Curves: Moratoc Dr to Willow St	\$3,477,000
Grahams Ferry Rd at Dogwood St	\$190,000
Hazelbrook Rd Crossing	\$106,000
Ibach St at Ibach Park	\$85,500
Martinazzi Ave: between Avery St and Dakota Dr	\$25,300
Martinazzi Ave and Sagert St	\$1,700,000
Mohawk St: East of Martinazzi Ave at PGE	\$22,700
Nasoma Ln: near Marquis Assisted Living	\$97,000
Nyberg Ln at 57th Ave	\$150,000
Sagert St at 72nd Ave	\$90,000
Sagert St at Atfalati Park	\$86,200
Tualatin Rd: between 105th Ave and 115th Ave	\$141,700
Tualatin Rd: Sweek Dr to Community Park	\$715,000

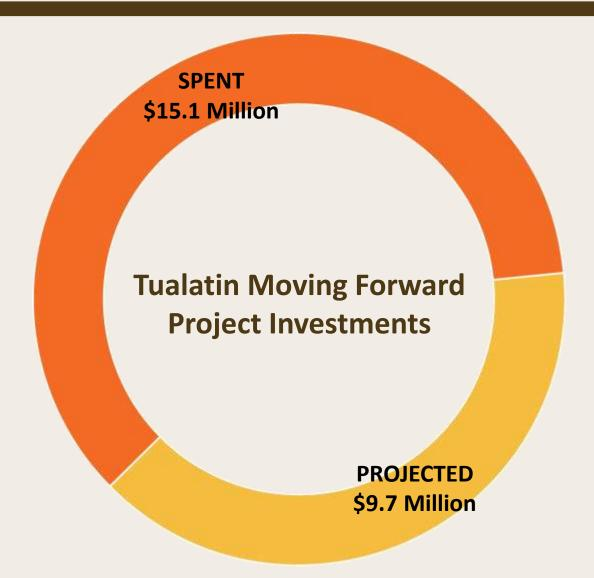
UNDERWAY (12 Projects)

65th Ave near Meridian Park Hospital	\$398,000
67th/68th Ave loop at Stoneridge Park	\$150,000
Avery St at Tualatin-Sherwood Rd	\$100,000
Boones Ferry Corridor Sidewalk and Bike Lane Project	\$7,000,000
Boones Ferry Rd at The Commons Phase 2	\$150,000
Hazelbrook Area	\$960,000
Hwy 99W: Pony Ridge Neighborhood to 124th Ave	\$1,285,000
Martinazzi Ave at Fred Meyer Driveway	\$150,000
Martinazzi Ave at Mohawk St	\$130,000
Sagert St. Bridge/I-5 Walkway	\$70,000
Stormwater Mitigation (Martinazzi Ave and Sagert St)	\$765,000
Tualatin-Sherwood Rd: Martinazzi Ave to I-5	\$2,840,000



How Did \$20 Million Become \$24.8 Million?





Total \$24.8 million

- ✓ Bonds sold at a premium
- ✓ Interest earned on idle funds
- ✓ No additional property taxes

Additional funds must be spent for Tualatin Moving Forward program

FIFTH Annual Report En Español







- √ Mapa y fotos del Proyecto Actualizado
- Boletín: siga nuestros progresos en proyectos y presupuestos
- Justo a la Vuelta de la Esquina: próximos proyectos
- Averigue Más: vaya a www.tualatinmovingforward.com



City Council Monitors Progress
















DISCUSSION









NEXTSTEPS



www.tualatinmovingforward.com













PROJECTS FAQ ANNUAL REPORTS IN THE NEWS CONTACT

In May 2018, Tualatin voters approved a \$20 million G.O. bond measure to support high priority transportation projects, distributed citywide. The bond measure enables the City to move quickly to finance and build the priority projects within just a few years.

Project priorities are guided by community input demonstrating broad support for Tualatin's three most pressing transportation issues:





New signals and added travel lanes and turning lanes on Tualatin-Sherwood Road and other streets



Neighborhood Safety

New pedestrian crossings with signals and driver feedback signs that display speed



Safe Access to Schools and Parks

New crosswalks, speed controls and sidewalks to and from schools







Eriglish Español





