

CITY OF ST. HELENS PLANNING DEPARTMENT

MEMORANDUM

TO: City Council

FROM: Jacob A. Graichen, AICP, City Planner

RE: Renaming of "Mill Street" in the Riverfront District

DATE: March 27, 2023

As part of the Riverfront District redevelopment, the street stub next to the property addressed as 330 S. 1st Street that will be extended easterly (toward the river) to Strand Street needs to be renamed.

ORS 227.120 provides the procedure for renaming streets. This includes:

1. Review and recommendation from the Planning Commission This occurred on March 21, 2023

2. Public hearing before the City Council

The hearing date is April 5, 2023 (legal notice published March 29, 2023)

- 3. Adoption of street rename by Ordinance
- 4. Filing with the County (Clerk, Assessor, Surveyor)

Background

Per Ordinance No. 707, which vacated some of this street right-of-way in 1941, this street was sometimes called Mill Street. It is also labeled as Mill Street on approx. 100-year-old Sanborn fire insurance maps. There is already a Mill Street within St. Helens city limits off N. Vernonia Road and pursuant to SHMC 17.152.030(12):

No street name shall be used which will duplicate or be confused with the names of existing streets in Columbia County emergency communications district, except for extensions of existing streets.

Based on this code provision, we consult with Columbia 9-1-1 to ensure new street names are not duplicative and this is a similar situation. Mill Street is clearly duplicative (and thus won't work) and any new name will need Columbia 9-1-1's consent.

As a minor street not aligned with the overall street grid (i.e., it is a midblock street), it will be most appropriate to call it "_____ Way" based on typical street naming conventions, similar to "John Gumm Way" between S. 3rd and 4th Streets within the 200 block. So, it is a question of what word to put before Way.

Recommendation

At their March 21, 2023 meeting the Planning Commission recommended the following names for City Council consideration:

1. Nellie Way

Nellie McCormick is an important historical figure for St. Helens. Some of the Planning Commissioners thought that there should be more female representation in the city's place names.

2. Wapama Way

The Wapama is the name of a famous ship built here. It has a Wikipedia entry: https://en.wikipedia.org/wiki/Wapama (steam schooner)

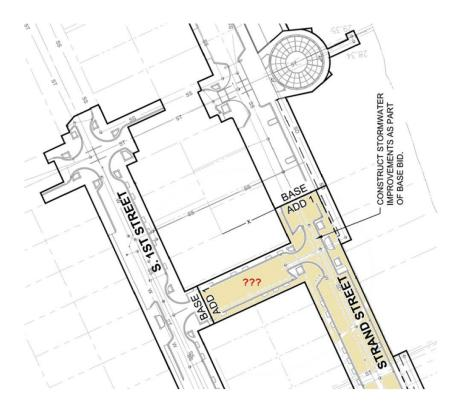
3. Keel Way

A ship keel is the beam or backbone of a ship that runs along the bottom of the hull from the front to the back. Related to the shipbuilding history of the area.

4. Kaleva Way

The Kaleva Hotel, no longer in place, was close to this site.

The Council may select one of these or consider others. Also, staff already reached out to Columbia 9-1-1 about the suitability of these names and though we don't have response as of the date of the memo, we hope to in time for the April 5, 2023 public hearing.



Left: The yellow highlighted streets are areas to be extended, eventually, as part of the Riverfront District redevelopment.

The midblock street segment, known as "Mill Street" needs to be renamed to *something* Way. For example, "Any Way."

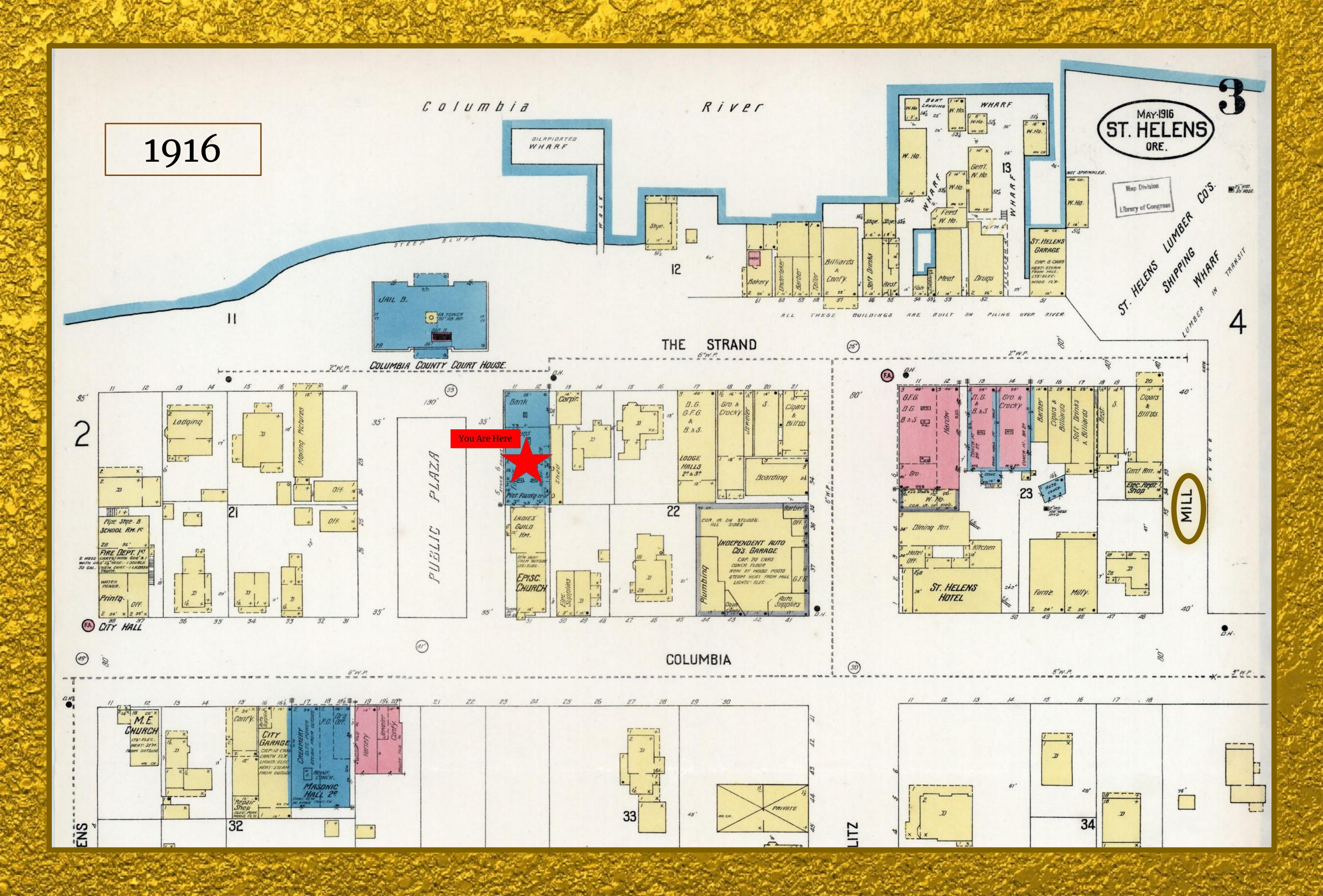
Attached: Aerial photo map

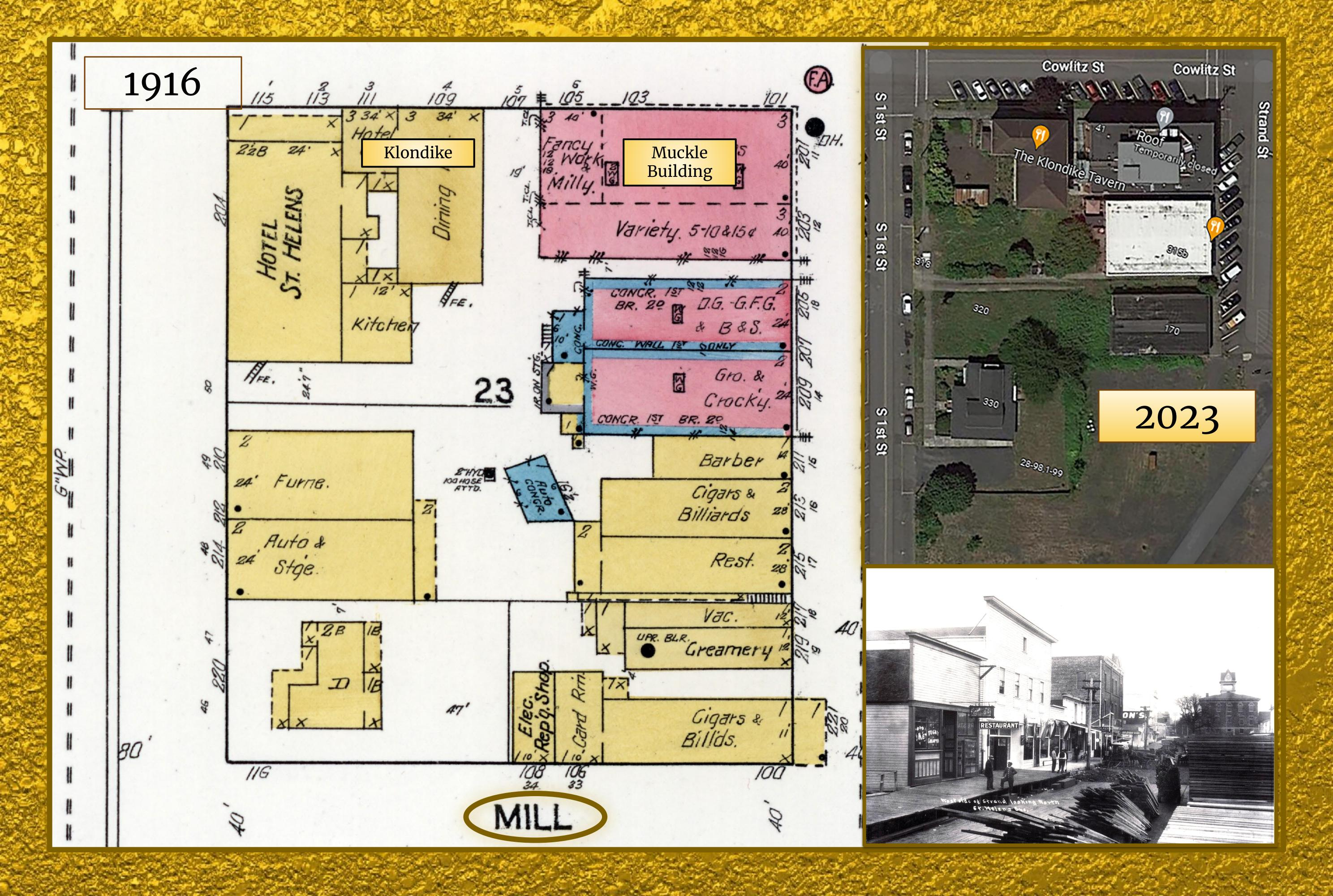
Presentation slides from the Columbia County Historical Society and Museum Association

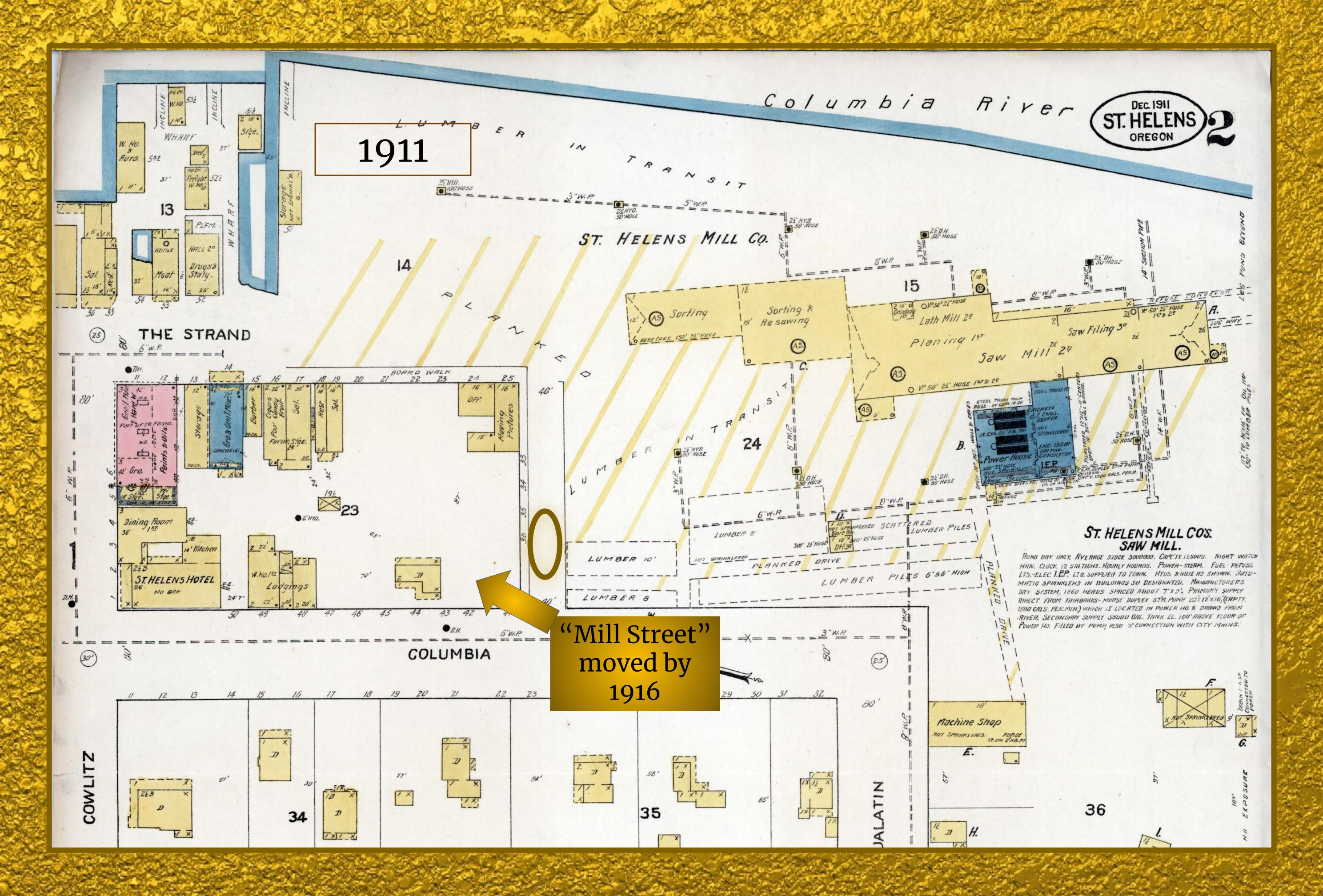


Historic Look at Mill Street Area































Historic Name Considerations

Indigenous peoples, pioneer women Chief Kiesno Way, Wapato Way, Elizabeth Perry Way

Shipbuilding references or names of vessels -Keel Way, Wapama Way, Celilo Way, Thistle Way

Businesses or people associated with businesses in the area McCormick Way, Kaleva Way, Isbister Way, George Way

