
5:15 p.m.	Begin Call/Sign-in Testing for Video and Audio
5:30 p.m.	Overview of Agenda: Lynn Burditt, Forest Service and Krystyna Wolniakowski, Gorge Commission
5:45 p.m.	Economic Development Chapter Overview: Krystyna Wolniakowski, Gorge Commission
6:00 p.m.	Land Uses Chapter Overview: Joanna Kaiserman, Gorge Commission
6:15 p.m.	Recreation Chapter Overview: Casey Gatz, Forest Service
6:30 p.m.	Urban Area Boundary Revision Overview: Aiden Forsi, Gorge Commission
6:45 p.m.	Climate Change Chapter Overview: Lisa Naas Cook, Gorge Commission
7:00 p.m.	Natural Resources Technical Edits Overview: Jessica Olson, Gorge Commission
7:10 p.m.	Scenic Resources Technical Edits Overview: Casey Gatz, Forest Service
7:20 p.m.	What's Next: Invitation to join the ZOOM Webinar on June 25, 2020 from 5:30 p.m. to 7:30 p.m. to provide public comments.







STATUS UPDATE: DRAFT MANAGEMENT PLAN REVIEW AND REVISION

June 11, 2020



Purposes of NSA Act (Sec. 3)

- (1) to establish a national scenic area to protect and provide for the enhancement of the scenic, cultural, recreational, and natural resources of the Columbia River Gorge; and
- (2) to protect and support the economy of the Columbia River Gorge area by encouraging growth to occur in existing urban areas and by allowing future economic development in a manner that is consistent with paragraph (1).



Objectives

Provide brief summaries of the process, goals, and proposed revisions to the Management Plan for the Columbia River Gorge National Scenic Area for;

- Economic Development
- Land Uses
- Recreation
- Urban Area Boundary

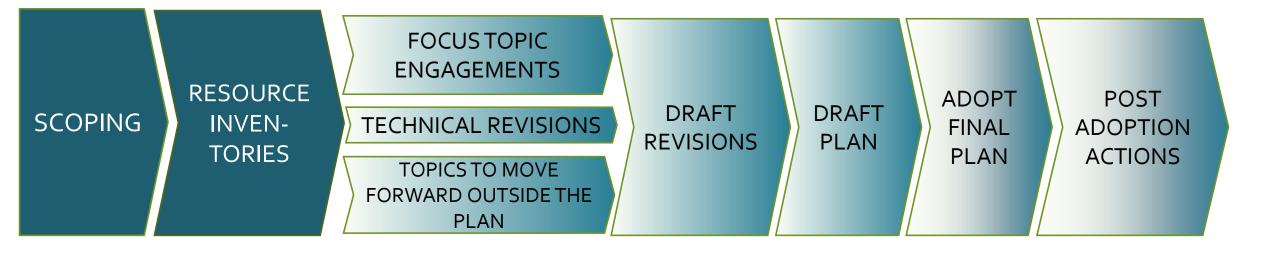
- Climate Change
- Natural Resources
- Scenic Resources
- Next Steps



Process



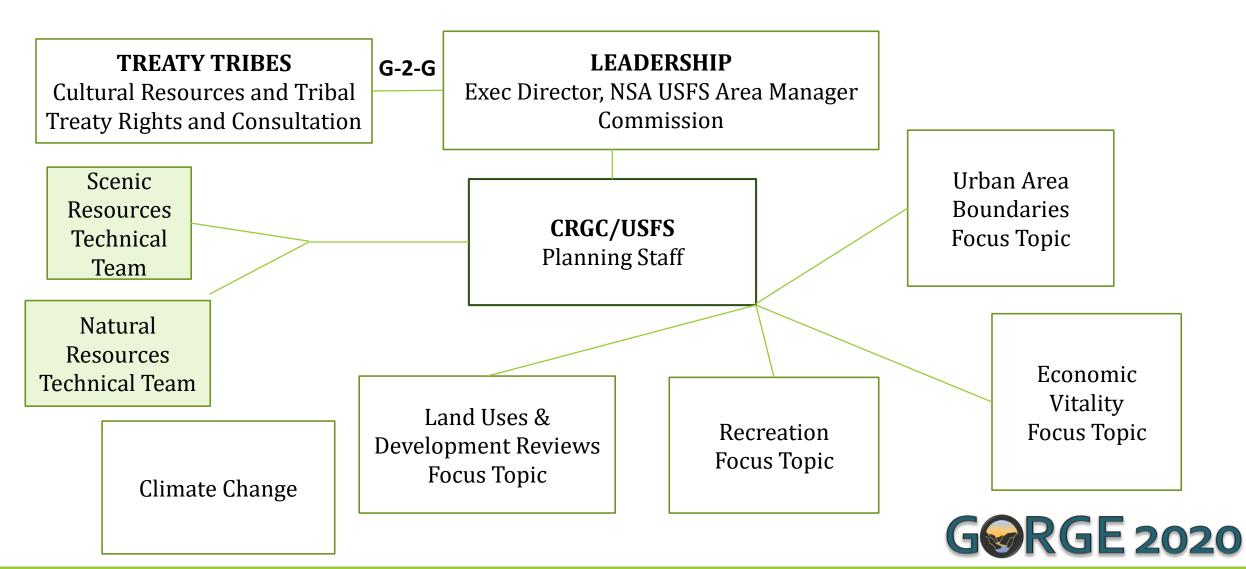
At-A-Glance Timeline



TRIBAL CONSULTATION



General Organizational Structure



5:15 p.m.	Begin Call/Sign-in Testing for Video and Audio
5:30 p.m.	Overview of Agenda: Lynn Burditt, Forest Service and Krystyna Wolniakowski, Gorge Commission
5:45 p.m.	Economic Development Chapter Overview: Krystyna Wolniakowski, Gorge Commission
6:00 p.m.	Land Uses Chapter Overview: Joanna Kaiserman, Gorge Commission
6:15 p.m.	Recreation Chapter Overview: Casey Gatz, Forest Service
6:30 p.m.	Urban Area Boundary Revision Overview: Aiden Forsi, Gorge Commission
6:45 p.m.	Climate Change Chapter Overview: Lisa Naas Cook, Gorge Commission
7:00 p.m.	Natural Resources Technical Edits Overview: Jessica Olson, Gorge Commission
7:10 p.m.	Scenic Resources Technical Edits Overview: Casey Gatz, Forest Service
7:20 p.m.	What's Next: Invitation to join the ZOOM Webinar on June 25, 2020 from 5:30 p.m. to 7:30 p.m. to provide public comments.




Comments: gorge2020@gorgecommission.org



Economic Development

STARTING TIME 5:45








Proposed Changes: ECONOMIC DEVELOPMENT CHAPTER REVISIONS

June 11, 2020



What are the issues?

- Outdated information
- ✓ Did not refer to "both" purposes of the National Scenic Area Act
- ✓ Recognition of the Economic Vitality Plan for Oregon and Washington
- ✓ Did not mention climate change impacts on the economy of the Gorge
- ✓ Did not include reference to renewable energy



Process So Far

- ✓ Economic Vitality Work Group (EVWG) convened with 28 members from business, ED districts, MCEDD, Friends, ports
- ✓ Met in 2018 and 2019
- Provided input on suggested edits
- ✓ Discussed at several Commission meetings
- ✓ Public comment periods
- ✓ Based on incorporating EVWG, public and Commissioner comments, draft chapter combines edits from each



Proposed Changes to Economic Development Chapter

- ✓ Includes reference to both purposes of the National Scenic Area Act
- ✓ Includes recognition that climate change can impact the Gorge economy
- ✓ Includes reference to the OR and WA Economic Vitality Plan
- ✓ Includes recognition of the regional Comprehensive Economic Development Strategy
- ✓ Encourages conservation efforts with renewable energy and water efficiency
- Recognizes the importance of adequate infrastructure in the National Scenic Area
- ✓ Includes consistent provisions with the Land Uses chapters
- ✓ Recognizes the importance of the ports
- ✓ Clarifies role of the Gorge Commission in certifying loans and grants in the National Scenic Area

 G@RGE 2020




Comments: gorge2020@gorgecommission.org



Land Uses

STARTING TIME 6:00







Proposed Changes: Land Uses General Policies & Guidelines

June 11, 2020



What's the Goal?

- Identify areas where the plan can be more clear and process efficient
- Discuss emerging uses that the Plan should address and anticipate
- Ensure land use and development review process revisions protect resources



Process So Far

2018 - 2019 Public Workshops and Scoping

- ✓ Review and consideration of comments
- ✓ Identified key issues that emerged
- ✓ Reviewed proposed revision topics with County planners

2019 - 2020 Commission Discussions

- ✓ Provided Commission with foundational information
- ✓ Discussed key topics with Commissioners
- ✓ Feedback from the public, NSA landowners, county planners, and Commission provided guidance for revisions



Key Issues from Scoping

- Streamline the application and development review process
- Expand the list of uses that qualify for expedited review
- Improve consistency of Plan interpretation and implementation
- Clarify and update definitions of existing and emerging uses
- Anticipate new uses and activities



Examples of Proposed Changes

- Adding new expedited review use for roof-mounted solar panels
- Adding guidelines for renewable energy production
- Adding overnight accommodations as a review use in the GMA
- Changing allowances for bed and breakfast inns
- Clarifying the guidelines for commercial events
- Clarifying what is considered a mining activity by updating the definition





Questions: joanna.kaiserman@gorgecommission.org

Comments: gorge2020@gorgecommission.org



Recreation

STARTING TIME 6:15







STATUS UPDATE: RECREATION CHAPTER REVISIONS

June 11, 2020



Process

- ✓ Review and consideration of public scoping comments
- ✓ Convened technical experts to evaluate scoping comments and best available information
- ✓ Brought recreation managers and county planners together to identify strengths and limitations
- ✓ Lead public meeting on revision topics and potential revision themes
- ✓ Discussed technical and stakeholder feedback with Commissioners
- ✓ Feedback from the public, technical experts, stakeholders, and Commission provided the foundation for revisions



What Were The Concerns

- Technical information needed updating
- Ongoing recreation use impacting resources
- User experience not clearly articulated in GMA
- Redundant guidelines in other chapters
- Limited mass transit considerations
- Recreation considerations for all populations



Proposed Changes to Recreation Chapter

- ✓ Incorporating recreation settings into Recreation Intensity Classes (RICs)
- ✓ Support utilizing management practices to protect resources from use
- ✓ Update recreation goals
- ✓ Including consideration requirements for equitable and accessible recreation for new developments
- ✓ Modifications to definitions in the Plan and additional definitions to provide clarity
 - Recreation Setting, including the social, physical and managerial settings
 - Accessible and Equitable
- ✓ Formatting and editorial changes
 - Consolidating sign guidelines
 - Reducing redundancy in other chapters of the Plan






Urban Area Boundary Revision Policy

STARTING TIME 6:30







Proposed Changes: Urban Area Boundary Revision Policies

June 11, 2020



What's the Issue?

Defining "minor revision"

Applying the 4(f) Criteria

demonstrable need for long-range population growth or economic needs consistency with standards for the Management Plan maximum efficiency of land uses within and at the fringe of boundaries no significant reduction of agricultural, forest, or open space lands



Process So Far

2018 – 2019 Public Workshops

Open, collaborative working group. Focus on 4(f) criteria first, instead of starting with "minor revision."

2019 – 2020 Commission Discussions

Commission discussed "minor revision" and other policies.

Staff based proposed changes to revision policy on items that had majority agreement from Commissioners.

Acknowledge that several public comments were received for May Commission meetings, they will be considered as part of our review.



Proposed Changes to UAB Revision Policy

Part IV, Chapter 1 – Gorge Commission Role

Existing language was duplicative with the Act and was deleted.

Fourteen new policies describe procedural aspects for revision applications, provides a definition of minor revision, and outlines how the Commission envisions applications meeting the 4f criteria.

Policies reflect agreement from a majority of Commissioners.

The policies that the Commission adopts in August will be developed into rules that give further clarity and consistency for applications.





Questions: aiden.forsi@gorgecommission.org


Comments: gorge2020@gorgecommission.org



Climate Change Chapter


STARTING TIME 6:45

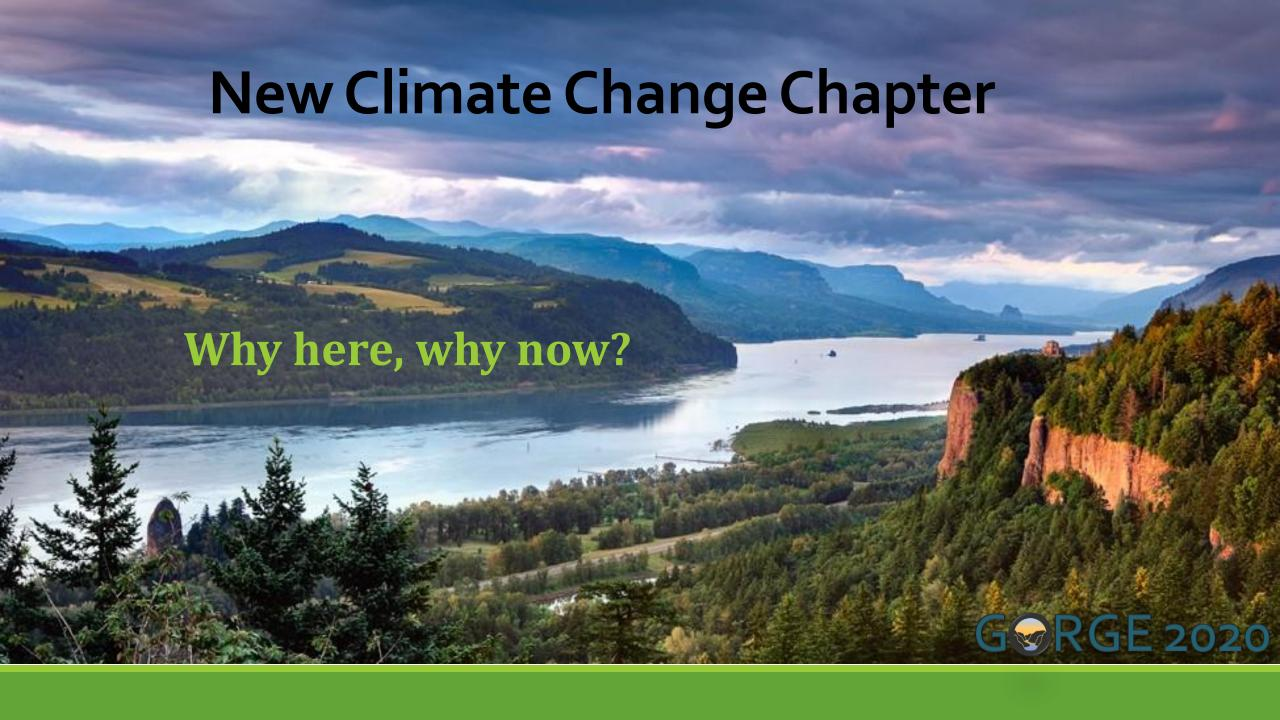






Climate Change Adaptation and Mitigation Planning: New Climate Change Chapter





New Climate Change Chapter

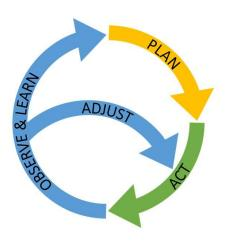
What's included?



Impacts of Climate Change



Gorge Commission Roles



Framework for Action

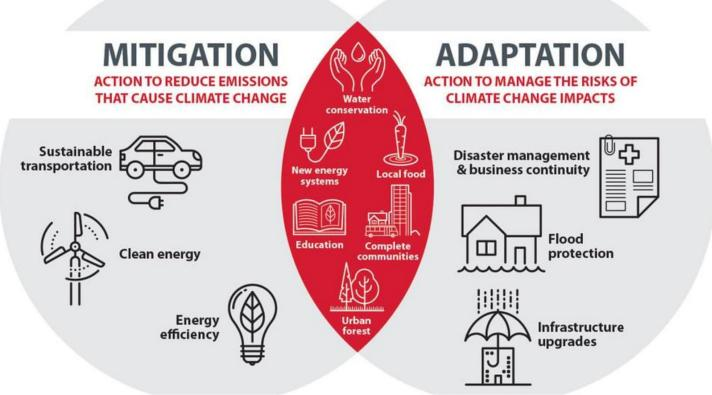


GMA Policies



New Climate Change Chapter

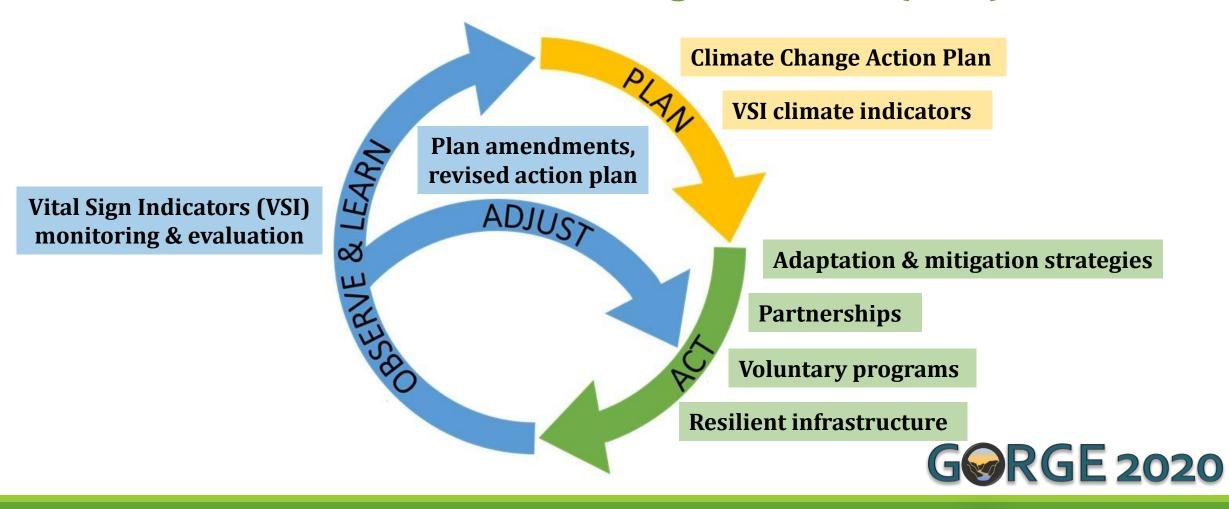
Building Climate Resilience





New Climate Change Chapter

Framework for Action: General Management Area (GMA) Policies





Questions on Climate Chapter:

lisa.naascook@gorgecommission.org

Comments: gorge2020@gorgecommission.org G@RGE2020



Natural Resources

STARTING TIME 7:00









Review Process

2018-2019


Technical Team

Review of related plans

Forest Service technical review

Implementation processes





















WASHINGTON STATE DEPARTMENT OF Natural Resources

General Input on NR Chapter



- ✓ Acknowledge **climate change** as a planning context and imperative for protecting ecological function and sensitive areas
- ✓ Recognize the **connection** between natural resources and cultural, scenic, and recreation resources.
- ✓ Update Key Issues section
- ✓ Clarify how our existing policies protect not only rare species but also native habitats/communities





Examples of Revisions

- Terms "sensitive", ORBIC, intermittent streams
- Removed low-intensity uses language
- "Will" and "shall" language











Examples of Revisions


- Native plant communities, priority habitats
- Inventories versus spatial data sets
- Map references and documents incorporated by reference



Reviewed Forest Resource & Fire Policies in the Plan

- ✓ Approval Criteria for Fire Protection
- ✓ Approval Criteria for Siting of Dwelling on Forest Land
- ✓ Forest Practices (SMA) / Desired Forest Structure and Pattern





Questions: Jessica.Olson@gorgecommission.org; Casey.Gatz@usda.gov

Comments: gorge2020@gorgecommission.org



Scenic

STARTING TIME 7:10







STATUS UPDATE: SCENIC CHAPTER REVISIONS

June 11, 2020



Process

- ✓ Review and consideration of public scoping comments
- ✓ Convened technical experts to evaluate scoping comments and best available information
- ✓ Reviewed proposed revision topics with County planners and stakeholders
- ✓ Provided Commission with foundational information
- ✓ Discussed technical revisions with Commissioners
- ✓ Feedback from the public, technical experts, stakeholders, and Commission provided the foundation for technical revisions

 G@RGE 2020

What Was The Goal?

Update, clarify, and provide consistency within the language and tools of the chapter so the Management Plan can consistently protect, enhance, assess and monitor the existing natural resources and ensure efficiency in carrying out purposes of the Act.



Proposed Changes to Scenic Chapter

- ✓ Landscape Setting Descriptions were refined and clarified
 - Considering the ecological context
 - Distinctive land use and cultural features, landform patterns, vegetation, and waterforms
- ✓ Clarified and updated the two scenic standards (visually subordinate and not visually evident)
- ✓ Updated species requirements to native species
- ✓ Modifications to definitions in the Plan to provide clarity
 - Key Viewing Areas
 - Skyline and topographic visibility
 - Foreground, middleground and background
- ✓ Formatting and editorial changes
 - Consolidating sign guidelines into the Scenic Chapter
 - Reducing redundancy in other chapters of the Management Plan
 - Mining and reclamation guidelines moved to Part II, Chapter 7






Questions: Casey.Gatz@USDA.gov
Comments: gorge2020@gorgecommission.org
GORGE 2020

Next Steps

STARTING TIME 7:20











Management Plan Comment Period June 1-June 30, 2020

- ✓ *Review* the draft Management Plan online: <u>www.gorgecommission.org</u>
- ✓ *Other non-policy* "red-line" edits/updates are also available for review
- ✓ *Provide written public comment* to: gorge2020@gorgecommission.org
- ✓ <u>Attend</u> June 25, 2020 Zoom Webinar to provide oral public comment



Questions on Topics?

Recreation and Scenic Resources: casey.gatz@usda.gov

Urban Area Boundary Revisions: aiden.forsi@gorgecommission.org

Land Uses: Joanna.Kaiserman@gorgecommission.org

Natural Resources: <u>Jessica.olson@gorgecommission.org</u>

Climate Change: lisa.naascook@gorgecommission.org

Economic Development: krystyna.Wolniakowski@gorgecommission.org





Comments: gorge2020@gorgecommission.org

