



TABLE OF CONTENTS

Planning Process	4
City Council	
Leadership Team	6
Mission, Vision and Values	
SWOT Analysis	ε
Plan Status and Progress	
Focus Areas	10
Organizational Health and Sustainability	1
Internal Processes/Staffing Structure	12
Utility Clerk hire to backfill when Mary retires	13
Evaluate Org Chart-Add second WWTPO	14
Evaluate Org Chart-Add Planning and Public Works Assistant	15
Internal Processes/Emergency Planning	16
Water/Sewer emergency plans reviewed and updated	17
Skamania County Hazard Mitigation Plan incorporated in the next CIP	18
Fire Department Strategic Plan	19
Internal Processes/Resources, Training and Tools for Staff	20
CloudPermit System Implementation	
Informed Consent Training	22
Asset Management and Work Order System	23
Evaluate need for additional tools and office equipment and/or office reconfiguratio	24
GIS Technology	25
ClearGov budgeting display tool	26
Financial Health	27
Review development and plan review fees for permits, establish fees for development	28
System Development Charge and Utility Rate Restructuring	29
Governance/Council Training	30
Hold monthly workshops with Council	3
Build and Maintain the Municipal Infrastructure	
Equipment and Assets	33
Equipment and Fleet Management	34
New Public Works Building	35
New Fire Hall	
Multimodal Transportation	
Establish Parking Fee In-Lieu Program	
Modify parking regulations (loading zones, restricted parking, time limits, etc.)	39
Safe Routes to School walking routes	40
Establish Parking Improvement Plan	
Utilities (Maintenance and Growth)	
2023 TIB Maintenance Grants-McEvoy Overlay & East side Chipseal	
Loop Rd. Waterline	
Wastewater Treatment Plant Improvements	
Water Treatment Plant Improvements	47

	Leavens Improvements	48
	Lasher Corridor	49
	Frank Johns South	50
	Kanaka Underpass	. 51
	Lakeview Paving	52
	Rock Creek Bridge Replacement	53
	Long Term Water Supply Evaluation	54
	Columbia Avenue Realignment	. 55
	Cascade Avenue Utility Improvements	. 56
	Collection System Improvements-Phase I	. 57
	Main D Extension	.58
	First Street Overlook	. 59
	Collection System Improvements-Phase II	60
	Identify, Plan and Prioritize Deferred Maintenance	61
Par	ks and Outdoor Space	62
	Develop Shoreline Public Access Plan	. 63
	Develop Parks Plan	64
	Park Plaza	. 65
	Improve Overall Parks and Recreation Activities in the City	66
Dev	elopments with Utility Partners (gas, electric, broadband, phone, etc.)	67
	Develop a Broadband Plan	68
	Develop Undergrounding Plan	69
mprov	e Land Use and Development Planning	70
Pla	nning and Zoning Updates	71
	Update Engineering Standards	72
	Modify Parking Regulations (loading zones, restricted parking, time limits, etc.)	. 73
	Establish Parking Fee In-Lieu Program	74
	Establish Annexation Policy	.75
Ηοι	using	.76
	Reduce System Development Charges	77
	Workforce Housing	.78
	Zoning/Minimum Density Requirements	79
	Explore Community Land Trust Program and Other Tools	80
	Purchase Property for Land Trust or Other Tools Chosen	. 81
Stre	engthen Partnerships	82
	Improve Partnership with Skamania County on Overall Public Safety	. 83
	Align Zoning and Street Standards with Skamania County for Urban Growth Boundary	84
	Coordinate Legislative Visits and Requests with Neighboring Agencies	. 85
	Develop Carson Ridge Road (?)	86

Planning Process

In 2022, council met over three separate meetings (May 27, 28 and July 9, 2022) and came up with a new strategic plan to cover the next three years (2022-2025). The resulting plan is a living document and is reviewed and confirmed by the council at least annually to inform the creation of the following year's budget. Updates are provided quarterly to the council.

Minutes of the meetings can be found on the city website at https://www.ci.stevenson.wa.us/meetings.



City Council Members



Scott Anderson, Mayor



Kristy McCaskell, Councilmember



Michael Johnson, Councilmember #2



Paul Hendricks, Councilmember #3



Annie McHale, Councilmember #4



Dave Cox, Councilmember #5

Leadership Team

Leana Kinley, City Administrator

Ben Shumaker, Community Development Director

Carolyn Sourek, Public Works Director



Mission and Vision

Our Vision

Those citizens have now spoken, and their vision for the future is to proudly look out their window, walk down their street, or return for a visit in 2030 and honestly say:

"Stevenson is a friendly, welcoming community that values excellent schools and a small-town atmosphere. The natural beauty is enjoyed by residents and visitors through a network of recreational opportunities. The strength of Stevenson's economy is built upon high quality infrastructure and a vibrant downtown that provides for residents' daily needs. Stevenson takes advantage of our unique location on the Columbia River by balancing jobs, commerce, housing, and recreation along the waterfront."



Our Mission

Stevenson is committed to investing in improved infrastructure, stewardship, community & human development. We will adapt, evolve, and progress to maintain our resilient and inviting small-town feel in an agile/nimble and fiscally responsible way.



SWOT Analysis

The prioritized list of the SWOT analysis is below. More details on the analysis can be found in the minutes of the May 27-28th retreat meeting here.

Strengths

- Commitment to excellence / quality environment / caring leadership (seeking what's best, truth, transparency, ethical)
- Staff/diversity
- Vibrant downtown
- Visionary

Weaknesses

- Staff retention
- Public opposition/critical interface/NIMBY
- Limited revenue generation diversity/lack of economic diversity
- Lack of modernization of operations/out of date
- Aging infrastructure

Opportunities

- Growth/development (waterfront, business expansion, etc.)
- Tourism/recreation
- Redistricting

Threats

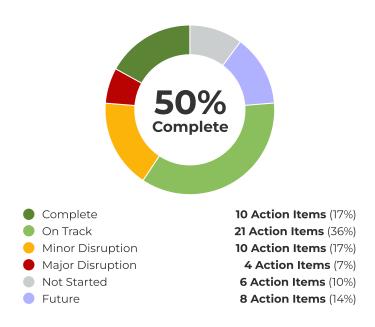
- Houseing (affordable)
- Workforce issues
- Natural disaster/fire/pandemic
- Economic issues (fuel, inflation)

Plan Status and Progress

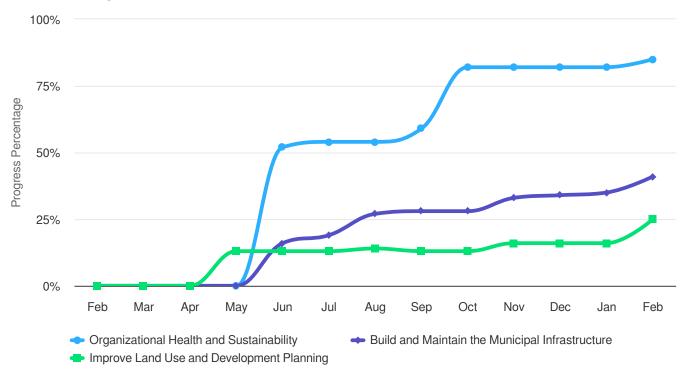
Staff have been working on the action items within the strategic plan since 2022. The Strategic Plan tool through ClearGov was implemented mid-2023.

The biggest struggle with plan implementation is staff resources. While we have added a Planning and Public Works Assistant position to shift the workload from those positions, there remains more action items than available staff. The impact on the plan is delays in implementation or project delivery. As projects wrap up, staff and council will reassess action items for future implementation.

Overall Plan Status



Focus Areas Progress Over Time



Focus Areas



Organizational Health and Sustainability

Overall Progress

85%

Strategies

5



Build and Maintain the Municipal Infrastructure Overall Progress

Strategies

5



Improve Land Use and Development Planning

Overall Progress

25%

Strategies

3

Focus Areas

Organizational Health and Sustainability



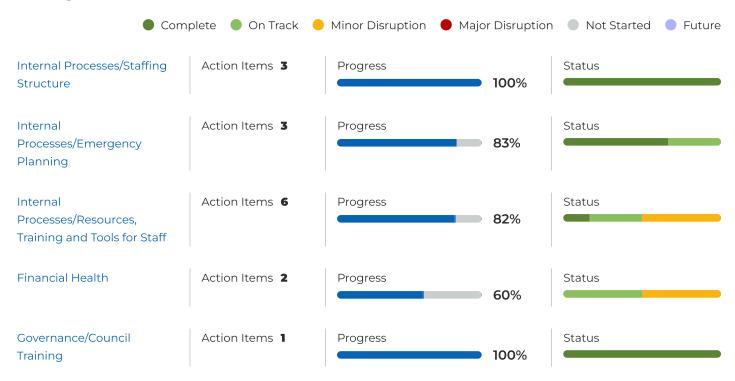




- Complete
- On Track
- Minor Disruption
- Major DisruptionNot Started
- Future

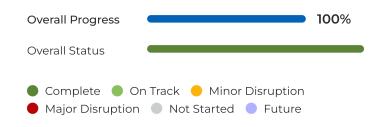
- 7 Action Items (47%)
- 4 Action Items (27%)
- 4 Action Items (27%)
- O Action Items (0%)
- O Action Items (0%)
- O Action Items (0%)

Strategies

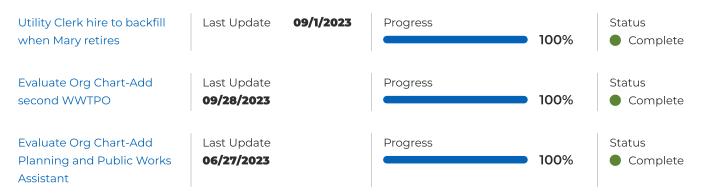


Strategies

Internal Processes/Staffing Structure



Action Items



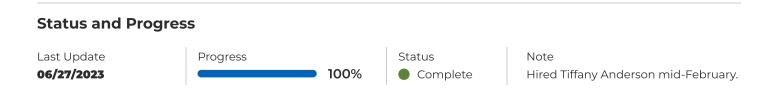
Utility Clerk hire to backfill when Mary retires

Status and Progress Last Update Progress Status Note 09/1/2023 100% Complete Complete. Hired Kaitlyn Conrath. Last Update Progress Status Note 07/13/2023 100% Complete Kaitlyn Conrath hired and starts July 17, 2023. Last Update **Progress** Status 06/27/2023 81% On Track First review of applicants in process.

Evaluate Org Chart-Add second WWTPO

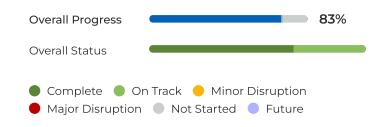
Status and Progress Last Update Progress Status Note 09/28/2023 100% Cody Rosander Hired as WWTPO I Complete Last Update Progress Status Note 06/27/2023 22% On Track Position description updated and job being posted on July 5th, 2023..

Evaluate Org Chart-Add Planning and Public Works Assistant

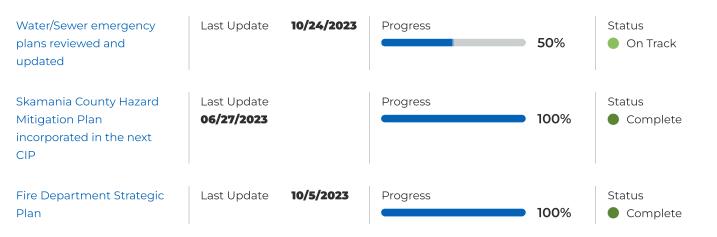


Strategies


Internal Processes/Emergency Planning



Action Items



Water/Sewer emergency plans reviewed and updated



Skamania County Hazard Mitigation Plan incorporated in the next CIP

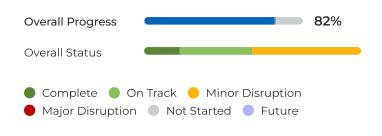


Fire Department Strategic Plan

Status and Progress Last Update Progress Status Note 10/5/2023 100% Complete Fire Department Strategic Plan completed. Implementation efforts underway. Progress Status Last Update Note 06/27/2023 86% Minor Consultant site-visit for department Disruption and community input completed mid-June. Joint City Council and Fire District 2 meeting held on June 22nd to review initial outcomes of the visit. Initial draft plan in staff review.

Strategies

Internal Processes/Resources, Training and Tools for Staff



Action Items CloudPermit System Last Update **Progress** Status Implementation 02/26/2024 85% On Track 10/24/2023 **Informed Consent Training** Last Update **Progress** Status 50% Minor Disruption Asset Management and Last Update 11/7/2023 **Progress** Status Work Order System 86% Minor Disruption Evaluate need for Last Update **Progress** Status additional tools and office 02/26/2024 85% On Track equipment and/or office reconfiguration. **GIS Technology** 11/7/2023 Status Last Update **Progress** 85% Minor Disruption

10/24/2023

Progress

ClearGov budgeting

display tool

Last Update

Status

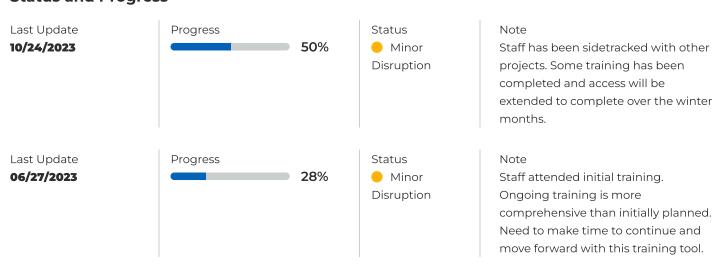
Complete

100%

CloudPermit System Implementation

Status and Progress Last Update Status Note **Progress** 02/26/2024 85% On Track CloudPermit is fully online for Building Permits. Code Enforcement module is next with the goal of a summer completion date, followed by the Planning module completed by the end of the year. Last Update Status Note Progress 10/24/2023 75% Not Started Cloudpermit system is live for building permits. Staff is entering them to start and will transition to public use in the next few months as kinks are worked out. Next phase is the Planning and Code Enforcement modules for 2024. Last Update Progress Status 06/27/2023 26% Minor Staff testing the City database, which Disruption was set-up on June 12th. County version ready to go live.

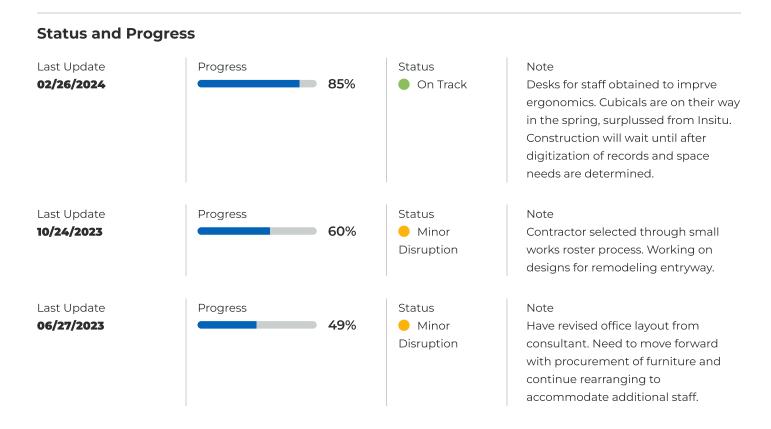
Informed Consent Training



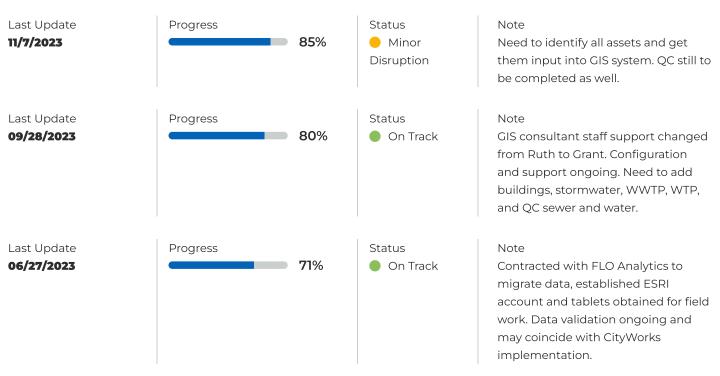
Asset Management and Work Order System

Status and Progress Last Update Status Note **Progress** 11/7/2023 86% Minor Need to get through implementation Disruption by first getting all assets into GIS and identifying a path forward. Last Update **Progress** Status Note 09/28/2023 85% On Track Continue to configure and implement. Expected more support from Centricity. Staff capacity is a challenge for completion of configuration and implementation. Will be an ongoing project. Progress Last Update Status Note 06/27/2023 82% On Track Contracted with CityWorks, set-up is being completed and on-site training is scheduled for July 31-Aug 2.

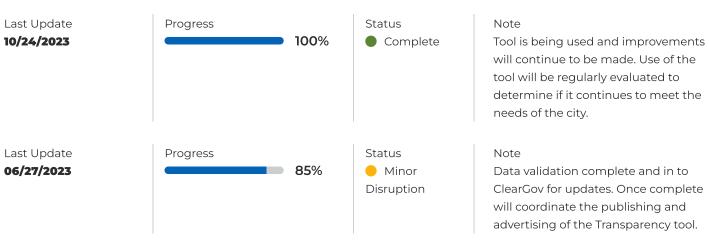
Evaluate need for additional tools and office equipment and/or office reconfiguration.



GIS Technology



ClearGov budgeting display tool




Strategies

Financial Health



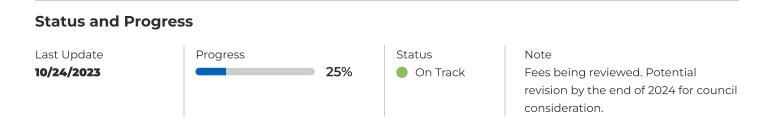
Action Items

Review development and plan review fees for permits, establish fees for development modification process from Engineering Standards.

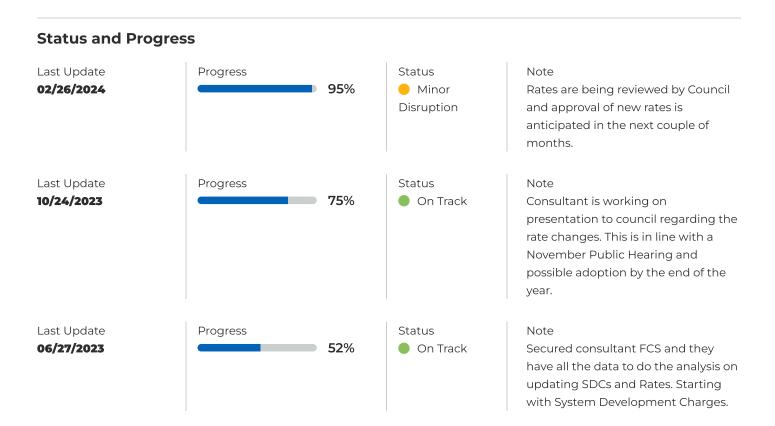


System Development Charge and Utility Rate Restructuring

Review development and plan review fees for permits, establish fees for development modification process from Engineering Standards.

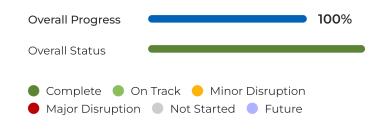


System Development Charge and Utility Rate Restructuring



Strategies

Governance/Council Training



Action Items

Hold monthly workshops with Council

Last Update **10/24/2023**

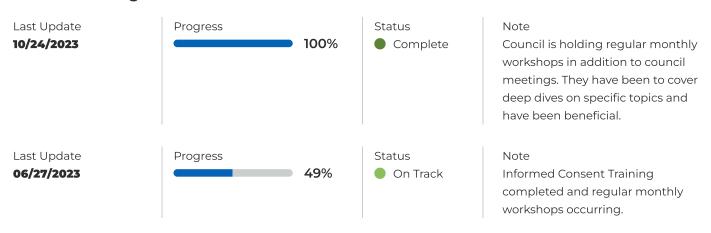
Progress

Status

Complete

Hold monthly workshops with Council

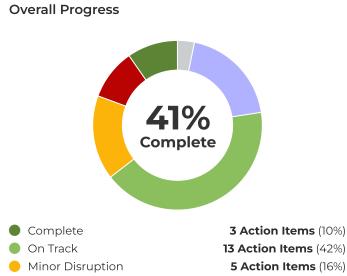
This can be used to cover topics for more in-depth discussion and for required trainings, such as the Public Records Act and Open Public Meetings Act.



Focus Areas

Build and Maintain the Municipal Infrastructure



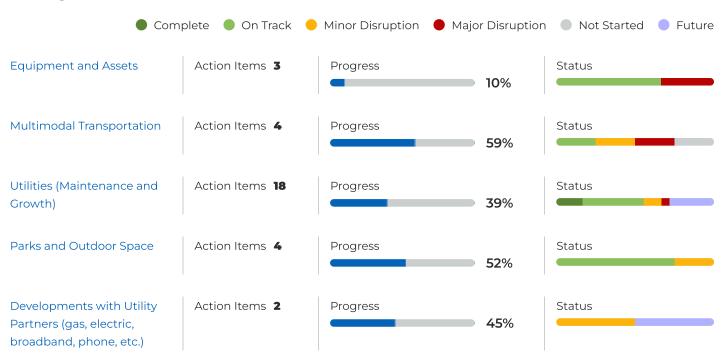


Major Disruption

Not Started

Future

Strategies



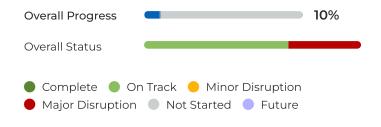
3 Action Items (10%)

1 Action Items (3%)

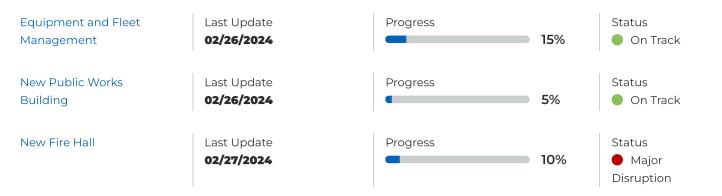
6 Action Items (19%)

Strategies

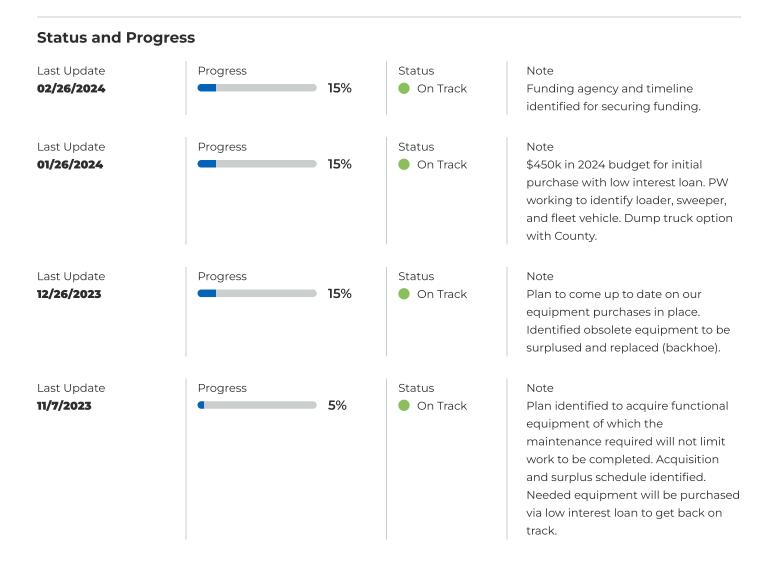
Equipment and Assets



Action Items




Equipment and Fleet Management



New Public Works Building

Status and Progress Last Update Progress Status Note 02/26/2024 5% On Track RFQ for inventory and needs assessment required. Will draft and advertise after First Street project advertisements and awards. Last Update Progress Status 01/26/2024 5% On Track No change - RFQ for City Property Inventory and Needs Assessment being drafted. Status Last Update Progress Note **3**% 12/26/2023 On Track No change. Progress Status Last Update Note 11/7/2023 3% On Track Funding to complete feasibility study and conceptual design is in the 2024 budget.

New Fire Hall

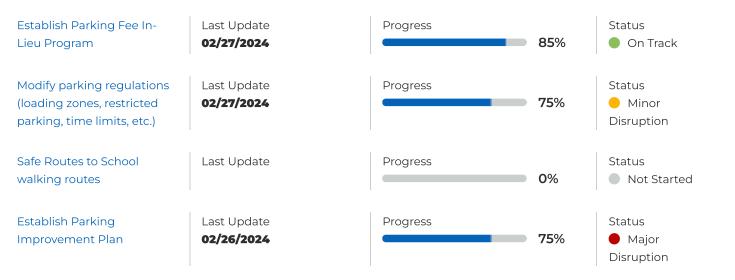


Strategies

Multimodal Transportation



Action Items

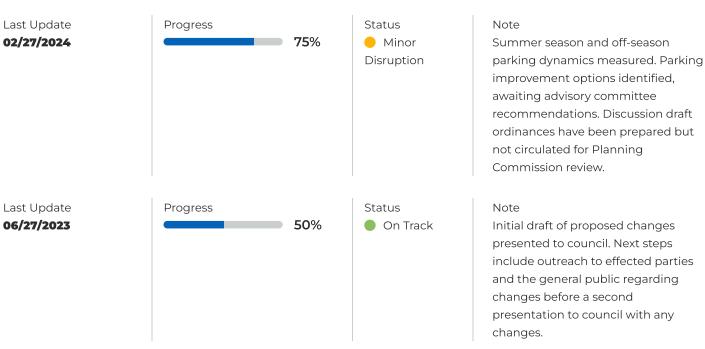


Establish Parking Fee In-Lieu Program

Status and Progress Last Update Progress Status Note 02/27/2024 85% On Track As of Feb PC meeting, Parking Committee needs to schedule a meeting to define priorities then will present to PC. Working on Payment new businesses. Checking grants for upfront funds.

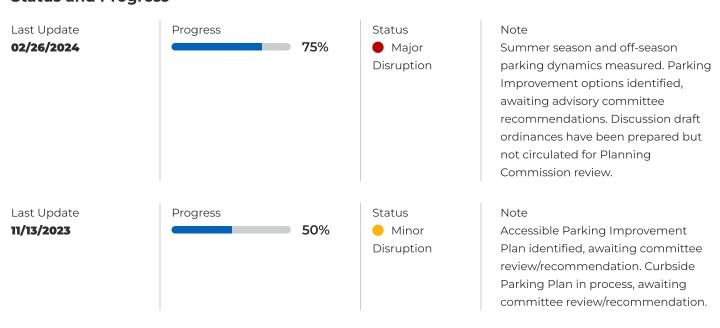
In-Lieu for on site, new construction & Progress Status Note Last Update 06/27/2023 75% On Track A range of fees has been created and is awaiting a presentation and further discussion with council on how to proceed.

Modify parking regulations (loading zones, restricted parking, time limits, etc.)



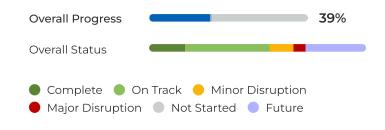
Safe Routes to School walking routes

Establish Parking Improvement Plan

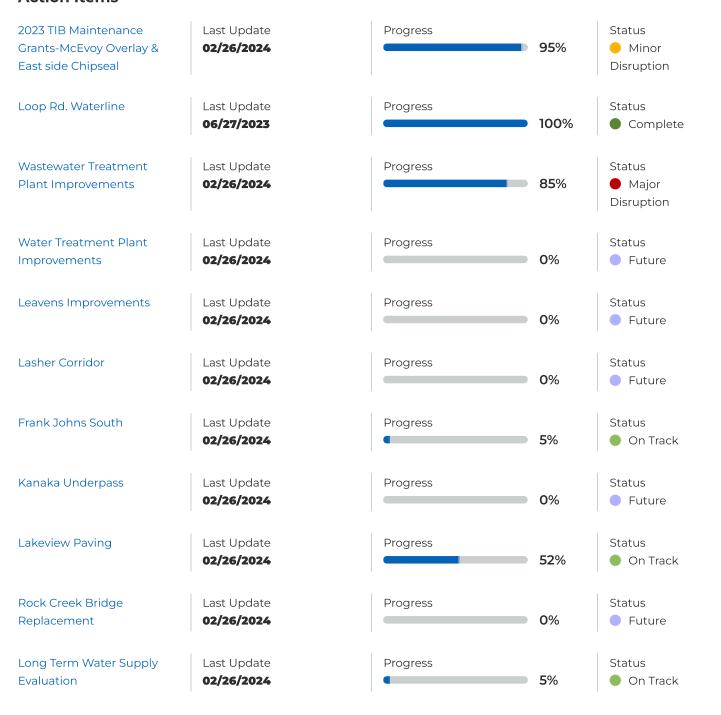


Strategies

Utilities (Maintenance and Growth)



Action Items



Columbia Avenue Realignment	Last Update 02/26/2024		Progress	25%	Status On Track
Cascade Avenue Utility Improvements	Last Update 02/26/2024		Progress	17 %	Status On Track
Collection System Improvements-Phase I	Last Update	07/13/2023	Progress	100%	Status Complete
Main D Extension	Last Update	07/13/2023	Progress	100%	Status Complete
First Street Overlook	Last Update 02/26/2024		Progress	30%	Status On Track
Collection System Improvements-Phase II	Last Update 02/26/2024		Progress	45%	Status On Track
Identify, Plan and Prioritize Deferred Maintenance	Last Update 02/26/2024		Progress	35%	Status Minor Disruption

2023 TIB Maintenance Grants-McEvoy Overlay & East side Chipseal

Status and Progress Progress Last Update Status Note 95% 02/26/2024 Minor Questions regarding reimbursement. Disruption Reached out to Vaughn @ TIB. Last Update **Progress** Status 11/7/2023 95% On Track Final reimbursement request made to TIB. Last Update Status **Progress** Note 09/28/2023 95% On Track All work complete and invoices received. Reimbursements requested. Last Update Status Note **Progress** 06/27/2023 74% On Track McEvoy Overlay has been completed. Prep work is in process for the chipsealing of east side streets.

Loop Rd. Waterline



Wastewater Treatment Plant Improvements

Status and Progress Last Update Status Note **Progress** 85% 02/26/2024 Major Contractor is out of the ground, Disruption working on installing equipment and bringing it online. Last Update **Progress** Status Note 02/26/2024 85% Minor Continuing...still waiting on delayed Disruption electrical equipment. Last Update **Progress** Status Note 85% 01/26/2024 Major Project continues. Contractor plans to Disruption largely demobilize in March while they wait on delayed electrical equipment. Last Update Status Note **Progress** 70% 12/26/2023 Major Construction continues. Schedule has been pushed to early 2025. Disruption Last Update **Progress** Status Note 11/7/2023 65% Major Construction continues. Lead times Disruption on critical electrical and control equipment delays the project by 5 months. New proposed finish date in August 2024. Last Update **Progress** Status Note 09/28/2023 50% On Track Project advances. Basins are poured and cured. Blower building and electrical in the works. Status Note Last Update **Progress** 06/27/2023 51% Construction of the aeration basins is Major Disruption wrapping up and work is beginning on the Headworks. A major delay of a key relay switch pushed the project out to August of 2024.

Water Treatment Plant Improvements

Status and Progress Last Update Progress Status Note 02/26/2024 0% Future Last Update Status **Progress** Note 0% 02/26/2024 Future Last Update Status Progress Note 0% 11/7/2023 Future Last Update Progress Status Note 11/7/2023 10% On Track Backwash mechanism replacement complete. Hold for repainting in the Spring. Last Update Progress Status Note 09/28/2023 5% On Track Backwash replacement quote received and accepted. Painting request for bids in the Spring for Summer work. Last Update **Progress** Status Note 07/13/2023 0% Not Started

Leavens Improvements

Status and Progress Last Update Progress Status Note 02/26/2024 0% Future Last Update Status Note **Progress** 0% 01/26/2024 Future No change. Last Update Status Note **Progress** 0% 12/26/2023 Future No change Last Update Progress Status Note 11/7/2023 5% Future No change Status Last Update Progress Note 09/28/2023 **3**% On Track No change Last Update Status Note Progress 07/13/2023 5% On Track Met with PUD to discuss undergrounding utilities and removing pole in the parking lane along Leavens ahead of, or at the same time as the street project takes place. Planned for 2025 construction pending TIB funding.

Lasher Corridor

Status and Progress Last Update Progress Status Note 02/26/2024 0% Future Updates regarding funding for the Lasher Street project: House passed budget and this project is on a list they propose to fund. Last Update Progress Status Note 01/26/2024 0% Future No change. Last Update Progress Status Note 12/26/2023 0% Future No change Last Update Progress Status Note 11/7/2023 3% Future Lasher funding put off. Construct in 2027 per CIP. Last Update Progress Status Note 09/28/2023 5% Minor No change Disruption Last Update Progress Status Note 07/13/2023 5% Minor Initial grant application for part of the Disruption project was not successful. Staff will reapply in the next funding cycle and look at other options for project completion.

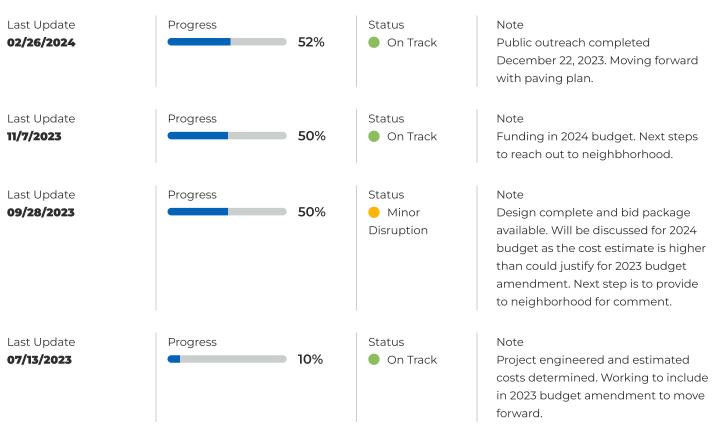
Frank Johns South

Status and Progress Last Update Progress Status Note 02/26/2024 5% On Track Still in Scoping/Preliminary Engineering phase. Still in Scoping/Preliminary Engineering phase. Last Update Progress Status 01/26/2024 5% On Track Project with Grayling for next steps. Schedule in smartsheets. Last Update Progress Status Note 12/26/2023 3% Not Started Discussed with Grayling next steps survey, ROW, and public engagement are next steps. Last Update Status Progress Note 11/7/2023 3% Future Funding in Fall 2024, Design in 2025/2026, Construction in 2027. Last Update **Progress** Status Note 09/28/2023 0% Not Started No change Last Update Progress Status Note 07/13/2023 0% Not Started

Kanaka Underpass

Status and Progress Last Update Progress Status Note 02/26/2024 0% Future Last Update Status Note **Progress** 0% 01/26/2024 Future No change Last Update Status Note Progress 0% 12/26/2023 Future No change Last Update Progress Status Note Future 11/7/2023 0% Funding 2025, Design 2026/2027, Construction 2027/2028 Last Update Progress Status Note 09/28/2023 5% On Track BNSF has an easement request process which we will work towards once staff capacity improves. Last Update **Progress** Status Note 07/13/2023 5% Major Initial engineering stalled when no Disruption easement under the railroad tracks could be found, and the right of way is not on the original plat of the city. The property is owned by BNSF and the next step is to reach out and see if they have documentation.

Lakeview Paving



Rock Creek Bridge Replacement

Status and Progress Last Update Status Note **Progress** 0% 02/26/2024 Future Last Update Status Note **Progress** 5% 01/26/2024 Future No change. Status Last Update Progress Note 0% 12/26/2023 Future No change Status Last Update Progress Note 11/7/2023 0% Major No change Disruption Last Update Progress Status Note 09/28/2023 5% Major Funding application submitted based upon incorrect information regarding Disruption bridge condition and no funding received. This project will not advance. Status Last Update **Progress** Note 07/13/2023 5% Minor Funding applied for and initially Disruption denied due to the condition of the bridge not meeting requirements. An on-site meeting with the funding agency is planned for August to review the condition of the bridge to determine need.

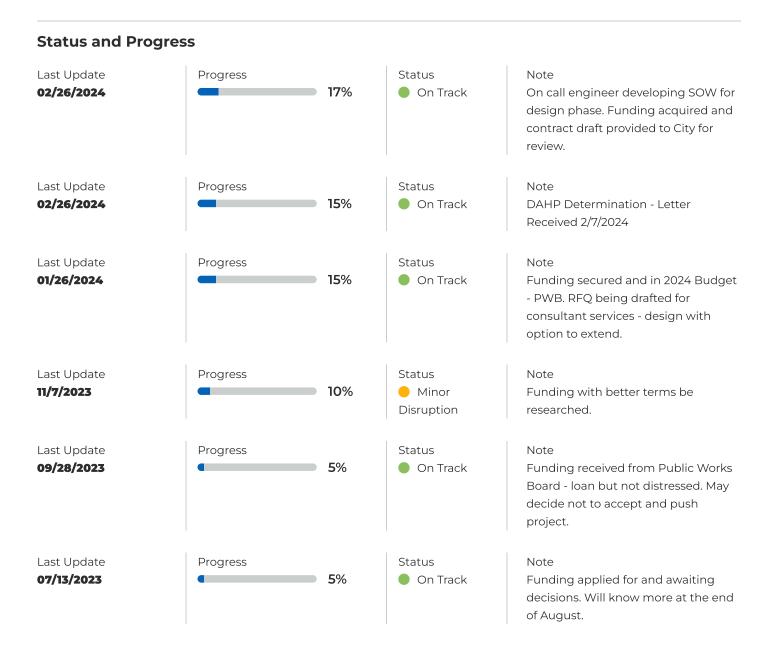
Long Term Water Supply Evaluation

Status and Progress Last Update Status Note **Progress** 02/26/2024 5% On Track Working towards Engineering RFQ. Last Update Progress Status Note 5% 11/7/2023 On Track Funding for Well Assessment application complete and submitted. Static water level transducer to be installed in the well in early Nov as we await the results of the grant application. Progress Status Note Last Update 09/28/2023 5% On Track Funding identified for well stress test and wellhead modeling. Hydrogeo analyses may inform opportunities for modifications to current well. Cost estimates for repair of Rock Creek Intake and Treatment Upgrades for Hegewald Well as Greyling Deliverab Last Update Progress Status Note 07/13/2023 10% On Track Contracted with Grayling Engineering to evaluate repairs needed or if it needs to be replaced.

Columbia Avenue Realignment

Status and Progress Last Update Progress Status Note 02/26/2024 25% On Track Feasibility study submitted. Land acquisition in process. Last Update Status **Progress** Note 02/26/2024 20% On Track Advancing project forward with Funding Applications. Progress Status Note Last Update 10/24/2023 20% On Track Initial feasibility plan almost complete. Expected submission by the end of the year. Last Update Progress Status Note 07/13/2023 15% On Track Initial development feasibility is being reviewed to determine whether or not to move forward with the project.

Cascade Avenue Utility Improvements



Collection System Improvements-Phase I

Last Update O7/13/2023 Progress Status Note Project mostly complete. Final USDA on-site inspection for project close-out scheduled for August 17, 2023.

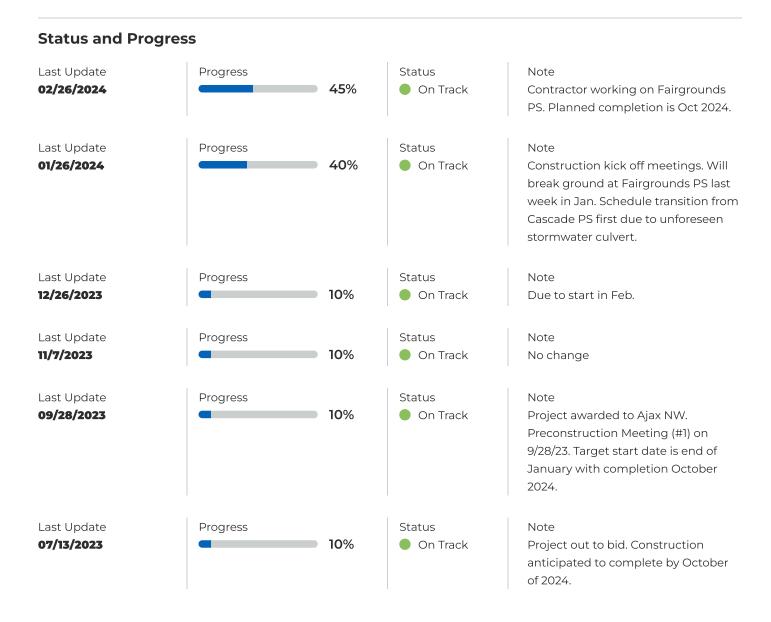
Main D Extension



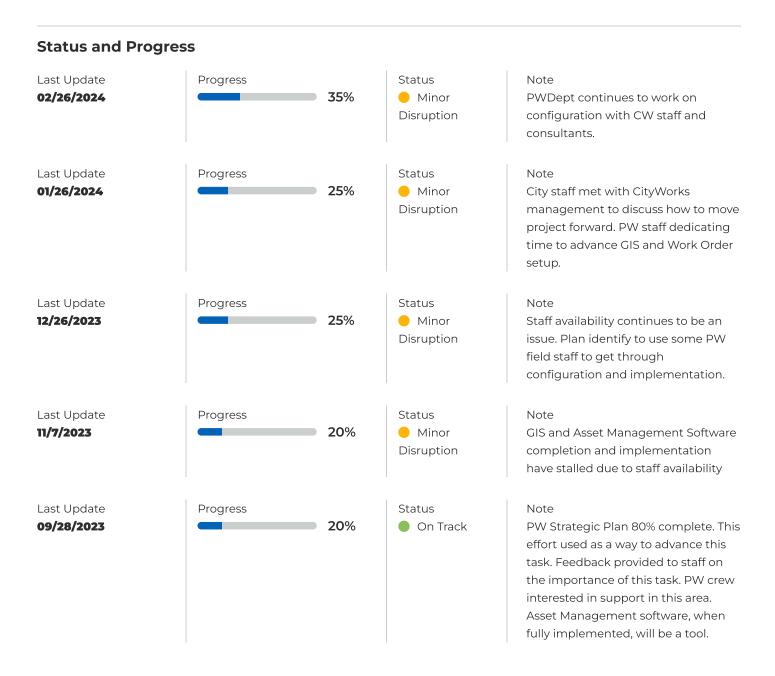
First Street Overlook

Status and Progress Last Update Progress Status Note 02/26/2024 30% On Track Construction Engineer RFQ on website 2/16, first publication 2/21-Second 2/28. Notification of Successful bidder 3/25. Last Update Progress Status 01/26/2024 20% Minor WSDOT paperwork efforts continue. Disruption WSP deliverables delayed to end of January. Status Last Update Progress Note 12/26/2023 15% On Track Updated cost estimate received. Updated plans/specs due mid Jan. Communication with WSDOT ongoing. TIB funding contract in place. Last Update Progress Status 11/7/2023 12% On Track Contract signed to complete design with WSP. Last Update Status Note **Progress** 09/28/2023 12% On Track Proposal from WSP received for Final Design and Bid Support. Negotiations and Scope clarification in progress. Last Update **Progress** Status Note 07/13/2023 10% On Track Major funding for project secured through WSDOT Transportation Alternatives Grant. Working on TIB funding and other sources to complete project. Engineering RFQ will be going out soon.

Collection System Improvements-Phase II

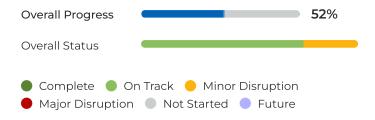


Identify, Plan and Prioritize Deferred Maintenance

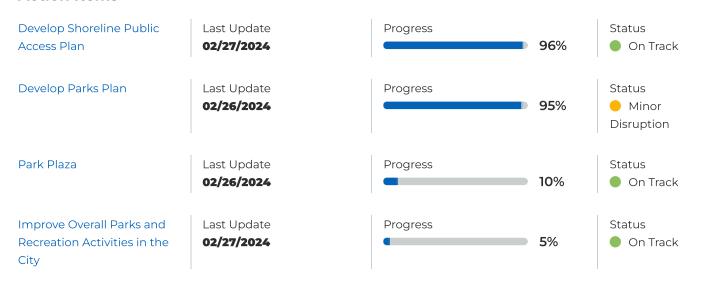


Strategies

Parks and Outdoor Space



Action Items



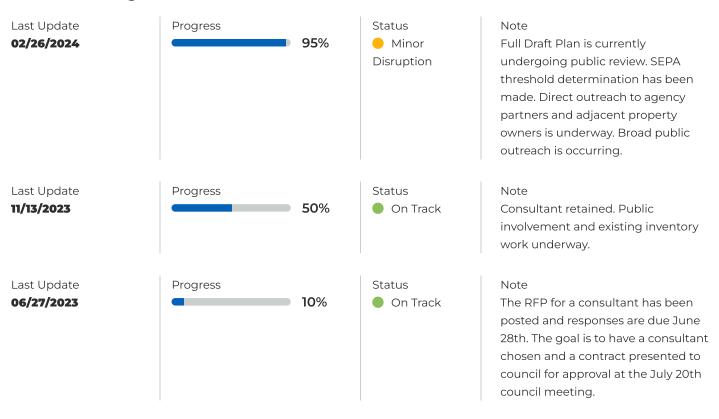
Develop Shoreline Public Access Plan

Status and Progress Last Update Progress Status Note 02/27/2024 96% On Track Dec 2023 PC meeting commission approved the permit subject to conditions and findings of fact. Permit holder is negotiating the amt of pymt in lieu of public access and their proportionate share of project cost. Status Last Update Progress Note Minor 08/2/2023 95% Updated draft plan is available for Disruption public review and comment. SEPA threshold determination has been made. The Planning Commission will hold a public hearing in August whereafter a recommendation of approval could be made. Last Update Progress Status 06/27/2023 85% Minor The initial draft has been presented Disruption and is now undergoing revisions. The revised draft will be presented to

council at the July 20th meeting.

Develop Parks Plan

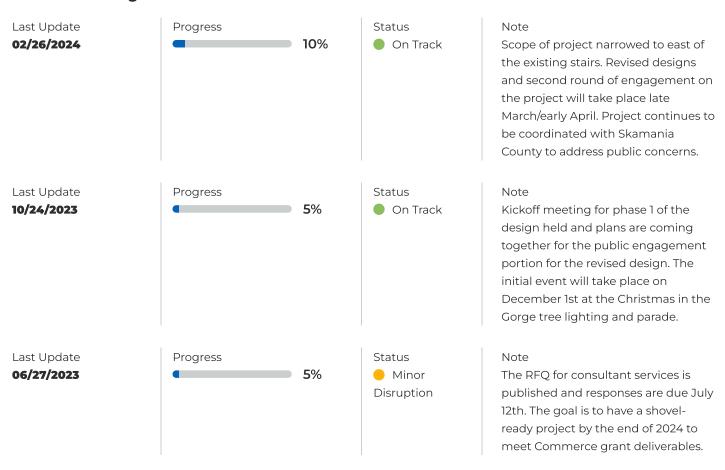
Status and Progress



Attachments

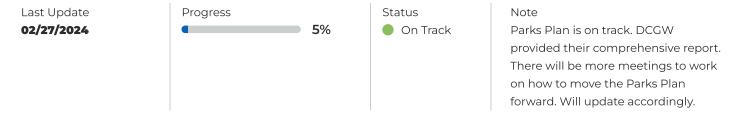
- Draft Parks, Recreation and Open Space (PROS) Plan
- Draft PROS Plan Appendices

Park Plaza



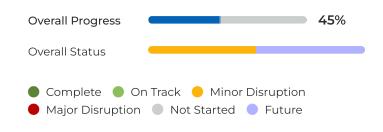
Improve Overall Parks and Recreation Activities in the City

This includes possibly adding a dog park, increase green space, support the pool and improving overall the parks in the city. Most of this will be addressed in the Parks Plan and no timeline is set for this Action item.




Strategies

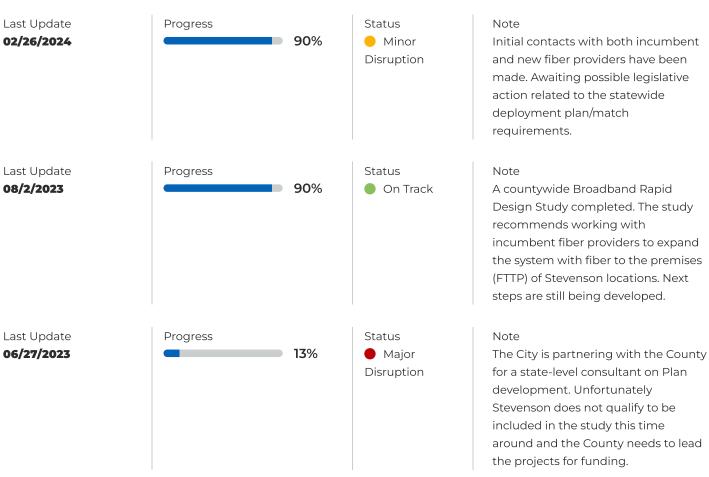
Developments with Utility Partners (gas, electric, broadband, phone, etc.)



Action Items

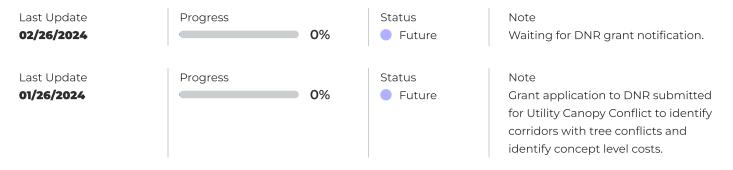


Develop a Broadband Plan



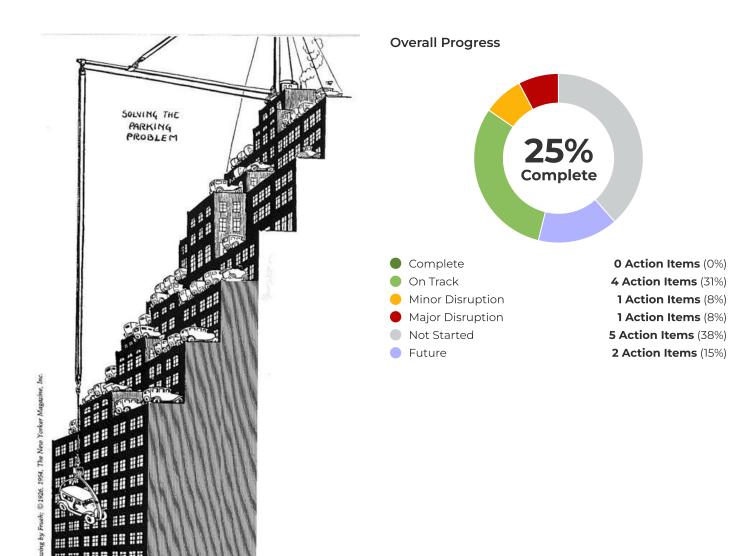
Develop Undergrounding Plan

In discussions with Skamania PUD, the city needs to hire a consultant to establish a plan with associated costs for implementation in coordination with the PUD. The PUD cannot develop the plan.

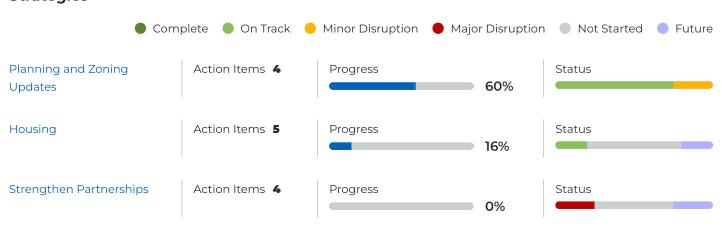


Focus Areas

Improve Land Use and Development Planning

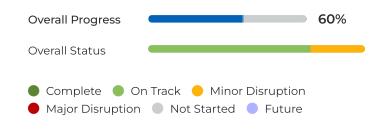


Strategies

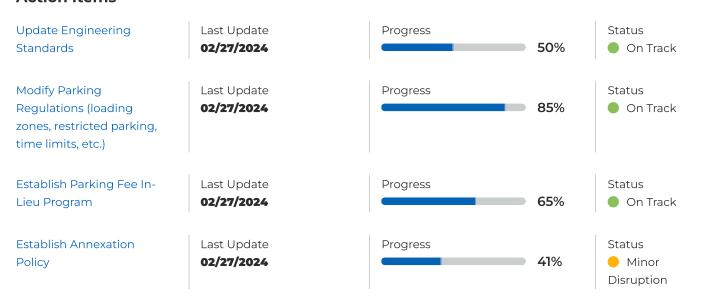


Strategies

Planning and Zoning Updates



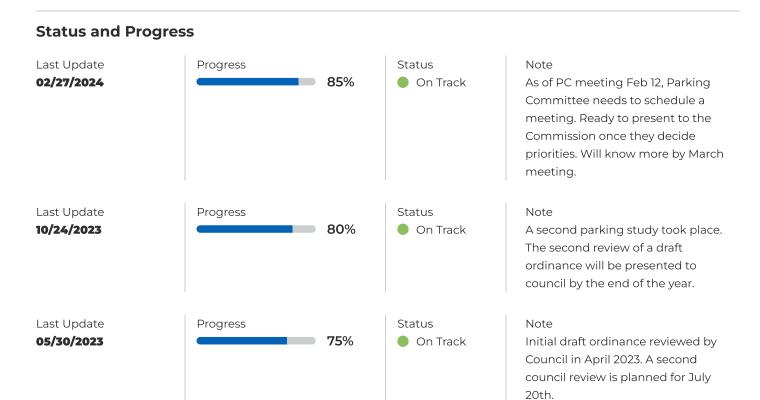
Action Items



Update Engineering Standards

Status and Progress Last Update Status Note **Progress** 02/27/2024 50% On Track Eng Stds are being updated. Updates for Chpts 1-7 have been added to calendar for completion and review. Last Update **Progress** Status Note 11/7/2023 10% Minor Staff availability continues to stall this Disruption project. Last Update Status **Progress** Note 10% 09/28/2023 Minor Staff capacity has stalled progress on Disruption this project. Last Update Status **Progress** Note 06/6/2023 20% On Track Last Update **Progress** Status Note 06/6/2023 0% Not Started Last Update Progress Status 05/31/2023 20% On Track Updating Status and Progress to reflect current situation. Last Update **Progress** Status Note 05/30/2023 20% Not Started Last Update **Progress** Status 05/30/2023 0% On Track Selected City of Washougal Standards to modify to fit the City of Stevenson. First review of document for overall changes and direction has been completed. The next deliverable of a chapter reviewed for detail will be sent next week.

Modify Parking Regulations (loading zones, restricted parking, time limits, etc.)



Establish Parking Fee In-Lieu Program

Last Update O2/27/2024 Progress Status On Track Parking Committee working on Payment in Lieu for onsite, new construction and new businesses. Looking into grants, or other ways to get funds upfront, and will look to include "No Action" items.

get funds upfront, and will look to include "No Action" items.

Progress

Status

On Track

Note

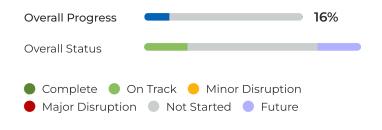
The Parking Committee has met and is planning an additional survey in July to further identify the issue. Infrastructure for future improvements are being refined. Estimates are being prepared to present to council.

Establish Annexation Policy

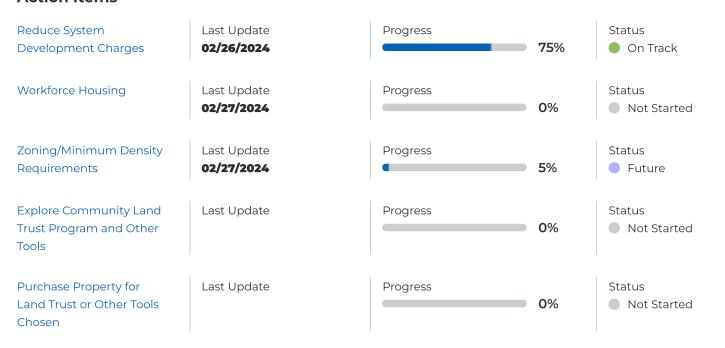
Status and Progress Last Update Status Note **Progress** 02/27/2024 41% Minor As per subcommittee lead, Jeff Disruption Breckel, Annexation Committee has not met. There are no updates. Was hoping sewer issues would be resolved, but they have not. Waiting on those decisions to move forward. Last Update Progress Status Note 11/13/2023 40% Minor Committee Created. Guidance on Disruption annexation method, area, financial indebtedness gathered. Guidance on utility services on hold. Last Update **Progress** Status Note 08/2/2023 10% Major Planning Commission subcommittee Disruption lead had scheduling conflicts in early 2023. Subcommittee activities resumed in July. A subcommittee draft policy is anticipated in August. The draft will be used to identify the appropriate public outreach strategy. Last Update **Progress** Status Note 05/30/2023 5% Major Planning Commission has added this Disruption to their yearly plan with an initial goal of completion mid-2023. Progress is delayed due to staff turnover at the County Planning Department.

Strategies

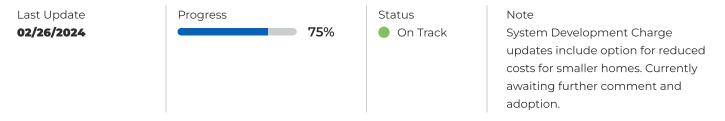
Housing



Action Items



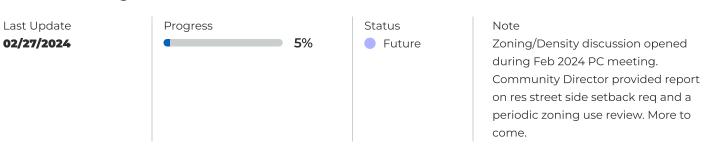
Reduce System Development Charges



Workforce Housing

Last Update 02/27/2024	Progress	0%	Status Not Started	Note Met with Lodge regarding workforce housing possibilities. They will reach out when ready to provide plans.
------------------------	----------	----	---------------------	--

Zoning/Minimum Density Requirements

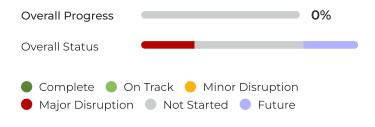


Explore Community Land Trust Program and Other Tools

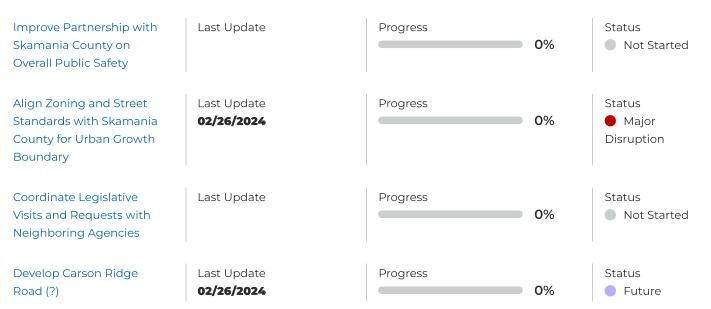
Purchase Property for Land Trust or Other Tools Chosen

Strategies

Strengthen Partnerships



Action Items



Improve Partnership with Skamania County on Overall Public Safety

Align Zoning and Street Standards with Skamania County for Urban Growth Boundary

Status and Progress Last Update Status **Progress** Note 0% No update. Timeline still controlled by 02/26/2024 Major Disruption the County. Last Update **Progress** Status Note 05/30/2023 0% Major Progress has been stalled due to staff Disruption changes with Skamania County Public Works Director and within the Skamania County Planning Department. Timeline controlled by the County.

Coordinate Legislative Visits and Requests with Neighboring Agencies

Develop Carson Ridge Road (?)

