2020 Road Damage

A partial photographic log of Damage to Uintah-Wasatch-Cache National Forest Route 014 (a.k.a. Santaquin Canyon Road)

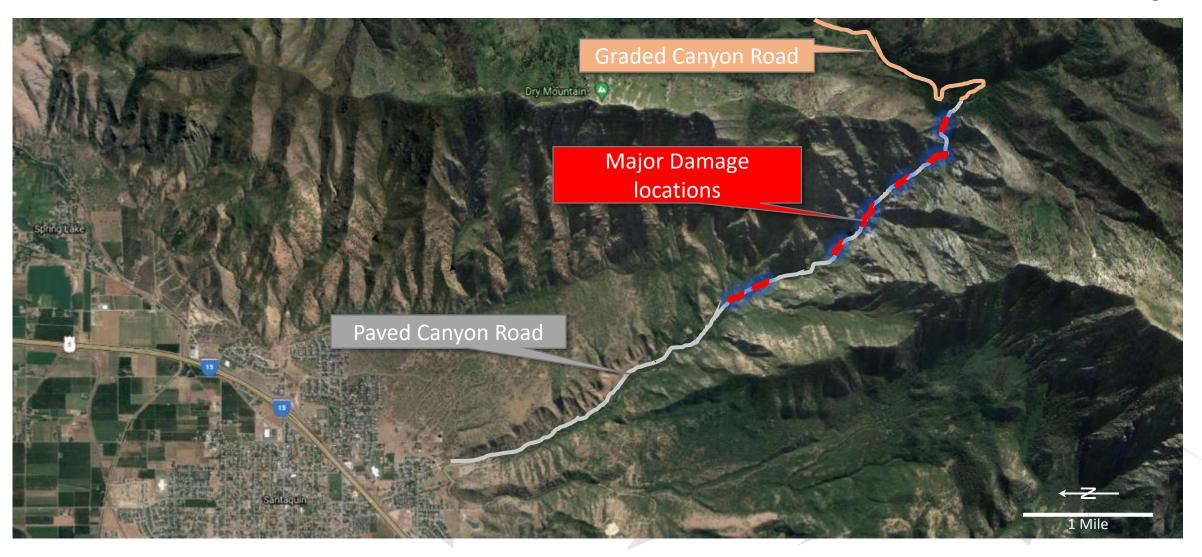


Images taken August 10 & 31, 2021 By Ryan Lind, Santaquin Fire/EMS Chief & Dennis Marker, Santaquin Operations Manager


2020 Road Damage



2019-2020 Road Damage



2020 Road Damage



Looking downstream




2020 Road Damage

#2



2020 Road Damage #2





Looking upstream

Looking downstream



2020 Road Damage #3



Looking upstream

2020 Road Damage #3






Looking upstream

Looking downstream


2020 Road Damage #4



Santaquin Canyon 2020 Road Damage #5




























Exposed 6 x 4 culvert Dated 6-15-2001



Damaged culvert terminus



Confluence of Summit Creek and local watershed





#8



2020 Road Damage #9



2020 Road Damage #10



Normally, the flows from this watershed (top left) are manageable along the left shoulder, but burned over conditions resulted in flows that crossed Santaquin Canyon Road and eroded shoulder areas on the right side of the road.

This location and those preceding locations in this packet are those areas with most significant damage. There are many other areas along the road where shoulders will need to be reconstructed and segments of the road replaced.

Please contact Santaquin City at 801-754-3211 to discuss



Dennis L Marker, AICP, MPA

Santaquin Operations Manager 275 West Main Street, Santaquin, UT 84655 O 801-754-1907, F 801-754-3526 dmarker@santaquin.org