Land Use Types

Residential Low Density

This land use is indicative of large-lot singlefamily homes. Typically speaking, lot sizes within any low density development will range between 15,000 square feet and 1+ acre in size. While a variety of lot sizes may be used, the total gross density of low density residential neighborhoods should not exceed 1.6 dwelling units per acre. Large-lot homes will provide a continuation of the rural atmosphere and feel that was intensely expressed by Prosper's residents. Most low density residential areas will be located in Northwest and Northeast Prosper.



Residential Medium Density

Medium density residential is also representative of single family detached dwelling units. Lot sizes in medium density residential neighborhoods could range between 12,500 and 20,000 square feet in size. A variation in lot sizes may be permitted to achieve a goal range in density. While a variety of lot sizes may be used within medium density residential neighborhoods, the gross density of such developments will typically not be less than 1.6 dwelling units per acre or greater than 2.5 dwelling units per acre.





Town of Prosper, TX


Residential High Density

High density residential represents the most intense residential land uses permitted in Prosper. High density single family uses will consist of developments greater than 2.5 dwelling units per acre and lot sizes smaller than 10,000 square feet. Within Prosper, the high-density residential district is reflective of the Artesia development, where single family residential lot sizes and dwelling units per acre will be substantially higher than the rest of the community. High density residential may be located within the Dallas North Tollway, Highway 380, Town Center and Old Town Districts. In such areas, high density residential may take the form of multifamily or single family attached dwelling units and may include mixed-use lofts/apartments, patio homes, snout houses, brownstones and townhomes.



Retail and Neighborhood Services

Neighborhood services typically include retail establishments that provide merchandise for retail sale, banks, neighborhood office and small medical offices. Retail uses are particularly important because they contribute to Prosper's tax base through both property and sales taxes, making their inclusion attractive and often times competitive. Within Prosper, neighborhood service uses will likely occur at major intersections along the Dallas North Tollway, Highway 380 and Preston Road corridors. Neighborhood service uses should also be strategically placed along the Town's perimeter in order to attract patrons from neighboring communities, enhancing sales tax revenue opportunities. The majority of neighborhood service activity within Prosper will likely be included within the Dallas North Tollway, Highway 380, Town Center and Old Town districts.





Town of Prosper

Dallas North Tollway District

The Dallas North Tollway district will consist of the most intense land uses within Prosper. A diverse mixture of office, retail and residential will likely develop along the corridor. Mid-rise office (up to 12 stories) may be permitted throughout the corridor. Office buildings should be designed for a "campus feel"—they should be oriented towards common public space with significant landscaping and should be linked by a pedestrian network. A common architectural theme should also be established for a consistent visual appearance. Mixed-use development should be encouraged and should contain a mixture of office, retail and residential uses. Mixed-use lofts/apartments would be the most appropriate residential use within this district. Structured parking should be encouraged in more intense areas to limit the presence and visibility of large parking lots. Structured parking should be oriented in a way that minimizes visibility from the Tollway.



Highway 380 District

Much like the Dallas North Tollway district, the Highway 380 district will contain a variety of different uses. The major contrast between Highway 380 and other districts will be the inclusion of a big box development and commercial service uses. Types of appropriate commercial include hotels, banks, vehicle refilling stations with a convenience store, home service centers with outside storage, garden center with outside storage and other similar uses which serve the community but are not necessarily desired on Preston Road or within the Dallas North Tollway corridor. Residential land uses may be appropriate within certain areas, particularly away from major intersections where retail and commercial will be the highest and best land use. Residential land uses may include patio homes, snout houses, townhomes and brownstones. These residential areas may serve as a buffer between more intense activity along Highway 380 and low density residential areas to the north.







Town Center District

The Town Center district is a continuation of the area defined by previous planning efforts as a future location for a large scale mixed-use development. The Town Center would include a mixture of land uses but development will be less intense than that located along Highway 380 and the Dallas North Tollway. Retail, small scale office, and residential uses would be included within this district, but the primary intent should be focused on dining and shopping. Public space should be a major component of this area, creating space for families and residents of Prosper to meet and socialize. Open space located within the Town Center could be used for community events, festivals and school events. Urban design should accommodate the pedestrian while providing automobile access and discreet parking. Residential uses may include mixeduse lofts/apartments, patio homes, townhomes and brownstones. Areas of single family residential may also be permitted, particularly on the northern side where the development abuts the Old Town district.

Old Town District

The Old Town district is the heart of Prosper. This historic area of the community is intended to include a variety of boutique type land uses, ranging from unique and local retail establishments, restaurants and offices. Many of the historic homes within the Old Town district, particularly areas along First Street and Broadway, may gradually convert to boutique office and retail establishments. The most opportunistic possibility for a transit stop, if desired by future residents, would be within the Old Town district, which could facilitate redevelopment of the downtown area. If this occurs, high density residential options, such as live-above lofts/apartments, may be considered. The historic past of the community should be preserved. The community's beginnings as a farm community in rural Collin County are part of what defines Prosper, and these attributes should be preserved as new infill development occurs.







Town of Prosper

Business Park

A Business Park district, located to the west of the BNSF Railroad between Prosper Trial and First Street, will include a variety of potential land uses including light industrial, commercial warehousing, office storage and commercial uses with outside storage. While outside storage will likely occur and be necessary within this district, significant effort should be placed on the visual integrity of the district, particularly when located in higher visibility areas. When such uses abut roadways, larger landscape setbacks, such as 40 feet setbacks, that include berms and evergreen shrubs/trees should be used to protect the visual integrity of roadways and the public view. All outside storage should also be screened from public view and from adjacent properties. The location of the BNSF railroad and close proximity to the Dallas North Tollway provide the Business Park with significant accessibility. Uses located along First Street, Prosper Trail and other perimeter areas should incorporate a higher degree of landscaping and architectural design in order to protect the visual integrity of Prosper's roadways.





Town of Prosper, TX