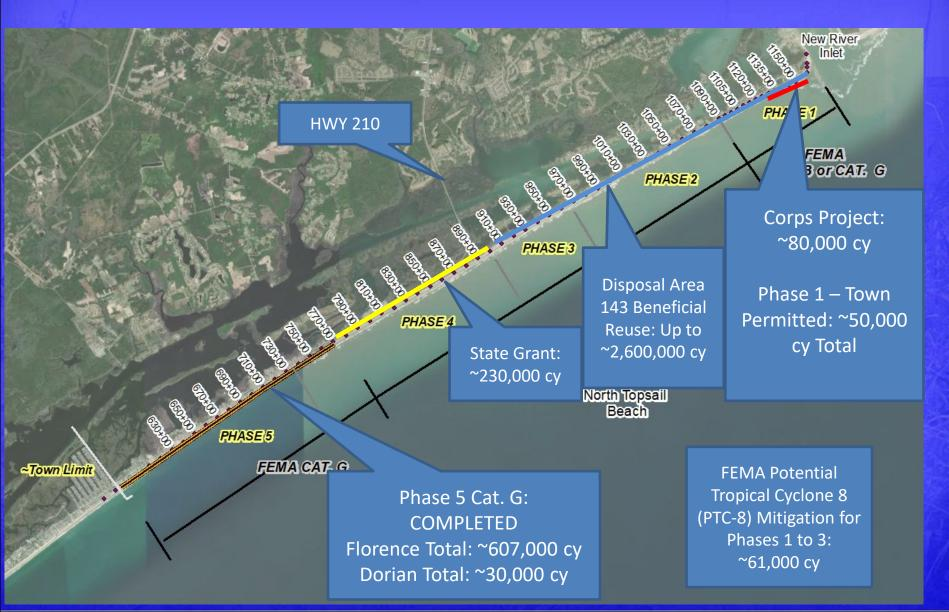


Recent and Upcoming Projects Overview State Grant, Beneficial Reuse, FEMA, Corps Projects



USACE Navigation Dredging and Placement Corps Project Awarded to Southwinds:

SECTION 2 TANGENT

On site January 28 and anticipated finish by end of February. Dredge experienced some mechanical issues.

🖉 🔳 WILKO

Service status

Add to fleet

Moorer

New River Inlet Ro

SEA GATE [US] ATD: 2025-01-05 11:05

Vessel details

9 hours, 42 minutes ago (AIS source: Ter

Past trac

Draught

N/A

Dredging

Fill Placement in Phase 1

RTH TOPSAIL BEACH

ERIAL SHALL BE PLACED LACEMENT WIDTH UNTIL IDTH OF TYPICAL BEACH SCRETION OF THE C.O.R.

© 2024 Microsoft Corporation

Estimated Yardage : 80,000 cy Begins at 2334 New River Inlet Road and Works South

SUMATE DEGINNING POIN

TO DEACH PLACEMENT

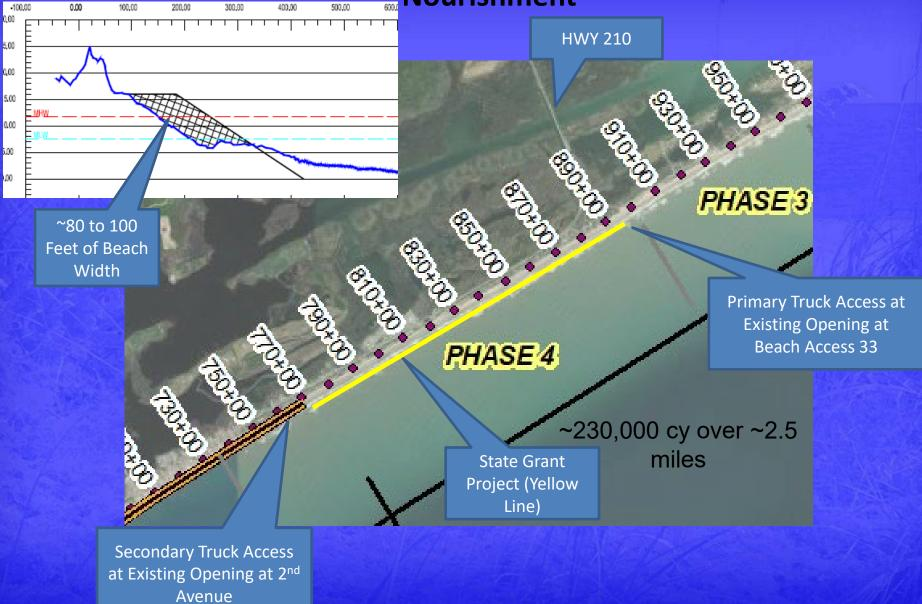
IEW RIVER IN

COMPLETED FEMA Mitigation Nourishment in Phase 5 (and some Phase 4) Beach (not Dune) Nourishment. ~3.5 Miles of Restored Beach. Held up well to PTC-8 and other recent storms.



Successful State Grant in Phase 4. Beach (and some Dune)

Nourishment



Phase 4 Nourishment

~120,000 cy Placed



Disposal Area (DA) 143 Beneficial Reuse and Placement in Phases 1, 2, and 3



Potential Tropical Cyclone (PTC) 8

DECLARED OCTOBER 19, 2024

SUMMARY

STATE:	North Carolin	a	
NUMBER:	FEMA-4837-	DR	
INCIDENT:	Potential Trop	oical Cyclone Eight	
INCIDENT PERIOD:	-20, 2024		
DATE REQUESTED BY GOVERNOR:		October 16, 2024	
FEDERAL COORDINATING OFFICER:		E. Craig Levy, Sr. National FCO Program	

DESIGNATIONS AND TYPES OF ASSISTANCE:

INDIVIDUAL ASSISTANCE (Assistance to individuals and households):

Not Requested.

<u>PUBLIC ASSISTANCE</u> (Assistance for emergency work and the repair or replacement of disaster-damaged facilities):

Brunswick, Carteret, New Hanover, and Onslow Counties.

Dune losses for Phases 1,2,3 & 4

Public Assistance

APPLICANT BRIEFING Potential Tropical Cyclone Eight 2024

Public Assistance (PA)

Provides grants to eligible state, local governments, EBCI and eligible private non-profits ("Applicants") to assist with the cost of responding to and recovering from disasters

Governing Laws, Regulations, and Policies

Sep 17, 15:00 Laurthborg Lumberton Sep 17, 9:00 Hartsville Dadington Hampstead FEDERAL EMERO	Program Regulations	Procurement Requirements	Policy
Hartsville Darlington			ATT
	AL PLANNING AND HISTOF		
	IP) GREENSHEET FOR DR-4		AND SECON
Sunside Beach Lytrells Inter PTC 8 Rainfall (Sept. 16, 2024)			

Potential Tropical Cyclone (PTC) 8

Dune Losses

	Shoreline Length (miles)		Net loss (CY)	Gross Loss (CY)	
PHASE 1		1.5	14,641	15,629	
PHASE 2		2.3	22,068	33,710	
PHASE 3		1.3	7,414	7,697	
PHASE 4		3.2	16,956	26,274	
	TOTALS		61,079	83,310	

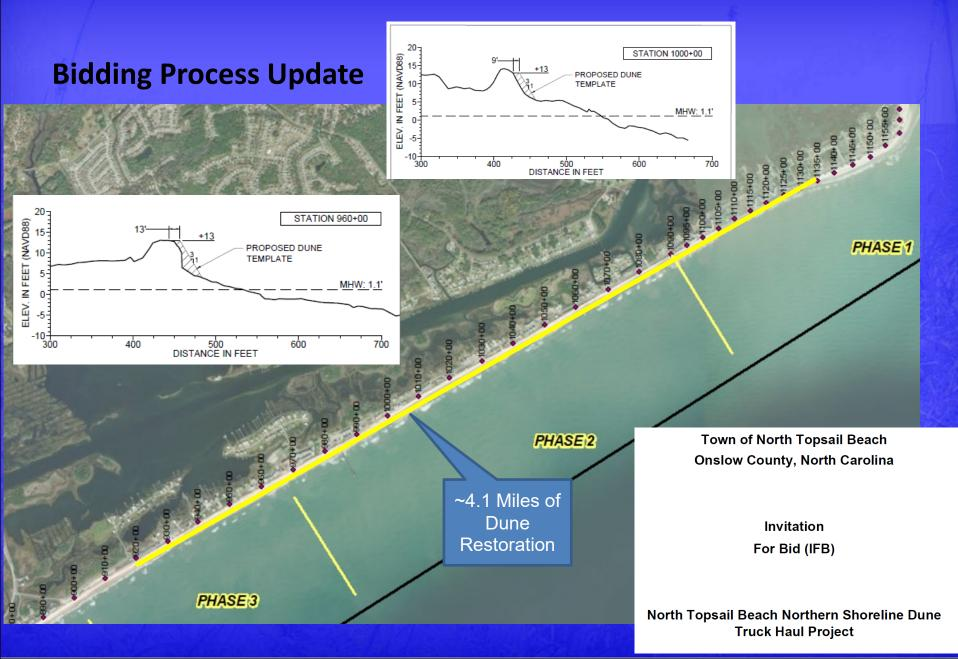
Net Losses =~61,000 cy







Northern Shoreline Dune Restoration (Phases 1 to 3 for 61,000 cy)



Town Beach Projects Updates

- Phase 1 Corps AIWW Project (~80,000 cy estimated, Southwinds Dredging).
- New River Inlet Management Master Plan EIS: Final Sections of Draft EIS under development.
- State Grant Nourishment ~230,000 cy in Phase 4 proceeding as planned
- Post Tropical Cyclone Survey submitted to FEMA/NCEM for PTC 8. 61,000 cy. Focus on Phases 1,2 and 3. FEMA/NCEM coordination has begun. Costs, Dune Analysis. Bidding Update.
- Disposal Area 143 Beneficial Reuse for Nourishment of Phases 1,2,3 of between ~1.9 and ~2.6 million cubic yards - investigations ongoing , then permitting
- Working with NTB Finance Officer and DEC Associates regarding funding for FEMA and State funded projects
- Grant Coordination
- Permitting Coordination (all projects)





