
Redbird Meadows Development Agreement Amendment No. 1 Summary

	Original Agreement Terms	Proposed Amendment Terms	
Lots	Up to 560 lots total	Up to 669 lots total	
	263 lots @ 60'x140' (47.4%)	166 lots @ 60'x140' (24.8%)	
	174 lots @ 85'x170' (31.4%)	248 lots @ 70'x140' (37.1%)	
	118 lots @ 110'x200' (21.2%)	255 lots @ 80'x140' (38.1%)	
Roadways	28' residential streets	24' wide residential streets	
	36' collector street	28' wide interior collector streets	
		36' wide minor collector street	
		8' wide concrete Shared use path	
Side Yard Setbacks	10-ft setback	5-ft setback w/ no appurtenances in	
		side yard	

Example of transition to 24' wide residential streets:

Example of 24' wide residential streets:



Example of 5' side yard setbacks:



Lot Density Analysis

Subdivision Name	Lot Width	Lot Count	Density
Hills of Town Creek	50 ft	131	4.2 lots/acre
Terra Vista	50 ft	61	4.4 lots/acre
Montgomery Bend	45 ft	309	3.7 lots/acre
Redbird Meadows	Varies	550	1.4 lots/acre
(original DA)			
Redbird Meadows	Varies	682	1.8 lots/acre
(proposed DA)			



Conceptual Development Plan
REDBIRD MEADOW
Montgomery County, Texas
REDBIRD DEVELOPMENT, LLC

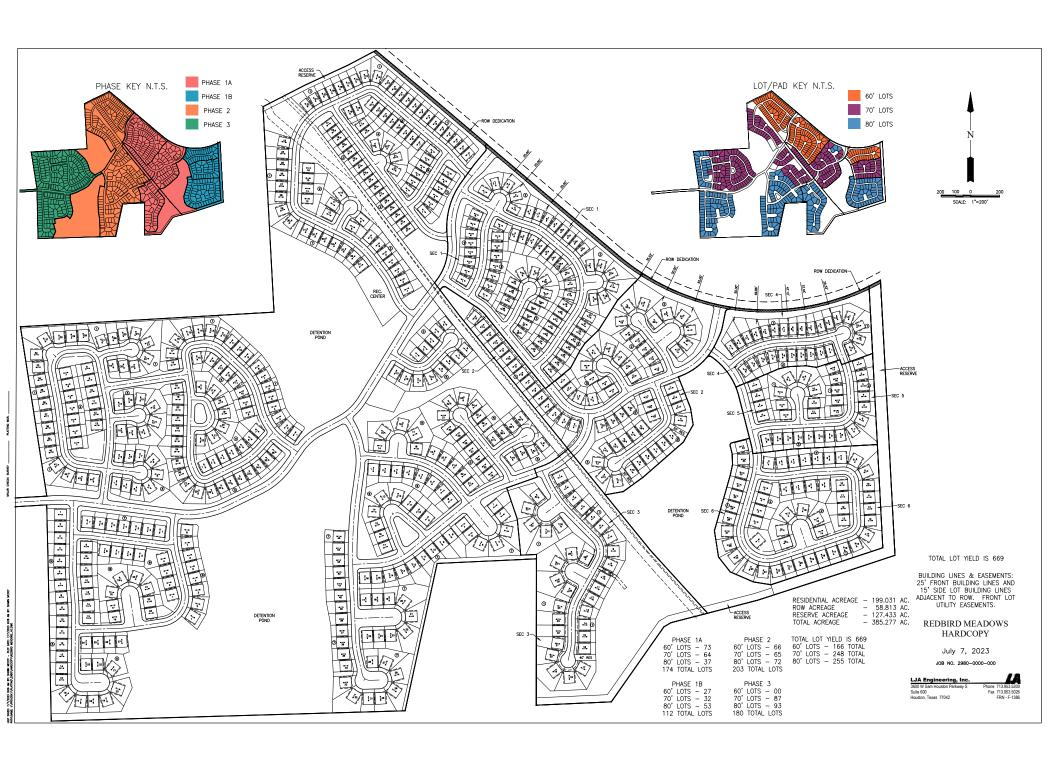
60'X140' - 263 DU 85 5 Ac 85 X170 - 174 DU 98 5 Ac 110 X200 - 118 DU 88 2 Ac

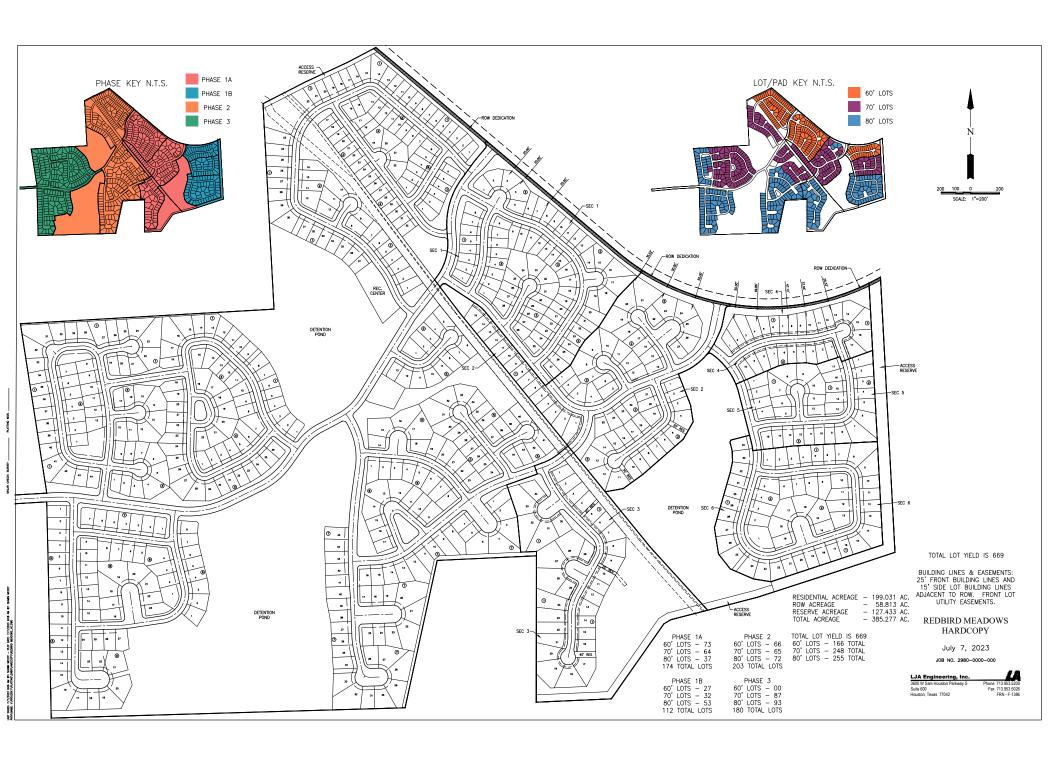
RESIDENTIAL TOTAL 271.7 Ac - 555 DU

LAKES \ DETENTION 36.3 Ac. PIPE LINES, MAJOR ROAD ROW, DETENTION, WETLANDS, PARKS. OPEN SPACE, DRAINAGE 80 Ac.

GRAND TOTAL 388.5













REDBIRD MEADOWS IN CITY OF MONTGOMERY



