



# **Community Wildfire Defense Grants**

Find eligibility and scoring information for your community.

Q

Which community, county, or tribal area?

Mission, TX, is eligible to apply for Community Wildfire Defense Grants.

(i) Notice of Funding Opportunity

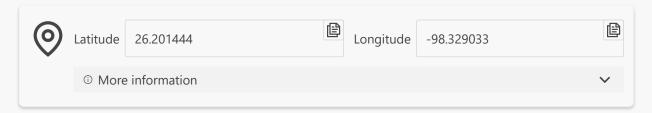
Use the button in the sections below to copy & paste info into your application.

This dashboard displays data for CWDG Round 3, which closes February 28, 2025. Data sources and methodology may change for future funding rounds. Learn More

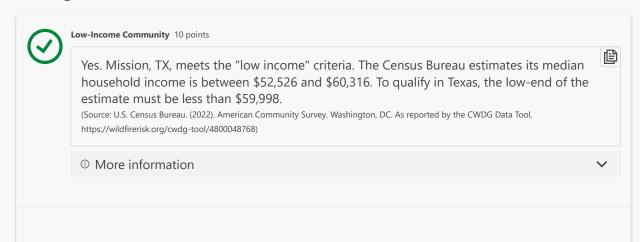
### **Eligibility**



#### **GIS Coordinates**



#### **Scoring**





#### Severe Disaster Impacts 10 points

Use the table below to find severe disaster(s). Explain in your application how previous disasters have impacted wildfire risk in your project area. The FEMA identification link will provide more information about each disaster.

Declaration Title	Location	Year	Incident Type	FEMA Identification
Hurricane Beryl	Hidalgo (County)	2024	Hurricane	<sup>®</sup> DR-4798-TX
Severe Winter Storm	Hidalgo (County)	2021	Severe Ice Storm	<sup>®</sup> EM-3554-TX
Severe Winter Storms	Hidalgo (County)	2021	Severe Ice Storm	<sup>®</sup> DR-4586-TX
Covid-19	Hidalgo (County)	2020	Biological	<sup>®</sup> EM-3458-TX
Covid-19 Pandemic	Hidalgo (County)	2020	Biological	<sup>©</sup> DR-4485-TX
Hurricane Hanna	Hidalgo (County)	2020	Hurricane	<sup>®</sup> EM-3530-TX
Severe Storms And Flooding	Hidalgo (County)	2019	Flood	<sup>®</sup> DR-4454-TX
Severe Storms And Flooding	Hidalgo (County)	2018	Flood	<sup>®</sup> DR-4377-TX
Severe Storms And Flooding	Hidalgo (County)	2016	Flood	<sup>®</sup> DR-4272-TX
Severe Storms, Tornadoes, Straight-Line Winds, And Flooding	Hidalgo (County)	2016	Severe Storm	<sup>€</sup> DR-4245-TX
Severe Storms, Tornadoes, Straight-Line Winds And Flooding	Hidalgo (County)	2015	Severe Storm	<sup>®</sup> DR-4223-TX
There may be unmatched disast	ers for your location; click I	here to download sprea	dsheet.	
(Source: Federal Emergency M	3 3 ,	. Disaster Declarations S	ummary. As reported by th	ne CWDG Data Tool,



Wildfire Hazard Potential 20 points

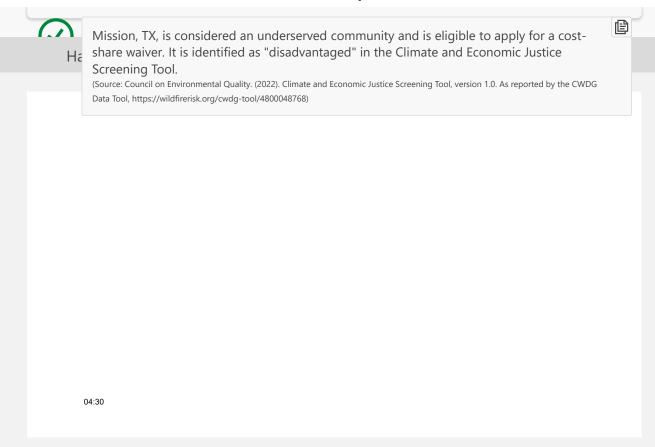
Yes. Mission, TX, meets the "wildfire hazard potential" criteria and has a higher wildfire risk to homes than 74.5% of communities in the nation.



(Source: Wildfire Risk to Communities, Version 2. 2024. As reported by the CWDG Data Tool, https://wildfirerisk.org/cwdg-tool/4800048768)

① More information

## **Cost-Share Waiver**



## **About Community Wildfire Defense Grants**

The U.S. Forest Service's Community Wildfire Defense Grant (CWDG) program is intended to help at-risk communities and Tribes plan for and reduce the risk of wildfire. The program, which was authorized by the Bipartisan Infrastructure Law, prioritizes at-risk communities in areas identified as having high or very high wildfire hazard potential, that are low-income, or that have been impacted by a severe disaster that increases the risk of wildfire. **Read more** about the CWDG program. **Read more** about the data in this dashboard.

#### ©2025 Wildfire Risk to Communities · All Rights Reserved

USDA is an equal opportunity provider, employer, and lender. This website may not contain up-to-date or complete information. Users rely on it at their own risk and need to make their own decisions. (Non-Discrimination Statement)

USDA FOREST SERVICE