# WIDMER RESIDENCE

# LOT 06 MINTURN NORTH MINTURN, COLORADO

DRB SUBMITTAL SET REVISED DRB SUBMITTAL

APRIL 19, 2024 MAY 22, 2024



# NOTE: ALL SITE & LANDSCAPE PLANS, FLOOR PLANS, ELEVATIONS & DETAILS ARE SUBJECT TO TOWN OF MINTURN DESIGN REVEIW BOARD APPROVAL

# OWNER'S REPRESENTATIVE

RESORT CONCEPTS PO BOX 5127 EDWARDS, COLORADO 81632 (970) 926-1720

# **ARCHITECT**

EGGERS ARCHITECTURE, INC PO BOX 798 KREMMLING, COLORADO 80459 (970) 409-9790

# STRUCTURAL ENGINEER

SUNDQUIST DESIGN GROUP PO BOX 249 TARPON SPRINGS, FLORIDA 34688 (303) 335-6034

# LANDSCAPE ARCHITECT

TOMINA TOWNSEND PO BOX 3000 EDWARDS, COLORADO 81632 (303) 945-5252

# CIVIL ENGINEER

BOUNDARIES UNLIMITED, INC. 923 COOPER AVENUE, SUITE 201 GLENWOOD SPRINGS, COLORADO 81601 (970) 945-5252

# SURVEYOR

SLAGLE SURVEY SERVICES PO BOX 751 EAGLE, COLORADO 81631 (970) 471-1499

# PROJECT INFORMATION:

FLOOR AREA:	FINISHED	UNFINISHED	MECH	GARAGE	TOTAL
ENTRY LEVEL:	1,688 SF	232 SF	116 SF	825 SF	2,861 SF
MAIN LEVEL:	2,438 SF				2,438 SF
TOTALS:	4,126 SF	232 SF	116 SF	825 SF	5,299 SF

7274.52 SF LOT AREA: **BUILDING COVERAGE:** 2,976 SF 40.9 % 50% ALLOWABLE 52.2 % 3,799 SF 60% ALLOWABLE IMPERVIOUS COVERAGE:

# CODE INFORMATION:

JURISDICTION: TOWN OF MINTURN, COLORADO

CODES: 2021 INTERNATIONAL RESIDENTIAL CODE

2021 INTERNATIONAL ENERGY CONSERVATION CODE

+ LOCAL AMENDMENTS

# DRAWING SCHEDULE

COVER

FINAL PLAT MINTURN NORTH P.U.D.

MINTURN NORTH PUD OVERALL GRADING PLAN

CIVIL GRADING, DRAINAGE & EROSION CONTROL PLAN

CIVIL DETAILS

LANDSCAPE PLANTING PLAN

LANDSCAPE SCHEDULES & DETAILS

ENTRY LEVEL PLAN

A1.2 MAIN LEVEL PLAN

**ROOF PLAN** 

**BUILDING ELEVATIONS BUILDING ELEVATIONS** 

BUILDING HEIGHT CALCULATIONS

MINTURN, C

PROJECT NO: 2412-22 L06

This plat is approved by the town council of the Town of Minturn, County of Eagle, State of Colerado this \( \int \) day \( \sum\_{exc} \) 20 \( \sum\_{exc} \) for filing with the Clerk and Recorder of the County of Eagle, Colorado, and for conveyance of the dedications show hereon, subject to the provisions that approval in no way obligates the Town of Minturn for financing or construction of improvements of said lands, streets or easterners dedicated to the public, except a septicifially agreed to by the Town Council of the Town of Minturn.

WITNESS MY HAND AND THE SEAL OF THE TOWN OF MINTURN



TOWN CLERK TOWN OF MINTURN COLORADO

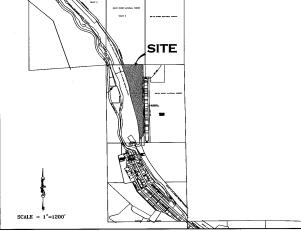
### LAND USE TABLE

LOT	USE	AREA	ADDRESS
1	SINGLE FAMILY	0.196 Acres	0246 Miles End Lane
2	SINGLE FAMILY	0.189 Acres	0236 Miles End Lane
3	SINGLE FAMILY	0.193 Acres	0226 Miles End Lane
4	SINGLE FAMILY	0.181 Acres	0216 Miles End Lane
5	SINGLE FAMILY	0.191 Acres	0206 Miles End Lane
6	SINGLE FAMILY	0.166 Acres	0196 Miles End Lane
7	SINGLE FAMILY	0.158 Acres	0186 Miles End Lane
8	SINGLE FAMILY	0.166 Acres	0176 Miles End Lane
9	SINGLE FAMILY	0.164 Acres	0166 Miles End Lane
10	SINGLE FAMILY	0.164 Acres	0156 Miles End Lane
11	SINGLE FAMILY	0.164 Acres	0146 Miles End Lane
12	SINGLE FAMILY	0.172 Acres	0136 Miles End Lane
13	SINGLE FAMILY	0.157 Acres	0126 Miles End Lane
14	SINGLE FAMILY	0.176 Acres	0112 Miles End Lane
15	SINGLE FAMILY	0.209 Acres	0096 Miles End Lane
16	SINGLE FAMILY	0.263 Acres	0070 Miles End Lane
17	SINGLE FAMILY	0.189 Acres	0243 Miles End Lane
18	SINGLE FAMILY	0.200 Acres	0221 Miles End Lane
19	SINGLE FAMILY	0.165 Acres	0201 Miles End Lane
20	SINGLE FAMILY	0.164 Acres	0185 Miles End Lane
21	SINGLE FAMILY	0.164 Acres	0171 Miles End Lane
22	SINGLE FAMILY	0.166 Acres	0155 Miles End Lane
23	SINGLE FAMILY	0.174 Acres	0141 Miles End Lane
24	SINGLE FAMILY	0.185 Acres	0125 Miles End Lane
25	SINGLE FAMILY	0.166 Acres	0111 Miles End Lane
26	SINGLE FAMILY	0.202 Acres	0095 Miles End Lane
27	SINGLE FAMILY	0.199 Acres	0083 Miles End Lane
28	SINGLE FAMILY	0.160 Acres	0071 Miles End Lane
29	SINGLE FAMILY	0.159 Acres	0057 Miles End Lane
30	SINGLE FAMILY	0.158 Acres	0043 Miles End Lane
31	SINGLE FAMILY	0.178 Acres	0031 Miles End Lane
32	SINGLE FAMILY	0.177 Acres	0017 Miles End Lane
33	SINGLE FAMILY	0.176 Acres	0003 Miles End Lane
34	SINGLE FAMILY	0.103 Acres	0036 Silver Star Trail
35	SINGLE FAMILY	0.103 Acres	0030 Silver Star Trail
36	SINGLE FAMILY	0.103 Acres	0024 Silver Star Trail
37	SINGLE FAMILY	0.103 Acres	0018 Silver Star Trail
38	SINGLE FAMILY	0.099 Acres	0008 Silver Star Trail
39	SINGLE FAMILY	0.129 Acres	0001 Silver Star Trail
Tract B	OPEN SPACE	2.958 Acres	
Tract C	Town Property	0.904 Acres	0052 Minturn Road (Not of PUD)
Tract D	Right of Way	0.966 Acres	Miles End Lane (North)
Tract D1	Right of Way	0.431 Acres	Miles End Lane (South)
Tract E	Open Space	1.220 Acres	
Tract F	Open Space	0.074 Acres	
Tract G	Right of Way	0.030 Acres	Silver Star Trail
Tract H	Right of Way	0.369 Acres	Fourth Street
то	TAL	13.485 ACRE	s

ADDRESSES ARE FOR INFORMATIONAL PURPOSES ONLY

### FINAL PLAT MINTURN NORTH P.U.D.

Town of Minturn, County of Eagle, State of Colorado



PORTION OF SECTION 26, TOWNSHIP 5 SOUTH, RANGE 81 WEST, 6th P.M.

GENERAL NOTES AND NOTES FOR CREATED EASEMENTS:

GENERAL NOTES AND NOTES FOR CREATED EASEMENTS:

1) The purpose of this Final Plat is to Create various tols with building envelopes, open space areas and tracts, along with easements and Right of Ways, for the purposes described herein, all pursuant to Town of Mintura Land Use Regulations and Colorado Revised Statutes concerning the subdivision of landin, gate CeV Winft Course and the Northwest Corner Section 3. (Township 5.05 South, Range 8 to Whether the Month of Land Corner Section 3. (Township 5.05 South, Range 8 to Whether Month of Land Easembed Derein. This learning is based on the South Corner Section 3. (Township 5.05 South, Range 8 to Whether May 1.05 South, Range 8 to Carnet May 1.05 South, Range 8 to Whether May 1.05 South, Range 8 to Whether May 1.05 South, Range 8 to Carnet May 1.05

TSS RRIW

13S, R81 W.

Hem 11&12-Ordinance and Dedication regarding Taylor Avenue. Depicted hereon by eastern Boundary, recorded in Book 248 at Page 178 and Book 248 at Page 452.

Hem 13 - 20 foot Sewer Eassemen, Does not effect this platted Parcel.

Hem 14 - Conveyance to State Department of Highways, Does not Effect these platted lands.

Hem 15 - Does not effect these Platted lands but references vacation of portions of Taylor Addition to the Town of

Mintum.

Item 16 - effects subject parcel as it is an Annexation of property to Town of Mintum recorded in Book 333 at Page 349.

Item 17 & Ite 3. Do not effect subject Parcel.

Item 17 & Ite 3. Do not effect subject Parcel.

Item 19 - Conveyance described in Book 687 at Page 2.68 does not contain any easements not already defined hereon. Item 20 - Does not effect these Patted lands, (a.k.a. subject parcel)

Item 22 - Public Service Company of Colorado Easement, Reception No. 897924, falls off subject Parcel.

Item 23 - Boundary Agreement recorded as Reception No. 200624177, called out as adjoiner hereon.

Item 23 - Boundary Agreement recorded as Reception No. 200624177, called out as adjoiner hereon.

Item 25 & 26 - Parcel is subject to Mapping of Piping and Disches in area of this subject parcel defined in document recorded as Reception No. 201702434 any rights or restrictions and cases to catalon thereof not clear to surveyor from face of documents.

Item 26 - Parcel is subject to 1904 40 force wide easement for right of way from Denver Rio Grand Railroad to Eagle Item 26 - Parcel is subject to 1904 40 force wide easement for right of way from Denver Rio Grand Railroad to Eagle extended to the Company of the

County, the location of which is not determinable from face of document. This Agreement has is to have been Terminate County, the location of which is not determinate from face of occurrent. In an Agree prior to the Recording of this Plat.

5) These platfied lands are subject to:
The Mintum Worth P.U.D. Guide recorded as Reception no. 2024/02232

- The Declayations of Jovenants, Conditions, Restrictions and Easements for Mintum No. 2024/022440

No. <u>DOI-110.72.1-10</u>.

The non-exclusive Heritage Utility Easement as shown herein on page five (5)- on, over, under, above, across and through those areas designated herein as "Heritage Utility Easement" as defined in document recorded in the Eagle County Clerk and Recorder's Office as Recorderion No. <u>2023</u> 146.

### PERTAINING TO HEREON CREATED EASEMENTS:

PERLAINING TO HEADUN CREATED ENDAMENTS:

of the owner, hereby reserves for themselves their successors and / or assigns the following non-exclusive casements created herein:

a) a non-exclusive utility and drainage casement as shown herein - on, over, under, above, across and through those areas designated hereon as "Utility and Drainage Eastment" AND those areas of each lot outside of Building Envelopes, for areas designated heron as "Unitry and Draing Eastment". Any Diseas careas of each no consisted in Disting Envelopes, the her purpose of 10 her installation, see, pear, replacement, improvement and maintenance of unities of any kind, including but not limited to waterlines and hybrans, somaning sewerines and manifochs, telephone lines, cashe television lines, gasilines electrical lines, fiber optic lines, to design of the community of the community of the community of the community of the ejectron of the community of the improvement of the community of the

improvement and maintenance of states transies includes including out on minical to wastes, gainsts, states, together with right of ingress and eggess thereto.

(b) a non-exclusive Utility Eastment as shown herein - on, over, under, above, across and through those areas edisjanted hereon as "Utility Eastment" for the purpose of the installation, use, repair, replacement, improvement and maintenance of utilities of any kind, including but not limited to waterlines and hydrants, sanitary sewerlines and manholes,

maintenance of utilities of any kind, including but not limited including the telephone lines, obsteed between the gashness, gashness, electrical lines, fiber optic lines, other communication lines and all related structures, together with right of impress and egress.

O non-exclusive Access, Utility and Drainage, Easement - on, over, under, above, across and through those areas ease have as Fourth Street, Tract D, and Treated and "Private Right of Way" to include, but not limited to, areas shown as Fourth Street, Tract D, Tract DI and Tract G, for the purpose of 10 ingress and Egress, reasonable Pedestrian use including impress and egress of persons including whiche, foot, bicycle or small wheel use in the installation, use, repair, replacement, improvement and maintenance of utilities of any kind, and all related structures, together with right of ingress and egress, and iii) storm drainage, frainage of vater flow from other lands along with the installation, use, repair, replacement, improvement and maintenance of utilities of only kind, and other lands along with the installation, use, repair, replacement, improvement and maintenance of surface drainage structures including but not limited to washes, gutters, ditches, culverts, together with right of ingress and egress thereto

GENERAL NOTES CONTINUED:

d) Tract D. Tract D1, and Tract G, shall be open to Public vehicular and non-vehicular access. e) Any Easement that permits public recreation on Private Property shall benefit from the provision of C.R.S. 33-41-101 et seq..

FOLLOWING CREATED EASEMENTS DEDICATED TO TOWN OF MINTURNS

7) the owner, hereby dedicates to the Town of Minturn the following non-exclusive easements 7) the owner, hereby dedicates to the Town of Mintum the following non-acclasive eastements: a) non-acclasive Utility, Drainage, Parking, Sows Borage and Landscape Easternet on, over, under, above, across and through those areas designated hereon as "Utility, Drainage, Parking, Snow Storage & Landscape Easterneth for the purpose of it) the installation, use, repair, replacement, improvement and maintenance of utilities of any kind, and all related structures, together with right of ingress and egypss, ii) storm drainage, drainage of water flow from other lands along with the installation, use, repair, replacement improvement and maintenance of surface drainage structures including but not limited to swales, gutters, ditches, culverts, together with right of ingress and egress thereto, iii) he installation, use, repair, replacement, improvement and maintenance of vehicular parking area, together with right of ingress and dense of the process the expension of presents in the lands which which is for the process the expension of presents in the right which for the present the expension of presents in the right which for the present the expension of presents in the right which for the present the expension of presents in the right which for the present the expension of presents in the right which for the present the expension of the present the present the expension of the present the e

replacement, improvement and maintenance of vehicular parking area, together with right of ingress and eggess thereds, reasonable Podestrian use including ingress and eggess per persona to include whiche, foot, bicycle or non-motorized use, iv) reasonable local snow storage and v) Landscaping use, and maintenance. b) non-exclusive Utility, Drainage, Snow Storage, Landscape and Trial Essement no, over, under, above, across and through those areas designated hereon as "Utility, Drainage, Snow Storage, Landscape and Trial Essement", over, under, above, across and through those areas designated hereon as "Utility, Drainage, Snow Storage, Landscape and Trial Essement", or the purpose of i) he installation, use, prair, replacement, improvement and maintenance of arrival and solong with the installation, use, repair, replacement, improvement and maintenance of arrival repairs and genes to the control of the stallation of the prairie, replacement, improvement and maintenance of arrival repairs to the proper storage, in the stallation of the prairie, replacement, improvement on the proper of persons to include foot, bicycle or non-motorized use along with sidewalt or path construction, use and repair.

c) non-exclusive Utility, Drainage, Snow Storage & Landscape Essement's or the purpose of ly the installation, use, repair, replacement, improvement and maintenance of utilities of any the purpose of ly the installation, use, repair, replacement, improvement and maintenance of utilities of any the purpose of ly the installation, use, repair, replacement, improvement and maintenance of utilities of any the purpose of ly the installation, use, repair, replacement, improvement and maintenance of utilities of any the purpose of ly the installation, use, repair, replacement, improvement and maintenance of utilities of any the purpose of ly the installation, use, repair, replacement, improvement and maintenance of utilities of any the purpose of ly the installation, use, repair, replacement, improvement and antainstance of util

the purpose in the installation, user on a virtual vir

d) non-exclusive Trail Easement on, over, under, above, across and through those areas designated hereon as "Trail Easement" for the purpose of Pedestrian and Trail use including reasonable ingress and egress of

persons to include 100, 100, 100, 100 and 100

### SURVEYOR'S CERTIFICATE

I Matthew S. Shole, do hereby certify that I am a Professional Land Surveyor licensed to practice land surveying under the laws of the State of Colorado, That this Subdivision Plat is a true, correct and complete plat of MINTURN NORTH P.U.D., as laid out, platted, dedicated and shown hereon. and complete part of NTV ONN FORTH TOOL, as and only pasted, used, and as alwam ancount that such plat was made from an accurate survey of said property by me and for under my supervision and accurately shows the location and dimensions of the lote, assuments and rights-of-way of said plat as the same are nonumented upon the ground in compliance with applicable regulation governing the subdivision of land, that such plat is based upon the professional land surveyor's knowledge, information and belief, that it has been prepared in accordance with applicable standards of practice, and that such plat is not a guaranty or warranty, either expressed or implied.



Matthew S. Slagle PLS 34998 Professional Land Surveyor

Revised 02-07-24 Edited C.O.D. MSS Revised 12-02-23 Edited Note 6a MSS Revised 11-14-23 minor text MSS Revised 11-07-23 Certain Dimensions MSS Revised 11-06-23 Tract C Easements MSS Revised 11-03-23 Town Comments MSS Revised 10-11-23 Town Comments MSS Revised 10-06-23 Town Comments MSS Revised 09-26-23 Added Note regarding Tract C MSS

NOTICE: ACCORDING TO COLORADO LAW YOU MUST COMMENCE ANY LEGAL ACTION BASED UPON ANY DEFECT IN THIS SURVEY WITHIN THREE YEARS AFER YOU FIRST DISCOVERED SLOT DEFECT. IN OU EVENT, MAY ANY ACTION BASED UPON ANY DEFECT IN THIS SURVEY BE COMMENCED MORE THAN ITS YEARS FROM THE DATE OF CERTIFICATION SHOWN HEREON.

CERTIFICATE OF DEDICATION AND OWNERSHIP

Know all men by these presents that Minturn Crossing LLC/being sole owner in fee simple, mortgagee or lienholder, of all turteral property situated in the Town of Minturn, Commy of Engles, State of Colorado described

as follows:

Pareel 1, UPRR Subdivision according to the Final Plat thereof recorded on 13th, day of December, 2023 as Reception No. 2023 fe485 in the Office of the Engle County Clerk and Recorder, Engle County, Colorado. Containing 13.48 areas more or loss, and has caused the same to be laid out, platted and subdivided, and etsignated as MINTURN NORTH P.U.D. subdivision in the Town of Mintum, County of Engle, State of Colorado, and does bready accept responsibility for the completion of the improvements crequired by this plat, and does hereby accept responsibility for the completion of the improvements required by this plat and does bereby accept responsibility for the completion of the improvements required by this plat and does bereby accept responsibility for the completion of the improvements are captured by this plat and does bereby dedicate and set side the following tracts, parcels and easements as follows:

-To the Town of Mintum Tract If Gourth Streed) and the easements described and depicted hereon in General

Note 7, together with associated public improvements.

-To Utility Providers such utility easements as depicted herein in which utility infrastructure is located.

OWNER: MINTURN CROSSING LLC ADDRESS: 225 Main Street, Suite C-101 Edwards, Colorado 81632

BY: RICK HERMES TITLE: MANAGER

STATE OF COLORADO) COUNTY OF BAGLE

THE FOREGOING CERTIFICATE OF DEDICATION AND OWNERSHIP WAS ACKNOWLEDGED BEFORE ME THIS  $\frac{2}{3}$  DAY OF  $\frac{1}{3}$  DAY OF  $\frac{1$ 

MY COMMISSION EXPIRES: 6 AUG 27 WITNESS MY HAND AND OFFICIAL SEAL

### SUBORDINATION BY MORTGAGEE

Philip Hadley, being the holder of a promissory note secured by deed of trust recorded the 13th day of Finity Fauley, being ine notated in princissory note secure up decad on this Recorder of Faule (2) on December 2023, at Recoption No. 2023 1649), in the Office of the Clerk and Recorder of Fagle County, Colorado, hereby consensts to the Subdivision of the lands set forth in this Final Plat of Mintum North, P.U.D., and subordinates the lieu represented by the aforesaid Deed of Trust to the Dedictations and

STATE OF COLOYZO COUNTY OF EAGL

Subordination by Mortgagee was acknowledged before me this Zb day of

February Hadley as Individual WITNESS MY HAND AND OFFICIAL SEAL MY COMMISSION EXPIRES: WIND SOLUTION AVE. 01, 2025

### CERTIFICATE OF TAXES PAID

I, the undersigned, do hereby certify that the entire amount of taxes and assessments due and payable as of JhluhAY 1 2053, 2008 upon all parcels of real estate described on this Plat are paid in full.

DATED THIS 18+ OF MARL RO681D1

TITLE CERTIFICATE

does hereby certify that it has examined the title to all lands shown upon this plat and that title to such is vested in MINTERS CONTROL OF TENET.

DATED THIS 28 DAY OF CERNALY, A.D., 20 24

CLERK AND RECORDER'S CERTIFICATE \$ 5300

This Plat was filed for record in the Office of the Clerk and Recorder at 12.59 o'clock 14. this 12.02.02.4 CKARK AND RECORDER



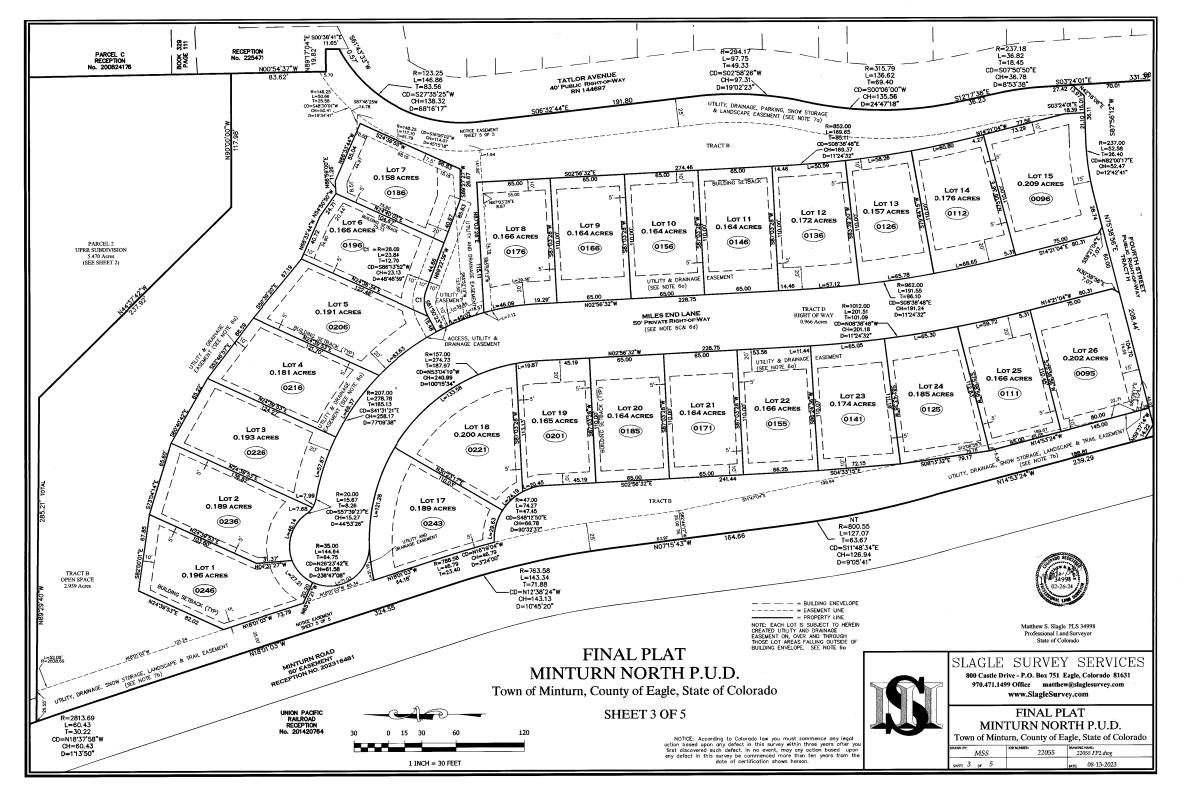
### SLAGLE SURVEY SERVICES

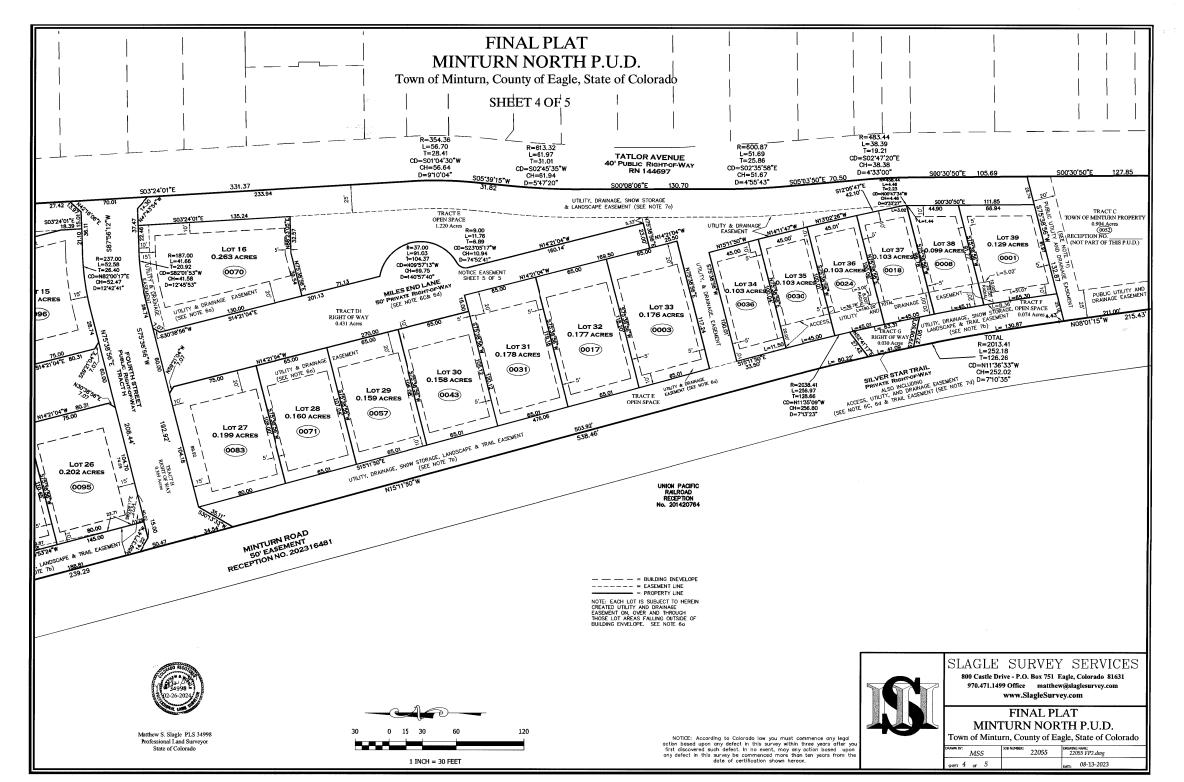
800 Castle Drive - P.O. Box 751 Eagle, Colorado 81631 970.471.1499 Office matthew@slaglesurvev.com www.SlagleSurvey.com

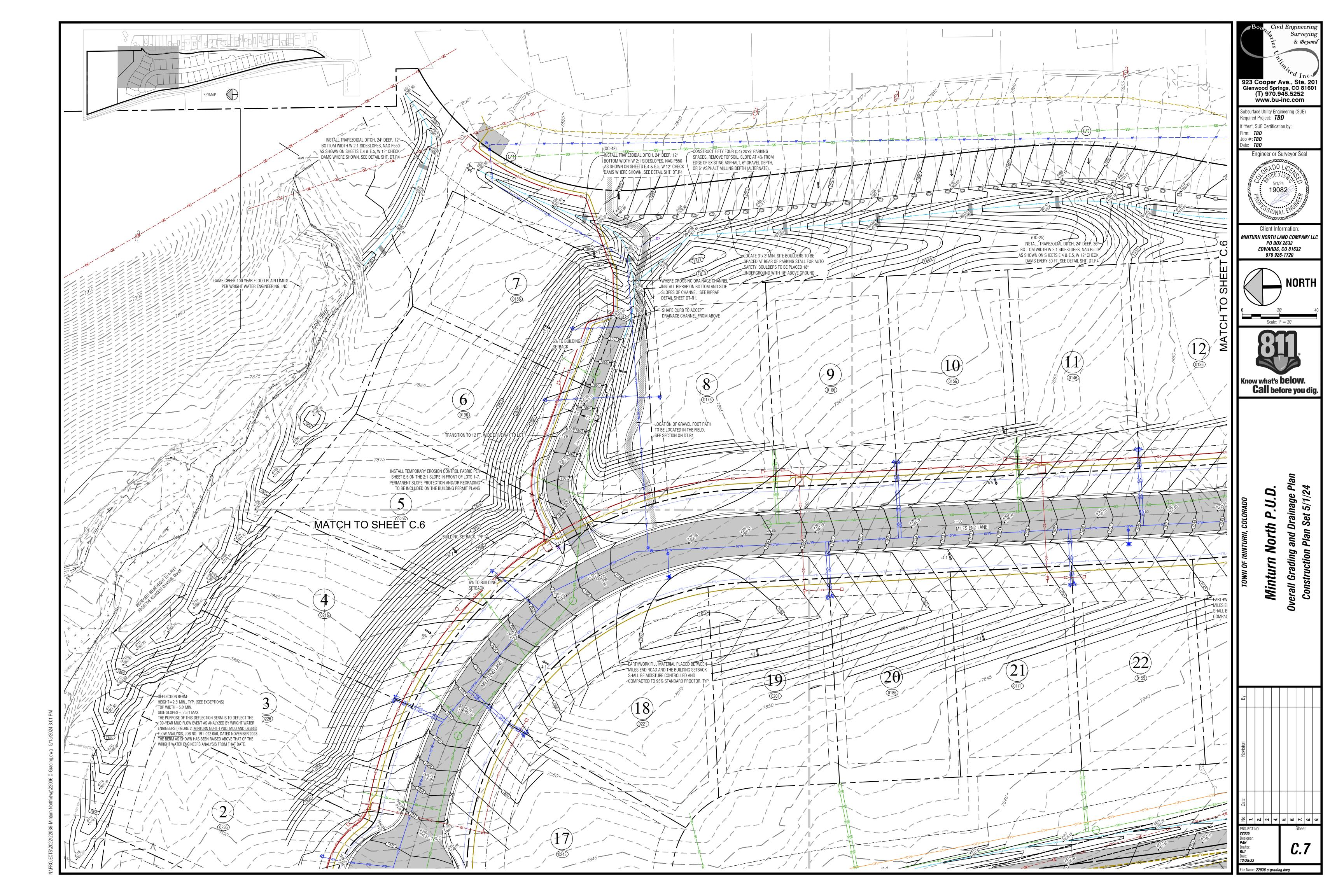
### FINAL PLAT MINTURN NORTH P.U.D.

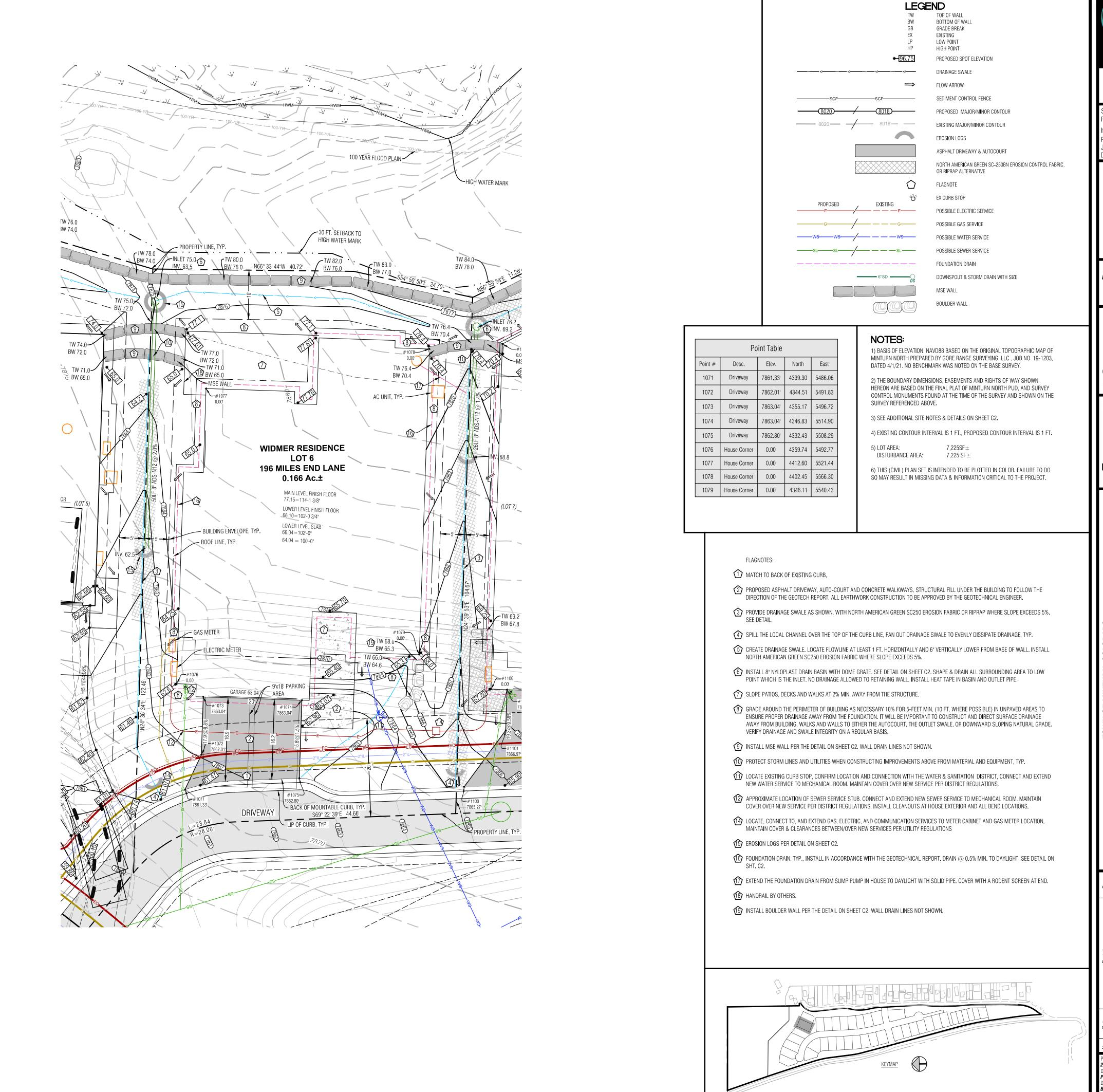
Town of Minturn, County of Eagle, State of Colorado MSS 22055 ANNING NAME: 22055 FP2.dwg 08-13-2023

PA










923 Cooper Ave., Ste. 201

Glenwood Springs, CO 81601 (T) 970.945.5252 www.bu-inc.com

Subsurface Utility Engineering (SUE) Required Project: **TBD** If "Yes", SUE Certification by: Firm: **TBD** Job #:**TBD** Date: **TBD** 

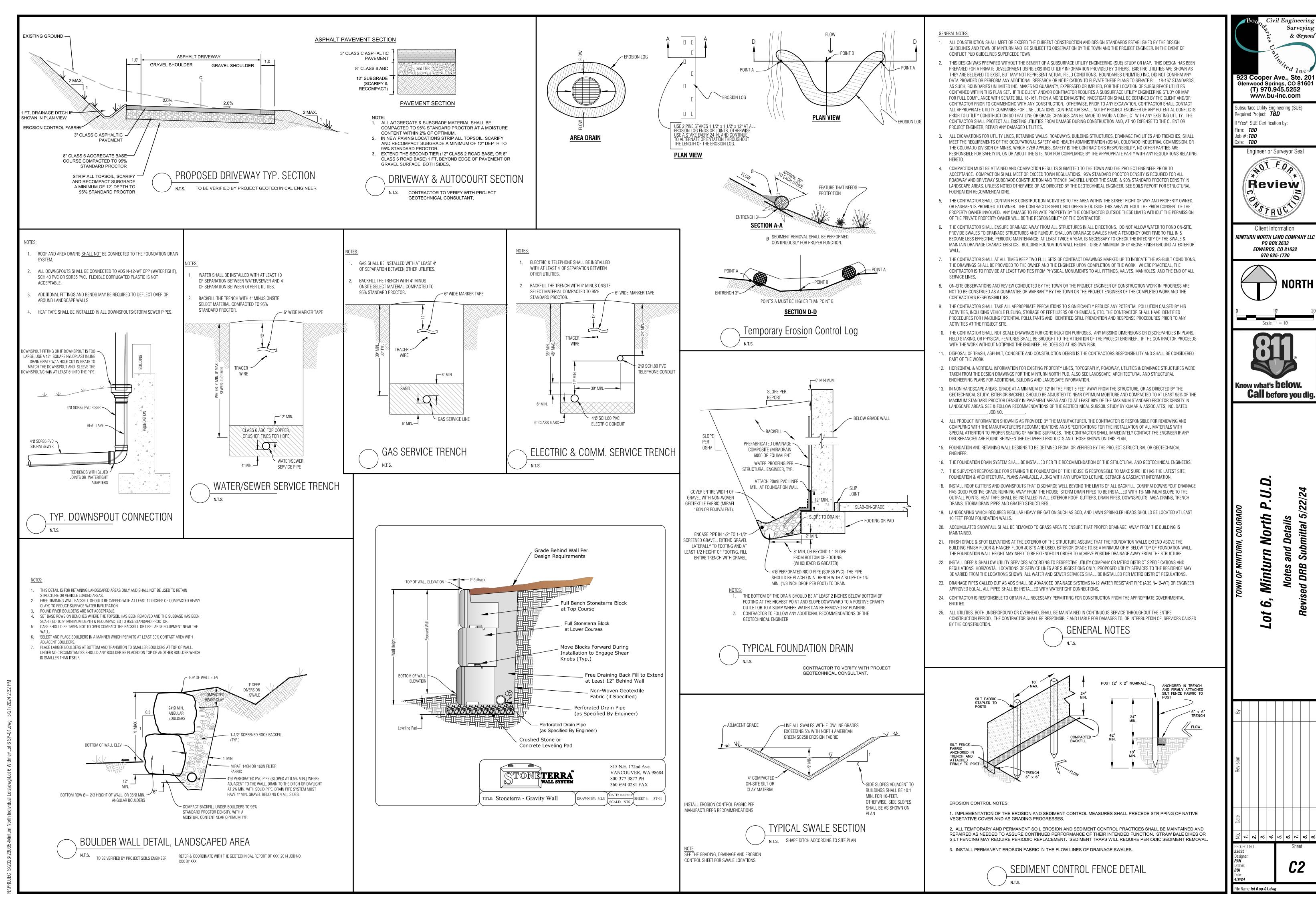
Engineer or Surveyor Seal Review

Client Information: MINTURN NORTH LAND COMPANY LLC PO BOX 2633 **EDWARDS, CO 81632** 970 926-1720

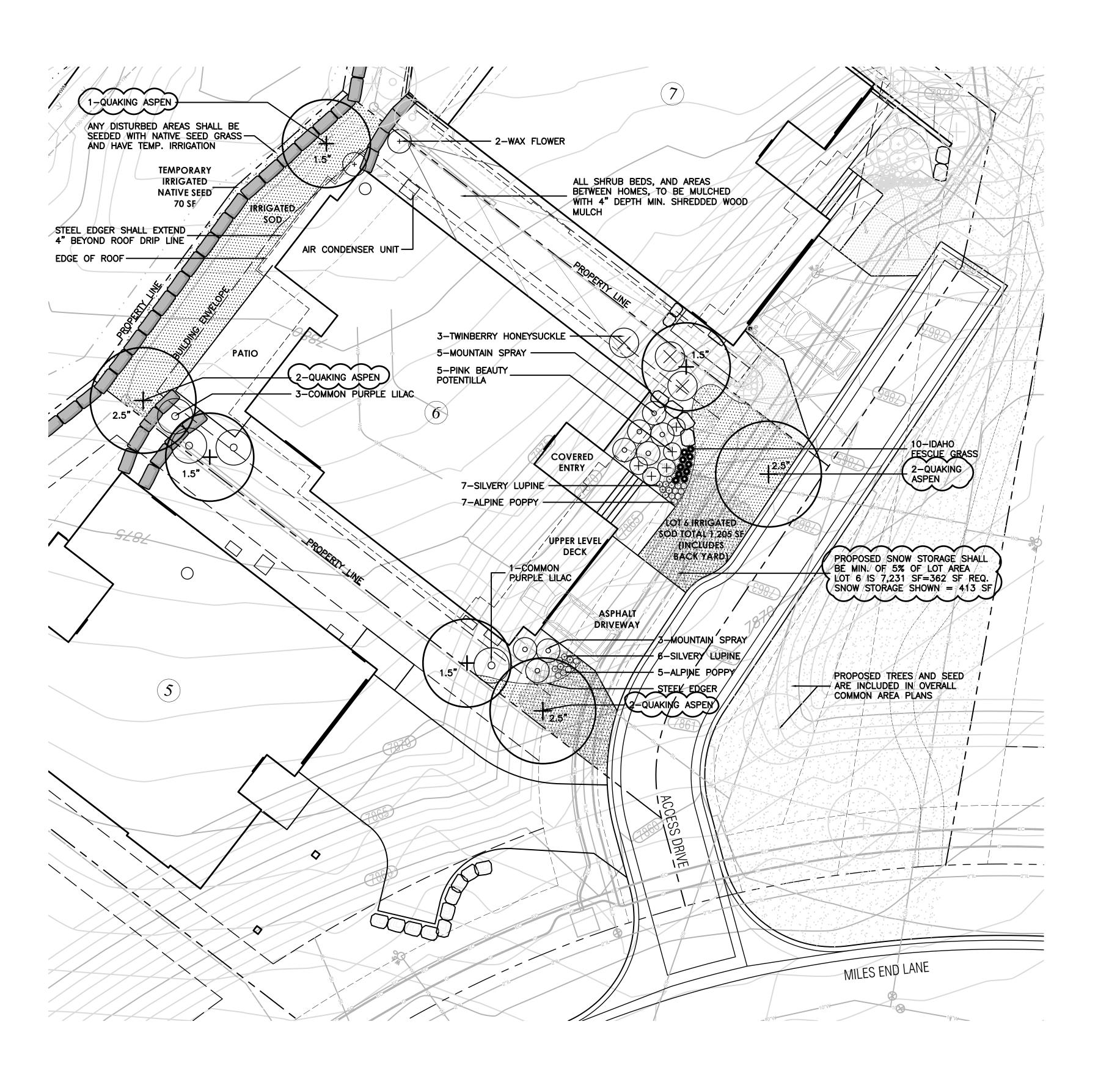


Know what's **below.** Call before you dig.

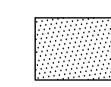
ile Name: *lot 6 sp-01.dwg* 



**Call** before you dig



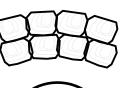
# LEGEND



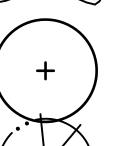
IRRIGATED SOD, REFER TO L2 FOR DETAILS



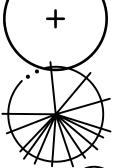
NATIVE SEED MIX WITH TEMPORARY IRRIGATION, REFER TO L2 FOR DETAILS



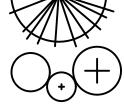
PROPOSED BOULDER RETAINING WALL, REFER TO CIVIL ENGINEERING FOR DETAILS



PROPOSED DECIDUOUS



PROPOSED EVERGREEN



PROPOSED DECIDUOUS

SHRUBS



PROPOSED ORNAMENTAL GRASSES



PROPOSED FLOWERING PERENNIALS



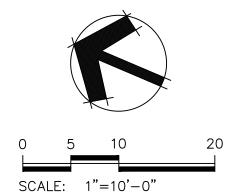
SNOW STORAGE AREA



LANDSCAPE ARCHITECT: TOMINA TOWNSEND, LA PO BOX 3000, PMB 301 EDWARDS, CO 81632 P. 303.572.7876 TTownsend@ResortConceptsCO.com

DESIGNED: TT DRAWN: TT CHECKED: RH DATE: April 19, 2024 **REVISIONS:** REVISED DRB SUBMITTAL: 5/22/24

-REVISED SNOW STORAGE PER LOT SIZE -REVISED TREE QUANTITY PER LOT SIZE



# DRB SUBMITTAL

SHEET TITLE: PROPOSED LANDSCAPE PLAN

SCALE: 1"=10'-0"

SHEET NUMBER:

# General Notes and Specifications:

- 1. All areas disturbed by construction and not designated a shrub bed or sod, shall be planted with the specified native grass seed.
- 2. The contractor shall maintain positive drainage away from all walls and walkways. Fine grading shall be approved prior
- 3. The Landscape Plan shall be reviewed on site prior to installation to ensure planting meets the intent of the design guidelines and Town of Minturn standards.
- 4. See Civil Engineering sheets for final grading and drainage.
- 5. Snow Storage area shall be a min. of 25% of all driveway and parking areas.

# Revegetation Notes:

- 1. Seed shall be broadcast and raked to  $\frac{1}{4}$ " depth.
- 2. Apply Biodegradable Green Dyed-Wood Celluose-Fiber Mulch to all seeded Areas at a rate of 20 lbs. per 1,000 s.f.
- 3. Prior to seeding, apply min. 6" topsoil, 10 lbs./1,000 s.f. Superphosphate and 40 lbs./1,000 s.f. Biosol Complete

# Fire Mitigation Recommendations:

- 1. Zone 1 (15' from building and integral planting): no highly flammable plants, such as evergreen trees and shrubs should be planted within 15' of the structure or attachments.
- 2. Zone 2 (70' from building and Integral planting): a 10' crown separation must be maintained for all evergreen trees and shrubs over 4' height. A 4' crown separation must be maintained for evergreen shrubs under 4' height.
- 3. Plants listed on forest service publication 6.305 FireWise Plant Material can be used in any zone.
- 4. Existing junipers within Zone 1 and Zone 2 must be limbed  $\frac{1}{3}$  of their total height, but no more than 10' height.
- 5. Dead limbs shall be removed from all existing Serviceberry within Zone 1 or Zone 2.
- 6. If necessary, final existing vegetation to be limbed or removed for fire mitigation purposes will be subject to the constraints of the final unit site plans and reviewed on site with a representative from the Town of Minturn on a unit by unit basis prior to construction.

LEGEND & IRRIGATION CALCULATIONS:				
Permanen	t Irrigation	Square Footage of Irrigation		
	Permanent Pop—Up Spray Irrigation For Bluegrass Sod	1,205 SF		
999998 999998	Permanent micro—spray or drip irrigation for perennial beds	25 PERENNIALS x 1 SF = 25 SF		
+	Permanent Drip Irrigation For B&B Trees	7 TREES $\times$ 4.5 SF = 32 SF		
+	Permanent Drip Irrigation For 5 gal. Shrubs & Grasses	32 SHRUBS x 3 SF = 96 SF		
		TOTAL PERMANENT IRRIGATED AREA: 1,358 SF		
	Temporary Spray Irrigation For Native Seed	70 SF		

## **IRRIGATION NOTES:**

- DESIGN CRITERIA: DESIGN AUTOMATIC UNDERGROUND IRRIGATION SYSTEM TO UNIFORMLY IRRIGATE ALL PLANTING AREAS. ZONE IRRIGATED SOD, NATIVE SEED GRASS, AND SHRUB PLANTING AREAS SEPARATELY. PROVIDE DRIP IRRIGATION FOR SHRUB BEDS. PROVIDE MICRO-SPRAY HEADS OR DRIP IRRIGATION, DEPENDING ON PLANT MATERIAL, IN PERENNIAL AND GROUNDCOVER BEDS. DESIGN ROTORS FOR TURF GRASS AREAS MORE THAN 40' WIDE, AND POP-UP SPRAY HEADS FOR AREAS LESS THAN 40' WIDE.
- ALL TREES AND SHRUBS TO BE DRIP IRRIGATED.

# ALL DISTURBED AREAS SHALL BE SEEDED WITH: 'DRY NATIVE MOUNTAIN' SEED MIX

THIS SEED MIX HAS BEEN CHOSEN FOR THE SPECIFIC PROJECT LOCATION AND ELEVATION. LANDSCAPE INSTALLER SHALL NOT DEVIATE FROM THIS REVEGETATION SEED MIX WITHOUT WRITTEN APPROVAL FROM THE RESORT CONCEPTS SITE MANAGER.

COMMON NAME	SEEDING RATE % MIX	BULK LBS PER ACRE
SANDBERG BLUE	10%	5.00
MOUNTAIN BROME	20%	10.00
SLENDER WHEATGRASS	15%	7.50
BLUEBUNCH WHEATGRAS	S 10%	5.00
ROCKY MOUNTAIN FESCU	JE 10%	5.00
THICKSPIKE WHEATGRASS	5 15%	7.50
BOTTLEBRUSH SQUIRREL	TAIL 2.5%	1.25
STREAMBANK WHEATGRA	SS 15%	7.50
PRAIRIE JUNEGRASS	2.5%	1.25
TOTAL LBS./ACRE	100%	50
NOTES:		

PERCENTAGES OF MIXES VARY YEAR-TO-YEAR DEPENDING ON HARVEST OF SEEDS. HYDROSEED OR HAND BROADCAST: 1 LB. PER 1,000 SQ. FT. OR 50 LBS. PER ACRE. RAKE IN 1 DEEP AND IRRIGATE, IF POSSIBLE UNTIL ESTABLISHED. 'DRY NATIVE MOUNTAIN' SEED MIX IS AVAILABLE FROM PAWNEE BUTTES SEED INC., 605 25TH STREET, GREELEY, CO 80632.

PHONE: 1-800-782-5947 WEBSITE: PAWNEEBUTTESSEED.COM

# PROPOSED PLANT MATERIALS LIST

Note: All plant material has been chosen from the CSU Extension Office recommended plant lists. These lists have been cross referenced to find suitable plants for the elevation of Minturn (10,000 ft and above), and also to maximize use of plants native to the area, low-water use plants, and plants that enhance habitat and food sources for insects, butterflies, birds and other animals. The cross referenced lists are the following:

- CSU Extension, Fire Wise Plant Materials 6.305
- CSU Extension, Trees and Shrubs for Mountain Areas Fact Sheet No. 7.423
- CSU Extension, Low-Water Native Plants for Colorado Gardens, Mountains 7,500' and Above CO Native Plant Society
- CSU Extension, Native Trees for Colorado Landscapes Fact Sheet No. 7.421
- CSU Extension, Native Shrubs for Colorado Landscapes Fact Sheet No. 7.422

QUAN	N. COMMON/ BOTANICAL NAME	FIRE MITIGATION ZONE	SIZE	COMMENTS
_	DECIDUOUS TREES			
4	Quaking Aspen Populus tremuloides	1 & 2	1.5" cal.	Specimen quality B&B, guyed
3	Quaking Aspen Populus tremuloides	1 & 2	2.5" cal.	Specimen quality B&B, guyed
	ORNAMENTAL GRASSES	(planted @ 12" 0.0	C. spacing)	
10	Idaho Fescue Grass, Festuca idahoensis	1 & 2 s 'Siskiyou Blue'	1 gal.	Container Full
	PERENNIAL FLOWERS (pl	anted @ 12" O.C.	spacing)	
12	Alpine Poppy Papaver alpinum	1 & 2	Flats of 15	
13	Silvery Lupine Lupinus argenteus	1 & 2	Flats of 15	
	DECIDUOUS SHRUBS			
4	Common Purple Lilac Syringa vulgaris	1 & 2	5 gal.	Container, 5 canes minimum 24"—36" ht.
8	Mountain Spray Holodiscus dumosus	1 & 2	5 gal.	Container, 5 canes minimum 18"—24" ht.
5	Pink Beauty Potentilla Potentilla fruticosa 'Pink	1 & 2 Beauty	5 gal.	Container, 5 canes minimum 12"—18" ht.
3	Twinberry Honeysuckle Lonicera involucrata	1 & 2	5 gal.	Container, 5 canes minimum 24"—36" ht.
2	Waxflower Jamesia americana	1 & 2	5 gal.	Container, 5 canes minimum 24"—36" ht.



LANDSCAPE ARCHITECT: TOMINA TOWNSEND, LA PO BOX 3000, PMB 301 EDWARDS, CO 81632 P. 303.572.7876 TTownsend@ResortConceptsCO.com

# 9

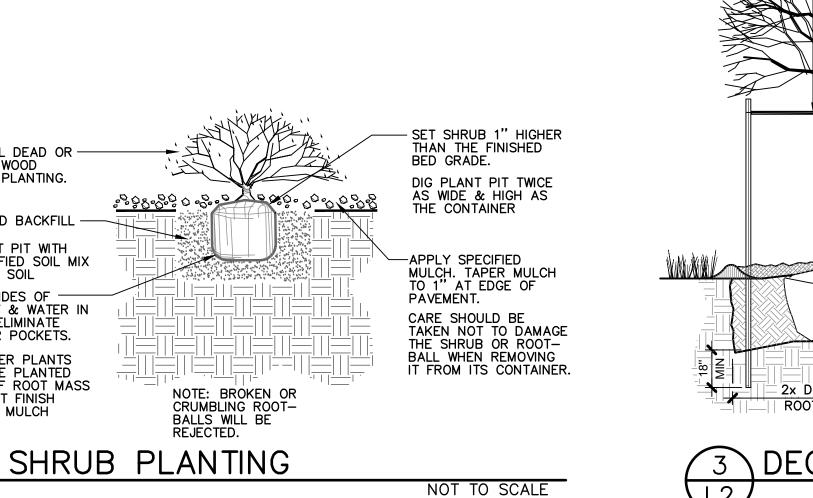
DESIGNED: TT DRAWN: TT CHECKED: RH DATE: April 19, 2024 **REVISIONS:** REVISED DRB SUBMITTAL: 5/22/24 -REVISED SNOW STORAGE PER LOT SIZE -REVISED TREE QUANTITY PER LOT SIZE

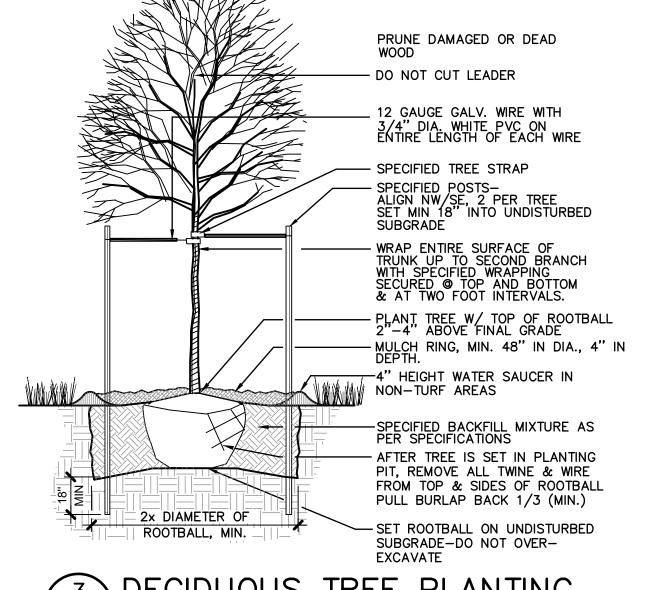
DRB SUBMITTAL

SHEET TITLE: LANDSCAPE NOTES & DETAILS

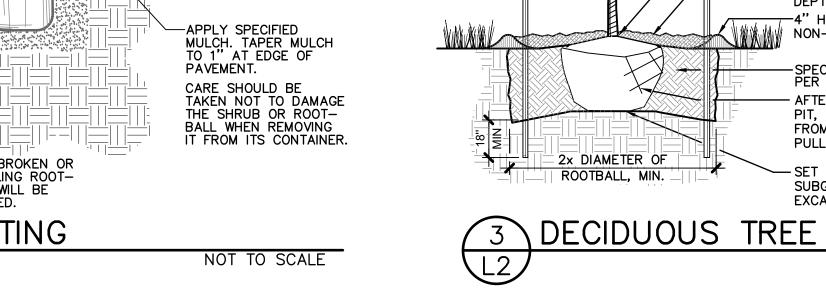
SCALE: NOT TO SCALE SHEET NUMBER:

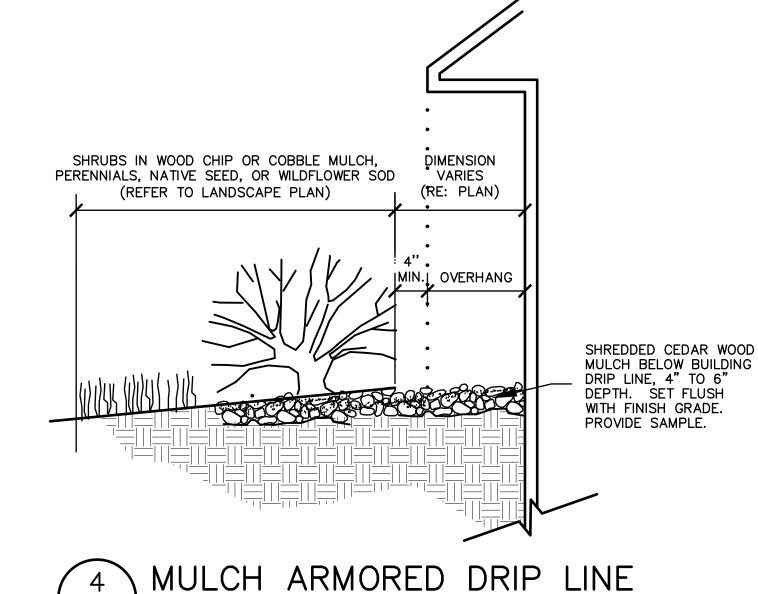
NOT TO SCALE













AS SHOWN.

GRADES OF CONCRETE.

NOT TO SCALE

SHRUB BED W/ SPECIFIED

SPECIFIED STEEL EDGING

SPECIFIED LANDSCAPE FABRIC

METAL STAKES AS SPECIFIED

ROLL EDGE UNDER EDGING

MULCH DEPTH

AS SHOWN

1) SET ALL EDGING 1" ABOVE FINISH GRADE

2) EDGING SHALL ABUT ALL CONCRETE CURBS

AND WALKS PERPENDICULAR, AND FLUSH W/

4) CONTRACTOR SHALL CUT TOP EDGE(S) AS NEEDED TO BE PARALLEL WITH GRADE.

3) ALL JOINTS TO BE SECURELY STAKED.

-LAWN AS SPECIFIED

PRUNE ALL DEAD OR -

PRIOR TO PLANTING.

COMPACTED BACKFILL

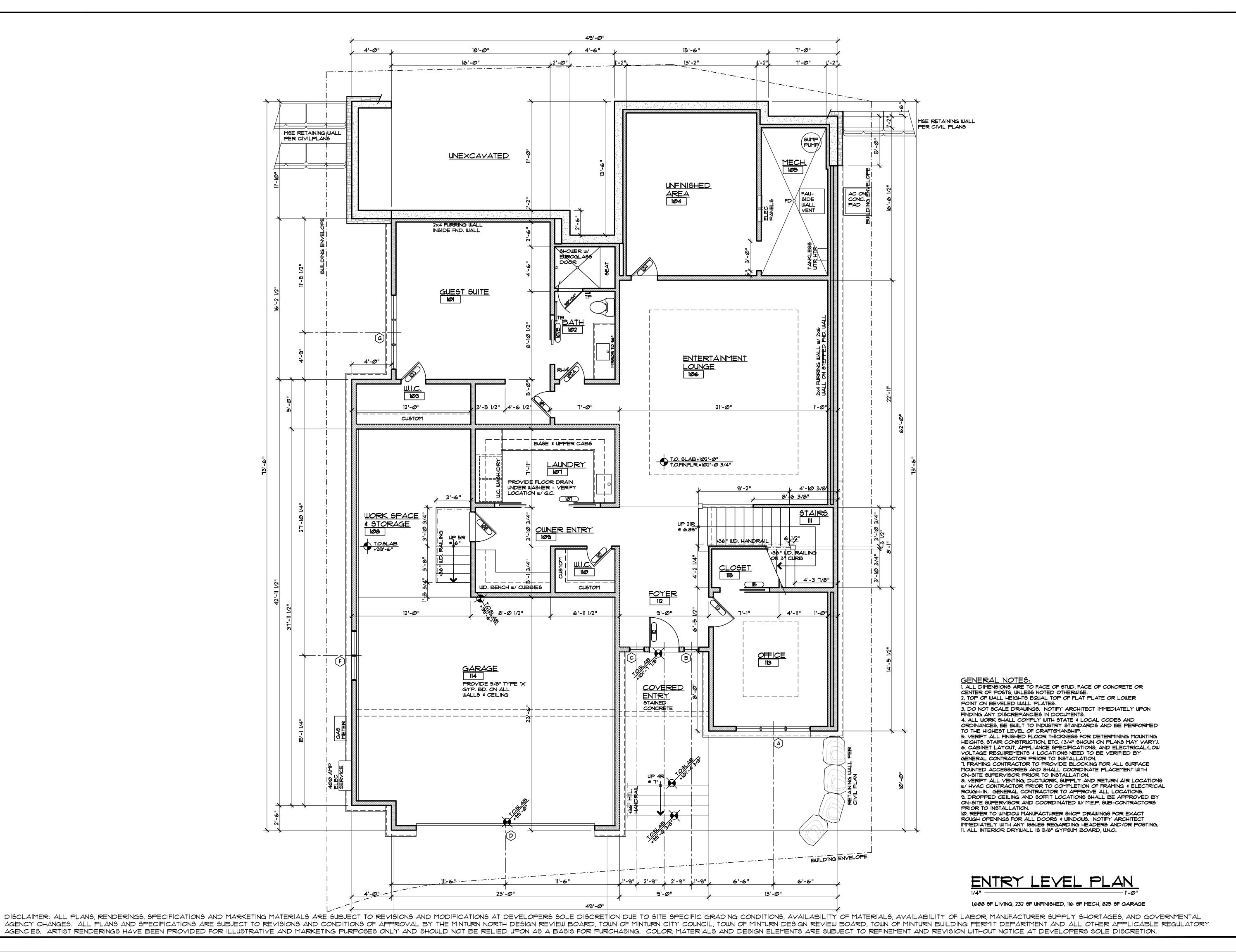
FILL PLANT PIT WITH
1/2 SPECIFIED SOIL MIX
& 1/2 PIT SOIL

LOOSEN SIDES OF PLANT PIT & WATER IN

SHOULD BE PLANTED SO TOP OF ROOT MASS OCCURS AT FINISH

WELL TO ELIMINATE LARGE AIR POCKETS.

GRADE OF MULCH LAYER.



RCHITECTURE, INC.
3 BOX 798 KREMMLING, CO 80459
70) 724-3411 CELL: (970) 409-9790
n.eggers@eggersarchitecture.com

RESORT CONCEPTS

AIN STREET, SUITE C-101

POBOX
(970) 926-1720

don.egg

225 MAIN STR EDWARDS (970)

LOT 06
MINTURN NORTH
MINTURN, COLORADO

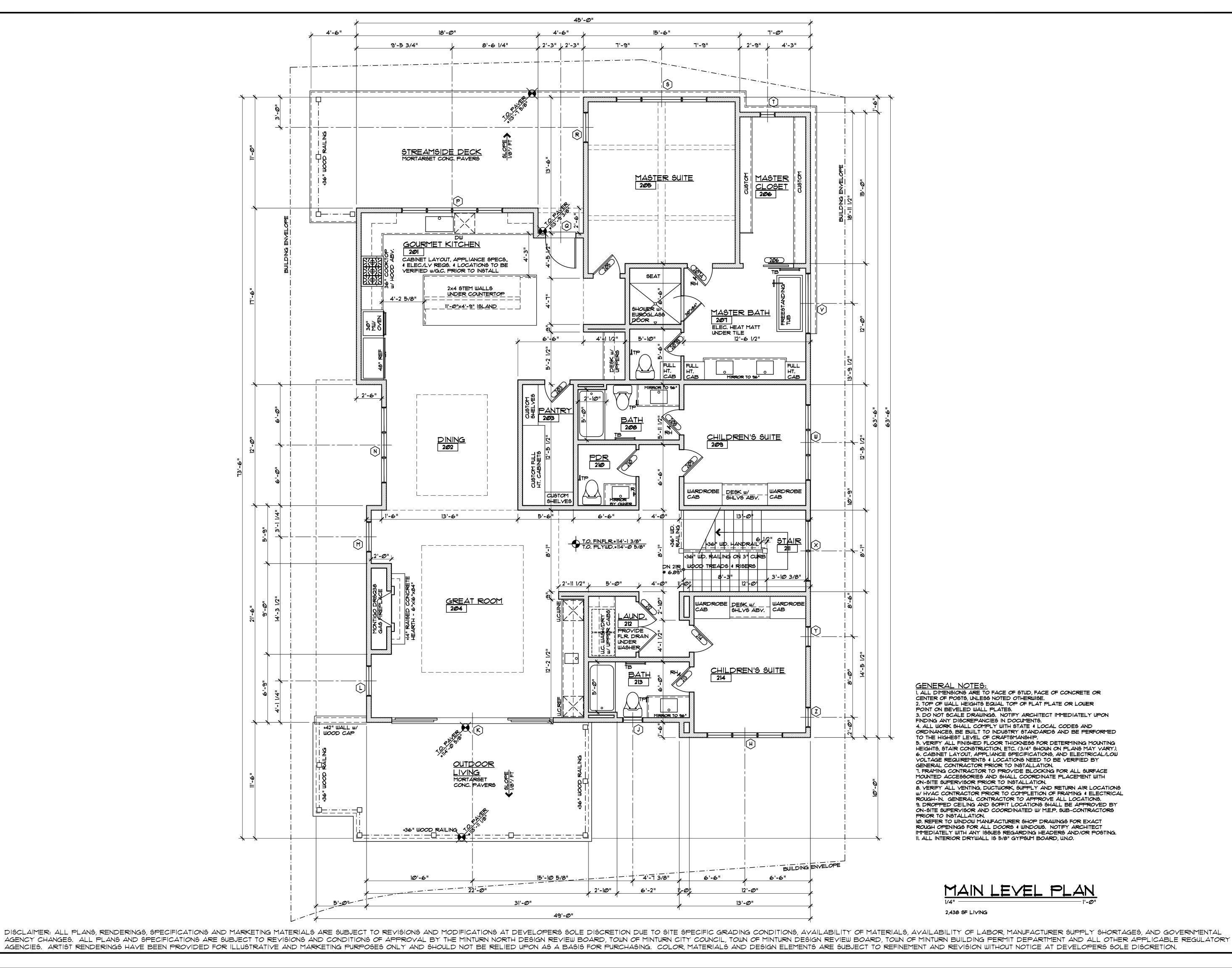
 SUED

 DATE
 BY
 COMMENTS

 5-22-24
 DWE
 REV. DRB SUBMITTAL

 4-19-24
 DWE
 DRB SUBMITTAL SET

A1.1



ARCHITECTURE, INC
PO BOX 798 KREMMLING, CO 80455
(970) 724-3411 CELL: (970) 409-9790
don.eggers@eggersarchitecture.com

RESORT CONCEPTS

S MAIN STREET, SUITE C-101

E DWARDS, COLORADO

(970) 926-1720

WILDINIER
LOT 06
MINTURN NORTH
MINTURN, COLORADO

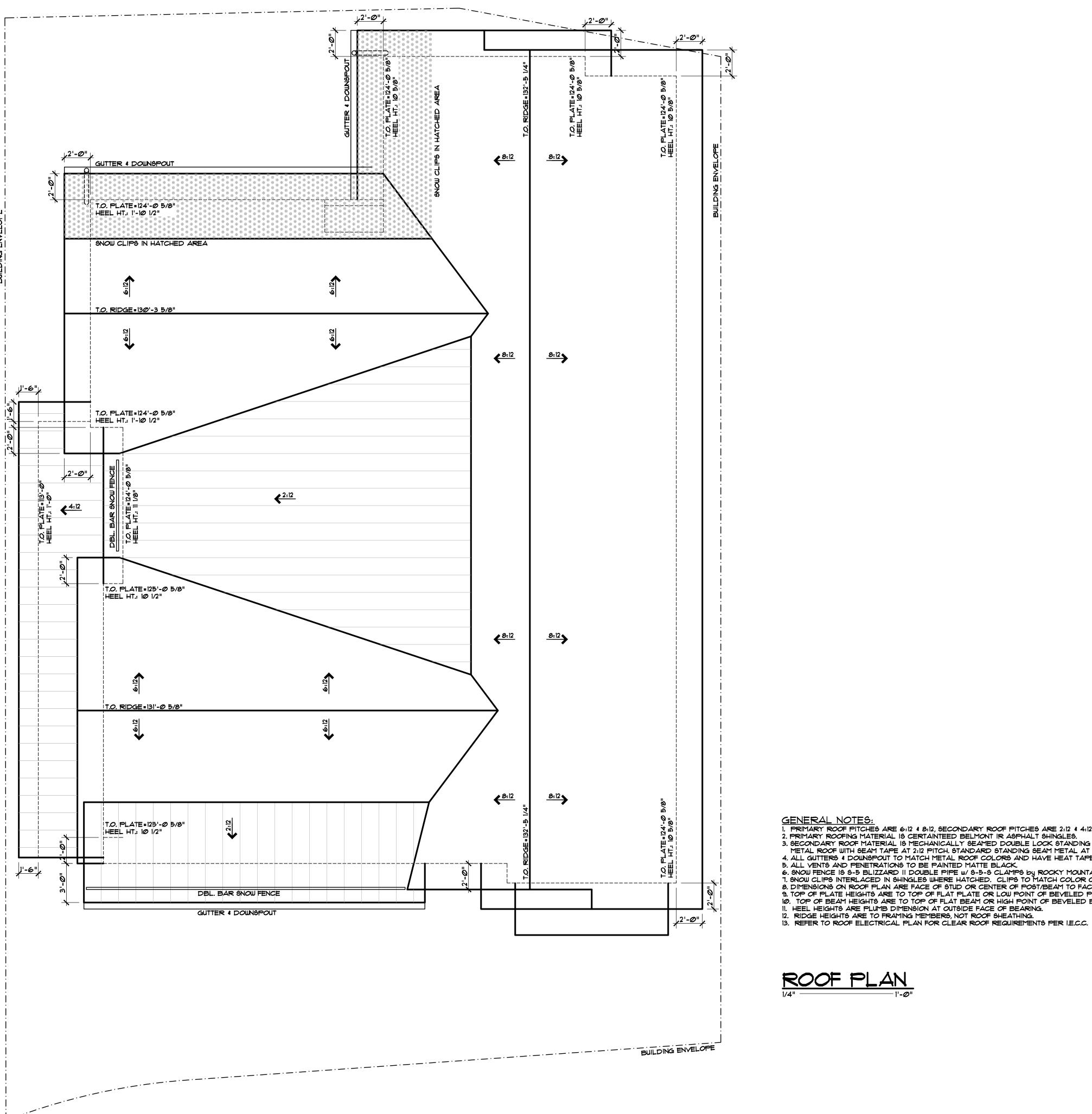
DATE BY COMMENTS

DATE BY COMMENTS

S-22-24 DWE REV. DRB SUBMITTAL

4-19-24 DWE DRB SUBMITTAL SET

A1.2



DISCLAIMER: ALL PLANS, RENDERINGS, SPECIFICATIONS AND MARKETING MATERIALS ARE SUBJECT TO REVISIONS AND MODIFICATIONS, AVAILABILITY OF MATERIALS, AVAILABILITY OF LABOR, MANUFACTURER SUPPLY SHORTAGES, AND GOVERNMENTAL
AGENCY CHANGES. ALL PLANS AND SPECIFICATIONS ARE SUBJECT TO REVISIONS AND CONDITIONS OF APPROVAL BY THE MINTURN DESIGN REVIEW BOARD, TOWN OF MINTURN BUILDING PERMIT DEPARTMENT AND ALL OTHER APPLICABLE REGULATORY

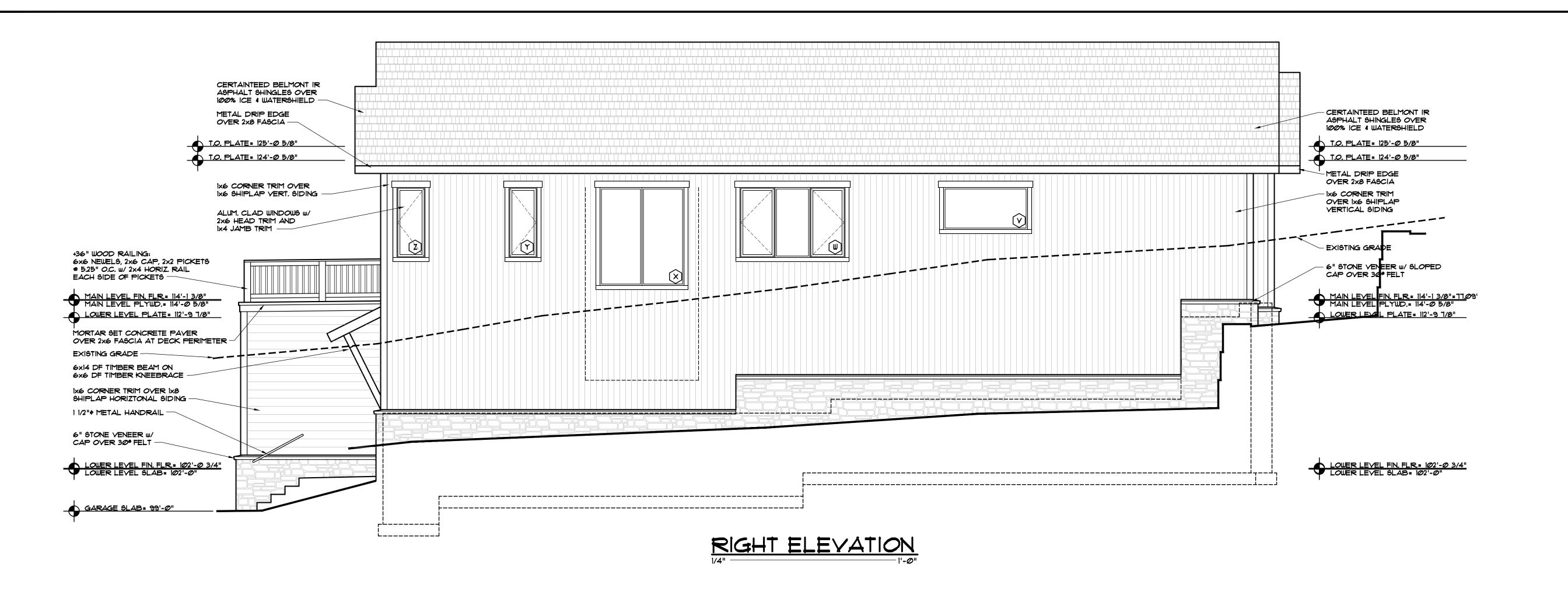
AGENCIES. ARTIST RENDERINGS HAVE BEEN PROVIDED FOR ILLUSTRATIVE AND MARKETING PURPOSES ONLY AND SHOULD NOT BE RELIED UPON AS A BASIS FOR PURCHASING. COLOR, MATERIALS AND DESIGN ELEMENTS ARE SUBJECT TO REFINEMENT AND REVISION WITHOUT NOTICE AT DEVELOPERS SOLE DISCRETION.


GENERAL NOTES:

1. PRIMARY ROOF PITCHES ARE 6:12 & 8:12, SECONDARY ROOF PITCHES ARE 2:12 & 4:12. PRIMARY ROOF PITCHES ARE 6:12 \$ 8:12, SECONDARY ROOF PITCHES ARE 2:12 \$ 4:12.
 PRIMARY ROOFING MATERIAL IS CERTAINTEED BELMONT IR ASPHALT SHINGLES.
 SECONDARY ROOF MATERIAL IS MECHANICALLY SEAMED DOUBLE LOCK STANDING SEAM METAL ROOF WITH SEAM TAPE AT 2:12 PITCH. STANDARD STANDING SEAM METAL AT 4:12 PITCH.
 ALL GUTTERS \$ DOWNSPOUT TO MATCH METAL ROOF COLORS AND HAVE HEAT TAPE TO DAYLIGHT.
 ALL VENTS AND PENETRATIONS TO BE PAINTED MATTE BLACK.
 SNOW FENCE IS 5-5 BLIZZARD II DOUBLE PIPE w/ 5-5-5 CLAMPS by ROCKY MOUNTAIN SNOW GUARDS.
 SNOW CLIPS INTERLACED IN SHINGLES WHERE HATCHED. CLIPS TO MATCH COLOR OF ROOFING.
 DIMENSIONS ON ROOF PLAN ARE FACE OF STUD OR CENTER OF POST/BEAM TO FACE OF FINISHED FASCIA.
 TOP OF PLATE HEIGHTS ARE TO TOP OF FLAT PLATE OR LOW POINT OF BEVELED PLATE.
 TOP OF BEAM HEIGHTS ARE TO TOP OF FLAT BEAM OR HIGH POINT OF BEVELED BEAM.
 HEEL HEIGHTS ARE PLUMB DIMENSION AT OUTSIDE FACE OF BEARING.

RESORT CONCEPTS

PROJECT NO: 2412-22 L06





WIDMER
LOT 06
MINTURN NORTH
AINTURN, COLORADO

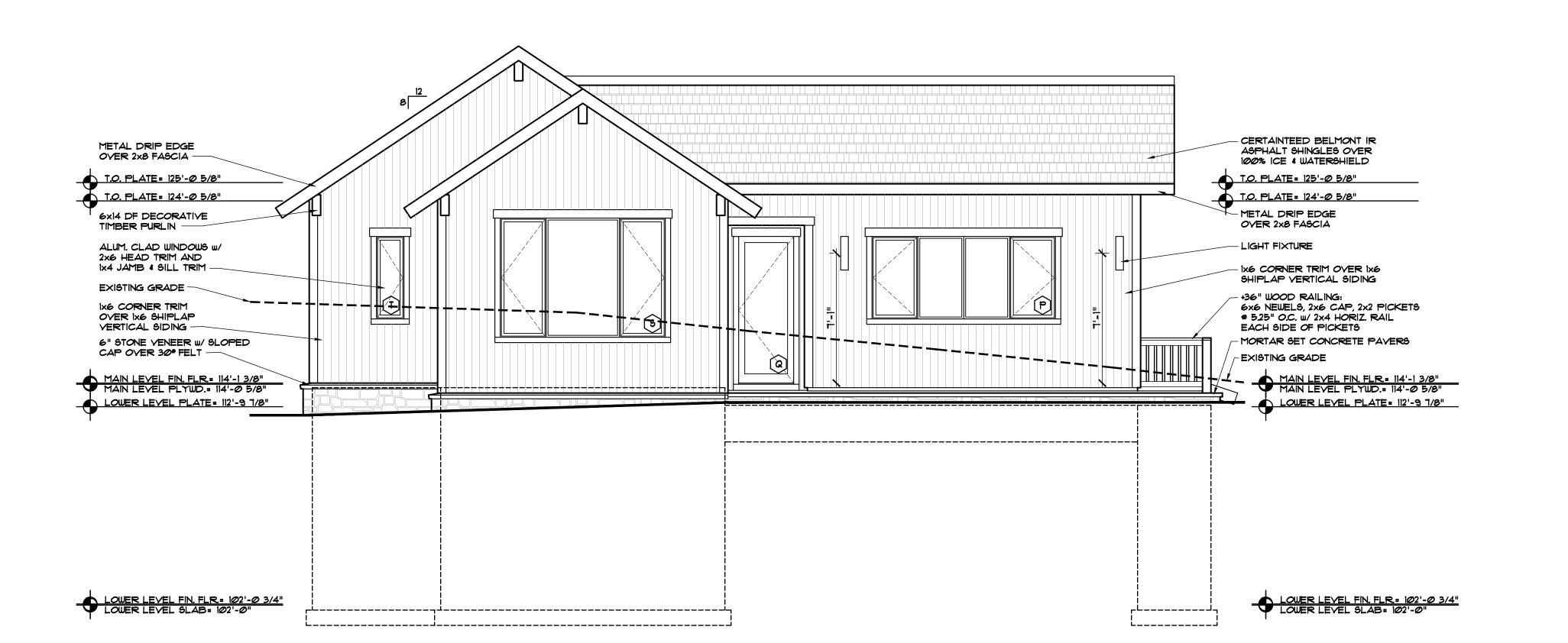
ШΩ

RESORT

C	)JEC	T NO:	2412	2-22]	L06	
	COMMENTS			REV. DRB SUBMITTAL	DRB SUBMITTAL SET	
	ВУ			DWE	∃ma	
)	DATE			5-22-24	4-19-24	

A2.1





# REAR ELEVATION

DISCLAIMER: ALL PLANS, RENDERINGS, SPECIFICATIONS AND MARKETING MATERIALS ARE SUBJECT TO REVISIONS AND GOVERNMENTAL
AGENCY CHANGES. ALL PLANS AND SPECIFICATIONS ARE SUBJECT TO REVISIONS AND CONDITIONS OF APPROVAL BY THE MINTURN OF MINTURN DESIGN REVIEW BOARD, TOWN OF MINTURN BUILDING PERMIT DEPARTMENT AND ALL OTHER APPLICABLE REGULATORY
AGENCIES. ARTIST RENDERINGS HAVE BEEN PROVIDED FOR ILLUSTRATIVE AND MARKETING PURPOSES ONLY AND SHOULD NOT BE RELIED UPON AS A BASIS FOR PURCHASING. COLOR, MATERIALS AND DESIGN ELEMENTS ARE SUBJECT TO REFINEMENT AND REVISION WITHOUT NOTICE AT DEVELOPERS SOLE DISCRETION.

ECHITECTURE, INC. PO BOX 798 KREMMLING, CO 80459 (970) 724-3411 CELL: (970) 409-9790

RESORT CONCEPTS

SE MAIN STREET, SUITE C-101

EDWARDS, COLORADO

(970) 926-1720

WILTINIELA LOT 06 MINTURN NORTH MINTURN, COLORADO

# DATE BY COMMENTS
# DATE BY COMMENTS
6 5-22-24 DWE REV. DRB SUBMITTAL
5 4-19-24 DWE DRB SUBMITTAL SET

A2.2

