

704 Fourth Street P.O. Box 789 Mills, WY 82644

Phone: 307-234-6679 Fax: 307-234-6528

Memorandum

TO: Mills City Council
FROM: Megan Nelms, AICP, City Planner
DATE: March 11, 2025
SUBJECT: Final Plat – Lots 2A & 3A, Sage Addition

Case Number: 25.01 FSP

Summary: The plat has been updated to reflect correct line types in the line legend and to include a 10' rear yard general utility easement. The updated plat is included in the packet.

The applicant is completing a boundary adjustment between Lots 2 & 3, Sage Addition. The adjustment will increase proposed Lot 3A from 2.23 to 2.45-acres and decrease proposed Lot 2A from 2.23 to 2.0-acres in size.

Current Zoning: I-1 (Light Industrial) *no change of zoning is requested or required.

Planning Commission Recommendation: At their February 6, 2025, meeting the Planning & Zoning Commission made a "DO PASS" recommendation on the subdivision request, pending completion of all planning considerations.

Staff Recommendation: The applicant has completed all the required planning considerations and staff recommends APPROVAL of the subdivision final plat.

704 Fourth Street PO Box 789 Mills, Wyoming



(307) 234-6679 (307) 234-6528 Fax

Lots 2A & 3A, Sage Addition

Boundary Line Adjustment

Planning Commission Meeting February 6, 2025 **City Council Meeting** February 25, 2025

Applicants: Lyle Vinich

Case Number: 25.01 FSP

Agent: ECS Engineering/Steve Granger

Summary: The applicant is completing a boundary adjustment between Lots 2 & 3, Sage Addition. The adjustment will reduce the size of proposed Lot 2A from 2.23 to 2.0-acres and increase proposed Lot 3A from 2.23 to 2.45-acres in size.

Legal Description: Lots 2 & 3, Sage Addition

Location: The property is located on the northwest side of the intersection of Chamberlin Rd and Pontiac St.

Current Zoning: I-1 (Light Industrial) *no change of zoning is requested or required.

Existing Land Use: There is an existing shop building on proposed Lot 2A

Adjacent Land Use: North: Sage Addition/City Public Works Facilities (PLI) South: Boatright Addition/Mobile Concrete (I-2) East: Boatright Addition/Mobile Concrete (I-2) West: Buffalo Meadows (R-1)

Planning Considerations:

- 1. Submit a signed City of Mills Subdivision Plat application
- 2. Add a 5' general utility easement around the boundary of each lot
- 3. Label the lot line being vacated by the plat.
- 4. Buffalo Meadows Addition is adjacent on the western boundary of the subdivision, not Lot 4, Sage Addition. Re-label and update the calls in the legal description in the Certificate of Dedication.

5. The Dedication shows the acreage of the subdivision is 47.65-acres. Correct to 4.457-acres.

6. Survey Reviews:

- a. Verify the plat scale is 1" = 60' not 1" = 100'
- b. Verify all line types in the legend match those on the plat face
- c. Revise the plat in the vicinity map and Surveyors Certificate to match the Dedication.

Staff Recommendation:

Staff recommends APPROVAL of the final plat upon all planning considerations being completed and for the Planning Commission make a "Do Pass" recommendation on the Final Plat application.

Planning Commission Recommendation:

At their February 6, 2025 meeting, the Planning Commission made a "DO PASS" recommendation on the final plat application.

City Council Decision:



CITY OF MILLS APPLICATION FOR SITE PLAN APPROVAL

Pursuant to the City of Mills Zoning Ordinance



City of Mills, Wyoming 704 4th Street (Physical Address) P.O. Box 789 (Mailing Address) Mills, Wyoming 82644 Date: 1/17/2025

(Submittal Deadline)

For Meeting on:

Return by:

PLEASE PRINT

SINGLE POINT OF CONTACT: _

APPLICANT/PROPERTY OWNER(S) INFORMATION: AGENT INFORMATION: Print Owner Name: Print Agent Name: Lyle Christopher Vinich Shawn J. Gustafson Owner Mailing Address: Agent Mailing Address: 12274 Vacation Ct. 1607 CY Avenue, Suite 104 City, State, Zip: Casper, WY 82604 City, State, Zip: Sturgis, SD 57785 307-337-2883 Owner Phone: (307)349-1847 Agent Phone: Agent Email: sgustafson@ecsengineers.net Applicant Email: cvinich@vindustrygroup.com **PROPERTY INFORMATION:** Subject property legal description (attach separate page if long legal): Lot 2 & 3 Sage Addition Physical address of subject property if available: 280 Chamberlain Road Size of lot(s) sq. ft/acres: Lot 2 - 2.003 Acres, Lot 3 - 2.454 Acres Current zoning: I-1 Light Industrial Current use: Intended use of the property: Land use within 300 feet: Zoning within 300 feet: **IF APPLICABLE, INCLUDE: ATTACHMENTS (REQUIRED):** 1. Number of employees on the premises: 1. Proof of ownership: Building occupant loading (if recreational, entertainment, (such as deed, title certification, attorney's title opinion) place of assembly, a facility or building of similar nature): 2. Seven (7) full sized copies of the Site Plan:

- 3. Number of residential units:
 - 4. Number of off-street parking spaces provided:_
 - 5. Number of off-street parking spaces required:

Fee Paid: \$

SIGNATURE(S):

3.

The following owner's signature signifies that all information on this application is accurate and correct to the best of the owner's knowledge; and that the owner has thoroughly read and understands all application information and requirements. [In addition to the owner's signature(s), if an agent of the owner is to be the contact for all communications relating to this application, please have the agent sign below.]

I (We) the undersigned owner(s) of the property described above do hereby make application to the City of Mills as follows:

OWNER Signature ChrisVinich

One reproducible 11 x 17 Site Plan hard copy:

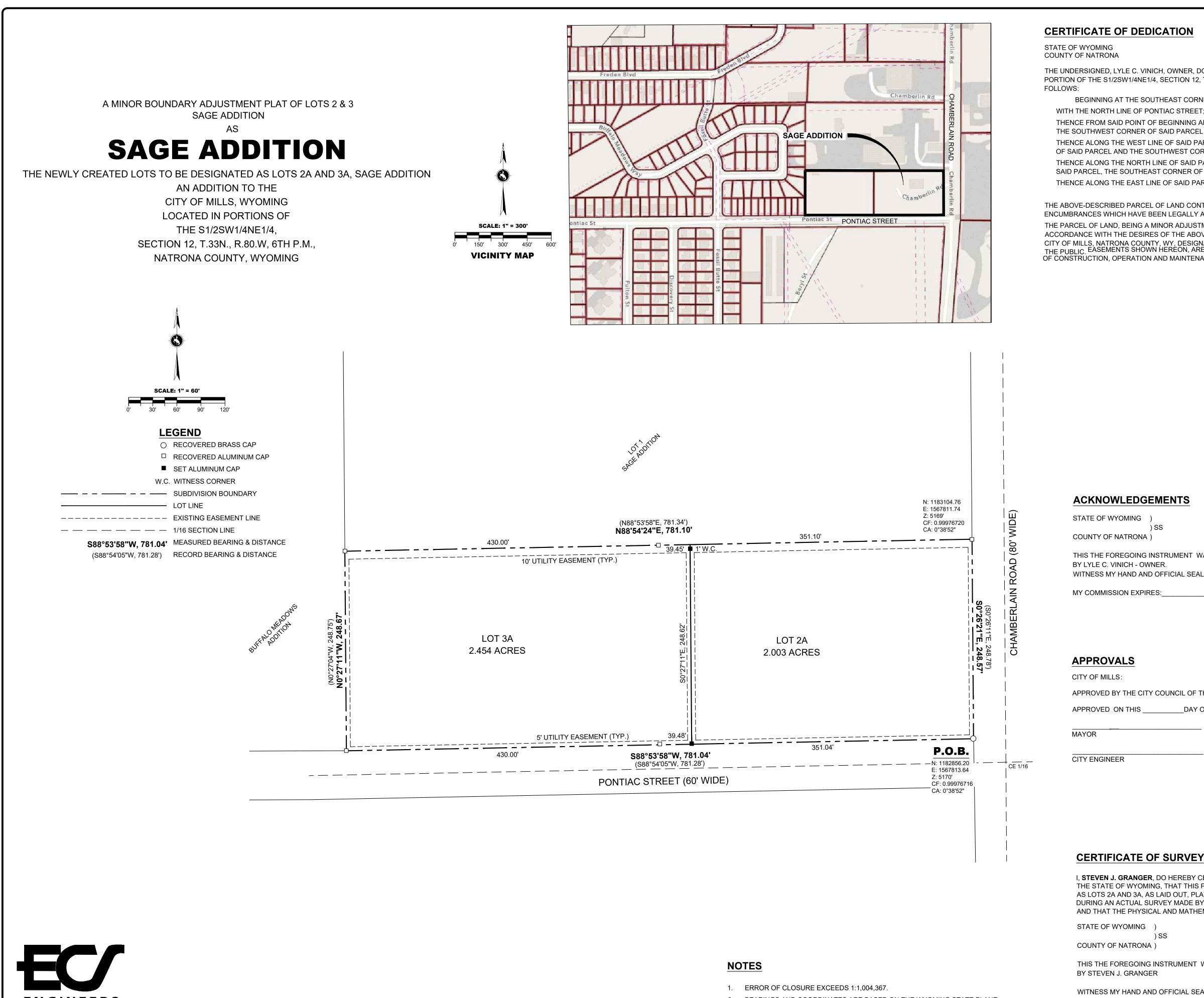
One Site Plan electronic copy (pdf):

OWNER Signature ____

AGENT Signature ____

FEE: \$10.00 per dwelling unit with a \$250.00 minimum and a \$1000.00 maximum; plus a recordation fee of \$150.00.

For Office Use Only: Signature verified: _____Proof of ownership provided: _____





Phone: 307.337.2883 www.ecsengineers.net

PROJECT NO. 240050

OWNER: LYLE C. VINICH 12274 VACATION CT STURGIS, SD 57785

DATE DRAWN: 2.20.2025

- 2. BEARINGS AND COORDINATES ARE BASED ON THE WYOMING STATE PLANE COORDINATE SYSTEM, EAST CENTRAL ZONE, NAD 83/2011.
- 3. ELEVATIONS ARE NAVD88 AND NOT TO BE USED AS BENCHMARKS.
- 4. DISTANCES: US SURVEY FOOT/GRID.

THE UNDERSIGNED, LYLE C. VINICH, OWNER, DO HEREBY CERTIFY THAT THEY ARE THE OWNERS AND PROPRIETORS OF LOTS 2 AND 3, SAGE ADDITION, LOCATED IN A PORTION OF THE S1/2SW1/4NE1/4, SECTION 12, T.33N., R.80W., 6TH P.M., CITY OF MILLS, NATRONA COUNTY, WYOMING, BEING MORE PARTICULARLY DESCRIBED AS

BEGINNING AT THE SOUTHEAST CORNER OF THE PARCEL BEING DESCRIBED AND A POINT IN THE INTERSECTION OF THE WEST LINE OF CHAMBERLAIN ROAD

THENCE FROM SAID POINT OF BEGINNING AND ALONG THE SOUTH LINE OF SAID PARCEL AND THE NORTH LINE OF SAID PONTIAC STREET, S.88°53'58"W., 781.04 FEET TO THE SOUTHWEST CORNER OF SAID PARCEL AND THE SOUTHEAST CORNER OF OF BUFFALO MEADOWS ADDITION;

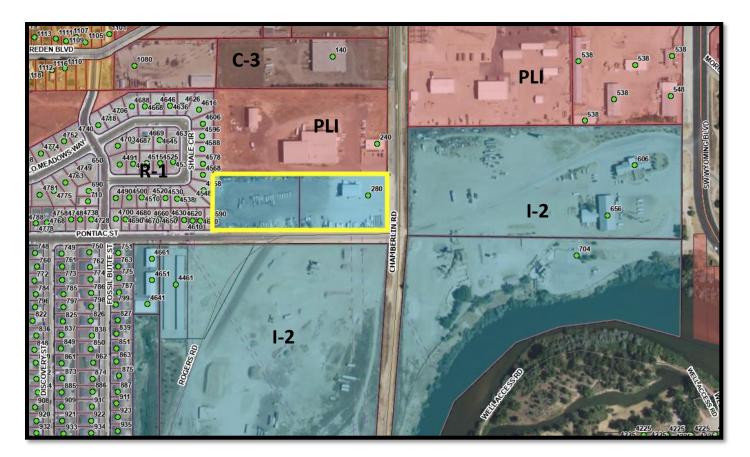
THENCE ALONG THE WEST LINE OF SAID PARCEL AND THE EAST LINE OF SAID BUFFALO MEADOWS ADDITION, N.0°27'11"W., 248.67 FEET TO THE NORTHWEST CORNER OF SAID PARCEL AND THE SOUTHWEST CORNER OF LOT 1, OF SAID SAGE ADDITION; THENCE ALONG THE NORTH LINE OF SAID PARCEL AND THE SOUTH LINE OF SAID LOT 1, SAGE ADDITION, N.88°54'24"E., 781.10 FEET TO THE NORTHEAST CORNER OF

SAID PARCEL, THE SOUTHEAST CORNER OF SAID LOT 1, SAGE ADDITION AND A POINT IN THE WEST LINE OF SAID CHAMBERLAIN ROAD; THENCE ALONG THE EAST LINE OF SAID PARCEL AND THE WEST LINE OF SAID CHAMBERLAIN STREET, S.0°26'21"E., 248.57 FEET TO THE POINT OF BEGINNING;

THE ABOVE-DESCRIBED PARCEL OF LAND CONTAINS 4.457 ACRES, MORE OR LESS, AND IS SUBJECT TO ANY RIGHTS-OF-WAY AND/OR EASEMENTS, RESERVATIONS, AND ENCUMBRANCES WHICH HAVE BEEN LEGALLY ACQUIRED.

THE PARCEL OF LAND, BEING A MINOR ADJUSTMENT PLAT OF LOTS 2 AND 3, SAGE ADDITION AS IT APPEARS ON THIS PLAT, IS DEDICATED WITH THE FREE CONSENT AND IN ACCORDANCE WITH THE DESIRES OF THE ABOVE NAMED OWNERS AND PROPRIETORS. THE NAME OF THE SUBDIVISION SHALL BE KNOWN AS "SAGE ADDITION", TO THE CITY OF MILLS, NATRONA COUNTY, WY, DESIGNATED AS LOTS 2A AND 3A. ALL STREETS SHOWN HEREON ARE HEREBY OR WERE PREVIOUSLY DEDICATED TO THE USE OF THE PUBLIC. EASEMENTS SHOWN HEREON, ARE HEREBY DEDICATED TO THE CITY OF MILLS AND TO THE PUBLIC AND PRIVATE UTILITY COMPANIES FOR THE PURPOSES OF CONSTRUCTION, OPERATION AND MAINTENANCE OF UTILITY LINES, CONDUITS, DITCHES, DRAINAGE AND ACCESS.

	LYLE C. V			
	12274 VACA STURGIS, S			
	LYLE C. VINICH, OWNER	{		
ACKNOWLEDGEMENTS				
STATE OF WYOMING)				
) SS COUNTY OF NATRONA)				
THIS THE FOREGOING INSTRUMENT WAS				2025
BY LYLE C. VINICH - OWNER. WITNESS MY HAND AND OFFICIAL SEAL.	ACKNOWLEDGED BEFORE METHIS	DAY OF	,	2023,
MY COMMISSION EXPIRES:				
		NOTARY PUE	3LIC	
APPROVALS				
CITY OF MILLS:				
APPROVED BY THE CITY COUNCIL OF THE (CITY OF MILLS, WYOMING BY RESOLUTION	N NUMBER	DULY PASSED, ADOF	PTED AND
APPROVED ON THIS DAY OF	, 2025.			
MAYOR	ATTEST: CITY CLERK	<u> </u>		
CITY ENGINEER	CITY SURVEYOR	CITY	Y PLANNER	
CERTIFICATE OF SURVEYOR	<u> </u>			sional Land Su
I, STEVEN J. GRANGER , DO HEREBY CERT THE STATE OF WYOMING, THAT THIS PLAT	IS A TRUE, CORRECT AND COMPLETE PL	AT OF PLAT OF	F SAGE ADDITION, DESIGN	ATED $\left< \sqrt[4]{4} \right> \sqrt[6]{5^{1}} 15092 \right> \sqrt[7]{6}$
AS LOTS 2A AND 3A, AS LAID OUT, PLATTE DURING AN ACTUAL SURVEY MADE BY ME AND THAT THE PHYSICAL AND MATHEMAT	OR OTHERS UNDER MY DIRECT SUPERV	ISION DURING T	THE MONTH OF DECEMBER	
STATE OF WYOMING)				Date BD
) SS COUNTY OF NATRONA)				WYOMING
COUNTION NATIONA)				TOMIK
THIS THE FOREGOING INSTRUMENT WAS BY STEVEN J. GRANGER	ACKNOWLEDGED BEFORE ME THIS	DAY OF		
THIS THE FOREGOING INSTRUMENT WAS	ACKNOWLEDGED BEFORE ME THIS	DAY OF		
THIS THE FOREGOING INSTRUMENT WAS BY STEVEN J. GRANGER		DAY OF		



Lots 2A & 3A, Sage Addition – Boundary Line Adjustment Final Plat

Mills Zoning Districts





5/31/2023 3:32:57 PM Pages: 1

1140299

NATRONA COUNTY

Tracy Good Recorded: CC Fee: \$12.00 AMERICAN TITLE AGENCY

OUITCLAIM DEED (280 Chamberlin Rd.)

KNOW ALL MEN BY THESE PRESENTS THAT Rustin L. Anderson and Lyle Christopher Vinich, collectively as "Grantor," for and in consideration of \$10,00 Dollars in hand paid, and other good and valuable consideration, the receipt and sufficiency of which is hereby acknowledged, hereby OUITCLAIMS AND CONVEYS TO Lyle Christopher Vinich, as "Grantee," all of Grantor's right, title and interest in and to the following described real estate, situate in Natrona County and State of Wyoming, hereby releasing and waiving all rights under and by virtue of the homestead exemption laws of the State, to-wit:

LOTS 2 AND 3, SAGE ADDITION TO THE TOWN OF MILLS, NATRONA COUNTY, WYOMING, AS PER PLAT RECORDED OCTOBER 30, 2019, AS INSTRUMENT NO. 1072368,

TOGETHER with any and all tenements, hereditaments and appurtenances belonging or in anywise appertaining thereto, any and all improvements and fixtures thereon, and any and all easements, rights of way, and other rights appurtenant thereto, and FURTHER TOGETHER WITH any after acquired title Grantor receives in and to any part of the above-described property.

This deed is intended to sever any co-ownership arrangement between the Grantors in the above-described property and vest title solely in the above-named Grantee.

Mair Dated Enhe Za Rustin L. Anderson Christopher Vinic

ACKNOWLEDGMENTS

) SS:

STATE OF WYOMING

COUNTY OF NATRONA

The foregoing instrument was signed and acknowledged before me by Rustin L. Anderson on May 30,2023

Witness my hand and official seal.

Notary Public

My Commission Expires: $|\mathcal{V}|$

ACKNOWLEDGMENTS

STATE OF WYOMING


COUNTY OF NATRONA

)SS:

The foregoing instrument was signed and acknowledged before me by Lyle Christopher Vinich on Mau 3 7023

Witness my hand and official seal.

Notary Public



JENNIFER A. FREEL - NOTARY PUBLIC

STATE OF

OMING

COUNTY OF

NATRONA

COMMISSION FI

My Commission Expires: 2224



Board Members Present: John Gudger, Chris Volzke, John Bryson and Robin Baye were present for the P&Z Meeting. Member Nick Sterling was absent.

City Staff in Attendance: Megan Nelms, City Planner, Building Inspector Kevin O'Hearn, Sabrina Kemper, Community Development Director and Sarah Osborn, City Clerk

Chairman John Gudger called meeting to order at 5:32pm on February 6, 2025, as a quorum was present.

Chairman Gudger asked if everyone had a chance to read the minutes from the previous meeting on January 2, 2025. Board Member Chris Volzke made a motion to approve the minutes. Board Member Robin Baye seconded the motion. Chairman Gudger called for a vote to pass the minutes of the January 2, 2025 P&Z meeting. All ayes, motion passed.

Chairman Gudger introduced the first item on the agenda, the Final Plat for the replat of Lots 2 & 3, Sage Addition and ask Megan for a staff report. Megan provided an overview of the application, stating that it was completing a boundary adjustment between Lots 2 & 3, Sage Addition. The Applicant is Lyle Vinich and the agent is ECS Engineering. The adjustment will reduce the size of proposed Lot 2A from 2.23 to 2.0 acres and increase proposed Lot 3A from 2.23 to 2.45 acres in size. The subdivision is located on the northwest side of the intersection of Chamberlin Rd and Pontiac Street and zoned as I-1 (Light Industrial). There is an existing shop building on proposed Lot 2A. There are just a few planning considerations. They are as follows:

Planning Considerations:

- 1. Add a 5' general utility easement around the boundary of each lot
- 2. Label the line shown on Lot 3A
- 3. Survey Reviews:
 - Verify the plat scale is 1" = 60' not 1" = 100'
 - Verify all line types in the legend match those on the plat face
 - Revise the plat in the vicinity map and Surveyors Certificate to match the Dedication.

Staff Recommendations:

Staff recommends approval of the Final Plat, pending all considerations being completed and recommends the Planning Commission make a do-pass recommendation on the application to City Council.

Board Member Bryson had questions regarding line labels. Steve Granger with ECS Engineers came forward. He stated that the next item on the agenda is the development plan related to this subdivision but wanted to clarify that he has not seen the site plan and has only worked on the plat. Kevin brought the site plan to the podium to show Steve. He let the



commission know that the line being discussed is the original lot line. He can add the line to the legend or remove it all together. Member Bryson asked him to just label the line. Megan stated she will revise the considerations to remove or label the line being vacated.

There was discussion regarding the 50' wide easement running along the eastern side of the subdivision. Mr. Granger said that the easement shows up on the original Sage Addition plat and it is recorded, but he was unsure about the site plan. Chairman Gudger referred to the site plan and detailed that the building is roughly 124' and based on those dimensions, the existing building is within the easement. Mr. Granger agreed and said it was a possible conflict. He thinks that it is one of the large transmission lines that runs up through there.

Megan stated that, in reviewing the aerial photo, there is not any overhead transmission infrastructure within the shown easement. She stated that based on the recording information, you can tell it is a very old easement. Megan recommended that they do locates and make sure the lines are not underground. Member Bryson advised he would like them to provide positive evidence of vacation of the easement. Mr. Granger said that may be hard to do, but he would provide some information to Megan. Megan said we could ask the City Attorney for more clarification as to the process of vacating the easement, based on who it is in favor of, and other issues. She reminded the commission that at this time, they are only reviewing the subdivision plat, not the development plan. Chairman Gudger made it clear that they would be approving the plat, but not the site plan at this time. Megan confirmed.

Chairman Gudger opened the floor for questions or comments from the commission or the public. There were none. Chairman Gudger then asked for a motion. Vice Chairman Volzke made a motion to approve the final plat for the resubdivision of Sage Addition, pending completion of all planning considerations. Member Bryson seconded the motion. All voted aye, motion carried.

Chairman Gudger introduced the next item on the agenda, the Vinich Development Plan, and asked Megan for a staff report. Megan provided an over of the case, 25.01 DEV. The applicant is proposing to construct additions to an existing commercial shop building on Lot 2A, Sage Addition. The existing building is approximately 3,750 sf in size and the application proposes future additions of 3,600 sf on the north side of the existing structure and a second addition of 1,710 sf on the south side. The property is located on the northwest corner of the intersection of Chamberlin Rd and Pontiac St.

Megan provided an overview of the development plan review process and the criteria for approval. She provided details on the current application, stating that the site encompasses approximately 2.0-acres and is zoned I-1 (Light Industrial). The development plan notes that exterior lighting will be on the building, with no proposed parking lot illumination. Specifications for the types of exterior lighting for the building need to be provided. A 'potential future building' is depicted on the adjacent Lot 3A. It should be noted that any future development on Lot 3A will require a separate Development Plan application and review. She also advised that the applicant should also be aware of additional setbacks and buffering that will be required for commercial or industrial development adjacent to the residential Buffalo Meadows Addition.

Megan then provided a summary of the planning considerations for the development plan application:



Planning Considerations:

- 1. Submit a detailed lighting plan per Section 40.35 detailing the types of lighting proposed for the Submit an exterior lighting plan per Section 40.35(4) showing the location and types of lighting for the building, along with manufacturer's specifications.
- 2. Per Section 40.10(6) all required parking spaces and all driveways, entrances and exits from the parking area shall be paved with asphalt, concrete or similar permanent surface.
 - a. Nine (9) parking spaces are required. 14 are shown on the development plan with asphalt surfacing. This meets the intent of the regulations.
- 3. Submit a final drainage plan
- 4. Enter into an approved Site Plan Agreement upon approval of the Development Plan.
- 5. Obtain all required building permits for:
 - a. All site lighting
 - b. All on-premise signage.
- 6. Clarify and show the power 15' wide power easement on the site plan and clarify whether there is a holds infrastructure and the encroachment of the building in the easement.

Staff Recommendation:

Staff recommends approval of the Development Plan pending completion of all planning considerations and recommends the Planning Commission make a do-pass recommendation on the application to City Council.

Board Member Bryson had questions regarding the required paving area. There was general discussion centered around the requirements for paving the required parking area in industrial zoning districts. Megan stated that the commission will see upcoming amendments to the LDRs and she will be sure to include some clarifying language regarding parking surfacing at that time.

There was extensive discussion over the location of the 50' easement on the eastern portion of the property in relation to the existing building and proposed additions. Chairman Gudger state that he did not want to move the application forward without knowing more about the easement. Megan stated staff's recommendation is still approval, as the applicant and their agent will be required to provide information on the easement as part of completing the planning considerations prior to council review and approval. Chairman Gudger stated he feels the application should be tabled. There was general discussion by the commission on whether they wanted to review the development plan and easement information again before making a recommendation.

Chairman Gudger then asked if there was any other discussion. There was none. He then made a motion to table the Vinich Development Plan Application, pending additional information regarding the 50' wide easement. Vice-Chairman Volzke seconded the motion. All voted aye, motion carried.



Chairman Gudger introduced the final item on the agenda, the Vision Beyond Borders Development Plan and asked Megan to provide a staff report. Megan reminded the commission that the case had been tabled at the previous meeting and that the commission should entertain a motion to remove it from the table for consideration. Member Volzke motioned to remove the case from the table for review. Member Bryson seconded. All voted aye, motion carried.

Megan provided an over of the case, 25.01 DEV, stating the case had been tabled at the previous meeting with a request from the commission that the applicant provide additional details and required items per the LDRs. The applicant is Patrick Klein with Vision Beyond Borders and the agent is Steve Granger with ECS Engineering.

Megan provided an overview of the development plan review process and the criteria for approval of a development plan. Vision Beyond Borders has applied to construct a new pole building for Vision Beyond Borders, located just off Yellowstone Highway, accessing via Radio Ave. She stated that the site encompasses .75-acres and is zoned C-1 (General Commercial).

Megan provided a summary of the outstanding items that were previously missing from the application that were now included, such as a detailed landscaping plan, exterior lighting plan and updated site plan. She stated that one outstanding issue remains. Per Section 40.10(6) all required parking spaces and all driveways, entrances and exits from the parking area shall be paved with asphalt, concrete or similar permanent surface. The development plan shows the (6) parking spaces. The applicant has indicated on the development plan and in the application their intent to utilize gravel surfacing across the remainder of the site with plans to pave in the future. Megan stated that the commission should evaluate this request and include a recommendation to city council to allow the exception to the paving requirement or request a revision of the application showing fully paved surface at the time of construction and building occupation. She also provided a summary of the planning considerations.

Planning Considerations:

- 1. The previous application contained a conceptual exterior lighting plan. A more detailed exterior lighting plan has been provided with this submittal and appears to be in conformance with the LDRs.
 - a. No parking lot lighting is proposed
 - b. Exterior lighting will be limited to the building with shielded wall-packs. The applicant needs to specify which model of the Sling Series Slender Wallpack light will be utilized.
- 2. Section 40.40(4), a minimum of 10% of the site shall be landscaped. A conceptual landscaping plan was submitted with the previous application. An updated, detailed landscape plan has been submitted and appears to be in conformance with the LDRs.
- 3. Per Section 40.10(6) all required parking spaces and all driveways, entrances and exits from the parking area shall be paved with asphalt, concrete or similar permanent surface.
 - a. If the Planning Commission desires to allow an alternate surfacing type, either temporarily or permanently, the motion and recommendation to Council should include language to that effect.
 - b.



- 4. Enter into an approved Site Plan Agreement upon approval of the Development Plan.
- 5. A new address will be assigned after approval of the site plan.
- 6. Provide final, City Engineer approved design plans for:
 - a. Final grading plan
 - b. Final access/approach plans
 - c. Final utility service plans
- 7. Obtain all required building permits for:
 - a. All site lighting
 - b. All on premise signage.

Staff Recommendation:

Megan stated that staff recommends APPROVAL of the Development Plan with the requirement that all paving requirements of the LDRs be met prior to occupancy of the building as well as all other planning considerations.

Chairman Gudger then asked if there were any questions from the commission. Vice Chairman Volzke questioned the updated drainage plan, saying it shows a small storm water detention area next to the thrift store, and he wants to confirm that a final drainage plan and design will be forthcoming. Megan confirmed that a final drainage plan would be required as part of the approval. Board Member Bryson commented there still wasn't a shared access easement shown for the access aisle between the two lots.

Board Member Bryson next asked about the paving requirement. Megan stated that staff suggests the commission make a recommendation on the request to delay the required paving to city council if they feel differently than the staff recommendation. Mike Elston and Jana Beeson with Vision Beyond Borders came forward to address the delayed paving request and the concerns they have about having to pave the lot immediately. Mr. Elston stated the request is that they be allowed to pave the property in phases. He stated that VBB is a non-profit organization and trying to be fiscally conservative with their construction and operating funds.

There was general discussion about the paving requirements and what would be paved when. Chairman Gudger stated that he would be okay with granting a 5-year time period by which they would have to have all required paving complete. Vice Chair Volzke disagreed, stating that enforcement of conditions like this is difficult with staff changes and things being forgotten over a period of time. He stated that he believes VBB has good intentions, but this isn't something that can be easily tracked.

Chairman Gudger asked Kevin if there was a way in enforce this through the CSO. Kevin explained that the paving usually happens a lot quicker due to trucks driving over the gravel and pavement. Kevin did say that there is no way to track it. In order to protect the asphalt, they will want to pave it sooner. Chairman Gudger asked if we could add a clause in the application.

Megan provided some additional information, stating that paving was a requirement for all lots within the commercial zoning districts. As Kevin stated, tracking mud, gravel and dirt onto city streets is not the city's best interest, hence the requirement for paved parking lots. Megan stated that if the commission made a



recommendation to allow the delayed paving and the council approved it, it would become a condition in the recorded Development Plan agreement that the applicant will be required to enter into with the city.

Board Member Bryson also had comments regarding the landscaping plan, stating he would like to see the landscaping closer to Yellowstone Highway, be recognizing that the landscaping is required to be installed on the lot being developed.

There was general discussion about the lot lines and a shared access and utility easement shown on the plat. Board Member Bryson stated that the site plan shows vehicles on the access drive to the parking area will be crossing over the lot line a bit and he doesn't want to see any issues if there are ever two different owners of the parcels.

Shawn Gustafson, ECS Engineering approached the commission and stated that the easement shown on the plat is a shared access and general utility easement, with 10' on each side of the property line. Clarification was provided and Megan stated that the commission was worried about the access coming off Radio Rd and the east/west property line. There was general consensus from the commission that the applicants should record a separate shared access agreement for the two lots.

Chairman Gudger then and asked if there were any other comments or questions from the commission. There were none. Chairman Gudger then made a motion to recommend approval of the development plan and recommend to city council to allow for a 5-year delay of paving the required parking area and only require paving of the areas highlighted in yellow on the exhibit drawn by the applicants at the time of building occupancy. His motion also included an additional planning consideration to require a shared access agreement along the east/west property line to ensure access to the new commercial building on Lot 3. Board Member Bryson seconded the motion. All voted aye, motion carried.

Chairman Gudger then opened the floor for public comment. Shawn Gustufason approached the commission and apologized for being late to the building. He stated that he was working on the final drainage plan for the Vinich Development Plan and that he would send it to Megan shortly. He also commented on the easement issue and stated he would provide information to staff on that as well.

With no other business, Chairman Gudger adjourned the meeting at 6:57pm.

John Gudger, Chairman

Attest: Sarah Osborn, City Clerk