STAFF REPORT

COMMUNITY DEVELOPMENT DEPARTMENT



HEARING 10/7/2021

DATE:

TO: Planning & Zoning Commission

FROM: Alan Tiefenbach, Associate Planner

208-884-5533

SUBJECT: H-2021-0044, H-2021-0005

Elderberry Estates Subdivision

LOCATION: 1332 N. Meridian Rd



I. PROJECT DESCRIPTION

This is a request to rezone from C-C to O-T and a Short Plat of four lots to allow four duplexes.

II. SUMMARY OF REPORT

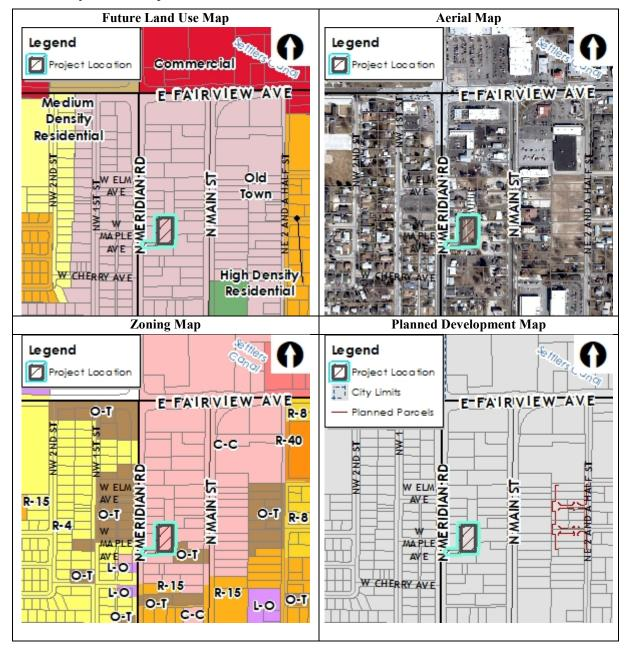
A. Project Summary

Description	Details	Page
Acreage	0.66 acres	
Future Land Use Designation	Old Town (O-T)	
Existing Land Use(s)	Vacant	
Proposed Land Use(s)	Four (4) duplexes	
Lots (# and type; bldg./common)	Four residential lots	
Phasing Plan (# of phases)	1 phase	
Number of Residential Units (type	8	
of units)		_
Density	12 du/ac	
Open Space (acres, total	None required	
[%]/buffer/qualified)		
Amenities	NA	
Physical Features (waterways,	No unique physical features	
hazards, flood plain, hillside)		_
Neighborhood meeting date; # of	April 14, 2021 – 4 attendees	
attendees:		
History (previous approvals)	F.A Nourses Third Addition Subdivision, platted in 1920	

B. Community Metrics

Description	Details	Page	
Ada County Highway District	No traffic impact study required		
• Staff report (yes/no)	No		
 Requires ACHD Commission 	No		
Action (yes/no)			
Access (Arterial/Collectors/State	Access will occur from two private driveways off of N.		
Hwy/Local)(Existing and Proposed)	Meridian Rd.		
Stub Street/Interconnectivity/Cross	There is a northern stub to the property at 1422 N.		
Access	Meridian Rd		
Existing Road Network	N. Meridian Rd (arterial)		
Existing Arterial Sidewalks / Buffers	No buffers proposed or required		
Proposed Road Improvements	No road improvements required, access will occur from		
	private drives.		
Distance to nearest City Park (+ size)	Approx. ½ mile to Centennial Park		
Fire Service	No comments		
Police Service	No comments		
Wastewater			
 Distance to Sewer Services 	N/A		
• Sewer Shed	Five Mile Trunkshed		
 Estimated Project Sewer ERU's 	See Application		
 WRRF Declining Balance 	14.18		
 Project Consistent with WW 	Yes		
Master Plan/Facility Plan			
 Comments 	 Applicant is proposing an access gate at the southeast 		
	corner of property to access City manhole from the		
	southern property. Before public works can approve		
	this a turn radius analysis must be submitted for		
	review to ensure our equipment can gain access to the		
	manhole.		
	• Additionally, the property owner to the south must		
	provide an accesses agreement understanding that some parking spaces will be lost and all area required		
	for City access must be left open at all times.		
	 Ensure no permanent structures (trees, bushes, 		
	buildings, carports, trash receptacle walls, fences,		
	infiltration trenches, light poles, etc.) are built within		
	the utility easement.		
	Ensure that infiltration trenches are located so that		
	sewer services do no pass through them.		
	Additional 631 gpd committed to model.		
Water			

C. Project Area Maps



III. APPLICANT INFORMATION

- A. Applicant:
 - Angie Cuellar, Mason and Associates 924 3rd St South, Ste B, Nampa, ID 83651
- B. Owner:
 - Chad Joy, 6504 E. Driver Ct, Nampa, ID 83687

IV. NOTICING

	Planning & Zoning Posting Date	City Council Posting Date
Newspaper Notification	9/17/2021	
Radius notification mailed to properties within 300 feet	9/15/2021	
Sign Posting	9/27/2021	
Nextdoor posting	9/16/2021	

V. STAFF ANALYSIS

The subject property is currently a vacant .66 acre "flag lot" and is zoned C-C. There are two existing cross access easements from N. Meridian Rd. The applicant proposes to rezone the property to O-T, subdivide the property into four lots, and construct a duplex on each lot.

A. Rezoning

The applicant proposes to rezone from C-C to O-T to allow four duplex units. Duplexes are a principally-permitted use in the O-T zoning district and the zoning would be in conformance with the FLUM as described below.

The City may require a development agreement (DA) in conjunction with a rezoning pursuant to Idaho Code section 67-6511A. As this property is already within the City, the infrastructure surrounding the property has already been installed, and all other requirements have been addressed through pertinent regulations, conditions of approval, and the design review required for the duplexes, staff is not recommending a development agreement with this rezoning.

B. Future Land Use Map Designation (https://www.meridiancity.org/compplan)

The FLUM recommends the property for Old Town. This designation includes the historic downtown and the true community center. Sample uses include offices, retail and lodging, theatres, restaurants, and service retail for surrounding residents and visitors. A variety of residential uses are also envisioned and could include reuse of existing buildings, new construction of multi-family residential over ground floor retail or office uses.

The purpose of the O-T district is to accommodate and encourage further intensification of the historical city center in accord with the Meridian Comprehensive Plan. The intent of the O-T district is to delineate a centralized activity center and to encourage its renewal, revitalization and growth as the public, quasi-public, cultural, financial and recreational center of the city. Public and quasi- public uses integrated with general business, and medium high to high density residential is encouraged to provide the appropriate mix and intensity of activities necessary to establish a truly urban city center.

The applicant proposes four duplexes at a total density of approximately 12 du/ac. Although the Plan does specifically mention multi-family residential over ground floor retail or office uses, the property is surrounded on three sides by existing residential and all commercial uses in the immediate vicinity are directly fronting N. Meridian Rd. As the lot is a flag lot and is behind the existing businesses (and residences) fronting N. Meridian Rd and has limited visibility, staff finds requiring retail uses impractical. Although office uses in this location are a possibility, the existing access for commercial uses is not ideal, and the FLUM does speak to a mix of uses including higher density residential. Staff finds the proposed residential uses in this area appropriate.

- C. Comprehensive Plan Policies (<u>https://www.meridiancity.org/compplan</u>):
- Encourage diverse housing options suitable for various income levels, household sizes, and lifestyle preferences. (2.01.01)

This application is for a rezoning from C-C to O-T to allow four duplexes on an infill site. This would allow for more diversity in housing.

• Maintain a range of residential land use designations that allow diverse lot sizes, housing types, and densities. (2.01.01C)

Four duplexes would increase the diversity in lot sizes, housing types and densities.

• Encourage the development of high quality, dense residential and mixed-use areas near in and around Downtown, near employment, large shopping centers, public open spaces and parks, and along major transportation corridors, as shown on the Future Land Use Map. (2.02.01E)

The subject property is an infill site near the downtown core, within a large area which is designated for Old Town zoning by the Comprehensive Plan, along a principal arterial, and is within walking distance of a large amount of goods, services and jobs.

• Encourage infill development. (3.03.01E.)

The property is a vacant "landlocked" flag lot, surrounded by existing commercial and residential development on all sides. This is an infill development.

• Ensure development is connected to City of Meridian water and sanitary sewer systems and the extension to and through said developments are constructed in conformance with the City of Meridian Water and Sewer System Master Plans in effect at the time of development. (3.03.03A)

This project can be serviced by City of Meridian water and sewer, and all infrastructure will be designed in conformance with City standards.

D. Existing Structures/Site Improvements:

The property is presently vacant.

E. Proposed Use Analysis:

The applicant proposes to rezone from C-C to O-T to construct 4 duplex buildings. A duplex is a principally-permitted use in the O-T zoning district subject to applicable standards for development in the traditional neighborhood districts.

F. Dimensional Standards (*UDC* <u>11-2</u>):

UDC 11-2D-4 requires a minimum height of 35 feet and all buildings should be a minimum of 2-stories. There are no minimum setbacks in the O-T zoning district. The proposed elevations reflect buildings that are 2-stories.

G. Access (UDC 11-3A-3, 11-3H-4):

The subject property is a flag lot which would take access from N. Meridian Rd. via two shared driveways within common access easements. The southernmost driveway connection to N. Meridian Rd also provides access to the parking lot for the office to the south of the property. The northernmost driveway connection to N. Meridian Rd is shared with the lot west of the property. The applicant additionally proposes a common access easement for a northern stub to the property to the north (1422. N. Meridian Rd). ACHD and Fire have reviewed the proposed access configuration and have not expressed comments or concerns. Per UDC 11-3C-5, drive aisles adjacent to parking stalls (the parking in front of the duplexes) must be 25' in width.

H. Parking (*UDC* <u>11-3C</u>):

The applicant proposes eight (8) three-bedroom duplex units. UDC 11-3C-6 requires 4 parking spaces per dwelling unit for 3-4 bedroom units; at least 2 in an enclosed garage, other spaces may be enclosed or a minimum 10-foot by 20-foot parking pad.

The concept site plan reflects two-garages and two 20 ft. x 20 ft. parking pads in front of each duplex, equaling 4 parking spaces per unit. The parking provided meets the minimum requirements of 11-3C. As required per UDC 11-3C-5, all off street parking areas and driveways into and through a parking area shall be improved with a compacted gravel base, not less than four (4) inches thick, surfaced with asphaltic pavement.

I. Sidewalks (*UDC 11-3A-17*):

The subject property is an internal flag lot, with the only street frontage being the driveway access. There is existing 7 ft. wide sidewalk along N. Meridian Rd. which provides pedestrian access to the property. There are existing 4 ft. wide sidewalks on both side of the northernmost driveway into the property (not on the subject property). There is a 4 ft. sidewalk on the south side of the southern driveway. The landscape plan reflects 4 ft. wide walkways along the front and back of the duplexes, as well as between all four buildings.

UDC 11-3A-17 requires a minimum width of 5 ft. for sidewalks. As a condition of approval, the applicant should be required to construct a 5 ft. wide sidewalk along the northern side of the southern driveway access (which is on the subject property). Also, staff recommends the applicant work with the adjacent property owners at 1324, 1404 and 1414 N. Meridian Rd to improve and widen all sidewalks entering the property to meet the required 5 ft. width. Also, to provide a better pedestrian connection from N. Meridian Rd to the duplexes, Staff recommends as a condition of approval that sidewalk extensions be provided across the private drives that distinguish a pedestrian connection from the vehicular driving surfaces through the use of pavers, colored or scored concrete, or bricks as required by UDC 11-3A-19-B-4.

J. Landscaping (*UDC* <u>11-3B</u>):

The subject property is an interior flag lot with the only portion of the subject property adjacent to N. Meridian Rd being the 15 ft. southern driveway access. Therefore, there would be no requirement for additional landscape buffer along N. Meridian Rd associated with the current application. There are no common lots required or proposed with this short plat, although the landscape plan indicates numerous shrubs along the east-west internal walkways between each duplex building, and at the east sides (rear) of the duplexes. There is an existing 15 ft. wide City of Meridian sewer easement along the eastern perimeter of the property. There are existing trees within this sewer easement. The landscape plan indicates the applicant will work with the City Arborist to determine if any of these trees should be removed due to disease. A formal landscape plan is not required for this submittal. The UDC does not regulate landscaping on residential lots.

K. Qualified Open Space (*UDC 11-3G*):

The development is less than 5 acres in size. Thus, the requirements for common open space and amenities does not apply.

L. Qualified Site Amenities (*UDC 11-3G*):

The development is less than 5 acres in size and is not considered multifamily. Thus, the requirements for common open space and amenities does not apply.

M. Fencing (*UDC* <u>11-3A-6</u>, <u>11-3A-7</u>):

The landscape plan indicates existing fencing being relocated or replaced along the property lines. Any new or relocated fencing should comply with fencing regulations per UDC 11-3A-7.

N. Utilities (*UDC 11-3A-21*):

There is a 15' sewer easement running north-south at the east perimeter of the property. The submitted utilities plan indicates the sewer line within this easement presently serves the existing properties adjacent to the west at 1402 and 1414 N. Meridian Rd. However, the water and sewer service for the new duplexes will be provided via service lines running west to mains in N. Meridian Rd.

The site plan indicates the applicant intends to relinquish an Idaho Power Easement along the front of the duplexes. The applicant will be required to provide proof of this relinquishment prior to signature of the City Engineer on the short plat.

O. Building Elevations (*UDC 11-3A-19* | *Architectural Standards Manual*):

Conceptual elevations were provided with this application. The elevations indicate duplexes with pitched roofs, fishscale accents, shuttered windows with lintels and windowed garaged doors. As is required by the O-T zoning district, the duplexes are at least two-stories, although the elevations do not indicate whether the minimum required 35' height is met.

This project is near the downtown core and is being proposed for Old-Town zoning. Due to the visibility of these two story-buildings, design is critical to this project. The ASM for residential requires visually heavier and more massive elements or materials, such as stone or masonry, primarily at the base of buildings, and lighter elements and materials such as siding. Also, the ASM states primary building entries must be clearly defined using any unique combination of architectural elements, materials, or façade modulation meeting other architectural standards in the Manual. At the time of design review, the elevations should provide front porches over the front doors, overhangs matching the rooflines or porches over the garage doors, and a heavier accent material around the base of the buildings.

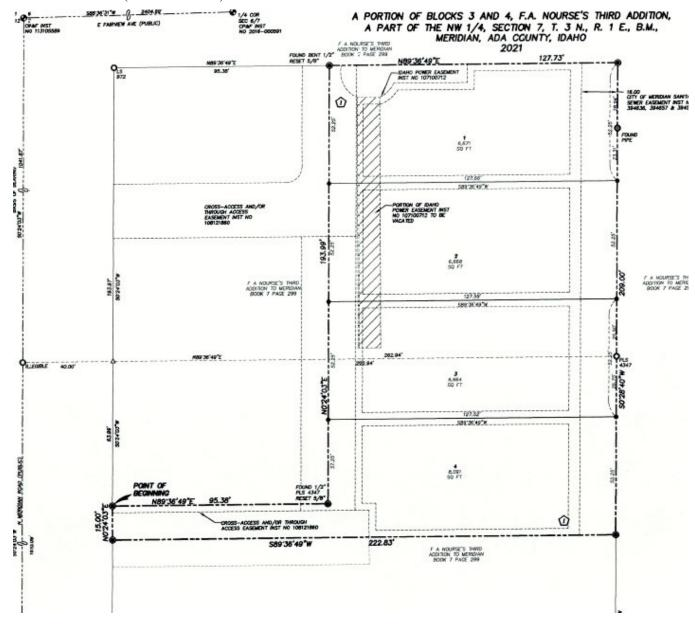
VI. DECISION

A. Staff:

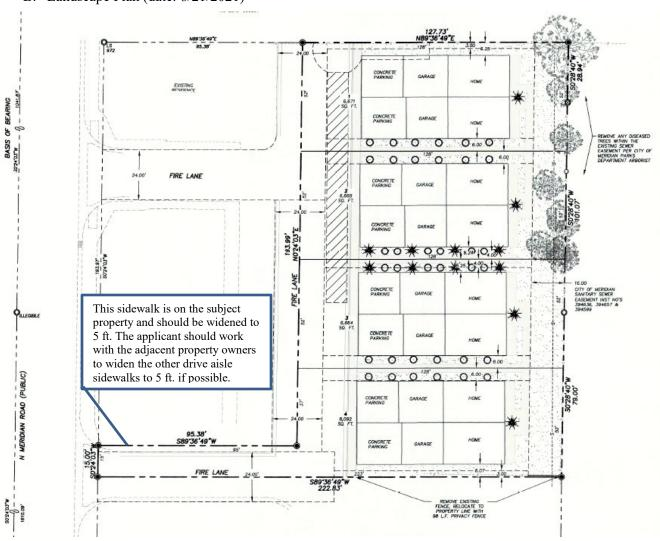
Staff recommends approval of the proposed rezoning from C-C to O-T and short plat with the conditions noted in Section VII of this report.

VII. EXHIBITS

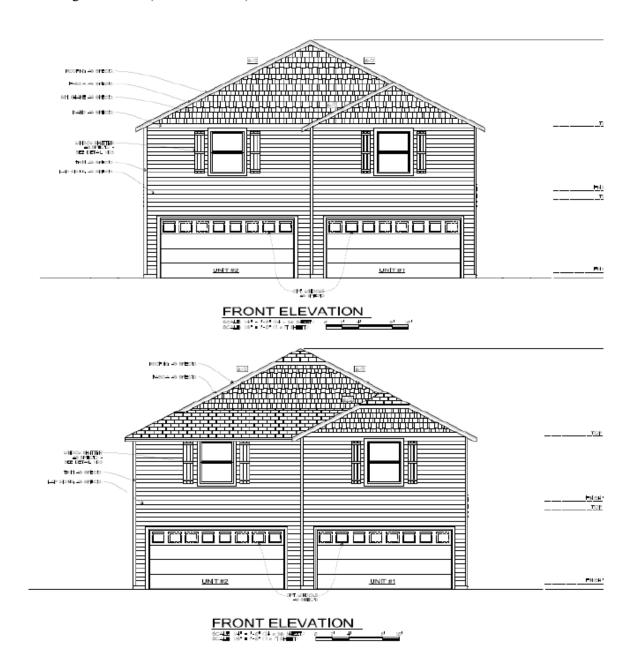
A. Short Plat (date: 6/23/2021)



B. Landscape Plan (date: 6/21/2021)



C. Building Elevations (date: 7/20/2021)



D. Rezoning Legal Description (date: 5/19/2021)



Professional Engineers, Land Surveyors and Planners

924 3rd St. So. Nampa, ID 83651 Ph (208) 454-0256 Fax (208) 467-4130

e-mail: dholzhey@masonandassociates.us

FOR: Long & Joy JOB NO.: MR0121 DATE: May 19, 2021

REZONE

A parcel of land being a portion of Blocks 3 and 4 of the Amended Plat of F.A. Nourse's Third Addition as filed in the office of the Ada County Recorder, Boise, Idaho, in Book 7 of Plats at Page 299 lying in the NW1/4 of Section 7, Township 3 North, Range 1 East, Boise Meridian, Ada County Idaho, more particularly described as follows:

Commencing at northwest corner of Section 7;

Thence S 00° 24' 03" W a distance of 1105.86 feet along the west boundary of the NW1/4 to the **POINT OF BEGINNING**;

Thence N 89° 36' 49" E a distance of 135.38 feet parallel with the north boundary of Block 3;

Thence N 00° 24' 03" E a distance of 193.99 feet parallel with the west boundary Blocks 3 & 4;

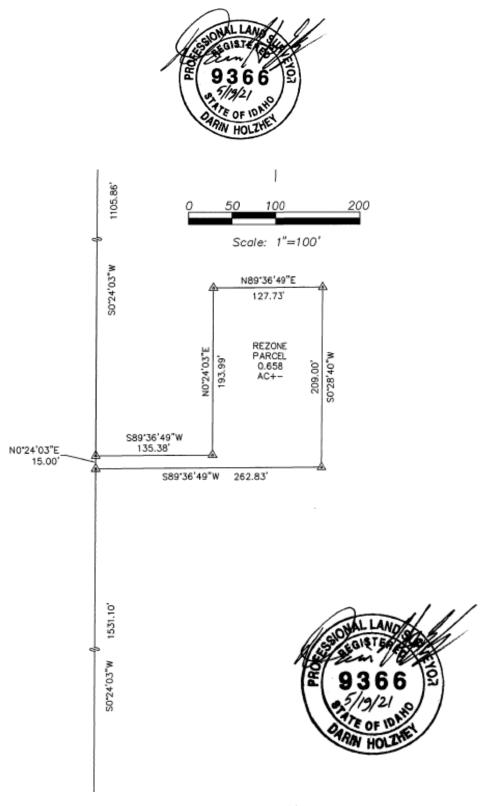
Thence N 89° 36' 49" E a distance of 127.73 feet parallel with the north boundary of Block 3 to a point on the east boundary of the west half of Block 4;

Thence S 00° 28' 40" W a distance of 209.00 feet along the east boundary of the west half of Blocks 3 & 4;

Thence S 89° 36' 49" W a distance of 262.83 feet parallel with the north boundary of Block 3 to a point on the west boundary of the NW1/4;

Thence N 00° 24' 03" E a distance of 15.00 feet along the west boundary of the NW1/4 to the **POINT OF BEGINNING**.

SUBJECT TO: All existing rights of way and easements of record or implied appearing on the above-described parcel of land.



Page 12

VIII. CITY/AGENCY COMMENTS & CONDITIONS

A. PLANNING

Site Specific Conditions:

- 1. Administrative design review is required prior to building permit for all new attached residential structures containing two (2) or more dwelling units. Elevations should include at least two field materials, accent materials, a heavier accent material around the base of the buildings, covered porches, and overhangs matching the rooflines or porches over the garage doors.
- 2. The applicant has two years to obtain City Engineer's signature on the short plat or apply for a time extension in accord with UDC 11-6B-7.
- 3. All off street parking areas and driveways into and through a parking area shall be improved with a compacted gravel base, not less than four (4) inches thick, surfaced with asphaltic pavement, as required per UDC 11-3C-5. All drive aisles shall be a minimum of 25 ft. in width.
- 4. The sidewalk along the north side of the southern driveway shall widened to 5 ft. in width. The applicant should work with adjacent property owners to widen the other sidewalks on both sides of the southern and northern driveways to 5 ft. in width.
- 5. Pedestrian connections between the walkways along the front of the duplexes and drive aisle sidewalks shall be distinguished from the vehicular driving surfaces through the use of pavers, colored or scored concrete, or bricks.
- 6. The short plat prepared by Mason and Associated, dated 6/23/21, shall be revised as following:
 - a) Prior to City Engineer's signature on the plat, the applicant shall provide proof of the relinquishment the Idaho Power Easement.
 - b) Add cross access easement Instr. No 2020-148053 to Note 4.
- 7. Prior to signature of the final plat by the City Engineer, the applicant shall provide a letter from the United States Postal Service stating that the applicant has received approval for the location of mailboxes. Contact the Meridian Postmaster, Sue Prescott, at 887-1620 for more information.
- 8. Staff's failure to cite specific ordinance provisions does not relieve the applicant of responsibility for compliance.
- 9. The applicant shall construct all proposed fencing and/or any fencing required by the UDC, consistent with the standards as set forth in UDC 11-3A-7 and 11-3A-6B, as applicable.
- 10. The development shall comply with all subdivision design and improvement standards as set forth in UDC 11-6C-3, including but not limited to driveways, easements, blocks, street buffers, and mailbox placement.
- 11. The development shall comply with all provisions of the O-T zoning district as set forth in UDC 11-2D-1.

B. PUBLIC WORKS CONDITIONS:

Site Specific Conditions

1. Applicant is proposing an access gate at the southeast corner of the property to access the manhole at the southern boundary. Before Public Works can approve this, a turn radius analysis must be submitted for review to verify equipment can adequately gain access to this manhole. Analysis

- must be complete prior to approval of the construction plans.
- 2. The property owner to the south must provide an access agreement with the understanding that some parking will be lost and that the access must remain open at all times. To achieve this additional signage, striping, etc. may be required. Access agreement must be in place prior to signature of the plat.
- 3. Ensure that sewer service lines do not pass through infiltration trenches.
- 4. A geotechnical report is required to be submitted and reviewed prior to signature of the final plat.

General Conditions

- 1. Sanitary sewer service to this development is available via extension of existing mains adjacent to the development. The applicant shall install mains to and through this subdivision; applicant shall coordinate main size and routing with the Public Works Department, and execute standard forms of easements for any mains that are required to provide service. Minimum cover over sewer mains is three feet, if cover from top of pipe to sub-grade is less than three feet than alternate materials shall be used in conformance of City of Meridian Public Works Departments Standard Specifications.
- 2. Water service to this site is available via extension of existing mains adjacent to the development. The applicant shall be responsible to install water mains to and through this development, coordinate main size and routing with Public Works.
- 3. All improvements related to public life, safety and health shall be completed prior to occupancy of the structures. Where approved by the City Engineer, an owner may post a performance surety for such improvements in order to obtain City Engineer signature on the final plat as set forth in UDC 11-5C-3B.
- 4. Upon installation of the landscaping and prior to inspection by Planning Department staff, the applicant shall provide a written certificate of completion as set forth in UDC 11-3B-14A.
- 5. A letter of credit or cash surety in the amount of 110% will be required for all incomplete fencing, landscaping, amenities, pressurized irrigation, prior to signature on the final plat.
- 6. The City of Meridian requires that the owner post with the City a performance surety in the amount of 125% of the total construction cost for all incomplete sewer, water infrastructure prior to final plat signature. This surety will be verified by a line item cost estimate provided by the owner to the City. The applicant shall be required to enter into a Development Surety Agreement with the City of Meridian. The surety can be posted in the form of an irrevocable letter of credit, cash deposit or bond. Applicant must file an application for surety, which can be found on the Community Development Department website. Please contact Land Development Service for more information at 887-2211.
- 7. The City of Meridian requires that the owner post to the City a warranty surety in the amount of 20% of the total construction cost for all completed sewer, and water infrastructure for a duration of two years. This surety amount will be verified by a line item final cost invoicing provided by the owner to the City. The surety can be posted in the form of an irrevocable letter of credit, cash deposit or bond. Applicant must file an application for surety, which can be found on the Community Development Department website. Please contact Land Development Service for more information at 887-2211.
- 8. In the event that an applicant and/or owner cannot complete non-life, non-safety and non-health improvements, prior to City Engineer signature on the final plat and/or prior to occupancy, a surety agreement may be approved as set forth in UDC 11-5C-3C.

- 9. Applicant shall be required to pay Public Works development plan review, and construction inspection fees, as determined during the plan review process, prior to the issuance of a plan approval letter.
- 10. It shall be the responsibility of the applicant to ensure that all development features comply with the Americans with Disabilities Act and the Fair Housing Act.
- 11. Applicant shall be responsible for application and compliance with any Section 404 Permitting that may be required by the Army Corps of Engineers.
- 12. Developer shall coordinate mailbox locations with the Meridian Post Office.
- 13. All grading of the site shall be performed in conformance with MCC 11-1-4B.
- 14. Compaction test results shall be submitted to the Meridian Building Department for all building pads receiving engineered backfill, where footing would sit atop fill material.
- 15. The engineer shall be required to certify that the street centerline elevations are set a minimum of 3-feet above the highest established peak groundwater elevation. This is to ensure that the bottom elevation of the crawl spaces of homes is at least 1-foot above.
- 16. The applicants design engineer shall be responsible for inspection of all irrigation and/or drainage facility within this project that do not fall under the jurisdiction of an irrigation district or ACHD. The design engineer shall provide certification that the facilities have been installed in accordance with the approved design plans. This certification will be required before a certificate of occupancy is issued for any structures within the project.
- 17. At the completion of the project, the applicant shall be responsible to submit record drawings per the City of Meridian AutoCAD standards. These record drawings must be received and approved prior to the issuance of a certification of occupancy for any structures within the project.
- 18. Street light plan requirements are listed in section 6-7 of the Improvement Standards for Street Lighting (http://www.meridiancity.org/public_works.aspx?id=272). All street lights shall be installed at developer's expense. Final design shall be submitted as part of the development plan set for approval, which must include the location of any existing street lights. The contractor's work and materials shall conform to the ISPWC and the City of Meridian Supplemental Specifications to the ISPWC. Contact the City of Meridian Transportation and Utility Coordinator at 898-5500 for information on the locations of existing street lighting.
- 19. The applicant shall provide easement(s) for all public water/sewer mains outside of public right of way (include all water services and hydrants). The easement widths shall be 20-feet wide for a single utility, or 30-feet wide for two. The easements shall not be dedicated via the plat, but rather dedicated outside the plat process using the City of Meridian's standard forms. The easement shall be graphically depicted on the plat for reference purposes. Submit an executed easement (on the form available from Public Works), a legal description prepared by an Idaho Licensed Professional Land Surveyor, which must include the area of the easement (marked EXHIBIT A) and an 81/2" x 11" map with bearings and distances (marked EXHIBIT B) for review. Both exhibits must be sealed, signed and dated by a Professional Land Surveyor. DO NOT RECORD. Add a note to the plat referencing this document. All easements must be submitted, reviewed, and approved prior to signature of the final plat by the City Engineer.
- 20. Applicant shall be responsible for application and compliance with and NPDES permitting that may be required by the Environmental Protection Agency.
- 21. Any wells that will not continue to be used must be properly abandoned according to Idaho Well Construction Standards Rules administered by the Idaho Department of Water Resources. The Developer's Engineer shall provide a statement addressing whether there are any existing wells in

the development, and if so, how they will continue to be used, or provide record of their abandonment.

- 22. Any existing septic systems within this project shall be removed from service per City Ordinance Section 9-1-4 and 9 4 8. Contact the Central District Health Department for abandonment procedures and inspections.
- 23. The City of Meridian requires that pressurized irrigation systems be supplied by a year-round source of water (MCC 9-1-28.C.1). The applicant should be required to use any existing surface or well water for the primary source. If a surface or well source is not available, a single-point connection to the culinary water system shall be required. If a single-point connection is utilized, the developer will be responsible for the payment of assessments for the common areas prior to development plan approval.
- 24. All irrigation ditches, canals, laterals, or drains, exclusive of natural waterways, intersecting, crossing or laying adjacent and contiguous to the area being subdivided shall be addressed per UDC 11-3A-6. In performing such work, the applicant shall comply with Idaho Code 42-1207 and any other applicable law or regulation.

IX. FINDINGS

A. Rezoning

Required Findings: Upon recommendation from the commission, the council shall make a full investigation and shall, at the public hearing, review the application. In order to grant an annexation and/or rezone, the council shall make the following findings:

1. The map amendment complies with the applicable provisions of the comprehensive plan;

Staff finds the proposed zoning map amendment to rezone the property from the C-C zoning district to the O-T zoning district is consistent with the Comprehensive Plan, if all conditions of approval are met.

2. The map amendment complies with the regulations outlined for the proposed districts, specifically the purpose statement;

Staff finds the proposed zoning map amendment and the request for the development complies with the regulations outlined in the requested O-T zoning district and is consistent with the purpose statement of the requested traditional neighborhood zoning districts in general.

3. The map amendment shall not be materially detrimental to the public health, safety, and welfare;

As this is an infill site surrounded by existing commercial and residential development, Staff finds the proposed zoning map amendment should not be detrimental to the public health, safety and welfare.

4. The map amendment shall not result in an adverse impact upon the delivery of services by any political subdivision providing public services within the city including, but not limited to, school districts; and

Staff finds the proposed zoning map amendment will not result in an adverse impact on the delivery of services by any political subdivision providing public services within the City.

5. The annexation (as applicable) is in the best interest of city.

Subject site is already annexed so Staff finds this finding nonapplicable.

B. Short Plat

In consideration of a short plat, the decision-making body shall make the following findings:

A. The plat is in conformance with the Comprehensive Plan and is consistent with the Unified Development Code;

The Comprehensive Plan designates the future land use of this property as Old Town. This application proposes rezoning from C-C to O-T. The proposed short plat complies with the Comprehensive Plan and is developed in accord with UDC standards.

B. Public services are available or can be made available and are adequate to accommodate the proposed development;

Staff finds that public services are adequate to serve the site.

C. The plat is in conformance with scheduled public improvements in accord with the City's capital improvements program;

Staff finds that the development will not require the expenditure of capital improvement funds. All required utilities are being provided with the development of the property at the developer's expense.

D. There is public financial capability of supporting services for the proposed development;

Staff finds that the development will not require major expenditures for providing supporting services. The developer and/or future lot owner(s) will finance improvements for sewer, water, utilities and pressurized irrigation to serve the project.

E. The development will not be detrimental to the public health, safety or general welfare; and

Staff finds the proposed short plat will not be detrimental to the public health, safety or general welfare.

F. The development preserves significant natural, scenic or historic features.

Staff is not aware of any significant natural, scenic or historic features associated with the development of this site.