STAFF REPORT

COMMUNITY DEVELOPMENT DEPARTMENT



HEARING
DATE:December 16, 2021Legen
▷ ProTO:Planning & Zoning CommissionFROM:Joe Dodson, Associate Planner
208-884-5533

SUBJECT: H-2021-0080 Verona Live/Work – CUP

LOCATION: 3020 & 3042 W. Milano Drive, near the northeast corner of Ten Mile Road and McMillan Road, in the SW 1/4 of the SW 1/4 of Section 26, Township 4N, Range 1W.



I. PROJECT DESCRIPTION

Conditional Use Permit for 16 vertically integrated residential units within four (4) buildings on 1.75 acres in the L-O zoning district.

II. SUMMARY OF REPORT

A. Project Summary

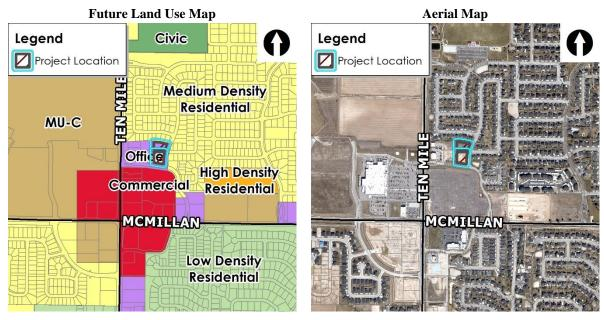
Description	Details	Page
Acreage	1.75 acres	
Future Land Use Designation	Office	
Existing Land Use(s)	Vacant	
Proposed Land Use(s)	Vertically Integrated Residential Project	
Neighborhood meeting date; # of attendees:	September 9, 2021; at least four (4) attendees	
History (previous approvals)	Verona Subdivision (AZ-03-005); Verona Subdivision No. 3 Rezone (RZ-05-006); Verona Subdivision No. 3 FP (FP- 05-046); DA Mod (MI-08-006, DA Inst. #108101152).	

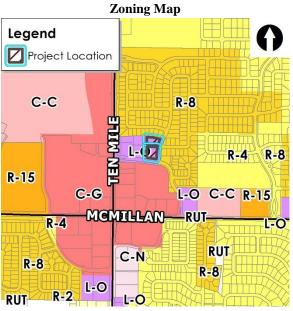
B. Community Metrics

Description	Details	Page
Ada County Highway District		
• Staff report (yes/no)	Not at time of report publication	
Requires ACHD Commission	No	
Action (yes/no)		

Description	Details	Page
Access (Arterial/Collectors/State	One (1) drive aisle access point to N. Cortona Way along	
Hwy/Local)(Existing and Proposed)	the east boundary is proposed through an existing curb cut.	
	This drive aisle is shown to continue west through adjacent	
	sites and connect to an existing commercial drive aisle that	
	has an access point to W. Milano Drive.	
Existing Road Network	Public road network is existing adjacent to site (W. Milano	
-	Drive and N. Cortona Way); drive aisle network for unit	
	access is not existing.	

C. Project Area Maps







Planned Development Map

III. APPLICANT INFORMATION

A. Applicant:

Wendy Shrief, JUB Engineers, Inc. - 250 S. Beechwood Avenue, Suite 201, Boise, ID 83709

B. Owner:

Primeland Investment Group LLC - 1140 S. Allante Avenue, Boise, ID 83709

C. Representative:

Same as Applicant

IV. NOTICING

	Planning & Zoning Posting Date	
Newspaper Notification	11/30/2021	
Radius notification mailed to properties within 300 feet	12/2/2021	
Site Posting Date	12/2/2021	
NextDoor posting	12/6/2021	

V. COMPREHENSIVE PLAN (<u>Comp. Plan</u>)

This property is designated Office on the Future Land Use Map (FLUM) in the Comprehensive Plan.

This designation is meant to provide opportunities for low-impact business areas. These uses would include professional offices, technology and resource centers; ancillary commercial uses may be considered (particularly within research and development centers or technological parks). Sample zoning include L-O.

The property was annexed and zoned in 2003 to the R-8 zoning district. In 2005, a rezone application was approved to change the zoning to the current L-O zoning district. Consistent with this rezone, a final plat was approved for six (6) office lots as part of Verona Subdivision No. 3. In 2008 applications were submitted to allow for the potential of including a church on these lots and was tied to a modified DA (MI-08-006). The DA from 2008 is the relevant agreement for this site but did not have a concept plan for these lots. In lieu of a concept plan, the DA references specific limitations to the allowed commercial area and included a provision that a minimum of three (3) office buildings in this office development. This provision has been satisfied with the existing development of three (3) office buildings. In addition, specific elevations were included as part of the DA that the current proposal generally complies with. Staff notes, despite no Development Agreement Modification being required, the relevant DA contemplates all commercial uses within the subject office lots.

Instead of solely commercial uses, the Applicant proposes to develop the site with 16 vertically integrated residential (UDC 11-4-3-41) units across four (4) buildings on two vacant parcels in the L-O zoning district. Two buildings are proposed on each parcel with each parcel also having off-street parking lots in addition to the two-car garages proposed for each unit. Vertically integrated residential projects incorporate commercial spaces and residential uses within one structure and most often include commercial space on the first floor and residential on the floor or floors above. In this project, the Applicant is proposing a small commercial space at the front of the building on the first floor with the proposed residential portion of the units being both behind and above the commercial space. Therefore, the Applicant is proposing a two-story concept for these vertically

integrated buildings with the vehicular access for each unit proposed to be from the rear via a twocar garage for each unit.

Vertically integrated residential projects are defined as follows in UDC 11-1A-1: **"The use of a multi-story structure for residential and nonresidential uses where the different uses are planned as a unified, complementary whole and functionally integrated to share vehicular and pedestrian access and parking."** This use is a conditional use within the L-O zoning district because they incorporate a residential component within a zoning district primarily intended for office uses. However, code allows for this type of use, as noted, through a conditional process with the assumption that appropriate commercial and residential uses can be located within this district and type of development area when appropriately designed. As part of that analysis, adjacent uses should also be taken into account. To the west of the subject sites sit two vacant L-O parcels; further to the west and abutting Ten Mile Road are two office buildings. Because of common ownership of the land, the Applicant is showing an office building directly to the west on the vacant office lot along the north boundary but this building is not part of the proposal and is shown only for reference.

To the east and north of the subject sites are detached single-family residential that are part of the Verona Subdivision. To the south is approximately 10 acres of C-G zoned property that includes a number of commercial properties under development. The existing use is on the hard corner of McMillan and Ten Mile and is a fuel service station and convenience store. Directly to the south and across W. Milano, the largest commercial parcel has approvals for a 164 unit 55 and older multi-family development. Staff anticipates future residents of that site could utilize some of the future services provided within the commercial spaces of the proposed vertically integrated buildings.

Because the proposed use is adjacent to a mixture of existing and planned uses (residential, office, commercial, etc.), Staff finds it should be an appropriate use in this Office FLUM designation for the reasons noted above. However, Staff does have concerns over the overall viability of the proposed commercial component of these units based on the proposed floor plans and the relatively small area of commercial proposed in each unit. While reviewing this project, Staff recommends Commission determine whether the proposal meets the intent of Vertically Integrated and if the proposed design is desired in the City and in this specific geographic area. Further analysis for the proposed use is below in the Comprehensive Plan policy analysis as well as in Section VII.

The following goals and policies in the Comprehensive Plan are applicable to the proposed development:

• "Plan for an appropriate mix of land uses that ensures connectivity, livability, and economic vitality." (3.06.02)

The proposed use will contribute to the mix of uses in this area and should add to the livability and economic vitality of the community by providing the opportunity for residents to live and work in close proximity to the same physical space.

• "Encourage and support mixed-use areas that provide the benefits of being able to live, shop, dine, play, and work in close proximity, thereby reducing vehicle trips, and enhancing overall livability and sustainability." (3.06.02B)

The subject site is not part of or directly adjacent to a mixed-use area but is adjacent to a number of commercial and residential uses. Therefore, this area can largely function as a mixed-use area and the inclusion of vertically integrated structures, when properly designed, only furthers that element of this area. The proposed use would allow neighborhood serving commercial uses in close proximity to residential neighbors to the

east and north thereby reducing vehicle trips and enhancing livability of the area.

• "Require appropriate building design, and landscaping elements to buffer, screen, beautify, and integrate commercial, multifamily, and parking lots into existing neighborhoods." (5.01.02D)

The proposed vertically integrated residential project is shown with a residential design in order to better blend with the existing neighborhood to the north and east. The Applicant intentionally proposed this building design but Staff finds this design may impede the commercial viability of the commercial spaces for anyone besides the residential tenant. This can work but it is not a guarantee every residential tenant will also want a commercial space. Therefore, with the current design and in these instances, the commercial space may sit empty and never activate the commercial areas as intended with a vertically integrated use. Some of the expected and allowed uses allowed in these structures are as follows: arts, entertainment or recreation facility; artist studio; daycare facility; drinking establishment; education institution; financial institution; healthcare or social assistance; industry, craftsman; laundromat; personal or professional service; restaurant; and retail. With the proposed size of the commercial suites, Staff anticipates a number of these uses would not be viable. Further analysis and recommendations are in subsequent sections below.

• "Locate smaller-scale, neighborhood-serving commercial and office use clusters so they complement and provide convenient access from nearby residential areas, limiting access to arterial roadways and multimodal corridors." (3.07.02B)

As discussed above, the proposed use and design of these buildings should provide for smaller-scale, neighborhood serving commercial and office uses. Staff finds, if properly designed, the proposed use would provide convenient access from adjacent residential areas and capture some vehicle trips that would otherwise utilize the arterial roadways.

• "Avoid the concentration of any one housing type or lot size in any geographical area; provide for diverse housing types throughout the City." (2.01.01G)

The proposed vertically integrated residential project would be a new housing type within this area of the City. In fact, Staff is not aware of this type of use within at least a mile of this property in all directions. The addition of a new housing type in this area helps provide for a diversity in housing for different income levels and housing preferences.

VI. UNIFIED DEVELOPMENT CODE (UDC)

The proposed use, vertically integrated residential project, is listed as a conditional use in the L-O (Limited Office) zoning district per UDC Table <u>11-2B-2</u>. Compliance with the dimensional standards listed in UDC Table <u>11-2B-3</u> for the L-O district is required and are met per the submitted plans except for the drive aisles proposed to access the garages for each unit.

The submitted site plan shows the drive aisles adjacent to the garages as 20 feet wide which does not comply with UDC 11-3C-5 standards for two-way drive aisles. A two-way drive aisle, applicable throughout the site, requires a minimum width of 25 feet. The Applicant should revise the plans to show compliance with this standard at the time of Certificate of Zoning Compliance (CZC) submittal.

VII. STAFF ANALYSIS

As discussed above in Section V, the proposed vertically integrated residential project is considered an appropriate use and meets the development guidelines listed for the Office designation if properly designed.

Staff has noted concerns with the proposed floor plan and elevations of the building in regards to the use and long-term viability of the commercial component to this project. According to the Applicant, the commercial spaces of the units will be leased with the residential units therefore, removing the potential of a non-resident utilizing the commercial suite and somewhat minimizing some of the concerns of the long-term viability of the space. In consideration of this information, it is logical the Applicant would propose a relatively small commercial space for each unit (approximately 165 square feet). The submitted conceptual floor plans would indicate the commercial suite in each unit being equal to a home office instead of a standalone commercial space—this design is not specifically prohibited or discussed in the specific use standards for this use or its definition.

However, the proposed unit design is what creates concern and Staff finds it does not fully meet the noted definition of Vertically Integrated as currently proposed. The submitted floor plan shows a relatively small commercial suite that has minimal storage space for inventory, no separate room for meetings, and no outdoor patio space to help activate the commercial frontage. Staff is concerned this small space could be rented out as a separate residential unit without the City being the wiser OR would become an office for the residence and not serve the nearby neighborhood as intended with the commercial spaces in each unit will likely not support many of the allowed uses noted in the specific use standards for this use. This furthers Staff's concern that these units may become standalone residential, which is not an allowed use in the L-O zoning district.

In addition to the units facing the adjacent public streets, the Applicant is proposing two units to the interior of the site that has even less visibility and presents more challenges to having a viable commercial component. Because of the location of this building, Staff is recommending these units are removed in lieu of additional parking and some open space for future residents and commercial patrons. An inclusion of open space for this development presents a more livable project and allows further opportunity for a shared space between the commercial and residential components of the project.

Staff is aware the subject project is not proposed in an urban environment and a vertically integrated project more consistent with downtown Meridian would not fit with the existing neighborhood character. Commission should determine if the proposed vertically integrated project, despite meeting minimum code requirements, meets the intent of the proposed use.

In order to help with some of the concerns noted, Staff is recommending the following revisions to the plans: 1) expand the commercial area of the units to potentially encompass the entire first level; 2) remove the first exterior door to help delineate the commercial and residential areas of the units by creating two exterior facing doors; one for the residential, and one for the commercial suite; and 3) remove the two (2) units that frame the hard corner of W. Milano Drive and N. Cortona Way to incorporate a shared plaza space similar to what exists in the commercial area on the south side of McMillan in Bridgetower Crossing. With the addition of outdoor patio space/shared patio space the commercial component of this development would help activate some of the commercial spaces. Additional and more specific recommendations can be found under the elevation analysis below and in the conditions of approval in Section X.A.

The proposed use is subject to the following Specific Use Standards ($UDC \ \underline{11-4-3-41}$) – Vertically Integrated Residential Project: (*Staff analysis in italics*)

- A. A vertically integrated residential project shall be a structure that contains at least two (2) stories. *Submitted plans show compliance by proposing two-story units*.
- B. A minimum of twenty-five (25) percent of the gross floor area of a vertically integrated project shall be residential dwelling units, including outdoor patio space on the same floor as a residential unit. Submitted plans show compliance with this standard by proposing vastly more residential floor area than commercial. In addition, the conceptual floor plans depict private patios on the first floor of each unit complying with the second portion of this standard.
- C. The minimum building footprint for a detached vertically integrated residential project shall be two thousand four hundred (2,400) square feet. *The smallest of the four (4) buildings is proposed as approximately 3,600 square feet. Therefore, all of the proposed buildings comply with this standard.*
- D. The allowed nonresidential uses in a vertically integrated project include: arts, entertainment or recreation facility; artist studio; civic, social or fraternal organizations; daycare facility; drinking establishment; education institution; financial institution; healthcare or social assistance; industry, craftsman; laundromat; nursing or residential care facility; personal or professional service; public or quasi-public use; restaurant; retail; or other uses that may be considered through the conditional use permit process. *Noted and the Applicant shall comply with this specific use standard. As noted above, the proposed floor plans depict approximately 165 sq. ft. of commercial space, Staff has concerns that the proposed commercial space may not be large enough to accommodate many of the allowed uses noted above.*
- E. None of the required parking shall be located in the front of the structure. According to the submitted plans, the required parking for each residential unit and the commercial spaces is located behind or adjacent to the structures. Staff finds the proposed design complies with this standard.

Access (UDC <u>11-3A-3</u>):

One (1) driveway access is depicted on the overall site plan and connects to N. Cortona Way along the east boundary of the site – the only direct access to a public street for the project. The submitted plans also show the main drive aisle that bisects the project and lies across the shared property line to continue west to connect to an existing drive aisle utilized for the two office buildings along Ten Mile – this drive aisle connects to W. Milano Drive approximately 190 feet west of the subject sites. The additional office building shown on the submitted site plan is not part of this project and would likely only require administrative applications in order to be constructed.

The site plan shows multiple drive aisles off of the main east-west drive aisle for access to the proposed vertically integrated units and the two-car garages. Staff anticipates the two access points shown on the site plans would be needed for safest and most efficient flow of traffic for this proposed project despite the future office building to the west not being a part of this project. Because of this, Staff is recommending a condition of approval to construct the northern portion of this drive aisle with this project to ensure adequate traffic flow for the site regardless of the timing of development of the office site shown west of the subject sites.

Staff does not have concern with the proposed access for the project with Staff's recommended timing of the east-west drive aisle construction and previous mentioned recommended condition to widen the drive aisles to meet code requirements.

Parking (*UDC* <u>11-3C</u>):

UDC Table 11-3C-6 requires the following off-street parking spaces for the proposed use of vertically integrated residential project: one (1) space per residential unit and the standard parking ratio for

nonresidential uses (1 space per 500 square feet of gross floor area). Based on 16 residential units, a minimum of 16 spaces should be provided. As noted, each unit is proposed with a two-car garage that exceeds our dimensional standards and therefore exceeds code requirements. Each commercial space is less than 500 square feet requiring one additional space per unit—according to the submitted plans, 20 additional parking spaces are proposed on the subject site. Based on the submitted plans, the proposed parking exceeds UDC requirements and Staff has no concern with the parking proposed for the site.

Sidewalks (UDC <u>11-3A-17</u>):

There are existing 5-foot wide attached sidewalks along the adjacent public streets, W. Milano Drive and N. Cortona Way and meets UDC standards for these areas. Any damaged curb, gutter or sidewalk is required to be replaced if damaged during construction.

The submitted plans do not show any additional sidewalk connections from the front of the buildings to the existing sidewalks, as required in UDC 11-3A-19. Staff finds this to be a missed opportunity to activate the building frontage with the adjacent streets for the commercial suites. Therefore, consistent with Staff's additional recommendations to add a separate commercial door on the front façade of each unit, Staff is recommending additional 5-foot wide sidewalks are constructed from the front of the units facing public streets (14 of the 16 units). Because of the overall design of the units abutting each other in a mirrored format, Staff is acceptable to shared connections to the attached sidewalks so long as each unit entrance has a sidewalk connection to the shared connection. Please see exhibit below for an example:



Landscaping (UDC <u>11-3B</u>):

A 10-foot wide street buffer is required to be provided along N. Cortona Way to the east, a local street, and a 20-foot wide street buffer is required along W. Milano Drive, a collector street, landscaped per the standards listed in UDC $\underline{11-3B-7C}$. Parking lot landscaping is required per the

standards listed in UDC <u>11-3B-8C</u>. A 20-foot landscape use buffer to the existing single-family residential to the north is also required.

All required street buffers are existing and comply with code requirements. The submitted landscape plan depicts the required 20-foot wide use buffer along the north property boundary but does not show the required number of trees. According to the aerial imagery, there appears to be existing and mature trees in this buffer but this is not depicted on the plans. The existing landscape conditions should be added to the plans with the future CZC submittal.

The required parking lot landscaping appears to be compliance with UDC requirements except for the area adjacent to the parking lot along the west boundary on the south parcel. D. This should also be revised with the future CZC submittal.

Fencing (*UDC* <u>11-3A-7</u>):

According to the submitted landscape plan, it is unclear if any fencing is proposed with this project. Code does not require perimeter fencing but there is existing fencing along the north property boundary that belongs to those homes within the Verona Subdivision. If any additional fencing is proposed in the future, a detail of the proposed fencing should be included on the landscape plans with the CZC application that demonstrates compliance with the standards in UDC 11-3A-7.

Building Elevations:

The conceptual building elevations submitted with the application depict two-story units with two-car garages that are attached via internal breezeways. Overall, the elevations depict farmhouse style architecture with the addition of lighter stone accents and larger windows along the first floor commercial façade. Administrative Design Review was not submitted concurrently with this application so one will be required with the future CZC submittal. Furthermore, Staff will analyze the proposed elevations for compliance with the Architectural Standards Manual (ASM) at the time of Design Review submittal.

Upon initial review of the conceptual elevations, they appear to meet the required standards of the ASM. However, as stated throughout this report, Staff has concerns with how the commercial suite is delineated from the residential portion of the building. Staff finds the proposed building façade where the main entrance is located makes it difficult to determine where the residential and commercial lay. In the last pre-application meeting, Staff discussed this issue with the Applicant and requested they look into providing different treatment to the first floor façade in question in order to more clearly delineate the commercial and residential uses of the building in order to help activate the commercial component.

In the spirit of this request and consistent with Staff's other recommended revisions to the building design, Staff is also proposing the future Design Review elevations to include a more traditional commercial storefront for each commercial space by providing more window area, if possible, a different field material on the first floor façades overall, and to include the dedicated commercial entry door noted on the front facing façade, as recommended in previous sections of this report. With these revisions, Staff believes not only the elevations are improved but the overall project is also improved by providing a better avenue to activate the commercial aspect of the proposed project.

Certificate of Zoning Compliance (UDC <u>11-5B-1</u>):

A Certificate of Zoning Compliance (CZC) is required to be submitted for the proposed use prior to submittal of a building permit application to ensure compliance with UDC standards and the conditions listed in Section X.

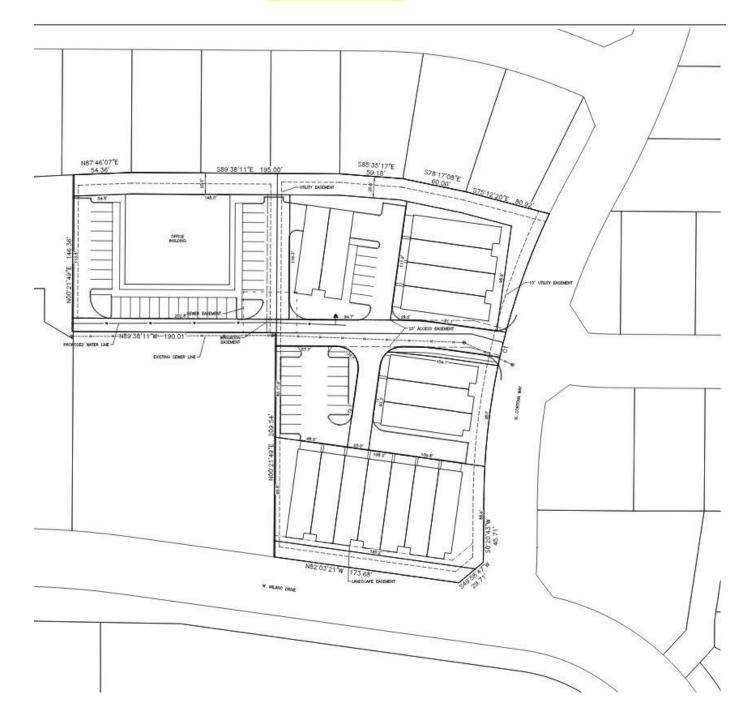
VIII. DECISION

A. Staff:

Staff recommends approval of the proposed conditional use permit with the conditions in Section X per the Findings in Section XI.

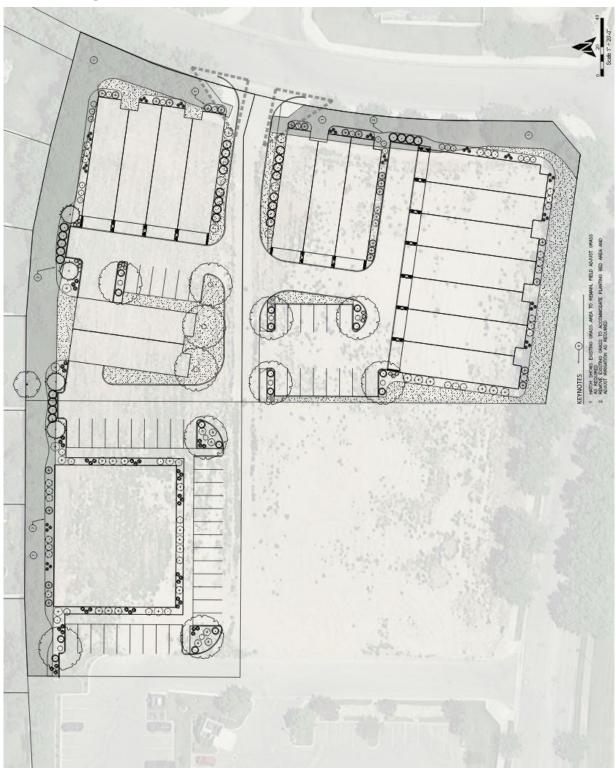
IX. EXHIBITS

A. Site Plan (date: 10/6/2021) (NOT APPROVED)

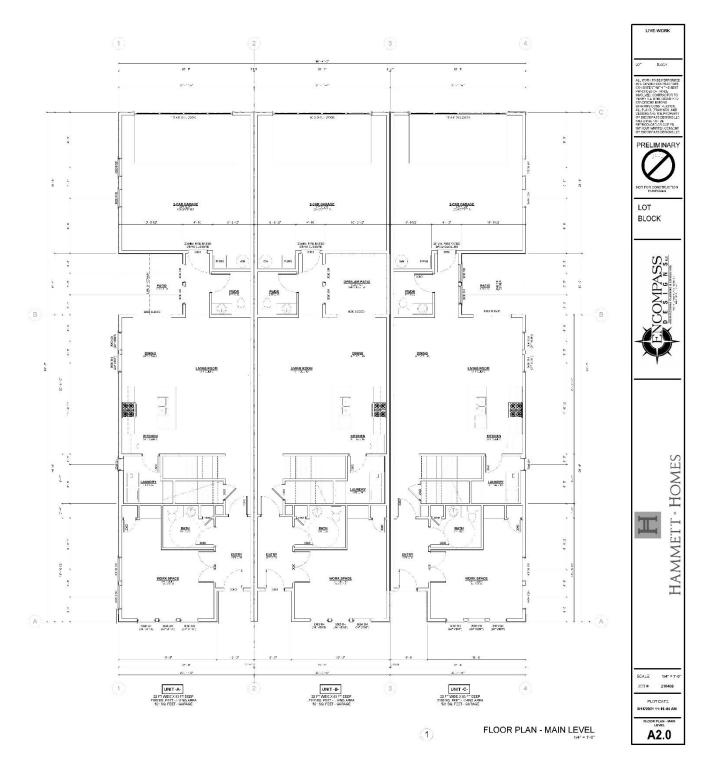


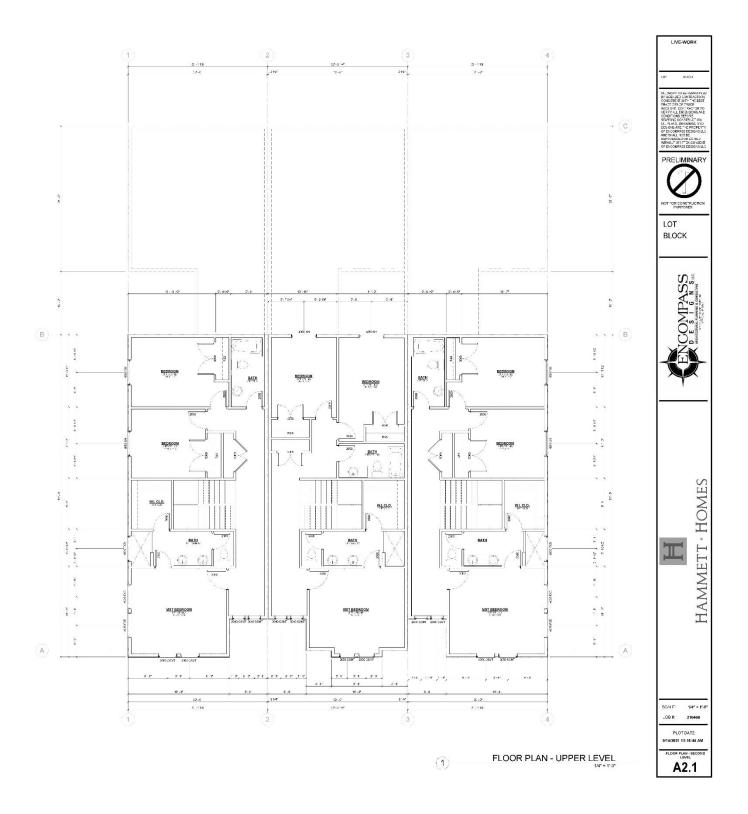


B. Landscape Plan (date: 9/30/2020)



C. Conceptual Floor Plan





D. Conceptual Elevations (NOT APPROVED)







X. CITY/AGENCY COMMENTS & CONDITIONS

A. Planning

- 1. The Applicant shall comply with the approved site plan, landscape plan, and generally comply with the conceptual building elevations approved in this report as depicted in Section IX and revised per Section X.A.
- 2. The Applicant shall comply with the specific use standards listed in UDC 11-4-3-41 for the proposed Vertically Integrated Residential Project.
- 3. Hours of operation for any future commercial in the commercial suites shall be limited to 6:00 AM to 10:00PM, per UDC 11-2B-3B for the L-O zoning district when it abuts a residential use or district.
- 4. Prior to building permit submittal, the Applicant shall obtain Certificate of Zoning Compliance (CZC) and Administrative Design Review (DES) approval from the Planning Department.
- 5. The site plan(s) shall be revised as follows prior to the Planning and Zoning Commission hearing:
 - a. All drive aisles shall be a minimum of 25 feet wide, per UDC 11-3C-5 standards.
 - b. For the facades facing W. Milano Drive and N. Cortona Way, depict additional 5-foot wide sidewalks connecting from these building entrances to the existing sidewalks along the public streets.
 - c. Remove the two units framing the corner of W. Milano Drive and N. Cortona and add a shared plaza space with outdoor seating and shade structures.
 - d. Remove the two units not along the adjacent streets in lieu of additional parking and some usable common open space for the development.
- 6. The landscape plan(s) submitted with the Certificate of Zoning Compliance application shall depict the following revisions:
 - a. Depict all existing landscaping on the subject sites to ensure compliance with UDC standards.
 - b. Depict at least 5 feet of landscaping and the required number of trees along the west project boundary and adjacent to the proposed parking lot on the south parcel (3042 W. Milano Drive).
 - c. Depict the additional 5-foot wide sidewalks as noted above.
 - d. Depict the shared plaza as noted above with appropriate landscaping elements.
- 7. The conceptual building elevations and renderings shall be revised as follows prior to the Planning and Zoning Commission hearing:
 - a. The first floor façade facing and visible from the adjacent public streets (W. Milano Drive and N. Cortona Way) shall depict a different field material and color than the second floor façade.
 - b. The first floor façade facing adjacent public streets shall depict a dedicated commercial entry door made of glass to help delineate the commercial suite of the project—this does not mean the overall size of the window front shown on the conceptual elevations should be reduced.

- 8. Prior to the Planning and Zoning Commission hearing, the conceptual floor plans shall be revised as follows:
 - a. Expand the commercial areas of at least some of the units to help the viability of the commercial component of this project.
 - b. Remove the first exterior door to help delineate the commercial and residential areas of the units by creating two exterior facing doors; one for the residential, and one for the commercial suite.
- 9. The east-west drive aisle depicted on the site plan(s) that connects from N. Cortona Way, to the existing north-south drive aisle on parcels R9010670065 & R9010670015 shall be constructed with the first phase of this project to ensure adequate traffic flow for the site.
- 10. Protect the existing landscaping on the site during construction, per UDC 11-3B-10.
- 11. The conditional use approval shall become null and void unless otherwise approved by the City if the applicant fails to 1) commence the use, satisfy the requirements, acquire building permits and commence construction within two years as set forth in UDC 11-5B-6F.1; or 2) obtain approval of a time extension as set forth in UDC 11-5B-6F.4.
- B. Ada County Highway District (ACHD)

No staff report has been submitted at this time.

A Traffic Impact Study (TIS) was not required for this project.

C. West Ada School District (WASD)

<u>https://weblink.meridiancity.org/WebLink/DocView.aspx?id=244897&dbid=0&repo=MeridianC</u> <u>ity</u>

D. Department of Environmental Quality (DEQ)

https://weblink.meridiancity.org/WebLink/DocView.aspx?id=244941&dbid=0&repo=MeridianC ity

XI. FINDINGS

A. Conditional Use Permit

The Commission shall base its determination on the conditional use permit request upon the following:

1. That the site is large enough to accommodate the proposed use and meet all the dimensional and development regulations in the district in which the use is located.

With Staff's recommended revisions, the site meets all the dimensional and development regulations of the L-O zoning district and the proposed use of Vertically Integrated Residential Project. Therefore, Staff finds the site is large enough to accommodate the proposed use.

2. That the proposed use will be harmonious with the Meridian comprehensive plan and in accord with the requirements of this title.

Staff finds the proposed use will be harmonious with the Comprehensive Plan per the analysis and applicable policies noted in Section V of this report.

3. That the design, construction, operation and maintenance will be compatible with other uses in the general neighborhood and with the existing or intended character of the general vicinity and that such use will not adversely change the essential character of the same area.

Staff finds the design, construction, operation, and maintenance of the proposed use with the conditions imposed, should be compatible with other uses in the general vicinity and shouldn't adversely change the character of the area.

4. That the proposed use, if it complies with all conditions of the approval imposed, will not adversely affect other property in the vicinity.

If the proposed use complies with the conditions of approval in Section X as required, Staff finds the proposed use should not adversely affect other properties in the vicinity.

5. That the proposed use will be served adequately by essential public facilities and services such as highways, streets, schools, parks, police and fire protection, drainage structures, refuse disposal, water, and sewer.

Staff finds the proposed use will be serviced adequately by all of the essential public facilities and services listed.

6. That the proposed use will not create excessive additional costs for public facilities and services and will not be detrimental to the economic welfare of the community.

Staff finds the proposed use should not create any additional costs for public facilities and services and will not be detrimental to the economic welfare of the community.

7. That the proposed use will not involve activities or processes, materials, equipment and conditions of operation that will be detrimental to any persons, property or the general welfare by reason of excessive production of traffic, noise, smoke, fumes, glare or odors.

Staff finds the proposed use should not involve activities that would be detrimental to any persons, property or the general welfare.

8. That the proposed use will not result in the destruction, loss or damage of a natural, scenic or historic feature considered to be of major importance. (Ord. 05-1170, 8-30-2005, eff. 9-15-2005)

The proposed use will not result in the destruction, loss or damage of a natural, scenic or historic feature considered to be of major importance.