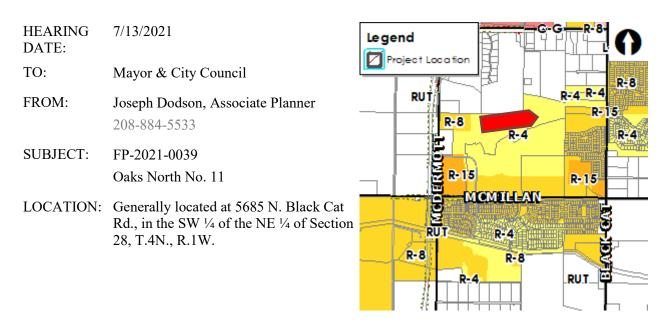
STAFF REPORT







I. PROJECT DESCRIPTION

Request for Final Plat consisting of 30 single-family residential building lots and 5 common lots on 9.99 acres of land in the R-4 zoning district, by Toll Southwest, LLC.

II. APPLICANT INFORMATION

A. Applicant/Owner:

Toll Southwest, LLC - 3101 W. Sheryl Drive, Suite 100, Meridian, ID 83642

B. Representative:

Sabrina Durtschi, Toll Brothers - 3103 W. Sheryl Drive, Meridian, ID 83642

III. STAFF ANALYSIS

Staff has reviewed the proposed final plat for substantial compliance with the preliminary plat as required by UDC 11-6B-3C.2. This is the eleventh phase of development of the Oaks North Subdivision. The submitted final plat shows two (2) less buildable lots than were approved in the preliminary plat for this phase of development; the same amount of open space is proposed as were approved in the preliminary plat. Staff finds the proposed final plat is in substantial compliance with the approved preliminary plat as required.

Note: Following Phase 10 and 11, the Applicant has five (5) fewer building lots than approved with the preliminary plat based on all final plat approvals. The Applicant may make up these lots in later phases per code allowances.

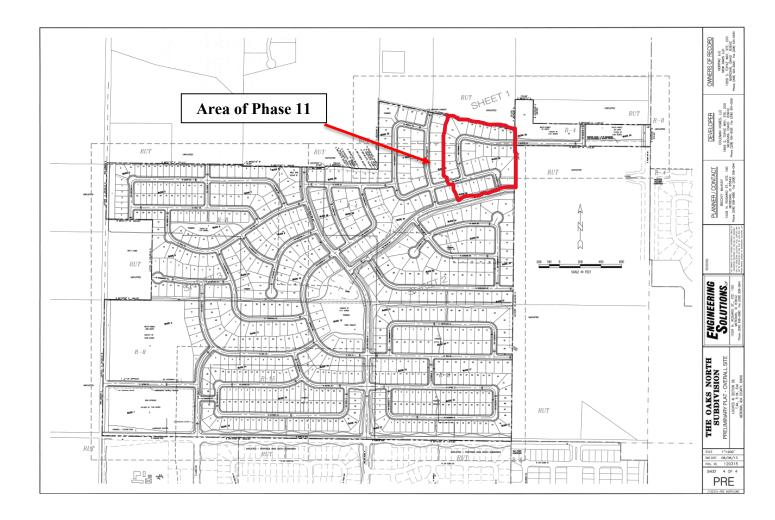
IV. DECISION

A. Staff:

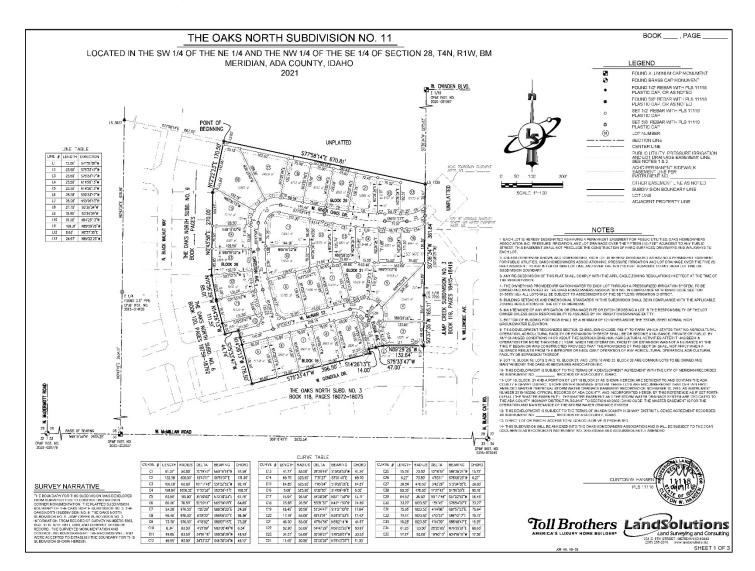
Staff recommends approval of the proposed final plat with the conditions of approval in Section VI of this report.

V. EXHIBITS

A. Preliminary Plat (date: 8/6/2013)




B. Final Plat (date: 6/9/2021)



THE OAKS NORTH SUBDIVISION NO. 11

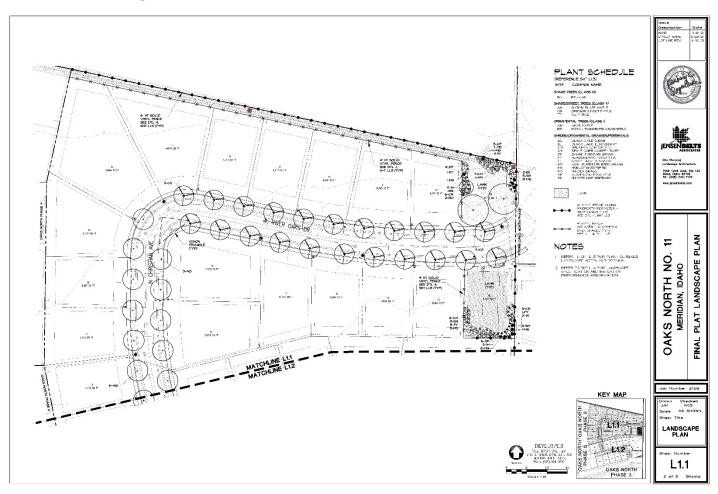
BOOK _____, PAGE _____

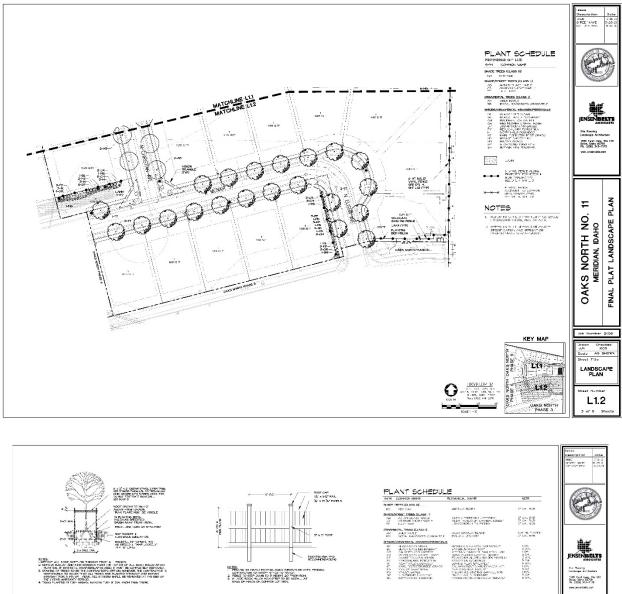


THE OAKS NORTH SUBDIVISION NO. 11	
HEALTH CERTIFICATE	CERTIFICATE OF THE COUNTY SURVEYOR
SHIRVIN YESTINGT ONB AS INCLURED BY ICH O COOCH THUE NU, OR ANTER 15, UNKE BELS SAMPTED ACCINION TO THE LITTERT OF BRIAN DALLE WITH THE COUNT VECTORED OF A PARTY LISTICATION TO THE DATA OF A DATA ACCINION TO SEE CHAOLOGE, BY THE SAMPELOR A CERT IF CATE OF UDATA ON A	UT IC LICENSINGER PROTESSIONAL LARD SUPPORT OR ADA COLARY, BANKIN I CAREV COTTAY YI KY I NAR-OHDOOD YIS YI A CAREWOOD HALT I COMPLIANT WITH HALTA F DA DAROCO DHA ATAS (1) MAREWOOD ANY A
	A 1A COUNTY SURVEYOR
CENTRAL TECHNOLOGIE FAILTH, FEB. DATE	
	CERTIFICATE OF THE COUNTY TREASURER
APPROVAL OF CITY COUNCIL	LITHE INDERSIGNED, COLOR "LITERA REPORTAND, COR THE COLUMY OF ADA, STARE OF TAR-O, FRE-THE ROLD ROLD TO STOLE, SO 1500, COLOR REPORTED TO THE AT ALL TO REPORT AND OR DOLLARDOW COLUMP RESPECTIVE DOLLARD TO ALL TO REPORT OLICIDE OF THE SOLUTION OF AND OR DOLLARDOW THE ORDER DOLLARD AND AND THE APPLICIT HEREY (20) DAVID ON THE DOLLARDOW TO ALL DOLLARDOW THE DOLLARDOW TO ALL
(HE DROPHS GINC 5 YO DREVENADE HS IN OF YOUR ASSOCIATIV DAVE DOED HAVE GRITEY 140 AT A REAL AVERAGE RESO THE DEVICE HSUD OVEROVER	247F 000/11Y TR2AU/ICR
CITY OLDIN	
	CERTIFICATE OF COUNTY RECORDER
	STATE OF ICAHO SS INSTELMENT NO
	HEREBY CERTIFY THAT THE INSTRUMENT WAS FILED FOR RECORD AT THE REQUEST OF A VID BOLUTIONS, P.O., AT MONUTER PARTCOLOCKMID.
APPROVAL OF THE CITY ENGINEER	A VIC KOLUTIONS, P.O., AT MINUTHIS PAST CROLCOK HI ON. T. IIS DAY OF 20 IN DOOK OF PLATS AT PAGES
LTHE LADERSIGNED CITY PROVEES IN AND FOR THE CITY OF VERICIAL ACADCUNITY ID/HOL HEFERY	
APPROVE THE BIT A	D=901Y = % GEHS G FEG3R 3FE
OF EXONEER - MERICINA INHO	
APPROVAL OF ADA COUNTY HIGHWAY DISTRICT	CLINTON WI AAREN 1
THE FOREOD HER LAT HARE ADDITIED AND AFFRICIED BY THE EXAMPLEF ADA COUNTY HICHWAY DISTRICT CONVERSIONETED NET HE DAY OF, 20	LINGS AND A THE STATE
PRESIDENT, ADA GOUNTY HIGHWAY DISTRICT	Toll Brothers Langs
	204 E. 07H 37NE 204 20 - 204

- Page 4 -

C. Landscape Plans (date: 6/10/2021)





IREE PLAN NO/S AKING VINYL PRIVACY FENCE LARS
 LARS
BOT TO BOALE FINAL PLAT LANDSCAPE PLAN Ŧ - JUCH AS SPECIFIED. BIODELANNY - ROM STEP 3 OAKS NORTH NO. MERIDIAN, IDAHO LANDSCAPE CALCULATIONS NOTES THE MACK HALAN, TOT IN OF MALL, KEEP STOND LINE SAME AS VURSERY. All D. ANTRO ARCANO (ALL HE DISTALLED HE IN ADDRESSION ATL OTH DE POSIDIAE BIETRE DE SUE DE LE ANTRO DE LE ANTRO DE LA DOCATE DE LA LORIZA DE LA DIST HERRIE DE LE LA LEMER ANTRO DE MERIO DE LA DISTALISTICA DE MERIO MEDICA DE MERIO DE LE LA LEMER ANTRO DE MERIO DE LA DISTALISTICA DE MERIO MEDICA DE MERIO DE LE LA LEMER ANTRO DE MERIO DE LA DISTALISTICA DE MERIO MEDICA DE MERIO DE LE LA LEMER ANTRO DE MERIO DE LA DISTALISTICA DE MERIO MERIO DE LA LEMER ANTRO DE MERIO DE LA DISTALISTICA DE MERIO MERIO DE LA LEMER ANTRO DE MERIO DE LA DISTALISTICA DE MERIO MERIO DE LA LEMER ANTRO DE MERIO DE LA DISTALISTICA DE MERIO MERIO DE LA LEMER ANTRO DE MERIO DE LA DISTALISTICA DE MERIO MERIO DE LA LEMER ANTRO DE MERIO DE MERIO DE LA DISTALISTICA DE MERIO DE MERIO MERIO DE LA LEMER ANTRO DE MERIO DESEMBRE DE MERIO DE MER Location -weakatede ar in weak - 20x35 th / 10205 i NERUMED PROVIDED Hert Luter "Ans As shace he PLANTING SOL AS FOR SPECE A construction of the service of the State Construction (State Construction) (St NAMERICA ST 425 JERNAL LUTE TUTAS FITT OF PARK STRIP SOLUTE 2 32 DRIVEN FROM 2:50 -NOTE: DIS HOLE INICE THIS /E OF ROOTBALL. TAL IN THE INCOME IN THE TREES SHALL NOT THE REALTS WHEN THE ISSN TAX ZONG OF ALL SCHEME TRANSITIES, STRUCTURES, STRUMULE HAS IMPERATE RESERVANCES FOR TAXEN AND ALL CAN ANTIAL DRIVEN STRUME FOR CONTRACTOR SAME RESERVANCES FOR TAXEN AND ALL CAN ANTIAL DRIVEN STRUME. 4" 10Hrs 50 Tells RESPONDENCES STREET, 1946 - 27733 - 271 (R228 RESURC) Lio Learner MML, Perdude telli dei Valde, MAN, MAL, PERdeda (MAL, N. 2024) Erectator Research SPE SRE DO CHER THE AREA INVESTMENT ALL DECONTERT AND ROOM TRANSMED DRESS, AN INCOMENDATION PARTINE, THE ORDER VARIANT AND AND ADDRESS INFORMATION CONTENT AND RESERVATION DRESS IN NATIONAL CARDER VARIANT, PERDUS INFORMS, THE ADDRESS VARIANT AND RESERVATION DRESS IN NATIONAL CARDER VARIANT, PERDUS INFORMS, THE ADDRESS VARIANT AND RESERVATION DRESS IN NATIONAL CARDER VARIANT, PERDUS INFORMS, THE ADDRESS VARIANT AND RESERVATION DRESS IN NATIONAL CARDER VARIANT, PERDUS INFORMATION FROM RESERVATION DRESS IN NATIONAL CARDER VARIANT, PERDUS INFORMATION FROM RESERVATION DRESS IN NATIONAL CARDER VARIANT, PERDUS INFORMATION FROM RESERVATION DRESS INFORMATION CONTENTION FROM RESERVATION FROM RESERVATION FROM RESERVATION DRESS INFORMATION FROM RESERVATION FROM RESERVATION FROM RESERVATION FROM RESERVATION DRESS INFORMATION FROM RESERVATION FROM RESERVATION FROM RESERVATION FROM RESERVATION FROM RESERVATION FROM RESERVATION RESERVATION FROM RESERVATION FROM RESERVATION FROM RESERVATION FROM RESERVATION FROM RESERVATION FROM RESERVATION RESERVATION FROM RESE TAL NUMBER OF TREES LANDWARE AND TENDS IN RECURLETS IN THIS (2010) AN ATM OR GRAPTS TO IN COURT TWO DATES STREET ON DATABASE IN THE LOCATION AND THE ALTINGS TO ACCOMPANY OF EVENTS THE STREET AND THE TANKED AND TO ANTER ALTINGS TO ACCOMPANY OF THE EVENTS THE STREET AND THE TANKED AND TO ANTER ALTINGS OF COORDENCE FULLY 4. ET 10 P AR MATERA, ANALAN EN ENANTRE AND AN ARE NOT TO SEPTEMENT OF ANIAR SERVICE, BOLAN AND AND BREAKLY OF IN REPORT PROVIDED ALL, AN EXCLUDING AN LONG MATAN' DON'T DO TAL, AT HAT INC. ALL MEDIA RADIES IN ALL AND RETAIL AND REACT 1994 HTTP: HERE ARE NO DARING TREES OF DITE NO MITIGATION SIRES, RED. Drown Oheoxed JIN KOS Scole AS SHOWN Sheet Itoe (3) PLANTER OUT BED EDGE LANDSCAPE DETAILS DEVELOPER Internet in Page 100, 100, 100 Page 100, 100 Pa L1.3 of 5 Sh

VI. CITY/AGENCY COMMENTS & CONDITIONS

A. Planning Division

Site Specific Conditions:

- 1. Applicant shall comply with all previous conditions of approval associated with this development (AZ-13-008, RZ-13-015, DA Inst. No. 114030972; PP-13-014).
- The applicant shall obtain the City Engineer's signature on the final plat within two (2) years of the City Engineer's signature on the previous phase final plat, in accord with UDC 11-6B-7 in order for the preliminary plat to remain valid or a time extension may be requested.
- 3. Prior to submittal for the City Engineer's signature, have the Certificate of Owners and the accompanying acknowledgement signed and notarized.
- 4. The final plat shown in Section V.B prepared by Land Solutions, stamped on 06/09/21 by Clinton W. Hansen, is approved with the following revisions:
 - a. Note #10: Include recorded instrument number.
 - b. Note #12: Include recorded instrument number.
 - c. Add the appropriate Book and Pages for the noted Oaks North Subd. No. 9.
 - d. Add a note stating the plat is subject to the provisions contained within the applicable Development Agreement.
- 5. The landscape plan shown in Section V.C prepared by Jensen Belts Associates, dated 05/18/21, is approved as submitted.
- 6. Future homes constructed in this phase shall comply with the elevations included in the development agreement (Oaks North and South Subdivision Inst. No. 114030972) with materials and architectural features to be the same or higher quality as shown in the elevations.
- 7. Prior to the issuance of any new building permit, the property shall be subdivided in accordance with the UDC.
- 8. Prior to signature of the final plat by the City Engineer, the applicant shall provide a letter from the United States Postal Service stating that the applicant has received approval for the location of mailboxes. Contact the Meridian Postmaster, Sue Prescott, at 887-1620 for more information.
- 9. Staff's failure to cite specific ordinance provisions or conditions from the preliminary plat and/or development agreement does not relieve the Applicant of responsibility for compliance.

B. Public Works

Site Specific Conditions:

1. The sewer main at the eastern boundary of the site should end in a manhole with a minimum slope at the end run of 0.60%.

General Conditions:

1. Sanitary sewer service to this development is available via extension of existing mains adjacent to the development. The applicant shall install mains to and through this subdivision; applicant shall coordinate main size and routing with the Public Works Department, and execute standard forms of easements for any mains that are required to provide service. Minimum cover over sewer mains is three feet, if cover from top of pipe to sub-grade is less than three feet than alternate materials shall be used in conformance of City of Meridian Public Works Departments

Standard Specifications.

- 2. Water service to this site is available via extension of existing mains adjacent to the development. The applicant shall be responsible to install water mains to and through this development, coordinate main size and routing with Public Works.
- 3. All improvements related to public life, safety and health shall be completed prior to occupancy of the structures. Where approved by the City Engineer, an owner may post a performance surety for such improvements in order to obtain City Engineer signature on the final plat as set forth in UDC 11-5C-3B.
- 4. Upon installation of the landscaping and prior to inspection by Planning Department staff, the applicant shall provide a written certificate of completion as set forth in UDC 11-3B-14A.
- 5. A letter of credit or cash surety in the amount of 110% will be required for all incomplete fencing, landscaping, amenities, pressurized irrigation, prior to signature on the final plat.
- 6. The City of Meridian requires that the owner post with the City a performance surety in the amount of 125% of the total construction cost for all incomplete sewer, water infrastructure prior to final plat signature. This surety will be verified by a line item cost estimate provided by the owner to the City. The applicant shall be required to enter into a Development Surety Agreement with the City of Meridian. The surety can be posted in the form of an irrevocable letter of credit, cash deposit or bond. Applicant must file an application for surety, which can be found on the Community Development Department website. Please contact Land Development Service for more information at 887-2211.
- 7. The City of Meridian requires that the owner post to the City a warranty surety in the amount of 20% of the total construction cost for all completed sewer, and water infrastructure for a duration of two years. This surety amount will be verified by a line item final cost invoicing provided by the owner to the City. The surety can be posted in the form of an irrevocable letter of credit, cash deposit or bond. Applicant must file an application for surety, which can be found on the Community Development Department website. Please contact Land Development Service for more information at 887-2211.
- 8. In the event that an applicant and/or owner cannot complete non-life, non-safety and non-health improvements, prior to City Engineer signature on the final plat and/or prior to occupancy, a surety agreement may be approved as set forth in UDC 11-5C-3C.
- 9. Applicant shall be required to pay Public Works development plan review, and construction inspection fees, as determined during the plan review process, prior to the issuance of a plan approval letter.
- 10. It shall be the responsibility of the applicant to ensure that all development features comply with the Americans with Disabilities Act and the Fair Housing Act.
- 11. Applicant shall be responsible for application and compliance with any Section 404 Permitting that may be required by the Army Corps of Engineers.
- 12. Developer shall coordinate mailbox locations with the Meridian Post Office.
- 13. All grading of the site shall be performed in conformance with MCC 11-1-4B.
- 14. Compaction test results shall be submitted to the Meridian Building Department for all building pads receiving engineered backfill, where footing would sit atop fill material.
- 15. The engineer shall be required to certify that the street centerline elevations are set a minimum of 3-feet above the highest established peak groundwater elevation. This is to ensure that the bottom elevation of the crawl spaces of homes is at least 1-foot above.

- 16. The applicants design engineer shall be responsible for inspection of all irrigation and/or drainage facility within this project that do not fall under the jurisdiction of an irrigation district or ACHD. The design engineer shall provide certification that the facilities have been installed in accordance with the approved design plans. This certification will be required before a certificate of occupancy is issued for any structures within the project.
- 17. At the completion of the project, the applicant shall be responsible to submit record drawings per the City of Meridian AutoCAD standards. These record drawings must be received and approved prior to the issuance of a certification of occupancy for any structures within the project.
- 18. Street light plan requirements are listed in section 6-7 of the Improvement Standards for Street Lighting (http://www.meridiancity.org/public_works.aspx?id=272). All street lights shall be installed at developer's expense. Final design shall be submitted as part of the development plan set for approval, which must include the location of any existing street lights. The contractor's work and materials shall conform to the ISPWC and the City of Meridian Supplemental Specifications to the ISPWC. Contact the City of Meridian Transportation and Utility Coordinator at 898-5500 for information on the locations of existing street lighting.
- 19. The applicant shall provide easement(s) for all public water/sewer mains outside of public right of way (include all water services and hydrants). The easement widths shall be 20-feet wide for a single utility, or 30-feet wide for two. The easements shall not be dedicated via the plat, but rather dedicated outside the plat process using the City of Meridian's standard forms. The easement shall be graphically depicted on the plat for reference purposes. Submit an executed easement (on the form available from Public Works), a legal description prepared by an Idaho Licensed Professional Land Surveyor, which must include the area of the easement (marked EXHIBIT A) and an 81/2" x 11" map with bearings and distances (marked EXHIBIT B) for review. Both exhibits must be sealed, signed and dated by a Professional Land Surveyor. DO NOT RECORD. Add a note to the plat referencing this document. All easements must be submitted, reviewed, and approved prior to signature of the final plat by the City Engineer.
- 20. Applicant shall be responsible for application and compliance with and NPDES permitting that may be required by the Environmental Protection Agency.
- 21. Any wells that will not continue to be used must be properly abandoned according to Idaho Well Construction Standards Rules administered by the Idaho Department of Water Resources. The Developer's Engineer shall provide a statement addressing whether there are any existing wells in the development, and if so, how they will continue to be used, or provide record of their abandonment.
- 22. Any existing septic systems within this project shall be removed from service per City Ordinance Section 9-1-4 and 9 4 8. Contact the Central District Health Department for abandonment procedures and inspections.
- 23. The City of Meridian requires that pressurized irrigation systems be supplied by a year-round source of water (MCC 9-1-28.C.1). The applicant should be required to use any existing surface or well water for the primary source. If a surface or well source is not available, a single-point connection to the culinary water system shall be required. If a single-point connection is utilized, the developer will be responsible for the payment of assessments for the common areas prior to development plan approval.
- 24. All irrigation ditches, canals, laterals, or drains, exclusive of natural waterways, intersecting, crossing or laying adjacent and contiguous to the area being subdivided shall be addressed per UDC 11-3A-6. In performing such work, the applicant shall comply with Idaho Code 42-1207 and any other applicable law or regulation.