

DRAFT 2022-2027 TRANSPORTATION IMPROVEMENT PROGRAM

> May 4, 2021 AB5853

TIP Background

- RCW 35.77 requires annual update by July 1
- Goals include
 - o Reinvesting in existing infrastructure
 - o Adding new facilities to increase safety/capacity
 - Maintaining positive Street Fund balance
- TIP is dynamic. Needs and issues change. Updated <u>annually</u>.







Roadmap for Presentation

- Public Engagement & TIP Schedule
- Program elements
- Street Maintenance Overview (Street Engineer)
- Funding (Finance Director)
- Focus on New (4) and modified (2) projects
- Refer to agenda bill for details
 - o Ex. 1 Public Comments
 - o Ex. 2 Project list Refer to status column (new/modified/delayed). Mostly unchanged.
 - o Ex. 3 Street Fund Balance
 - o Ex. 4 Project descriptions
 - o Ex. 5 Project map
 - o Ex. 6 Mercer Way shoulders map



2022-2027 Six - Year TIP Roadway & PBF Improvements Roadway Project ----- PBF Project 2022 2023 2024 - 2025 - 2026 2027 Exhibit 5 Map Date: 4/22/20 AB 5853 | Evhibit 5 | Page 2022 2027 TIP

Public Engagement

- Public Comment Period: March 24 to June 1 (10 week period)
- Can comment on previously adopted TIP, draft preliminary TIP, Council direction to staff, or suggest new projects.
- Advertisement
 - o City Website
 - o MI Weekly (March 24, April 14)
 - o MI Reporter (March 24, March 31)
 - o Let's Talk
- Comments received by April 16 are included in AB. (34 comments)
- Public comments can be submitted up to June 1.





4

TIP Schedule






Program Elements & Priorities

Preservation & Maintenance (maintain what we have)

- Residential streets (58 miles, ~35 yr. cycle)
- Arterial streets (25.5 miles, ~25 yr. cycle)

New Construction (build what we need)

- Pedestrian & bicycle facilities (PBF)
- East Link traffic/safety mitigation projects (from ST settlement funds)
- Other improvements e.g. signals, road capacity.

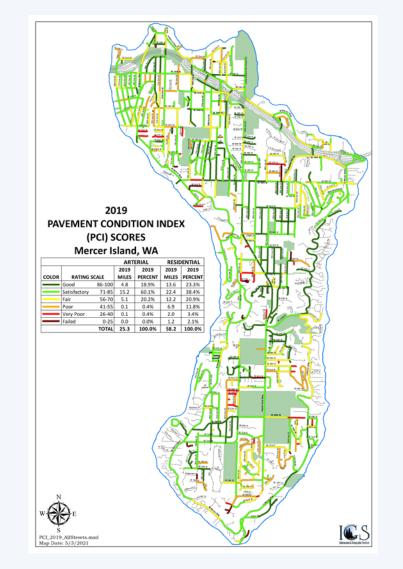


Comprehensive Plan & CIP Budget Policies -Prioritize maintaining existing facilities over constructing new facilities.



Mercer Island Streets Overview

- 83.5 miles of City-maintained roads
- Split of 1/3 arterials, 2/3 residentials
- 99% of network is asphalt pavement
- 1980's Chip seal and slurry seal programs
- 1989 City begins HMA overlay program
- 2011, 2013, 2018 Chip seal projects
- Network segments are different ages, and therefore at different points in their life cycle
- Use Pavement Condition Index (PCI) to help manage pavement network





What is Pavement Management?

Pavement Management can be defined as:

- Planning the maintenance and repair of a roadway network to optimize pavement conditions of the overall network.
- Applying the **proper repairs**, at the **proper time**, for the least cost.

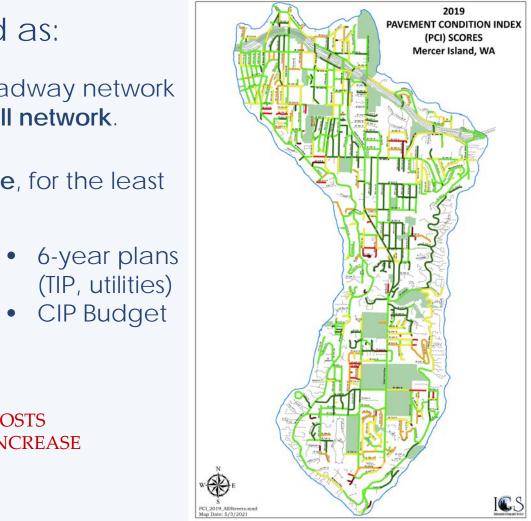
Some planning tools:

Some repair tools:

- Network inventory
- Construction history
- CIP Budget Pavement condition surveys
- Patching
- Crack sealing
- Chip sealing
- Asphalt overlay
- Reconstruction



(TIP, utilities)







Why Do Pavement Management?

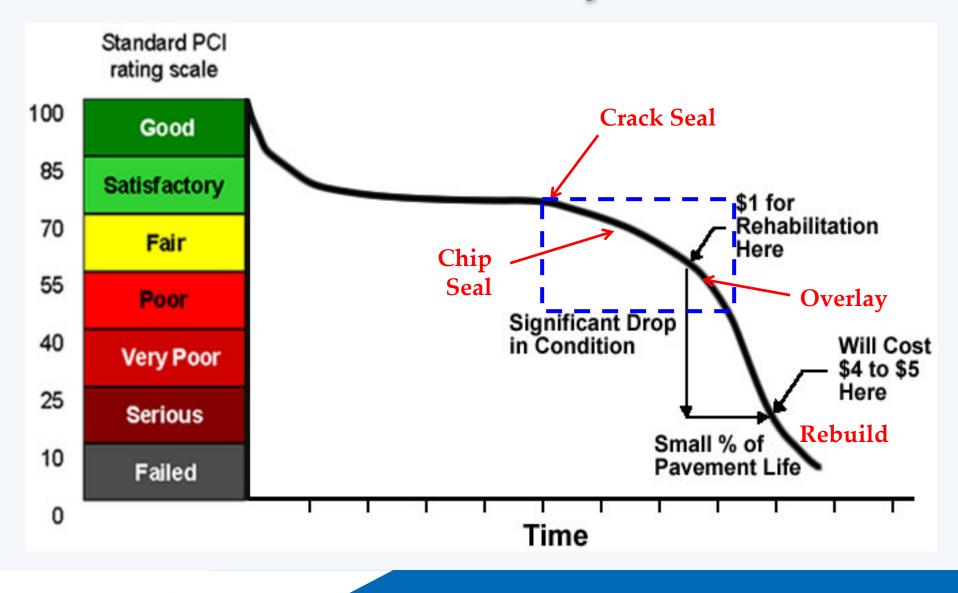
• It is much less expensive to keep a road in good condition than to rebuild it after its condition has become poor.



• Pavement Management's PCI data helps staff identify changes in roadway conditions and plan future work.

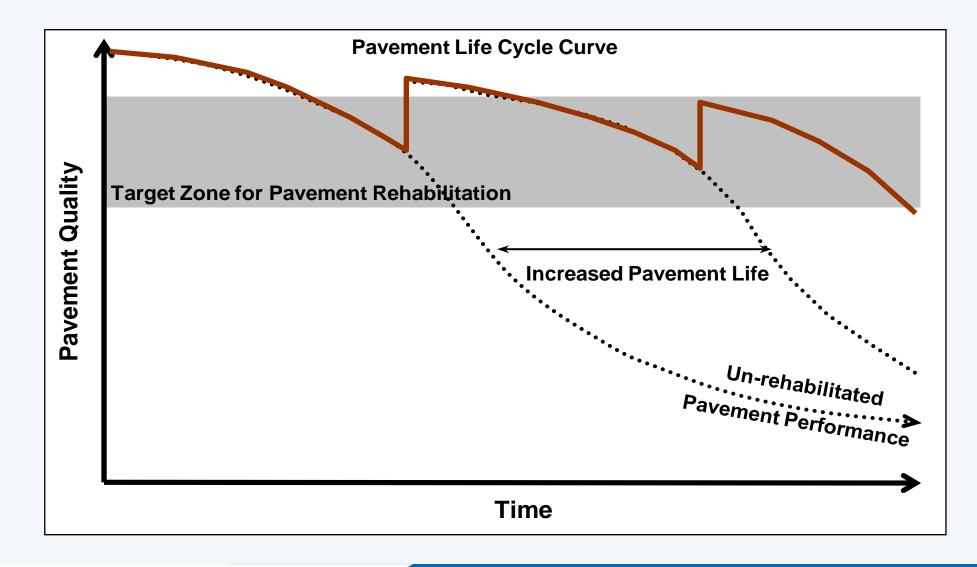


Pavement Life Cycle Curve





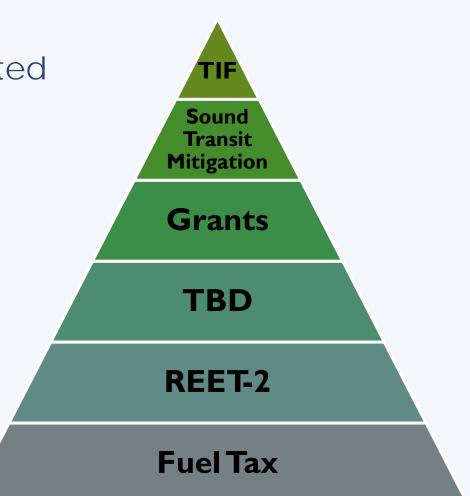
Life Cycle Curve w/ Rehab





TIP Funding

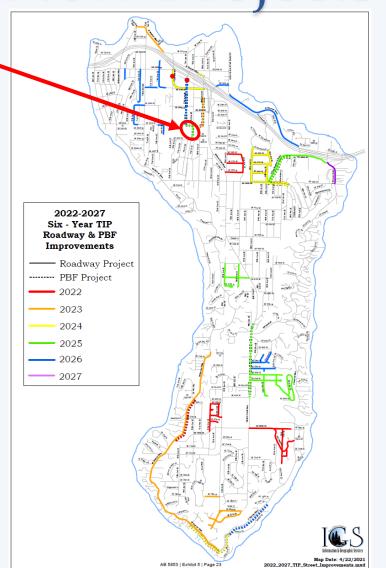
- TIP is funded via the Street Fund, with a projected
 - healthy Fund balance.
 - o Forecast a \$6.7 M beginning Fund balance in 2022.
 - o 2027 year-end, estimate a \$2.1 M ending balance.
- Apply most restrictive revenues first.
- Refer to Exhibit 3 104 Fund Forecast.



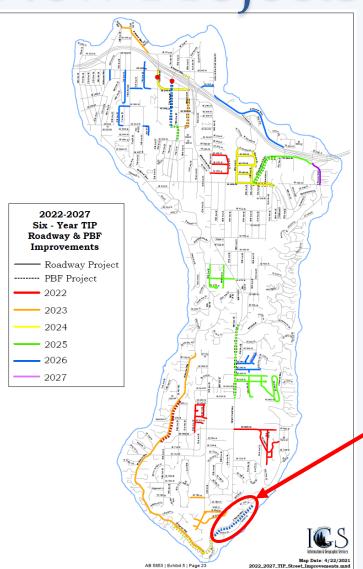




- Sidewalk Replacement to address sidewalk damage and uplift caused by trees
- Sidewalk provides access to Mercerdale Park, used by patrons of the Farmer's Market.
- \$191K



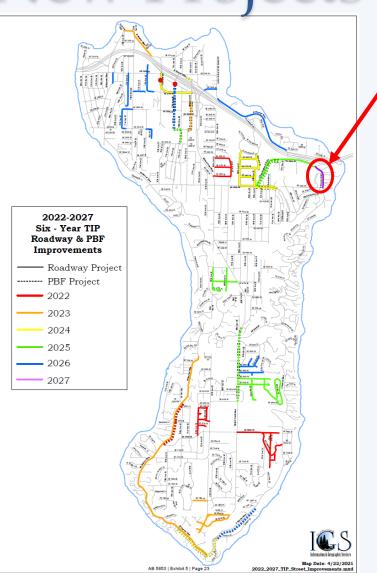




East Mercer Way Shoulders – Ph.11 (SE 79th St. to 8400 bock) [2026]

- Final phase of roadside shoulders to complete the Mercer Way loop
- \$490K





East Mercer Way (SE 36th St – SE 40th St) [2027]

 Resurface pavement w/ HMA overlay


• \$211K



www.mercerisland.gov

15

- Pedestrian & Bicycle Facilities Plan Update [2026-2027]
 - o Current PBF Plan is out of date. Developed in 1996. Modest update in 2010.
 - o Lacks detailed project information, refined costs, clear priorities.
 - o Standards/guidelines change over time.
 - Incorporate other plans/studies ADA Transition, PROS Plan, TC Parking Study, etc.
 - o \$385K

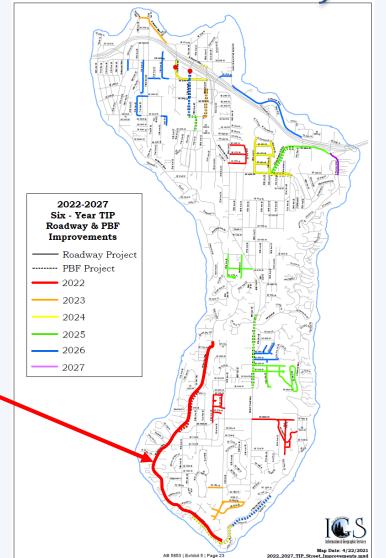


June 21, 201





Modified Projects





SP105A:

۲

۲

\$511K)

www.mercerisland.gov

West Mercer Way (SE 56th St -

Recommend delay until

HMA alternative to SP105 (chip

seal) for Council consideration

pavement condition warrants

Estimated cost of \$1,810,000

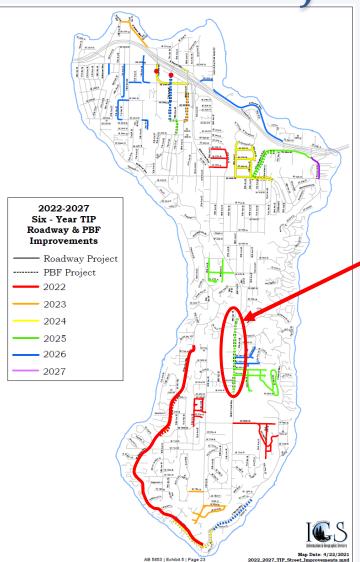
(Note: SP105 – Chip seal in 2023,

East Mercer Way) [2027]

overlay

17

Modified Projects



SP119:

N-S Bike Route Completion ICW (90th Ave SE – SE 63rd St) [2022-2025]

- Project phasing refined to consolidate activities.
- Ph. 1 Alternatives, feasibility, public engagement, project selection (Q4 2022-2024).
- Ph. 2 Design (~\$200K placeholder in 2025)
- Uses ST mitigation funds
- Ph. 3 Construction cost & timing TBD based on scope of design



SP126 - 77th Ave. SE Channelization

- Added to TIP last year for 2026. Received requests in 2021 to keep the bike lanes.
- 77th Ave. SE in TC

www.mercergov.org

- o Current configuration Bike lanes, one lane each direction, center turn lane.
- Future configuration On street parking and sharrows (shared lane) through restriping roadway.
- Why do this?
 - o Requirement in TC Street Standards (MICC 19.11.120)
 - Having project in TIP allows us to accept fee in lieu of piecemeal improvements by private developments.
 - Gives Council time to evaluate results of TC Parking Study and then consider changing TC street standards if warranted.





Figure 14 (MICC 19.11.120)

TIP Next Steps

- Public hearing tonight
- Receive feedback from Council and update TIP
- Adoption scheduled for June 1

Things to remember

- The TIP is a "plan".
- Things change. It's updated annually based on the best



information available at the time.

Questions and Discussion



www.mercerisland.gov

21