
Tree Permit Activity Report January 2024 By Andy Crossett

Non-Development Tree Permit Activity Table										
Picture #	Permit Type	Address	# Trees Removed	Removed Tree (Size)	Supplemental Required	Description				
1	TREE-HAZARD EVALUATION	1631 Rambling LN	1 ROW Shore Pine	18"	1	High-risk leaning ROW tree.				
N/A	TREE- RESTORATION	7835 NE 14th Street	1 western redcedar	~20"	1	Emergency tree removal. Storm related.				
2	TREE- RESTORATION	1636 73RD AVE NE	3 ROW Black Cottonwood	22", (21, 14"), (22, 22")	3	High-risk ROW trees.				
3	TREE- RESTORATION	1255 EVERGREEN POINT RD	1 Black Cottonwood	31"	1	Dying high-risk tree.				

Development Tree Permit Activity Table										
Picture #	Permit Type	Address	# Trees Removed	Removed Tree (Size)	Supplemental Required	Description				
N/A	TREE-WITH BUILDING/DEVELOPMENT	2837 Evergreen Point Road	1	N/A	N/A	1 Southern Magnolia to be removed. No supplemental required.				
4	TREE-WITH BUILDING/DEVELOPMENT	2539 82nd Ave NE	11	25", 23", 25", 12", 19", 19", 29", 16", 23", 21", 7"	7	Large grove of trees to be removed for development.				
N/A	TREE-WITH BUILDING/DEVELOPMENT	7535 NE 28th Place	11	6", 6", 10", 10", 16", 10", 18", 14", 10", 8", 6"	N/A	34 trees retained. No supplemental trees required.				
N/A	TREE-WITH BUILDING/DEVELOPMENT	1137 Evergreen Point Road	N/A	N/A	N/A	No trees proposed for removal. Permit to track tree protection.				
5	TREE-WITH BUILDING/DEVELOPMENT	3436 Evergreen Point Rd	1	35" WRC	1	Tree determined to be hazardous.				
6	TREE-WITH BUILDING/DEVELOPMENT	116 Overlake Dr E	1	50" Giant Sequoia	12 + \$10,800	Hearing decision.				

Picture 1. 1631 Rambling LN – Leaning ROW pine.



Picture 2. 1636 73RD AVE NE – Hazardous black cottonwood in the ROW.

Photos

Photo 1: Looking north from driveway. Image shows overhang on yard.





Photo 3: Image shows codominant form of tree #2.

Photo 2: Looking south from 73rd. Image shows overhang on road and yard.





Photo 4: Image shows included bark (arrow) of tree #2.

Photos (cont.)

Photo 5: Arrow points to large cavity at base of tree #3.





Photo 5: Image shows codominant form of Tree #3.


Photo 6: Image of Tree #3 base showing codominant form and included bark.



Picture 3. 1255 Evergreen Point Rd – Dying hazardous black cottonwood.




Picture 4. 2539 82nd Ave NE – 11 grove trees to be removed to allow room for new construction.



Picture 5. 3436 Evergreen Point Rd – 1 Hazardous Western Redcedar




View northerly, note lean over dock



Decay apparent at root crown



Open cavity at base of tree



Open cavity the length of the main trunk

Picture 6. 116 Overlake Dr E – Hearing decision approved removal of 1 50" Giant Sequoia.

