



FORWARD **PINELLAS**

Countywide Plan
Countywide Rules
Countywide Plan Strategies
Countywide Plan Map

Madeira Beach Comprehensive Plan
Future Land Use Element

City of Future Land Use Map

Madeira Beach

FLORIDA

Madeira Beach Code of Ordinances

Land Development Regulations Zoning Map



MADEIRA BEACH ZONING MAP COUNTYWIDE PLAN MAP Legend **Madeira Beach Zoning Categories** C-1 P-SP Madeira Beach **FORWARD PINELLAS** MADEIRA BEACH FUTURE LAND USE MAP Countywide Plan Map Categories Residential Low Medium Madeira Beach Future Land Use Categories Commercial General Residential Medium Institutional Planned Redevelopment-Mixed Use Resort Preservation Recreation/Open Space Retail Services Residential Medium Residential Urban Residential/Office/Retail Public/Semi-Public Resort Facilities Medium Right of Way Recreation/Open Space Madeira Beach Scenic Corridors Transportation/Utility Preservation Water

EXISTING DENSITIES AND INTENSITIES





Countywide Plan Future Land Use			Madeira Beach Comprehensive Plan Future Land Use		
Retail and Services	FAR <mark>0.55</mark>	RES UPA: 24 TEMP UPA: 40	Commercial General	FAR 1.2	RES UPA: 15 TEMP UPA: <mark>60</mark>
			Residential/Office/Retail	FAR 1.0	RES UPA: 18 TEMP UPA: <mark>45</mark>
Resort	FAR 1.2	RES UPA: 30 TEMP UPA: 50	Resort Facilities Medium	FAR 1.0 – <mark>2.0 (</mark> Depends on Lot Area)	RES UPA: 18 TEMP UPA: 45 <mark>-75</mark>
Residential Medium	FAR 0.5	RES UPA: 15 TEMP UPA: 0	Residential Medium	Not specified in Comp Plan. In Zoning	RES UPA: 15 TEMP UPA: 0
Recreation/ Open Space	FAR 0.25	RES UPA: 0 TEMP UPA: 0	Recreation/Open Space	FAR 0.25	RES UPA: 0 TEMP UPA: 0

John's Pass Village Activity Center



Proposed Activity Center Plan: Character Districts

Traditional Village

Commercial Core

Boardwalk

John's Pass Resort

Low Intensity Mixed Use

Transitional



Countywide Plan Map





Madeira Beach Future Land Use Map

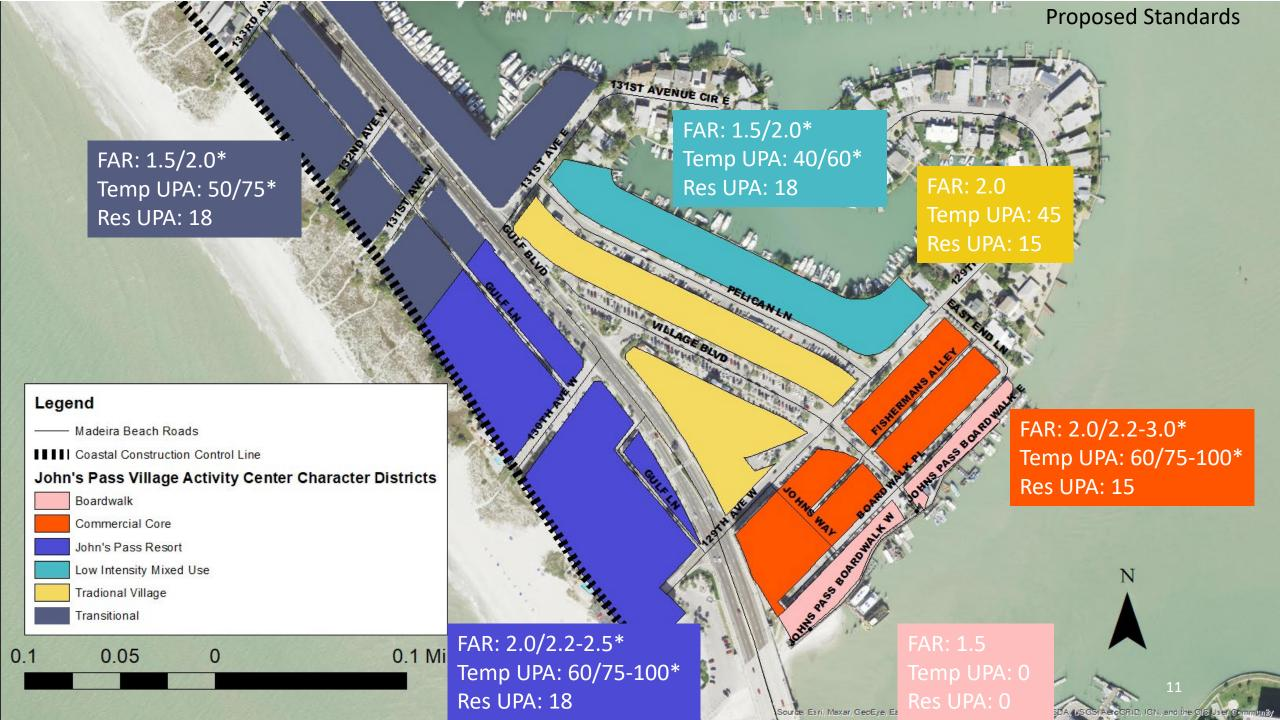




Madeira Beach Zoning Map







Madeira Beach Code of Ordinances

Zoning Districts

- Setbacks
- Height
- Impervious Surface Ratio
- Special Requirements
 - Design Standards
 - not allowed for single-family and duplex
 - Architectural features
 - Buffering Requirements
 - Use and Zone-specific landscaping

Land Development Regulations

- Landscaping
- Sidewalks and Driveways
- Accessory Structures
- Parking Standards
- Swimming Pools

Madeira Beach Land Development Regulations

C-1 Zoning

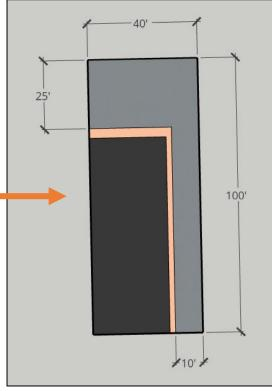
<u>Setbacks</u>: Front Yard (none), Side Yard (10 ft one side), Rear Yard (25 ft)

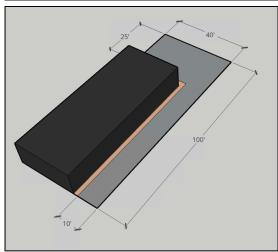
Height: 34 ft

<u>Floor Area Ratio</u>: 0.55 for commercial uses









Madeira Beach Land Development Regulations

R-3 Zoning

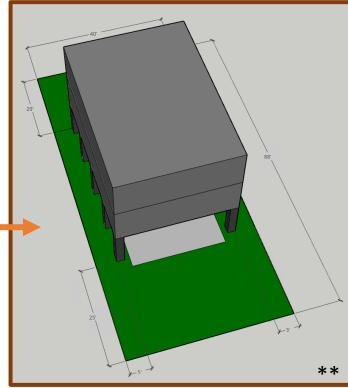
Setbacks: Front Yard (20-25ft*), Side Yard (5-10 ft*), Rear Yard (CCCL or 25 ft*)

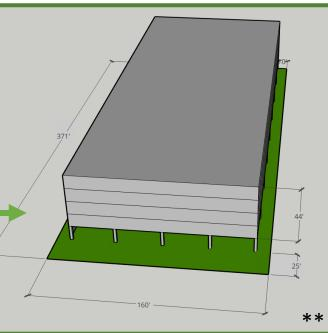
Height: 44 ft

<u>Floor Area Ratio</u>: 0.55 commercial use









^{*}based on use and width of lot

^{**}images based only on setbacks and height (not including landscape requirements and ISR)

Planning and Urban Design Principles

The Activity Center Plan includes Design Policies and Principles based on:

- The City Comprehensive Plan which supports the special character and unique design features of John's Pass Village
- The Countywide Strategies Plan that requires certain design principles be addressed, including:
 - Location, size and density/intensity standards
 - Connectivity
 - Site orientation
 - Public realm enhancements
 - Ground floor design and use
 - Transition to neighborhoods





IMPLEMENTATION STRATEGIES

Plan Adoption and Implementation Steps

01

Amend City's
Comprehensive Plan
to create Activity
Center category
Ordinance 2023-15

02

Initial City action to adopt Activity Center Plan Ordinance 2023-01

Initial City action to amend Future Land Use map Ordinance 2023-02 03

CPA Meeting 02/20/2024

Amend Countywide
Plan to establish
Activity Center on
the Countywide Plan
Map and the Land
Use Strategy Map
(PAC/PPC/CPA)

04

BOC Meeting 03/13/2024

Final City action to adopt Activity Center Plan Ordinance 2023-01

Final City action to amend Future Land Use map Ordinance 2023-02 05

Amend City's Land
Development Code to
establish Activity
Center zoning districts

Administer and implement the Activity Center Plan

Public Workshop John's Pass Village Activity Center Zoning



Thursday 1/18/2024 1:00 PM-3:00 PM ● Tuesday 1/23/2024 10:00 AM - 12:00 PM Saturday 1/27/24 10:00 AM-12:00 PM

The Community Development Team will make a brief presentation and open workshop stations will follow. Three meetings are scheduled. All meetings have the same agenda.

Come to the one that works best for you.

300 Municipal Drive Second Floor Commission Chambers
Refreshments will be served

Boardwalk





- Allowed Uses: Commercial, Commercial Recreation, and Services
- Intensity: FAR 1.5
- Density: Residential 0 UPA and Temporary Lodging 0 UPA



Commercial Core







- Allowed Uses: Residential, Temporary Lodging, and Commercial
- Intensity: FAR 2.0, and FAR 2.2-3.0 with Development Agreement
- Density: Residential 15 UPA, Temporary Lodging 60 UPA, and Temporary Lodging 75-100 UPA with Development Agreement



John's Pass Resort

 Allowed Uses: Residential, Temporary Lodging, and Commercial only up to 20 percent of the building floor area

 Intensity: FAR 2.0, and FAR 2.2-2.5 with Development Agreement

 Density: Residential 18 UPA, Temporary Lodging 60 UPA, and Temporary Lodging 75-100 UPA with Development Agreement







Low Intensity Mixed Use

- Allowed Uses: Residential, Temporary Lodging, and Commercial only up to 20 percent of the building floor area.
- Intensity: FAR 1.5, and 2.0
 with Development
 Agreement
- Density: Residential 18
 UPA, Temporary Lodging
 40 UPA, and 60 UPA with
 Development Agreement.









 Allowed Uses: Residential, Temporary Lodging, and Commercial.

• Intensity: FAR 2.0

 Density: Residential 15 UPA, and Temporary Lodging 45 UPA



Transitional

- Allowed Uses: retail and services, restaurant, office, temporary lodging, and residential units (Commercial only up to 20 percent of the building floor area on Westside of Gulf Boulevard).
- Intensity: FAR 1.5, and 2.0 FAR with Development Agreement
- Density: Residential 18 UPA, Temporary Lodging 50 UPA, and Temporary Lodging 75 UPA with Development Agreement



