## ORDINANCE NO. 778

AN ORDINANCE OF THE CITY OF MANOR, TEXAS ANNEXING 23.809 ACRES OF LAND, MORE OR LESS LOCATED IN TRAVIS COUNTY, TEXAS, INCLUDING THE ABUTTING STREETS, ROADWAYS, AND RIGHTS-OF-WAY INTO THE CORPORATE LIMITS OF THE CITY, AT THE REQUEST OF THE PROPERTY OWNER; APPROVING AN AGREEMENT FOR THE PROVISION OF SERVICES FOR THE ANNEXED AREA; MAKING FINDINGS OF FACT; PROVIDING A SEVERABILITY CLAUSE AND AN EFFECTIVE DATE; AND PROVIDING FOR OPEN MEETINGS AND OTHER RELATED MATTERS.

**WHEREAS**, the City of Manor, Texas (the "City") is a home rule municipality authorized by State law to annex territory lying adjacent and contiguous to the City;

**WHEREAS**, the owner of the property, as hereinafter described, made written request for the City to annex such property in compliance with Texas Local Government Code;

WHEREAS, the property is adjacent and contiguous to the present city limits;

**WHEREAS**, the City Council of the City (the "City Council") heard and has decided to grant the owners' request that the City annex said property;

**WHEREAS**, a public hearing was conducted prior to consideration of this Ordinance in accordance with §43.0673 of the Texas Local Government Code;

**WHEREAS**, notice of the public hearing was published not more than twenty (20) nor less than ten (10) days prior to the public hearing;

**WHEREAS**, the City intends to provide services to the property to be annexed according to the agreement for the provision of services attached hereto as Exhibit "B".

## NOW THEREFORE, BE IT ORDAINED BY THE CITY COUNCIL OF THE CITY OF MANOR, TEXAS:

**SECTION 1.** That all of the above premises and findings of fact are found to be true and correct and are hereby incorporated into the body of this Ordinance as if copied in their entirety.

SECTION 2. All portions of the following described property (hereinafter referred to as the "Annexed Property"), not previously annexed into the City, including abutting streets, roadways, and rights-of-way, are hereby annexed into the corporate limits of the City of Manor:

Being 23.809 acres of land, more or less, out of the A. C. Caldwell Survey No. 52, Abstract 154, Travis County, Texas, consisting of a portion of the existing variable width Right-of-Way of Old Kimbro Road, also known as Old Highway No. 20, said 7.054 acres being more particularly described by metes and bounds in instrument recorded in Volume 79, Page 12 of the Plat Records of Travis County, Texas, said (7.054 acre) tract, being a portion of the certain (11.05 acre) tract of land as conveyed to Natalino Camilleri by deed recorded in Volume 10123, Page 582, Real Property Records of Travis County, Texas, being more particularly described in Exhibit "A."

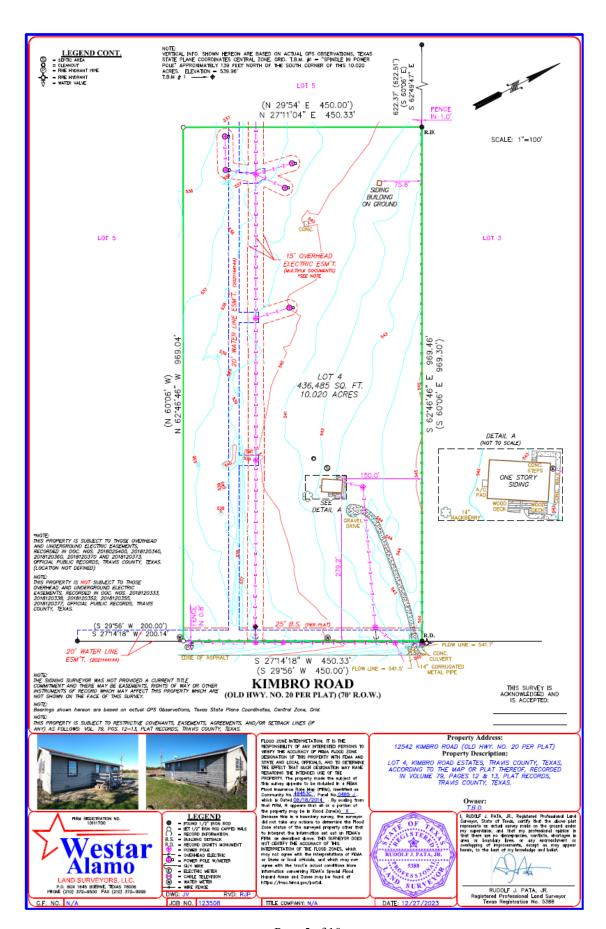
- **SECTION 3.** That the provision of services agreement submitted herewith is hereby approved as part of this Ordinance, made a part hereof and attached hereto as Exhibit "B".
- **SECTION 4.** That the future owners and inhabitants of the Annexed Property shall be entitled to all of the rights and privileges of the City as set forth in the provisions of services agreement attached hereto as Exhibit "B", and are further bound by all acts, ordinances, and all other legal action now in full force and effect and all those which may be hereafter adopted.
- **SECTION 5.** That the official map and boundaries of the City, heretofore adopted and amended be and hereby are amended so as to include the Annexed Property as part of the City of Manor.
- **SECTION 6.** That the Annexed Property shall be temporarily zoned Agricultural District "A" as provided in the City Zoning Ordinance, as amended, until permanent zoning is established therefore.
- **SECTION 7.** That if any provision of this Ordinance or the application of any provision to any person or circumstance is held invalid, the invalidity shall not affect other provisions or applications of the ordinance which can be given effect without the invalid provision or application, and to this end the provisions of this Ordinance are declared severable.
- **SECTION 8.** That this Ordinance shall take effect immediately from and after its passage and publication in accordance with the provisions of the Texas Local Government Code.
- **SECTION 9.** That it is hereby officially found and determined that the meeting at which this Ordinance is passed was open to the public as required and that the public notice of the time, place, and purpose of said meeting was given as required by the Open Meetings Act, Chapter 551, Texas Local Government Code.

PASSED AND APPROVED FIRST READING on this 19<sup>th</sup> day of February 2025.

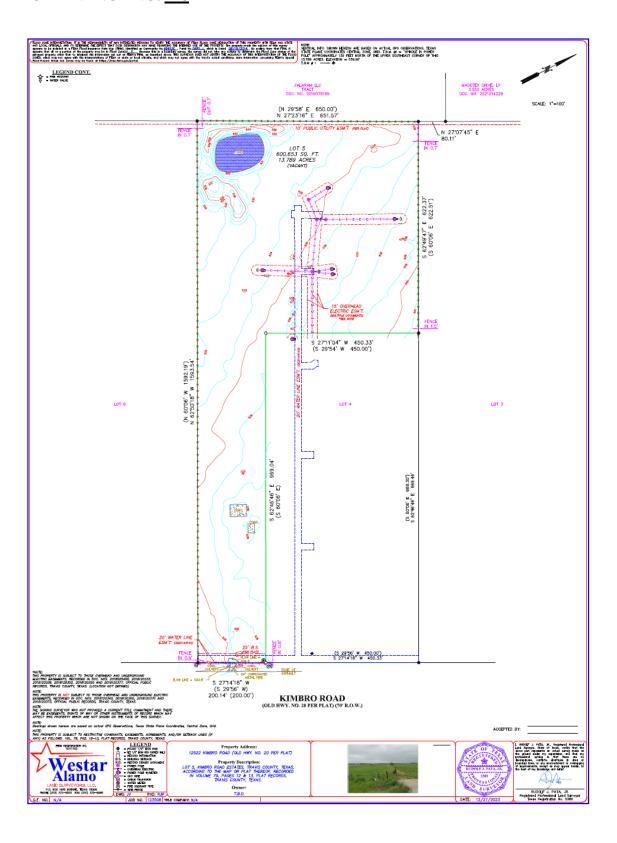
PASSED AND APPROVED SECOND AND FINAL READING on this 5<sup>th</sup> day of March 2025.

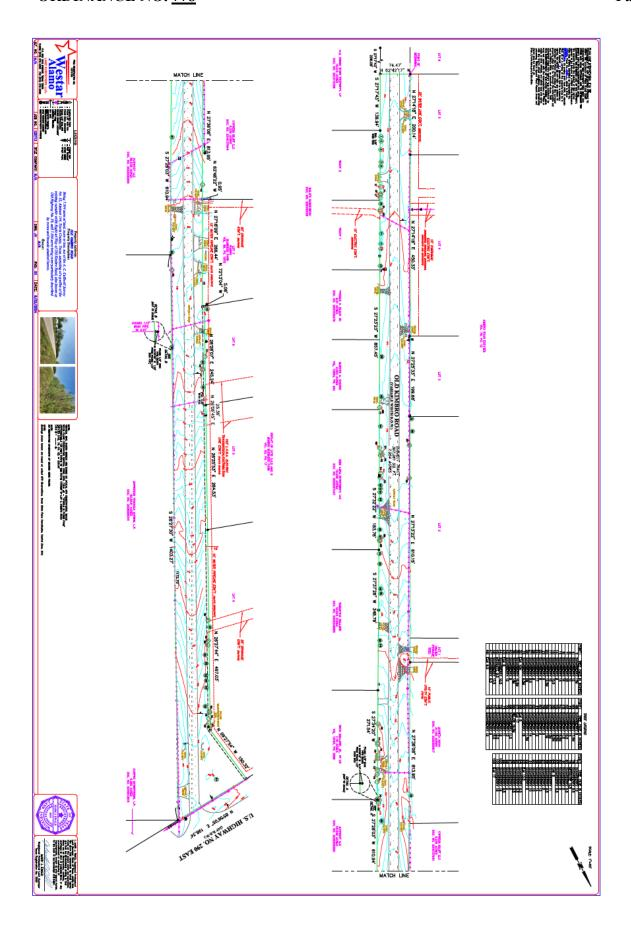
|                                     | THE CITY OF MANOR, TEXAS         |
|-------------------------------------|----------------------------------|
| ATTEST:                             | Dr. Christopher Harvey,<br>Mayor |
| Lluvia T. Almaraz<br>City Secretary |                                  |

Exhibit "A"
Subject Property Description
+/- 23.809 Acres



Page 5 of 10





Page 7 of 10

## METES AND BOUNDS

Being 7.054 acres of land, more or less, out of the A. C. Caldwell Survey No. 52, Abstract 154, Travis County, Texas, consisting of a portion of the existing variable width Right-of-Way of Old Kimbro Road, also known as Old Highway No. 20, said 7.054 acres being more particularly described by metes and bounds as follows:

**BEGINNING** at a 1/2 inch iron rod found for the upper southwest corner of this 7.054 acres, same being the southeast corner of Lot 5 and the East corner of Lot 6, Kimbro Road Estates (Volume 79, Page 12), same also being on the northwest Right-of-Way line of said Old Kimbro Road and the **POINT OF BEGINNING**;

THENCE along the northwest Right-of-Way line of said Old Kimbro Road the following courses and distances:

North 27 degrees 14 minutes 18 seconds East, at a distance of 200.14 feet pass a 1/2 inch iron rod found for the East corner of said Lot 5 and the South corner of Lot 4 of said Kimbro Road Estates, and continuing for a total distance of 650.47 feet to a 1/2 inch iron rod found for an angle corner, same being the East corner of said Lot 4 and the southeast corner of Lot 3 of said Kimbro Road Estates;

North 27 degrees 25 minutes 33 seconds East, a distance of 199.68 feet to a 1/2 inch iron rod found for an angle corner, same being the East corner of said Lot 3 and the southeast corner of Lot 2 of said Kimbro Road Estates;

North 27 degrees 13 minutes 22 seconds East, a distance of 610.15 feet to a 1/2 inch iron rod found for an angle corner, same being the East corner of Lot 1 of said Kimbro Road Estates and the southeast corner of the Juanita Nava 21.152 acres (Document Number 2020095917);

North 27 degrees 36 minutes 08 seconds East, a distance of 813.95 feet to a point for an angle corner, same being the East corner of the Cypress Bluff LLC 5.235 acres (Document Number 2016137944)

North 62 degrees 48 minutes 22 seconds West, a distance of 0.95 feet to a point for an angle corner; same being the southeast corner of Lot 7, Kimbro Business Park (Volume 86, Page 187D):

North 27 degrees 18 minutes 09 seconds East, a distance of 266.44 feet to a point for an angle corner, same being the East corner of said Lot 7;

North 72 degrees 13 minutes 04 seconds West, a distance of 5.06 feet to a point for an angle corner, same being the southeast corner of Lot 6, Replat of Lots 3,4,5 and 6, Kimbro Business Park (Volume 93, Page 17);

North 26 degrees 28 minutes 07 seconds East, a distance of 245.24 feet to a 5/8 inch iron rod found for the East corner of said Lot 6 and the southeast corner of said Lot 5;

North 26 degrees 06 minutes 45 seconds East, a distance of 25.36 feet to a 1/2 inch iron rod found for an angle corner;

North 26 degrees 25 minutes 53 seconds East, a distance of 284.53 feet to a 1/2 inch iron rod found for an angle corner, same being the East corner of said Lot 5 and the southeast corner of said Lot 4:

North 26 degrees 27 minutes 44 seconds East, a distance of 497.03 feet to a point for an angle corner;

North 09 degrees 27 minutes 54 seconds West, a distance of 150.32 feet to a point for the lower northeast corner of this 7.054 acres, same being the East corner of said Lot 4 and the intersection of the northwest Right-of-Way line of said Old Kimbro Road and the South Right-of-Way line of U.S. Highway No. 290 East;

THENCE along the South Right-of-Way line of said Highway 290, North 85 degrees 56 minutes 05 seconds East, a distance of 198.34 feet to a 1/2 inch iron rod found for the upper northeast corner of this

7.054 acres, same being the intersection of the South Right-of-Way line of said Highway 290 and the southeast Right-of-Way line of said Old Kimbro Road, same also being the North corner of the Jefferson Triangle Marine, L.P. 62.8431 acres (Document Number 2008096315) and the West corner of the Auspro Enterprises, L.P. 4.382 acres (Document Number 2019013915);

THENCE along the southeast Right-of-Way line of said Old Kimbro Road the following courses and distances:

South 26 degrees 27 minutes 30 seconds West, at a distance of 1172.70 feet pass a 1/2 inch iron pipe found to the right 0.51 feet, and continuing for a total distance of 1403.27 feet to a 1/2 inch iron rod found for an angle corner, same being the West corner of said Jefferson 62.8431 acres and the North corner of the Austin27 LLC 55.538 acres (Document Number 2022000290);

South 27 degrees 28 minutes 03 seconds West, a distance of 610.94 feet to a 1/2 inch iron rod found for an angle corner, same being the West corner of said Austin27 55.538 acres and the North corner of the Cecil Ballard, Jr., et ux 7.79 acres (Volume 13195, Page 2886)

South 27 degrees 34 minutes 20 seconds West, a distance of 271.54 feet to a 1/2 inch iron rod found for an angle corner, same being the West corner of said Ballard 7.79 acres and the North corner of the Samantha Ballard 10.003 acres (Document Number 2003249855);

South 27 degrees 37 minutes 26 seconds West, a distance of 348.79 feet to a 1/2 inch iron rod found for an angle corner, same being the West corner of said Ballard 10.003 acres and the North corner of the MBM Lara Investment, LLC 10.009 acres (Document Number 2022007447);

South 27 degrees 32 minutes 22 seconds West, a distance of 183.76 feet to a concrete monument found for an angle corner;

South 27 degrees 23 minutes 23 seconds West, a distance of 857.45 feet to a 3/8 inch iron rod found for an angle corner, same being the West corner of Tract 2, Balli's Subdivision (Document Number 200100109) and the North corner of the H.G. Green River Property, LP 10.015 acres (Document Number 2013112198);

South 27 degrees 17 minutes 43 seconds West, a distance of 139.94 feet to a point for the lower southwest corner of this 7.054 acres, from which a 1/2 inch iron rod found for the West corner of said Green River 10.015 acres bears South 27 degrees 17 minutes 43 seconds West, a distance of 206.09 feet;

**THENCE** crossing the existing Right-of-Way of said Old Kimbro Road, North 62 degrees 42 minutes 17 seconds West, a distance of 74.47 feet to the **POINT OF BEGINNING**, and containing 7.054 acres of land, more or less.

I hereby certify that these field notes were prepared from an actual survey made on the ground under my supervision and are true and correct to the best of my knowledge and belief. A survey plat of the above described tract prepared this day is hereby attached to and made a part hereof. Bearings Shown hereon are based on actual GPS Observations, Texas State Plane Coordinates, Central Zone, Grid.

Mark J. Ewald

Registered Professional Land Surveyor

Texas Registration No. 5095

August 22, 2024

## Exhibit "B" AGREEMENT REGARDING POST-ANNEXATION PROVISION OF SERVICES FOR PROPERTY TO BE ANNEXED INTO THE CITY OF MANOR