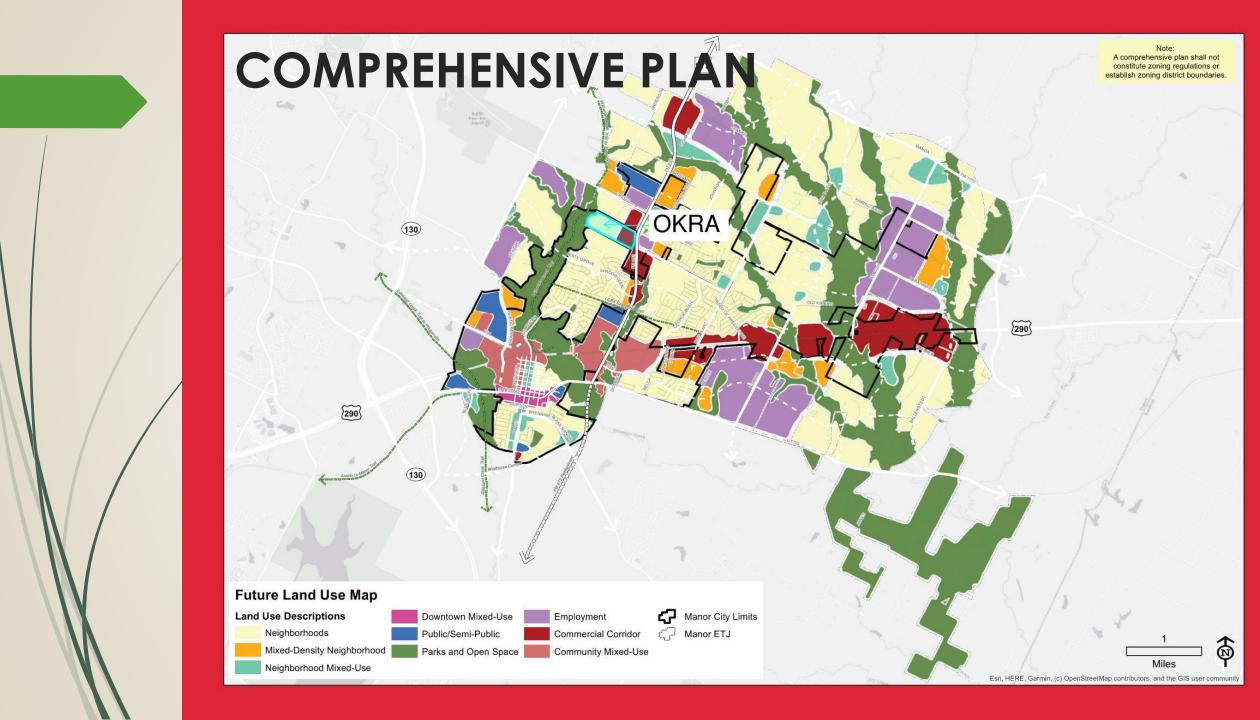
# OKRA

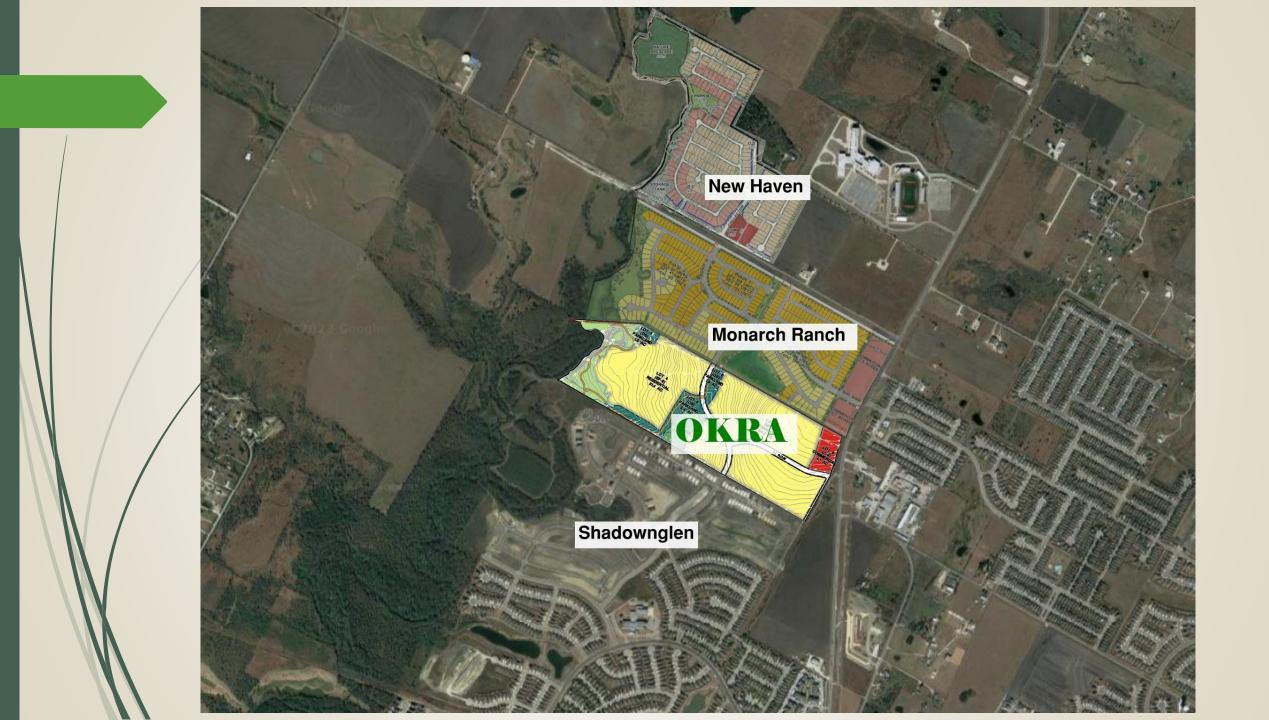
Located off FM 973

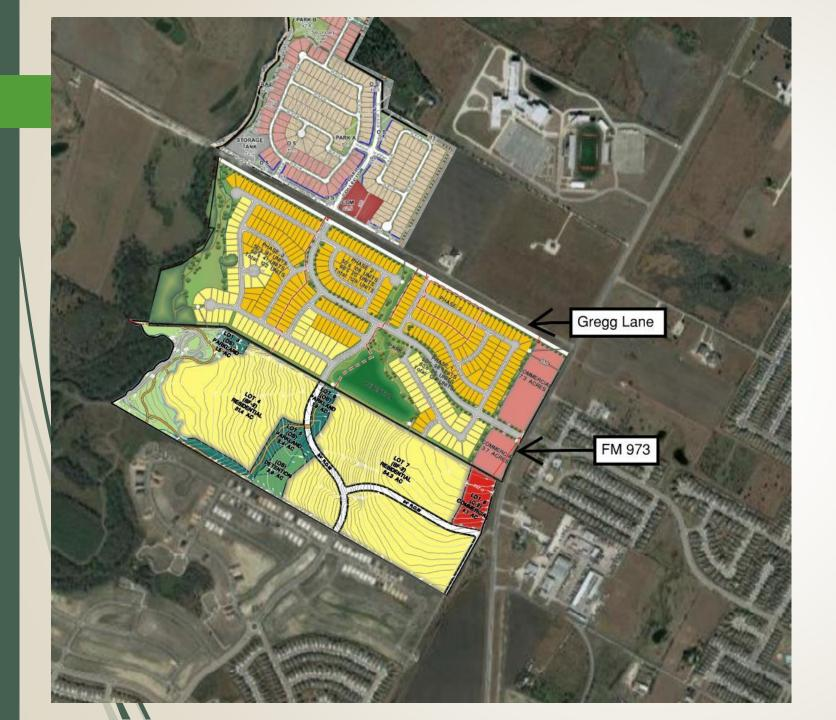
#### OKRA

- 113.415 acres
- Currently zoned C2
- Proposed mix-use development with commercial and residential



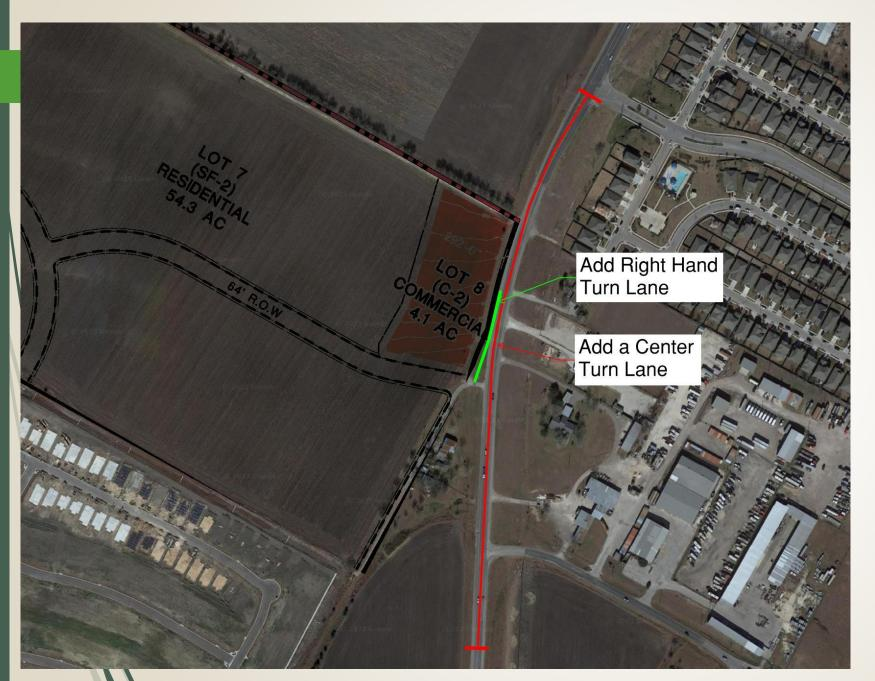






# INTERNAL ROAD IMPROVEMENTS

- 64' Silent Falls Way collector road from Shadowglen to New Haven
- 64' collector road entrance off FM 973



# EXTERNAL ROAD IMPROVEMENTS

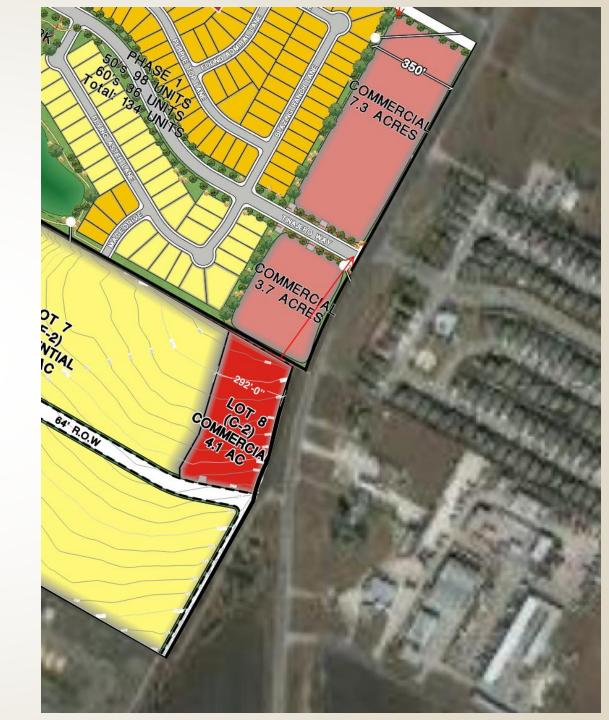
- Extend the Center Lane that ends at Tinajero Way past Suncrest
- Add a Right Hand Turn Lane into OKRA

#### COMMERCIAL - C2

4.1 acres commercial

The following uses shall be prohibited within the C-2 area of the PUD:

- · Amusement (outdoor)
- · Automobile Repair (minor)
- Automobile Repair (major)
- Commercial Off-Street Parking
- Contractor's Shop
- Financial Services (alternative)
- Funeral Services
- Kennel
- Laundry Services
- Mini-Storage Warehouse
- Off-Site Accessory Parking
- Pawnshop
- · Recreational Vehicle Sales and Rental
- · Truck and Trailer Sales and Rental
- Veterinary Service, Large



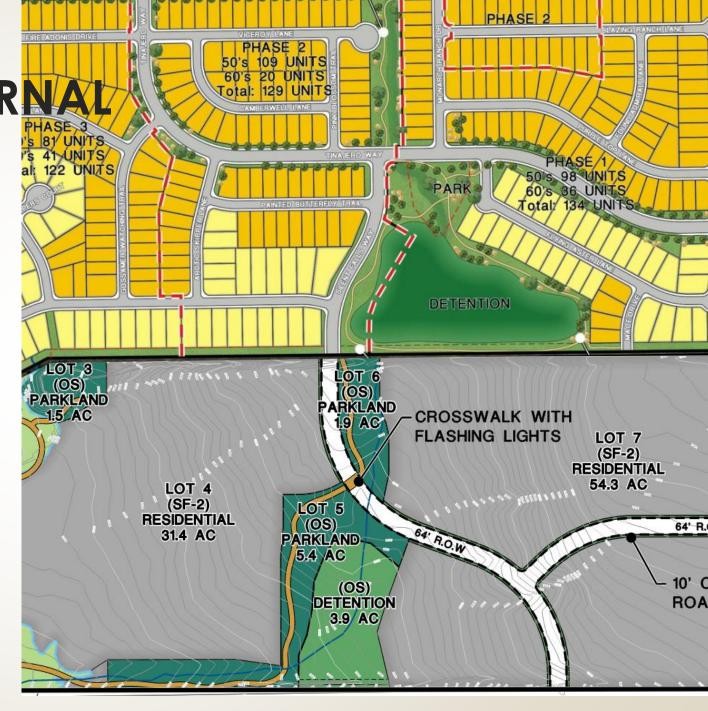
### RESIDENTIAL - SF2



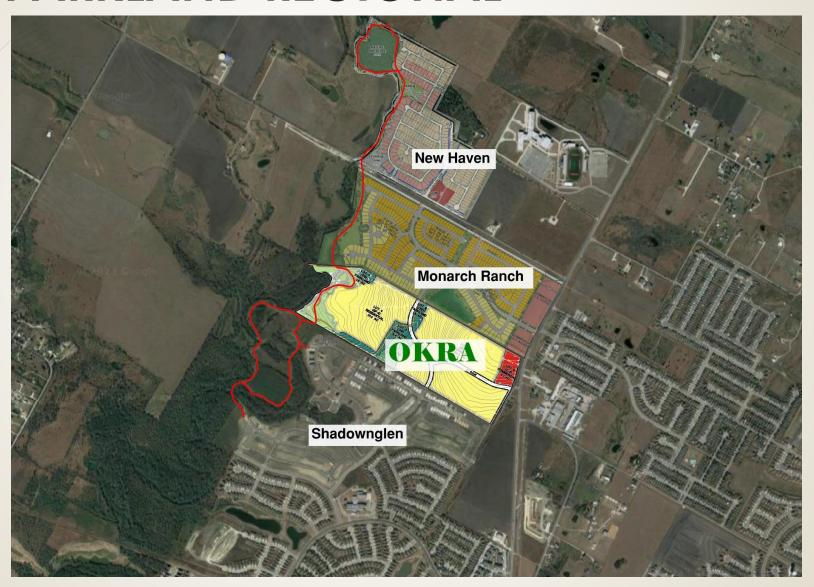
- Mixture of 60' and 50' lots
- Lot depth 120 ft
- ~300 homes

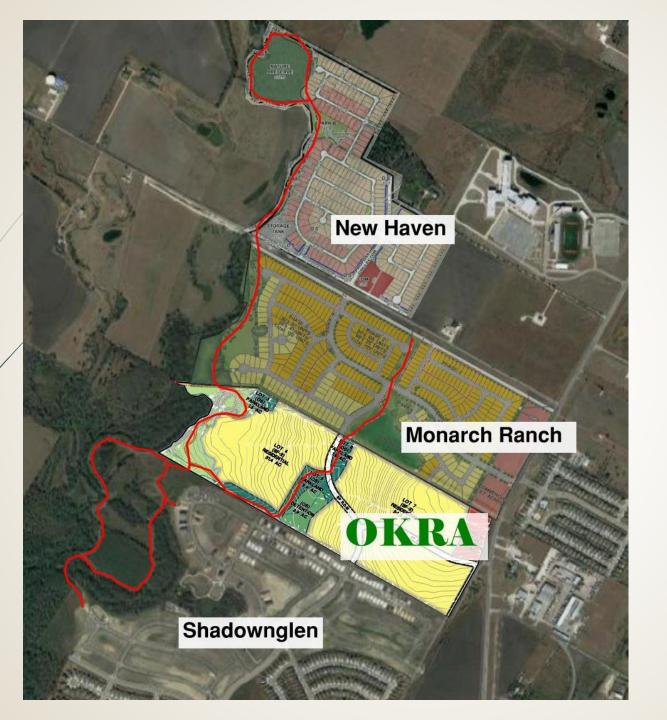
### PARKLAND- INTERNAL

- Connected to Monarch Ranch's public parkland land through trails and a crosswalk
- 8.8 acres
  - Detention is <u>not</u> included in the parkland calculation
- Amenities:
  - Two playgrounds
  - Parking
  - Dog park
  - Basketball court
  - Pavilion



## PARKLAND REGIONAL





 Regional Trail and Public Park on OKRA maintained by OKRA HOA

