ORDINANCE NO. 20230420-047

AN ORDINANCE ADJUSTING THE CITY OF AUSTIN'S BOUNDARY LIMITS BY RELEASING APPROXIMATELY 48 ACRES FROM THE CITY'S EXTRATERRITORIAL JURISDICTION NEAR 15416 LITTIG ROAD ADJACENT TO EXTRATERRITORIAL JURISDICTION OF THE CITY OF MANOR

BE IT ORDAINED BY THE CITY COUNCIL OF THE CITY OF AUSTIN:

PART 1. FINDINGS.

- (1) Texas Local Government Code Section 42.023 authorizes a city to reduce its extraterritorial jurisdiction by giving written consent by ordinance or resolution. The Austin City Charter, Article I, Section 6, provides that the City of Austin (City) may reduce its boundary by ordinance.
- (2) On October 3, 2022, the City of Manor passed Resolution 2022-16 requesting the City release approximately 48 acres of land from the City's extraterritorial jurisdiction located near 15416 Littig Road adjacent to the extraterritorial jurisdiction of the City of Manor (the area), attached as Exhibit "A".
- (3) Staff conducted a review of the extraterritorial jurisdiction release request and recommended approval of the request to release the area from the City's extraterritorial jurisdiction subject to specific environmental recommendations.
- (4) On March 1, 2023, the Environmental Commission recommended release of the area from the City's extraterritorial jurisdiction, adopting staff recommendation and an additional recommendation.
- (5) On March 14, 2023, the Planning Commission recommended release of the area from the City's extraterritorial jurisdiction, adopting staff recommendation.
- (6) In a letter dated March 21, 2023, to City Council and the Mayor, attached as Exhibit "B", the City Manager for the City of Manor has agreed to implement the environmental recommendations identified by City staff as future development requirements for the area.

PART 2. Approximately 48 acres of land located near 15416 Littig Road adjacent to extraterritorial jurisdiction of the City of Manor, attached as Exhibit "A" and incorporated as part of this ordinance, is hereby released from the City of Austin's extraterritorial jurisdiction.

PART 3. This ordinance takes effect on May 1, 2023.

P	A	SS	ED	AN	ID	AP	P	RO	V	\mathbf{FD}
	7			T TT.		1			•	

 §	\mathcal{A}	hul	ı ' /	Yhtin
			Kirk V	Watson

Kirk Watson Mayor

APPROVED:

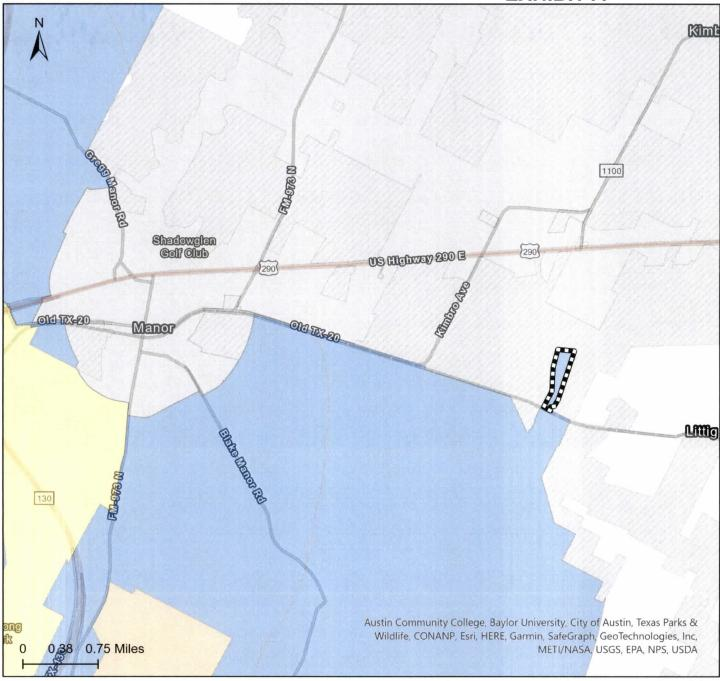
Anne L. Morgan

ATTEST:

Myrna Rios

Anne L. Morgan City Attorney Myrna Rios City Clerk

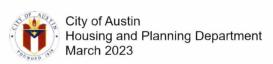
EXHIBIT A

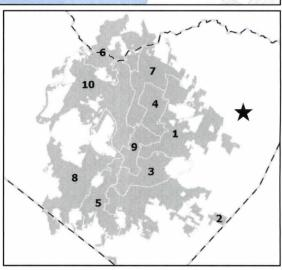


Austin/Manor ETJ Release Area CETJ-2022-0002

MANOR ETJ
MANOR FULL PURPOSE
AUSTIN FULL PURPOSE
AUSTIN LTD
AUSTIN ETJ

This product has been produced by the Housing and Planning Department for the sole purpose of geographic reference. No warranty is made by the City of Austin regarding specific accuracy or completeness. This product is for informational purposes and may not have been prepared for or be suitable for legal, engineering, or surveying purposes. It does not represent an on-the-ground survey and represents only the approximate relative location of property boundaries.





Area in relation to Council Districts

EXHIBIT B



MEMORANDUM

March 21, 2023

Via Email: andrei.lubomudrov@austintexas.gov

Andrei Lubomudrov Senior Planner City of Austin – Housing and Planning Department

RE: Proposed 48 Acre City of Austin ETJ Release to the City of Manor

Dear Mayor Kirk Watson and City Council Members,

This memorandum is provided in support of your consideration to release approximately 48 acres of ETJ to the City of Manor which will be annexed into the City of Manor's ETJ and ultimately the city limits as part of the proposed Manor Springs mixed-use development. As part of the release, City of Austin staff have recommended certain environmental conditions be upheld in the released area and the City of Manor is committed to include these provisions within the Manor Springs Planned Unit Development (PUD), Development Agreement, and any other relevant documents to honor and fulfill that request. The four (4) recommended conditions are:

- 1. Maintain City of Austin Suburban Watershed impervious cover restrictions
- 2. Provide green stormwater water quality controls to treat 100% of the water quality volume
- 3. Establish 300 ft creek setback for Cottonwood Creek
- 4. Protect existing Critical Environmental Features with 150 ft setback

Thank you for your consideration of this item and please feel free to contact me with any questions.

2 Hell

Scott Moore, City Manager