City of Mackinac Island

7358 Market Street P.O. Box 455 Mackinac Island, MI 49757

Site Plan Review Checklist Please Submit With The Application for Zoning Action

As a minimum, the following information shall be included on the site plan submitted for review and processing; more complex plans may require additional information as noted.

NOTE: The engineer, architect, planner and/or designer retained to develop the site plan shall be responsible for securing a copy of the City of Mackinac Island Zoning Ordinance (Ord. No. 479, effective November 12, 2013), which can be obtained via the City's website at www.cityofmi.org.

Site plan review requirements are primarily found within Article 4, General Provisions, and Article 20, Site Plan Review of the City Zoning Ordinance. References are provided whenever possible for the section of the Zoning Ordinance that deals with a particular item. When in doubt, refer to the Zoning Ordinance directly for required information.

For further information, contact Mr. Dennis Dombroski, City Building Official/Zoning Administrator, at (906) 847-4035.

Optional Preliminary Plan Review Informational Requirements (Section 20.03) Item Provided Not Provided or Applicable 1. Name and address of the applicant or developer, including the names and addresses of any officers of a corporation or partners of a partnership Image: Colspan="2">Image: Colspan="2">Not Provided or Applicable 2. Legal description of the property Image: Colspan="2">Image: Colspan="2">Image: Colspan="2">Image: Colspan="2">Image: Colspan="2">Not Provided or Applicable 3. Sketch drawings showing tentative site plans, property boundaries, placement of structures on the site, and nature of development Image: Colspan="2">Image: Colspan="2" 3. Sketch drawings showing tentative site plans, property boundaries,


Site Plan Informational Requirements (Section 20.04, B and C)

<u>Ge</u>	neral Information	<u>Provided</u>	Not Provided <u>or Applicable</u>
1.	Name and address of the applicant or developer, including the names and addresses of any officers of a corporation or partners of a partnership. For condominium subdivision project site plans, also include the name and address of the planner, design engineer or surveyor who designed the project layout and any interest he holds in the land.	X	
2.	Name and address of the individual or firm preparing the site plan	X	
3.	Scale of not greater than one 1 in = 20 ft for a development of not more than three acres and a scale of not less than 1 in = 100 ft for a development in excess of three acres	X	
4.	Legend, north arrow, scale, and date of preparation	X	
5.	Legal description of the subject parcel of land	X	
6.	Lot lines and general location together with dimensions, angles, and size correlated with the legal description of the property	X	
7.	Area of the subject parcel of land	X	
8.	Present zoning classification of the subject parcel	X	
9.	Written description of the proposed development operations	X	
10.	Written description of the effect, if any, upon adjoining lands and occupants, and any special features which are proposed to relieve any adverse effects to adjoining land and occupants		X
11.	A freight hauling plan shall be shown to demonstrate how	X	

11. the materials, equipment, construction debris, and any trash will be transported to and from the property, what, if any motor vehicles may be needed for the project. (Applicant is responsible for ensuring frost laws do not delay necessary actions of this plan).

3

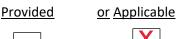
- 12. A construction staging plan shall be shown to demonstrate where and how materials, equipment, construction debris, trash, dumpsters and motor vehicles will be stored and secured during construction. This plan shall ensure the site is kept clean, show how construction debris and trash_will be controlled, and how safety issues will be secured including any necessary fencing or barriers that will be needed.
- 13. Proposed construction start date and estimated duration of construction.
- 14. Other information pertinent to the proposed development, specifically required by the Zoning Ordinance, and/or as may be determined necessary by the City Planning Commission



X













Natural Features

- 15. Location of natural features such as wood lots, streams, wetlands, unstable soils, bluff lines, rock outcroppings, and similar features (see also Section 4.26)
- 16. Topography of the site with at least two- to five-foot contour intervals
- 17. Proposed alterations to topography or other natural features
- 18. Earth-change plans, if any, as required by state law

Physical Features


- 19. Location of existing manmade features on the site and within 100 feet of the site
- 20. Location of existing and proposed principal and accessory buildings, including proposed finished floor and grade line elevations, height of buildings, size of buildings (square footage of floor space), and the relationship of buildings to one another and to any existing structures on the site
- 21. For multiple family residential development, a density schedule showing the number of dwelling units per acre, including a

dwelling schedule showing the unit type and number of each such units

- 22. Existing and proposed streets, driveways, sidewalks and other bicycle or pedestrian circulation features
- Location, size and number of on-site parking areas, service lanes, parking and delivery or loading areas (see also Section 4.16)
- 24. Location, use and size of open spaces together with landscaping, screening, fences, and walls (see also Section 4.09 and Section 4.21)
- 25. Description of Existing and proposed on-site lighting (see also Section 4.27)

Utility Information

- 26. Written description of the potential demand for future community services, together with any special features which will assist in satisfying such demand
- Proposed surface water drainage, sanitary sewage disposal, water supply and solid waste storage and disposal (see also Section 4.13)
- 28. Location of other existing and proposed utility services (i.e., propane tanks, electrical service, transformers) and utility easements (see also Section 4.13)
- 29. Written description and location of stormwater management system to be shown on a grading plan, including pre- and postsite development runoff calculations used for determination of stormwater management, and location and design (slope) of any retention/detention features (see also Section 4.



Not Provided <u>or Applicable</u>
X
X
X

Site Plan Informational (Demolition) Requirements (Section 20.04, D)

Demolition

- Site plan of property where demolition is going to take place. This plan shall include structure(s) being demolished, location of utilities, septic tanks, an itemized statement of valuation of demolition and restoration work to be performed, or other such items as may be required by the building official.
- 2. Copy of asbestos survey if required by EGLE or other state department.
- 3. Results of a pest inspection and, if necessary, a pest management plan.
- 4. Plans for restoring street frontage improvements (curb closure, sidewalk replacement, street patch, or other items as required by the building official). These items will not be required if building permits for redevelopment have been applied for or if redevelopment is planned within six months. In such case, the cash bond will be held until building permits for redevelopment are issued or improvements are complete. Completion shall not be deferred more than six months. Temporary erosion control and public protection shall be maintained during this time.
- 5. A written work schedule for the demolition project. Included in this may be, but are not limited to, street closures, building moving dates, right-of-way work, or other items as required by the building official.
- 6. Acknowledgment that if any unknown historic or archeological remains discovered while accomplishing the activity authorized by a permit granted by the City, all work must immediately stop and notification of what was discovered must be made by the applicant to the City as well as any other required offices. The City will initiate the Federal and state coordination required to determine if the remains warrant a recovery effort or if the site is eligible for listing in the National Register of Historic Places.

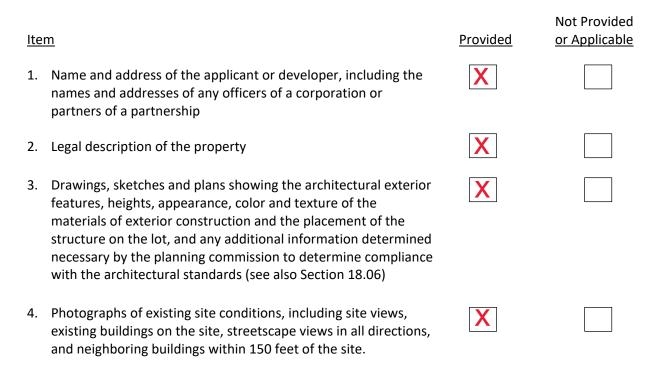
Provided	Not Provided <u>or Applicable</u>
	X
	X





5

Architectural Review Informational Requirements (Section 18.05)



6