Fiscal Year 2025 Maintenance Plan Presentation



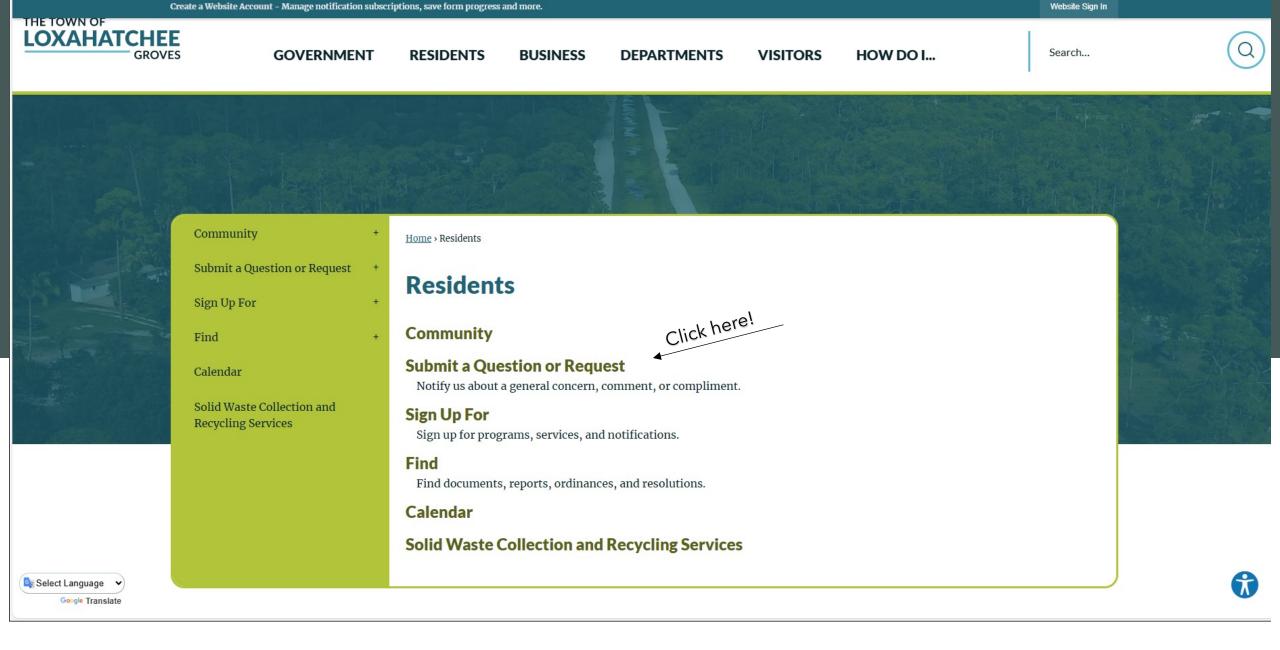
The Public Works Department has exciting plans to share regarding what is in store for FY25!

The plan we have put in place for FY25 is designed to enhance the towns infrastructure, ensure safety, and improve the overall quality of life for our residents.

Road Maintenance

The Public Works Department has exciting plans to share regarding what is in store for FY25!

- We plan to pave the remainder of South A Rd. and Collecting Canal Rd. along with the roads that were not completed in the FY23 paving plan.
- The objective is to improve the current conditions and the functionality of the towns roads.
- We urge residents to report any deficiencies found within the town via https://loxahatcheegrovesfl.gov/RequestTracker.aspx. Or by navigating to the "residents" tab and clicking on "submit a question or request" You can report things like; potholes, drainage/culvert issues, down/missing signage and road grading issues. The field staff will do their best to get all issues repaired in a timely manner and based on priority.
- Office staff has recently updated the grading schedule which will be presented to you on the following slides. The field staff intends to follow it as it is written to ensure the maintenance of the dirt roads remain well kept, however, the schedule is tentative in nature and due to weather or other unscheduled factors, the road sections and anticipated workload are subject to change without notice.



January 2025

Sunday	Monday	Tuesday	Wednesday	Thursday	Friday	Saturday	
29	30	GRADING ZONE 1 ROADS BI-WEEKLY	1 New Year's Day	2 GRADING ZONE 3 ROADS MONTHLY	3 GRADING ZONE 1 ROADS BI-WEEKLY	4	
5	6	7 GRADING ZONE 1 ROADS BI-WEEKLY	8 GRADING ZONE 2 ROADS WEEKLY	9 GRADING ZONE 4 ROADS MONTHLY	GRADING ZONE 1 ROADS BI-WEEKLY	11	
12	13	GRADING ZONE 1 ROADS BI-WEEKLY	GRADING ZONE 2 ROADS WEEKLY	16 GRADING ZONE 5 ROADS MONTHLY	GRADING ZONE 1 ROADS BI-WEEKLY	18	
19	20 Martin Luther King, Jr. Day	GRADING ZONE 1 ROADS BI-WEEKLY	GRADING ZONE 2 ROADS WEEKLY	23 GRADING ZONE 6 ROADS MONTHLY	GRADING ZONE 1 ROADS BI-WEEKLY	25	
26	27	28 GRADING ZONE 1 ROADS BI-WEEKLY	29 GRADING ZONE 2 ROADS WEEKLY	30 MAKE UP DAY	GRADING ZONE 1 ROADS BI-WEEKLY	1	
2	3	NOTICE: The above schedule is tentative in nature and due to weather or other unscheduled factors, the road sections and anticipated work load are subject to change without notice.					

^{1.} Collecting Canal - A Rd - B Rd - E Rd - G West - G East - 25th - Lower North - Folsum TOTAL 5.16 Miles

^{2. 161}st Terr N - Lakeside Dr - 40th St N - 42nd St N - 44th St N - 40 St N - 147th Ave N - 40th St N - 41st Rd N - 42nd Rd N - 43rd Rd N - Global Tr TOTAL 6.51

^{3.} Ferris Ln - Morrow Ct - W B Rd - 17th Rd N - 24th Cir N - 24th Ct N - April Dr - Forest Ln - Karen Ln - Roberts Way - Scotts Pl - Snail Tr - Timberlane

W C Rd - Williams Dr - 25th Pl N - 131 Terr N - 8th Pl N - Hyde Park Rd - Rackley Rd TOTAL 4.45 Miles

^{4. 11}th Terr - 21st Rd N - 25th Pl N - 30th Ct N - 34th Pl N - Bunny Ln - Gruber Ln - W D Rd - 11th Ln N - 12th Pl N - 13th Pl N - 14th Pl N - 22nd Rd N - 24th Ct N Edith Rd - Farley Rd - Fox Tr - Kerry Ln TOTAL 4.754 Miles

^{5. 22}nd Rd N - 23rd Ct N - 24th Ct N (E) 35th Pl N - Biddix Rd - Casey Rd - Kazee Rd - March Cir - Ian Tr TOTAL 2.502 Miles

^{6.} C Rd - Orange Ave - Tangerine - Temple - Valencia - W D Rd - Citrus - E Citrus - Loxahatchee - 6th Ct N - Jewel Ln TOTAL 4.568 Miles

February 2025

Sunday	Monday	Tuesday	Wednesday	Thursday	Friday	Saturday	
26	27	GRADING ZONE 1 ROADS BI-WEEKLY	GRADING ZONE 2 ROADS WEEKLY	30 MAKE UP DAY	GRADING ZONE 1 ROADS BI-WEEKLY	1	
2	3	4 GRADING ZONE 1 ROADS BI-WEEKLY	5 GRADING ZONE 2 ROADS WEEKLY	GRADING ZONE 3 ROADS MONTHLY	7 GRADING ZONE 1 ROADS BI-WEEKLY	8	
9	10	GRADING ZONE 1 ROADS BI-WEEKLY	GRADING ZONE 2 ROADS WEEKLY	GRADING ZONE 4 ROADS MONTHLY	GRADING ZONE 1 ROADS BI-WEEKLY	15	
16	17 Presidents Day	GRADING ZONE 1 ROADS BI-WEEKLY	19 GRADING ZONE 2 ROADS WEEKLY	GRADING ZONE 5 ROADS MONTHLY	GRADING ZONE 1 ROADS BI-WEEKLY	22	
23	24	GRADING ZONE 1 ROADS BI-WEEKLY	26 GRADING ZONE 2 ROADS WEEKLY	27 GRADING ZONE 6 ROADS MONTHLY	GRADING ZONE 1 ROADS BI-WEEKLY	1	
2	3	NOTICE: The above schedule is tentative in nature and due to weather or other unscheduled factors, the road sections and anticipated					

work load are subject to change without notice.

^{1.} Collecting Canal - A Rd - B Rd - E Rd - G West - G East - 25th - Lower North - Folsum TOTAL 5.16 Miles

^{2. 161}st Terr N - Lakeside Dr - 40th St N - 42nd St N - 44th St N - 40 St N - 147th Ave N - 40th St N - 41st Rd N - 42nd Rd N - 43rd Rd N - Global Tr TOTAL 6.51

^{3.} Ferris Ln - Morrow Ct - W B Rd - 17th Rd N - 24th Cir N - 24th Ct N - April Dr - Forest Ln - Karen Ln - Roberts Way - Scotts Pl - Snail Tr - Timberlane

W C Rd - Williams Dr - 25th Pl N - 131 Terr N - 8th Pl N - Hyde Park Rd - Rackley Rd TOTAL 4.45 Miles

^{4. 11}th Terr - 21st Rd N - 25th Pl N - 30th Ct N - 34th Pl N - Bunny Ln - Gruber Ln - W D Rd - 11th Ln N - 12th Pl N - 13th Pl N - 14th Pl N - 22nd Rd N - 24th Ct N Edith Rd - Farley Rd - Fox Tr - Kerry Ln TOTAL 4.754 Miles

^{5. 22}nd Rd N - 23rd Ct N - 24th Ct N (E) 35th Pl N - Biddix Rd - Casey Rd - Kazee Rd - March Cir - Ian Tr TOTAL 2.502 Miles

^{6.} C Rd - Orange Ave - Tangerine - Temple - Valencia - W D Rd - Citrus - E Citrus - Loxahatchee - 6th Ct N - Jewel Ln TOTAL 4.568 Miles

March 2025

Sunday	Monday	Tuesday	Wednesday	Thursday	Friday	Saturday
23	24	GRADING ZONE 1 ROADS BI-WEEKLY	GRADING ZONE 2 ROADS WEEKLY	GRADING ZONE 6 ROADS MONTHLY	GRADING ZONE 1 ROADS BI-WEEKLY	1
2	3	4 GRADING ZONE 1 ROADS BI-WEEKLY	5 GRADING ZONE 2 ROADS WEEKLY	6 GRADING ZONE 3 ROADS MONTHLY	7 GRADING ZONE 1 ROADS BI-WEEKLY	8
9	10	GRADING ZONE 1 ROADS BI-WEEKLY	GRADING ZONE 2 ROADS WEEKLY	GRADING ZONE 4 ROADS MONTHLY	GRADING ZONE 1 ROADS BI-WEEKLY	15
16	17	GRADING ZONE 1 ROADS BI-WEEKLY	19 GRADING ZONE 2 ROADS WEEKLY	GRADING ZONE 5 ROADS MONTHLY	GRADING ZONE 1 ROADS BI-WEEKLY	22
23	24	GRADING ZONE 1 ROADS BI-WEEKLY	26 GRADING ZONE 2 ROADS WEEKLY	GRADING ZONE 6 ROADS MONTHLY	GRADING ZONE 1 ROADS BI-WEEKLY	29
30	31	NOTICE: The above schedul	e is tentative in nature and c	due to weather or other unso	heduled factors, the road se	ctions and anticipated work

load are subject to change without notice.

^{1.} Collecting Canal - A Rd - B Rd - E Rd - G West - G East - 25th - Lower North - Folsum TOTAL 5.16 Miles

^{2. 161}st Terr N - Lakeside Dr - 40th St N - 42nd St N - 44th St N - 40 St N - 147th Ave N - 40th St N - 41st Rd N - 42nd Rd N - 43rd Rd N - Global Tr TOTAL 6.51

^{3.} Ferris Ln - Morrow Ct - W B Rd - 17th Rd N - 24th Cir N - 24th Ct N - April Dr - Forest Ln - Karen Ln - Roberts Way - Scotts Pl - Snail Tr - Timberlane

W C Rd - Williams Dr - 25th Pl N - 131 Terr N - 8th Pl N - Hyde Park Rd - Rackley Rd TOTAL 4.45 Miles

^{4. 11}th Terr - 21st Rd N - 25th Pl N - 30th Ct N - 34th Pl N - Bunny Ln - Gruber Ln - W D Rd - 11th Ln N - 12th Pl N - 13th Pl N - 14th Pl N - 22nd Rd N - 24th Ct N Edith Rd - Farley Rd - Fox Tr - Kerry Ln TOTAL 4.754 Miles

^{5. 22}nd Rd N - 23rd Ct N - 24th Ct N (E) 35th Pl N - Biddix Rd - Casey Rd - Kazee Rd - March Cir - Ian Tr TOTAL 2.502 Miles

^{6.} C Rd - Orange Ave - Tangerine - Temple - Valencia - W D Rd - Citrus - E Citrus - Loxahatchee - 6th Ct N - Jewel Ln TOTAL 4.568 Miles

April 2025

Sunday	Monday	Tuesday	Wednesday	Thursday	Friday	Saturday	
30	31	GRADING ZONE 1 ROADS BI-WEEKLY	2 GRADING ZONE 2 ROADS WEEKLY	3 GRADING ZONE 3 ROADS MONTHLY	4 GRADING ZONE 1 ROADS BI-WEEKLY	5	
6	7	8 GRADING ZONE 1 ROADS BI-WEEKLY	9 GRADING ZONE 2 ROADS WEEKLY	GRADING ZONE 4 ROADS MONTHLY	GRADING ZONE 1 ROADS BI-WEEKLY	12	
13	14	GRADING ZONE 1 ROADS BI-WEEKLY	GRADING ZONE 2 ROADS WEEKLY	17 GRADING ZONE 5 ROADS MONTHLY	GRADING ZONE 1 ROADS BI-WEEKLY	19	
20	21	GRADING ZONE 1 ROADS BI-WEEKLY	GRADING ZONE 2 ROADS WEEKLY	24 GRADING ZONE 6 ROADS MONTHLY	GRADING ZONE 1 ROADS BI-WEEKLY	26	
27	28	GRADING ZONE 1 ROADS BI-WEEKLY	GRADING ZONE 2 ROADS WEEKLY	GRADING ZONE 3 ROADS MONTHLY	GRADING ZONE 1 ROADS BI-WEEKLY	3	
4	5	NOTICE: The above schedule is tentative in nature and due to weather or other unscheduled factors, the road sections and anticipated work load are subject to change without notice.					

^{1.} Collecting Canal - A Rd - B Rd - E Rd - G West - G East - 25th - Lower North - Folsum TOTAL 5.16 Miles

^{2. 161}st Terr N - Lakeside Dr - 40th St N - 42nd St N - 44th St N - 40 St N - 147th Ave N - 40th St N - 41st Rd N - 42nd Rd N - 43rd Rd N - Global Tr TOTAL 6.51

^{3.} Ferris Ln - Morrow Ct - W B Rd - 17th Rd N - 24th Cir N - 24th Ct N - April Dr - Forest Ln - Karen Ln - Roberts Way - Scotts Pl - Snail Tr - Timberlane

W C Rd - Williams Dr - 25th Pl N - 131 Terr N - 8th Pl N - Hyde Park Rd - Rackley Rd TOTAL 4.45 Miles

^{4. 11}th Terr - 21st Rd N - 25th Pl N - 30th Ct N - 34th Pl N - Bunny Ln - Gruber Ln - W D Rd - 11th Ln N - 12th Pl N - 13th Pl N - 14th Pl N - 22nd Rd N - 24th Ct N Edith Rd - Farley Rd - Fox Tr - Kerry Ln TOTAL 4.754 Miles

^{5. 22}nd Rd N - 23rd Ct N - 24th Ct N (E) 35th Pl N - Biddix Rd - Casey Rd - Kazee Rd - March Cir - Ian Tr TOTAL 2.502 Miles

^{6.} C Rd - Orange Ave - Tangerine - Temple - Valencia - W D Rd - Citrus - E Citrus - Loxahatchee - 6th Ct N - Jewel Ln TOTAL 4.568 Miles

May 2025

Sunday	Monday	Tuesday	Wednesday	Thursday	Friday	Saturday	
27	28	GRADING ZONE 1 ROADS BI-WEEKLY	GRADING ZONE 2 ROADS WEEKLY	1 GRADING ZONE 3 ROADS MONTHLY	2 GRADING ZONE 1 ROADS BI-WEEKLY	3	
4	5	6 GRADING ZONE 1 ROADS BI-WEEKLY	7 GRADING ZONE 2 ROADS WEEKLY	8 GRADING ZONE 4 ROADS MONTHLY	9 GRADING ZONE 1 ROADS BI-WEEKLY	10	
11	12	GRADING ZONE 1 ROADS BI-WEEKLY	14 GRADING ZONE 2 ROADS WEEKLY	15 GRADING ZONE 5 ROADS MONTHLY	16 GRADING ZONE 1 ROADS BI-WEEKLY	17	
18	19	GRADING ZONE 1 ROADS BI-WEEKLY	GRADING ZONE 2 ROADS WEEKLY	GRADING ZONE 6 ROADS MONTHLY	GRADING ZONE 1 ROADS BI-WEEKLY	24	
25	26 Memorial Day	GRADING ZONE 1 ROADS BI-WEEKLY	28 GRADING ZONE 2 ROADS WEEKLY	29 MAKE UP DAY	GRADING ZONE 1 ROADS BI-WEEKLY	31	
1	2	NOTICE: The above schedule is tentative in nature and due to weather or other unscheduled factors, the road sections and anticipated work load are subject to change without notice.					

^{1.} Collecting Canal - A Rd - B Rd - E Rd - G West - G East - 25th - Lower North - Folsum TOTAL 5.16 Miles

^{2. 161}st Terr N - Lakeside Dr - 40th St N - 42nd St N - 44th St N - 40 St N - 147th Ave N - 40th St N - 41st Rd N - 42nd Rd N - 43rd Rd N - Global Tr TOTAL 6.51

^{3.} Ferris Ln - Morrow Ct - W B Rd - 17th Rd N - 24th Cir N - 24th Ct N - April Dr - Forest Ln - Karen Ln - Roberts Way - Scotts Pl - Snail Tr - Timberlane W C Rd - Williams Dr - 25th Pl N - 131 Terr N - 8th Pl N - Hyde Park Rd - Rackley Rd TOTAL 4.45 Miles

^{4. 11}th Terr - 21st Rd N - 25th Pl N - 30th Ct N - 34th Pl N - Bunny Ln - Gruber Ln - W D Rd - 11th Ln N - 12th Pl N - 13th Pl N - 14th Pl N - 22nd Rd N - 24th Ct N Edith Rd - Farley Rd - Fox Tr - Kerry Ln TOTAL 4.754 Miles

^{5. 22}nd Rd N - 23rd Ct N - 24th Ct N (E) 35th Pl N - Biddix Rd - Casey Rd - Kazee Rd - March Cir - Ian Tr TOTAL 2.502 Miles

^{6.} C Rd - Orange Ave - Tangerine - Temple - Valencia - W D Rd - Citrus - E Citrus - Loxahatchee - 6th Ct N - Jewel Ln TOTAL 4.568 Miles

June 2025

Sunday	Monday	Tuesday	Wednesday	Thursday	Friday	Saturday	
1	2	GRADING ZONE 1 ROADS BI-WEEKLY	4 GRADING ZONE 2 ROADS WEEKLY	5 GRADING ZONE 3 ROADS MONTHLY	6 GRADING ZONE 1 ROADS BI-WEEKLY	7	
8	9	GRADING ZONE 1 ROADS BI-WEEKLY	GRADING ZONE 2 ROADS WEEKLY	GRADING ZONE 4 ROADS MONTHLY	GRADING ZONE 1 ROADS BI-WEEKLY	14	
15	16	GRADING ZONE 1 ROADS BI-WEEKLY	18 GRADING ZONE 2 ROADS WEEKLY	19 GRADING ZONE 5 ROADS MONTHLY	GRADING ZONE 1 ROADS BI-WEEKLY	21	
22	23	GRADING ZONE 1 ROADS BI-WEEKLY	25 GRADING ZONE 2 ROADS WEEKLY	26 GRADING ZONE 6 ROADS MONTHLY	GRADING ZONE 1 ROADS BI-WEEKLY	28	
29	30	1 GRADING ZONE 1 ROADS BI-WEEKLY	2 GRADING ZONE 2 ROADS WEEKLY	3 GRADING ZONE 3 ROADS MONTHLY	GRADING ZONE 1 ROADS BI-WEEKLY	5	
6	7	NOTICE: The above schedule is tentative in nature and due to weather or other unscheduled factors, the road sections and anticipated work load are subject to change without notice.					

^{1.} Collecting Canal - A Rd - B Rd - E Rd - G West - G East - 25th - Lower North - Folsum TOTAL 5.16 Miles

^{2. 161}st Terr N - Lakeside Dr - 40th St N - 42nd St N - 44th St N - 40 St N - 147th Ave N - 40th St N - 41st Rd N - 42nd Rd N - 43rd Rd N - Global Tr TOTAL 6.51

^{3.} Ferris Ln - Morrow Ct - W B Rd - 17th Rd N - 24th Cir N - 24th Ct N - April Dr - Forest Ln - Karen Ln - Roberts Way - Scotts Pl - Snail Tr - Timberlane

W C Rd - Williams Dr - 25th Pl N - 131 Terr N - 8th Pl N - Hyde Park Rd - Rackley Rd TOTAL 4.45 Miles

^{4. 11}th Terr - 21st Rd N - 25th Pl N - 30th Ct N - 34th Pl N - Bunny Ln - Gruber Ln - W D Rd - 11th Ln N - 12th Pl N - 13th Pl N - 14th Pl N - 22nd Rd N - 24th Ct N

Edith Rd - Farley Rd - Fox Tr - Kerry Ln TOTAL 4.754 Miles

^{5. 22}nd Rd N - 23rd Ct N - 24th Ct N (E) 35th Pl N - Biddix Rd - Casey Rd - Kazee Rd - March Cir - Ian Tr TOTAL 2.502 Miles

^{6.} C Rd - Orange Ave - Tangerine - Temple - Valencia - W D Rd - Citrus - E Citrus - Loxahatchee - 6th Ct N - Jewel Ln TOTAL 4.568 Miles

July 2025

Sunday	Monday	Tuesday	Wednesday	Thursday	Friday	Saturday		
29	30	1 GRADING ZONE 1 ROADS BI-WEEKLY	2 GRADING ZONE 2 ROADS WEEKLY	3 GRADING ZONE 4 ROADS MONTHLY	4 Independence Day	5		
6	7	8 GRADING ZONE 1 ROADS BI-WEEKLY	9 GRADING ZONE 2 ROADS WEEKLY	GRADING ZONE 5 ROADS MONTHLY	11 GRADING ZONE 1 ROADS BI-WEEKLY	12		
13	14	GRADING ZONE 1 ROADS BI-WEEKLY	GRADING ZONE 2 ROADS WEEKLY	17 GRADING ZONE 6 ROADS MONTHLY	GRADING ZONE 1 ROADS BI-WEEKLY	19		
20	21	GRADING ZONE 1 ROADS BI-WEEKLY	GRADING ZONE 2 ROADS WEEKLY	GRADING ZONE 3 ROADS MONTHLY	GRADING ZONE 1 ROADS BI-WEEKLY	26		
27	28	GRADING ZONE 1 ROADS BI-WEEKLY	GRADING ZONE 2 ROADS WEEKLY	31 MAKE UP DAY	1 GRADING ZONE 1 ROADS BI-WEEKLY	2		
3	4		NOTICE: The above schedule is tentative in nature and due to weather or other unscheduled factors, the road sections and anticipated work load are subject to change without notice.					

^{1.} Collecting Canal - A Rd - B Rd - E Rd - G West - G East - 25th - Lower North - Folsum TOTAL 5.16 Miles

W C Rd - Williams Dr - 25th Pl N - 131 Terr N - 8th Pl N - Hyde Park Rd - Rackley Rd TOTAL 4.45 Miles

4. 11th Terr - 21st Rd N - 25th Pl N - 30th Ct N - 34th Pl N - Bunny Ln - Gruber Ln - W D Rd - 11th Ln N - 12th Pl N - 13th Pl N - 14th Pl N - 22nd Rd N - 24th Ct N Edith Rd - Farley Rd - Fox Tr - Kerry Ln TOTAL 4.754 Miles

^{2. 161}st Terr N - Lakeside Dr - 40th St N - 42nd St N - 44th St N - 40 St N - 147th Ave N - 40th St N - 41st Rd N - 42nd Rd N - 43rd Rd N - Global Tr TOTAL 6.51

^{3.} Ferris Ln - Morrow Ct - W B Rd - 17th Rd N - 24th Cir N - 24th Ct N - April Dr - Forest Ln - Karen Ln - Roberts Way - Scotts Pl - Snail Tr - Timberlane

^{5. 22}nd Rd N - 23rd Ct N - 24th Ct N (E) 35th Pl N - Biddix Rd - Casey Rd - Kazee Rd - March Cir - Ian Tr TOTAL 2.502 Miles

^{6.} C Rd - Orange Ave - Tangerine - Temple - Valencia - W D Rd - Citrus - E Citrus - Loxahatchee - 6th Ct N - Jewel Ln TOTAL 4.568 Miles

August 2025

Sunday	Monday	Tuesday	Wednesday	Thursday	Friday	Saturday	
27	28	GRADING ZONE 1 ROADS BI-WEEKLY	GRADING ZONE 2 ROADS WEEKLY	31 MAKE UP DAY	1 GRADING ZONE 1 ROADS BI-WEEKLY	2	
3	4	5 GRADING ZONE 1 ROADS BI-WEEKLY	6 GRADING ZONE 2 ROADS WEEKLY	7 GRADING ZONE 3 ROADS MONTHLY	8 GRADING ZONE 1 ROADS BI-WEEKLY	9	
10	11	GRADING ZONE 1 ROADS BI-WEEKLY	GRADING ZONE 2 ROADS WEEKLY	14 GRADING ZONE 4 ROADS MONTHLY	GRADING ZONE 1 ROADS BI-WEEKLY	16	
17	18	GRADING ZONE 1 ROADS BI-WEEKLY	GRADING ZONE 2 ROADS WEEKLY	21 GRADING ZONE 5 ROADS MONTHLY	GRADING ZONE 1 ROADS BI-WEEKLY	23	
24	25	GRADING ZONE 1 ROADS BI-WEEKLY	27 GRADING ZONE 2 ROADS WEEKLY	28 GRADING ZONE 6 ROADS MONTHLY	GRADING ZONE 1 ROADS BI-WEEKLY	30	
31	1	NOTICE: The above schedule is tentative in nature and due to weather or other unscheduled factors, the road sections and anticipated work load are subject to change without notice.					

^{1.} Collecting Canal - A Rd - B Rd - E Rd - G West - G East - 25th - Lower North - Folsum TOTAL 5.16 Miles

6. C Rd - Orange Ave - Tangerine - Temple - Valencia - W D Rd - Citrus - E Citrus - Loxahatchee - 6th Ct N - Jewel Ln TOTAL 4.568 Miles

^{2. 161}st Terr N - Lakeside Dr - 40th St N - 42nd St N - 44th St N - 40 St N - 147th Ave N - 40th St N - 41st Rd N - 42nd Rd N - 43rd Rd N - Global Tr TOTAL 6.51

^{3.} Ferris Ln - Morrow Ct - W B Rd - 17th Rd N - 24th Cir N - 24th Ct N - April Dr - Forest Ln - Karen Ln - Roberts Way - Scotts Pl - Snail Tr - Timberlane

W C Rd - Williams Dr - 25th Pl N - 131 Terr N - 8th Pl N - Hyde Park Rd - Rackley Rd TOTAL 4.45 Miles

^{4. 11}th Terr - 21st Rd N - 25th Pl N - 30th Ct N - 34th Pl N - Bunny Ln - Gruber Ln - W D Rd - 11th Ln N - 12th Pl N - 13th Pl N - 14th Pl N - 22nd Rd N - 24th Ct N Edith Rd - Farley Rd - Fox Tr - Kerry Ln TOTAL 4.754 Miles

^{5. 22}nd Rd N - 23rd Ct N - 24th Ct N (E) 35th Pl N - Biddix Rd - Casey Rd - Kazee Rd - March Cir - Ian Tr TOTAL 2.502 Miles

September 2025

Sunday	Monday	Tuesday	Wednesday	Thursday	Friday	Saturday
31	1 Labor Day	2 GRADING ZONE 1 ROADS BI-WEEKLY	GRADING ZONE 2 ROADS WEEKLY	4 GRADING ZONE 3 ROADS MONTHLY	5 GRADING ZONE 1 ROADS BI-WEEKLY	6
7	8	9 GRADING ZONE 1 ROADS BI-WEEKLY	GRADING ZONE 2 ROADS WEEKLY	11 GRADING ZONE 4 ROADS MONTHLY	GRADING ZONE 1 ROADS BI-WEEKLY	13
14	15	GRADING ZONE 1 ROADS BI-WEEKLY	17 GRADING ZONE 2 ROADS WEEKLY	18 GRADING ZONE 5 ROADS MONTHLY	19 GRADING ZONE 1 ROADS BI-WEEKLY	20
21	22	GRADING ZONE 1 ROADS BI-WEEKLY	24 GRADING ZONE 2 ROADS WEEKLY	25 GRADING ZONE 6 ROADS MONTHLY	GRADING ZONE 1 ROADS BI-WEEKLY	27
28	29	GRADING ZONE 1 ROADS BI-WEEKLY	1 GRADING ZONE 2 ROADS WEEKLY	GRADING ZONE 3 ROADS MONTHLY	3 GRADING ZONE 1 ROADS BI-WEEKLY	4
5	6		le is tentative in nature and o	due to weather or other unso	cheduled factors, the road se	ctions and anticipated work

^{1.} Collecting Canal - A Rd - B Rd - E Rd - G West - G East - 25th - Lower North - Folsum TOTAL 5.16 Miles

W C Rd - Williams Dr - 25th Pl N - 131 Terr N - 8th Pl N - Hyde Park Rd - Rackley Rd TOTAL 4.45 Miles

4. 11th Terr - 21st Rd N - 25th Pl N - 30th Ct N - 34th Pl N - Bunny Ln - Gruber Ln - W D Rd - 11th Ln N - 12th Pl N - 13th Pl N - 14th Pl N - 22nd Rd N - 24th Ct N Edith Rd - Farley Rd - Fox Tr - Kerry Ln TOTAL 4.754 Miles

^{2. 161}st Terr N - Lakeside Dr - 40th St N - 42nd St N - 44th St N - 40 St N - 147th Ave N - 40th St N - 41st Rd N - 42nd Rd N - 43rd Rd N - Global Tr TOTAL 6.51

^{3.} Ferris Ln - Morrow Ct - W B Rd - 17th Rd N - 24th Cir N - 24th Ct N - April Dr - Forest Ln - Karen Ln - Roberts Way - Scotts Pl - Snail Tr - Timberlane

^{5. 22}nd Rd N - 23rd Ct N - 24th Ct N (E) 35th Pl N - Biddix Rd - Casey Rd - Kazee Rd - March Cir - Ian Tr TOTAL 2.502 Miles

^{6.} C Rd - Orange Ave - Tangerine - Temple - Valencia - W D Rd - Citrus - E Citrus - Loxahatchee - 6th Ct N - Jewel Ln TOTAL 4.568 Miles

October 2025

1. Collecting Canal - A Rd - B Rd - E Rd - G West - G East - 25th - Lower North - Folsum TOTAL 5.16 Miles

W C Rd - Williams Dr - 25th Pl N - 131 Terr N - 8th Pl N - Hyde Park Rd - Rackley Rd TOTAL 4.45 Miles

5. 22nd Rd N - 23rd Ct N - 24th Ct N (E) 35th Pl N - Biddix Rd - Casey Rd - Kazee Rd - March Cir - Ian Tr TOTAL 2.502 Miles

6. C Rd - Orange Ave - Tangerine - Temple - Valencia - W D Rd - Citrus - E Citrus - Loxahatchee - 6th Ct N - Jewel Ln TOTAL 4.568 Miles

Edith Rd - Farley Rd - Fox Tr - Kerry Ln TOTAL 4.754 Miles

2. 161st Terr N - Lakeside Dr - 40th St N - 42nd St N - 44th St N - 40 St N - 147th Ave N - 40th St N - 41st Rd N - 42nd Rd N - 43rd Rd N - Global Tr TOTAL 6.51

3. Ferris Ln - Morrow Ct - W B Rd - 17th Rd N - 24th Cir N - 24th Ct N - April Dr - Forest Ln - Karen Ln - Roberts Way - Scotts Pl - Snail Tr - Timberlane

4. 11th Terr - 21st Rd N - 25th Pl N - 30th Ct N - 34th Pl N - Bunny Ln - Gruber Ln - W D Rd - 11th Ln N - 12th Pl N - 13th Pl N - 14th Pl N - 22nd Rd N - 24th Ct N

Sunday	Monday	Tuesday	Wednesday	Thursday	Friday	Saturday
28	29	GRADING ZONE 1 ROADS BI-WEEKLY	1 GRADING ZONE 2 ROADS WEEKLY	2 GRADING ZONE 3 ROADS MONTHLY	GRADING ZONE 1 ROADS BI-WEEKLY	4
5	6	7 GRADING ZONE 1 ROADS BI-WEEKLY	8 GRADING ZONE 2 ROADS WEEKLY	9 GRADING ZONE 4 ROADS MONTHLY	GRADING ZONE 1 ROADS BI-WEEKLY	11
12	13	GRADING ZONE 1 ROADS BI-WEEKLY	15 GRADING ZONE 2 ROADS WEEKLY	16 GRADING ZONE 5 ROADS MONTHLY	GRADING ZONE 1 ROADS BI-WEEKLY	18
19	20	GRADING ZONE 1 ROADS BI-WEEKLY	GRADING ZONE 2 ROADS WEEKLY	GRADING ZONE 6 ROADS MONTHLY	GRADING ZONE 1 ROADS BI-WEEKLY	25
26	27	GRADING ZONE 1 ROADS BI-WEEKLY	29 GRADING ZONE 2 ROADS WEEKLY	30 MAKE UP DAY	GRADING ZONE 1 ROADS BI-WEEKLY	1
2	3		le is tentative in nature and o	due to weather or other unso	cheduled factors, the road se	ctions and anticipated work

November 2025

Sunday	Monday	Tuesday	Wednesday	Thursday	Friday	Saturday	
26	27	GRADING ZONE 1 ROADS BI-WEEKLY	GRADING ZONE 2 ROADS WEEKLY	30 MAKE UP DAY	GRADING ZONE 1 ROADS BI-WEEKLY	1	
2	3	4 GRADING ZONE 1 ROADS BI-WEEKLY	5 GRADING ZONE 2 ROADS WEEKLY	6 GRADING ZONE 3 ROADS MONTHLY	7 GRADING ZONE 1 ROADS BI-WEEKLY	8	
9	10	11 Veteran's Day	GRADING ZONE 2 ROADS WEEKLY	GRADING ZONE 4 ROADS MONTHLY	GRADING ZONE 1 ROADS BI-WEEKLY	15	
16	17	18 GRADING ZONE 1 ROADS BI-WEEKLY	19 GRADING ZONE 2 ROADS WEEKLY	GRADING ZONE 5 ROADS MONTHLY	GRADING ZONE 1 ROADS BI-WEEKLY	22	
23	GRADING ZONE 6 ROADS MONTHLY	GRADING ZONE 1 ROADS BI-WEEKLY	GRADING ZONE 2 ROADS WEEKLY	27 Thanksgiving Day	28 Day After Thanksgiving Day	GRADING ZONE 1 ROADS BI-WEEKLY IF REQUIRED	
30	1	NOTICE: The above schedule is tentative in nature and due to weather or other unscheduled factors, the road sections and anticipated work load are subject to change without notice.					

1. Collecting Canal - A Rd - B Rd - E Rd - G West - G East - 25th - Lower North - Folsum TOTAL 5.16 Miles

2. 161st Terr N - Lakeside Dr - 40th St N - 42nd St N - 44th St N - 40 St N - 147th Ave N - 40th St N - 41st Rd N - 42nd Rd N - 43rd Rd N - Global Tr TOTAL 6.51

3. Ferris Ln - Morrow Ct - W B Rd - 17th Rd N - 24th Ctr N - 24th Ct N - April Dr - Forest Ln - Karen Ln - Roberts Way - Scotts Pl - Snail Tr - Timberlane

W C Rd - Williams Dr - 25th Pl N - 131 Terr N - 8th Pl N - Hyde Park Rd - Rackley Rd TOTAL 4.45 Miles

4. 11th Terr - 21st Rd N - 25th Pl N - 30th Ct N - 34th Pl N - Bunny Ln - Gruber Ln - W D Rd - 11th Ln N - 12th Pl N - 13th Pl N - 14th Pl N - 22nd Rd N - 24th Ct N Edith Rd - Farley Rd - Fox Tr - Kerry Ln TOTAL 4.754 Miles

5. 22nd Rd N - 23rd Ct N - 24th Ct N (E) 35th Pl N - Biddix Rd - Casey Rd - Kazee Rd - March Cir - Ian Tr TOTAL 2.502 Miles

6. C Rd - Orange Ave - Tangerine - Temple - Valencia - W D Rd - Citrus - E Citrus - Loxahatchee - 6th Ct N - Jewel Ln TOTAL 4.568 Miles

December 2025

Sunday	Monday	Tuesday	Wednesday	Thursday	Friday	Saturday
30	1	GRADING ZONE 1 ROADS BI-WEEKLY	GRADING ZONE 2 ROADS WEEKLY	4 GRADING ZONE 3 ROADS MONTHLY	5 GRADING ZONE 1 ROADS BI-WEEKLY	6
7	8	9 GRADING ZONE 1 ROADS BI-WEEKLY	GRADING ZONE 2 ROADS WEEKLY	11 GRADING ZONE 4 ROADS MONTHLY	GRADING ZONE 1 ROADS BI-WEEKLY	13
14	15	GRADING ZONE 1 ROADS BI-WEEKLY	17 GRADING ZONE 2 ROADS WEEKLY	18 GRADING ZONE 5 ROADS MONTHLY	19 GRADING ZONE 1 ROADS BI-WEEKLY	20
21	22	GRADING ZONE 1 ROADS BI-WEEKLY	24 Christmas Eve	25 Christmas Day	GRADING ZONE 1 ROADS BI-WEEKLY	27
28	29	GRADING ZONE 1 ROADS BI-WEEKLY	GRADING ZONE 2 ROADS WEEKLY	1 GRADING ZONE 3 ROADS MONTHLY	GRADING ZONE 1 ROADS BI-WEEKLY	3
4	5		le is tentative in nature and o	due to weather or other unso	cheduled factors, the road se	ctions and anticipated work

^{1.} Collecting Canal - A Rd - B Rd - E Rd - G West - G East - 25th - Lower North - Folsum TOTAL 5.16 Miles

^{2. 161}st Terr N - Lakeside Dr - 40th St N - 42nd St N - 44th St N - 40 St N - 147th Ave N - 40th St N - 41st Rd N - 42nd Rd N - 43rd Rd N - Global Tr TOTAL 6.51

^{3.} Ferris Ln - Morrow Ct - W B Rd - 17th Rd N - 24th Cir N - 24th Ct N - April Dr - Forest Ln - Karen Ln - Roberts Way - Scotts Pl - Snail Tr - Timberlane

W C Rd - Williams Dr - 25th Pl N - 131 Terr N - 8th Pl N - Hyde Park Rd - Rackley Rd TOTAL 4.45 Miles

^{4. 11}th Terr - 21st Rd N - 25th Pl N - 30th Ct N - 34th Pl N - Bunny Ln - Gruber Ln - W D Rd - 11th Ln N - 12th Pl N - 13th Pl N - 14th Pl N - 22nd Rd N - 24th Ct N Edith Rd - Farley Rd - Fox Tr - Kerry Ln TOTAL 4.754 Miles

^{5. 22}nd Rd N - 23rd Ct N - 24th Ct N (E) 35th Pl N - Biddix Rd - Casey Rd - Kazee Rd - March Cir - Ian Tr TOTAL 2.502 Miles

^{6.} C Rd - Orange Ave - Tangerine - Temple - Valencia - W D Rd - Citrus - E Citrus - Loxahatchee - 6th Ct N - Jewel Ln TOTAL 4.568 Miles

Canal Maintenance

Public Works have heard your complaints and are taking the appropriate action! The staff is diligently working on enhancing the mowing schedule which will be posted to the towns website once completed. The staff intends to follow it as it is written to ensure the maintenance of our canals, its banks and ditches are well kept.

- Regular mowing of the canals, canal banks and drainage ditches will continue, but in a more orderly fashion to prevent the overgrowth and ensure proper water flow.
- The Canal Maintenance crew is managing the overgrowth along the roadways to maintain clear visibility in attempt to prevent any obstruction.
- The Canal Maintenance crew is continuing their efforts in clearing the invasive vegetation growing within our swales and canal banks throughout the town.




Canal Bank Restoration

The Canal Bank Restoration crew will continue to repair the failing canal banks throughout the town by reinforcing them as needed.

Canal bank restoration includes but is not limited to;

- ❖ The removal of trash and debris from within our canals
- Maintaining and enhancing our canal systems
- Utilizing fabric materials like mirafi paper to reinforce the soil and prevent erosion
- Repairing roads to their original state, or better
- Repairing the damage caused to the road edges and the removal of the excessive dirt building up.

The Public Works Department has contracted Odum's SOD to assist us in laying SOD on canal banks to expediate work progress.



Catch Basins

The Public Works Department is in the process of obtaining quotes to install catch basins throughout the town for drainage purposes.



Culvert Repairs and Replacements


The Road Maintenance and Canal Restoration crews have successfully assessed existing drainage culvert locations throughout the town and have prioritized the culverts that need immediate attention / remediation.

The field staff will continue to evaluate and identify additional culvert needs such as;

- Installing them at the correct elevations per the standards
- Extensions, repairs and replacements

The locations requiring immediate attention are as follows:

- Bunny Ln.
- Folsom Rd. & 25th St. N.
- Kerry Ln.
- F Rd. and Collecting Canal Rd.
- W. B Rd.



Street Signage and Roadway Markings

The field staff plans on continuing the efforts to replace road signs throughout our town. The main priority of the Public Works Department is the safety of our residents. Staff have recently completed a sign inventory and have ordered the required signage in preparation for FY25. The following is scheduled;

- Updating and replacing the speed limit signs and revamping the road striping along Okeechobee Blvd. between Folsom Rd. and A Rd. Doing so will enhance the visibility to drivers and ensure compliance.
- Field staff will remove and replace additional signage such as stop signs, speed limit signs, R/W signs and horse crossing signs, as the budget is permitted.

In good faith effort to keep up with the high demand, the Public Works Department is entertaining the idea of implementing a best interest contract to assist us in moving forward with the work described above.

Pump Station Site Improvements

The public Works Department is working on enhancing the canal pump stations.

The plans include repairing the floor, installing ventilation, updating the current telemetry systems, installing cameras and lighting as the budget allows.



Vehicle / Equipment Maintenance

The Public Works Department is proposing to implement a best interest contract with Al's Auto Repair of Loxahatchee. This contract is set to go before council on August 6, 2024.

Implementing this contract will ensure the department has the time and available funds to proceed with other scheduled projects that the budget permits.



Upcoming Special Projects

Staff has tentative plans to completely restore Hyde Park Rd. drainage swales.

The staff also plans to develop and implement conservation plans to maintain the road and its surrounding environment.

A well-implemented conservation plan supports environmental health, promotes sustainable development, and enhances quality of life for people and wildlife alike.

The Public Works Department is also working on replacing the PBCFR Emergency Vehicle Warning Signs. Doing so will ensure the safety of all parties involved.

Equestrian Trails

The Public Works Department is looking into improving the towns Equestrian Trails and expanding them per the residents' requests.

The office staff looks forward to hearing any additional requests you may have. If you should have any implementation, please submit your requests utilizing the link below.

https://loxahatcheegrovesfl.gov/RequestTracker.asp



Annual Work Plan

This presentation covers majority of the departments annual work plan. Additional tasks that are in the works are as follows:

- Livestock Waste Management
- Solid Waste Management
- Facilities Maintenance and Landscape
- Water control structure repairs
- Routine culvert inspections and cleanings
- Routine canal cleanings

Current Fiscal Year Work

Within FY24, the department has made great progress with the maintenance of the town! The staff has completed the following tasks:

- Tree removal in preparation of the FY24 road paving project
- Rebuilt and widen roads in preparation for the FY24 road paving project
- Cutbacks on exotic vegetation
- Hedging and mulching
- Reinforcement of canal banks
- Asphalt repairs
- Roadway and slope mowing on canal banks
- Canal gate maintenance

Office Staff

The office staff has worked diligently internally on the following:

- Ensuring the record keeping is up to date regarding the work that the field staff has completed such as vehicle maintenance, town maintenance, etc.
- * Established strong relationships with the residents and contractors of the town to ensure effective communication
- Negotiated contracts with vendors
- Auctioning of surplus equipment through Royal Auction Group
- Future equipment purchases based off state and local government contracts
- Uncovering and organizing the records of the history of the Loxahatchee Groves Water Control District

Public Works Contact Information

If you would like to contact us with any questions or concerns, please do so!

Rgallant@loxahatcheegrovesfl.gov - Director

(561) - 277 - 2151

<u>Clower@loxahatcheegrovesfl.gov</u> - Superintendent

(561) - 807 - 6673

<u>Lcollegio@loxahatcheegrovesfl.gov</u> - Coordinator

(561)807 - 6671

Contract information can also be found on the town's website $\underline{www.loxahatcheegrovesfl.gov}$. Navigate to Departments \rightarrow Public Works \rightarrow Staff Directory.