Below are the historical and architectural characteristics of 14344 La Rinconada Drive, Los Gatos, CA 95032 for your review.

At A Glance

- The construction date of 1938 is incorrect; the correct date is at least 1940. The first proof I have of a structure is a 1948 aerial photograph from the California Room in the MLK library..
- 14344 was originally a part of a different lot, likely 14330, that was split on May 15, 1939.
- Lewis & Myrtle Bird owned 14344 La Rinconada since at least 1970; other records were too difficult to locate.
- 14344's original APN was 408-03-018, not the current value of 409-14-019. I am
 unsure why this is the case; the former value yields no results in any system I could
 find.
- The only permitted work on 14344 listed on the Property Record was the addition of the pool in 1998.
- Los Gatos did not have jurisdiction over 14344 La Rinconada Dr. until the '70s (around 1973?). Consequently, the Los Gatos library had no information on the property whatsoever, and the San Jose library had very few resources available that were of any use just a single tax record and an aerial photograph in 1948.
- The original construction style was Craftsman.
- On Google Earth you can see that in May of 2011 the brick, siding, and front door were changed as well as new windows. In 2013 you can see the new siding on the front of the house. See pictures below.


Data Points	Sources	Date Acquired
Aerial Photographs	UCSB aerial photography collection	2024.05.18
	San Jose MLK California Room (1948 only)	
Side by Side Aerial Photographs	Cropped and resized by Will Maynard	2024.05.18
Property Record	Santa Clara County Assessor's Office	2024.06.13
1989 Quitclaim Deed	Santa Clara County Recorder's Office	2024.06.13

An aerial photograph from July 31, 1939 shows that there is no structure on the property.

Contrary to government records, the house was not built in 1938.




An aerial photograph from September 26, 1948 shows the main structure on the property.



Side By Side Aerial Photographs

14344's approximate property lines are highlighted in beige.



The <u>Property Record</u> shows that the house was built in 1938. However, we know this is not the case from the previous photos.

I was directed to the Clerk Recorder's office so that I could build out an ownership history for the house. I tried to do this but hit roadblocks. The previous owners were Douglas Maynard (my father), Myrtle Bird, and Lewis Bird & Myrtle Bird (held in trust).

The earliest record that appeared to be relevant I could find for the property with Lewis Bird was a <u>Quitclaim Deed</u> dated November 9, 1989. This includes a summary of a lot split on May 15, 1939. The measurements detailed in the summary seem to match our property:

Portion of Lot 2 of Rinconada Acres Tract No. 106 Map of La Rinconada acres: filed May 15, 1939 Vol. 3 of Maps, page 58, Santa Clara County Records, described as follows:

Beginning at a point in the Easterly line of La Rinconada Drive, said point being the common corner of Lot No. 2, and Lot No. 1 of the above described Tract, thence S.69°12′F. along the dividing line between Lot No.2 and 1, 266.68 feet to the Southeast corner of Lot No.2; thence along the Easterly line of Lot No.2, North 20°48′E., 81.47 feet to a point in the Easterly line of Lot No.2; thence N.69°12′W. 266.68 feet to the Easterly line of La Rinconada Drive, thence along said Easterly line S.20°48′W. 81.47 feet to the point of beginning.

14344 La Rinconada is attributed as built in 1938, but with the lot split, it didn't exist as a separate parcel on its own at this time. While I'm not positive, I believe 14344 was originally part of 14330 – this would have made the original lot an even acre of land and would explain the oddly deep lots of both properties.

Looking at the two aerial photos, we can see that the property at 14330 saw dramatic construction changes between 1939 and 1948. In 1939, there was nothing on the lot other than trees. By 1948, the currently-standing 1320 SF house was erected – according to Zillow, this was built in 1941.

14344 could not have been built before 1940.

Lewis & Myrtle Bird owned the property since at least 1970.

I attempted to track down past owners in hopes of finding more information about when the structure might have been completed, but was unable to trace anything beyond 1970. Records from 1970 onward are organized by grantee / grantor last names in alphabetical order. I used this information to find all records of Lewis & Myrtle Bird but didn't see the acquisition of 14344 La Rinconada in these records - just the sale of it to my father in 1995.

Records prior to 1970, however, are organized chronologically instead of by grantee names. Since I don't know the dates of transfer, it seemed that the only way I'd track down the previous records was going to be to parse thousands of pages of microfilm looking for the Bird family.

The APN changed at some point.

The <u>Property Record</u> has an original APN of 408-03-018. This has a strikeout on the bottom right corner of the document and was replaced with the current APN of 409-14-019.

The original APN yielded no results in any system I accessed. Perhaps this was the APN of the original property before the lot split. It's more of a curiosity than anything else and doesn't appear to be useful on its own at this time.

Google street View May 2011



Google Street View 2013



Documents for your review. All will be uploaded and numbered.

File #	Filename Description		Source Date	Date Found	
01	c-5750_285-91.tif	Aerial Photograph of the neighborhood in 1939 Flight CIV-285-91 UCSB Aerial Photography	1939.07.31	2023.05.18	
02	SCAN1085.JPG	Scan of an aerial photograph of the neighborhood in 1948 Flight 2-173 San Jose MLK Public Library, California Room	1948.09.26	2023.05.18	
03	civ-1956_6r-48.tif	Aerial Photograph of the neighborhood in 1956 Flight CIV-6R-48 UCSB Aerial Photography	1956.06.09	2023.05.18	
04	14344 Rinconada 1939-2024.png	Side-by-side comparison of aerial photographs 1, 2, & 3 Google Maps Satellite image added for reference Images rotated, resized, and cropped with highlight of property Compiled by Will Maynard		2024.05.18	
05	Polk's 1967 Hilton & Helen.jpg	Photo of the 1967 Polk's Los Gatos City Directory Shows Hilton & Helen Bird living at 14344 La Rinconada Dr. San Jose MLK Public Library, California Room	1967	2024.05.18	
06	News_ArticleEvening_News_publi shed_as_SAN_JOSE_NEWSSep tember_14_1961p34.pdf	_NEWSSep		2024.05.18	
07	1978 Tax Roll.jpeg 1978 Tax Record showing Lewis & Myrtle Bird in 14344 Rinconada		1978	2024.05.18	
08	Screenshot 2024-05-19 at 17.28.26.png	Excerpt from a 1957 Mercury News article listing 14344 for rent	1957.04.14	2024.05.19	
09	Los_Gatos_Times_Saratoga_Observ er_MonJun_81959pdf	Newspaper clipping showing a James Billingsley as the resident of 14344 La Rinconada; whether tenant or owner is unknown	1959.06.08	2024.05.19	
100	News_ArticleSan_Jose_Mercury_ News_published_as_San_Jose_Mer cury- NewsApril_14_1957p34.pdf	Source for #08	1957.04.14	2024.05.18	


- Per aerial photography, the main structure at 14344 La Rinconada Dr. did **not** exist in 1939, contrary to the information available on sites like Zillow listing construction as 1938.
- The structure did exist by 1948.
- The home was purchased from Myrtle Bird in 1995 by Douglas Maynard, my father.
- Lewis & Myrtle Bird owned the home since at least 1978, though they were in Campbell in 1961 [citation misplaced; news article mentioned them in Campbell]
- They had family in the area; Jack Bird & Hilton Bird. Hilton lived at the end of the street, at 14300 La Rinconada Dr. before moving into 14344.
- 14344 was a rental property for some time; at least in 1957. Occupied by James Billingsley in 1959.
- Because this area was annexed by Los Gatos in the 70s, Los Gatos Public Library had no documents relevant to the history of the home (Sanborn maps, etc.); visited the LG library on 7/12 and found nothing.



01. Aerial Photo of Neighborhood



02. Scan of Aerial Photo in 1948



03. Aerial Photo of Neighborhood 1956



04. Aerial Photos

	T COMPA	BENDER ANN HISZSO KENNEDY	SHEATOGA CREEK HIS TO	
		BINDER ANN 117 -HELENITA (WID NM) H10250 KEMNEDY 1-HELENITA (WID NM) H10250 KEMNEDY		
FRID 1-25		HELENITA (MID RD (LG) RD (LG) LDUIS A (CLARA M) PETD HISO46 LDUIS A (CLARA M) PETD HISO46	WENT EFEC HIS MAN MAN	TILE S (CLAIRE J) INTOLE OAVID NG CO) HE 303 ESTRELITA
W 10 10 10				CAVID OF CO) HI 393 ESTEE
		LINDA AV (LG) ELEC TECH	BIRON VIEGIL O MILORD	
Marin W F. III		LINDA AV (LG) LINDA AV (LG) BING VN K (DARLENE) ELEC TECH BECKHAN (NSTRUMENT HIGGS EDBETS	BIAGN VIEGL O (ALLORED N WEST INGROUSE WILLIAMS A LONG STREET OF THE STREET OF T	(C) L (LOS GATOS UNHOLSTED
100		BECKHAN	BIRR, WILSON & - No. 1	AMES JOSE R SHEAM G (ELIZ WI ENG W
Marin to 1 th		DA (C) DA (C) BINGER GARL E (GRAGE G)	Graziani Asst W DW	TTLE WENDUNE MILL HILLBOOM
W. S. S. S. S. S. S. S.		BINGER	Member of New Pres	(LG) KENNETH L (LA YERNE) :
Difference in a second	100	GENTIST GOS-IG TWONY BLOG SOS-IG TST	change, Pacific Coak Shock of 1547 Saratoga av. San Joseph Street From Western Joseph Street, Tel 283-5030 at 81 Joseph	TER REMNETH L CLA VERNET .
Charles of City	W4 -	216 5 187 ST	Street From West and Joseph ter, Tel 253-5030	STITER KENNETH L TEN VERNET S
16 to 2 1 H		SAN JOSE SEEPHONE 293-2666 TELEPHONE 293-2666	tor Tol Ore Weston loss b	
Ullian Division	1	HOZD PERSHING AV		KENNE COUNTY CENTRAL FIRE
DRIFT CO.	Calling 1	3AN JOSE 393-2441	DINZA HAYMONO (SUE)	CL SAS GAY AV ICI
10 M 1 M 1 M	I III	TELEPHONE 293-2441 TELEPHONE 293-2441 TELEPHONE E (LOIS J) HI3801	(LG) CHAPEL H312 BALES	
Pr. 24 W. 1 10	O aso			BIVANS JOHN E THE JOHN THE
WIN # 1.0	9	DIERCE RO (S) DEE MRS DPR TREND HAIR FASHIONS DEE MRS DPR TREND HAIR FASHIONS	BISBY CHARLES A (BERTHA) MISSON ROSELEAF A (BERTHA) MED BISCHOFF RICHD (MAGIJANE) MED KARL AV (MS) —ROBT C (VIRGINIA) MED	
100 m F R		-OFF MRS OPR TREND THE	BISCHOFF RICHD IN LA ILLE	VARIAN ASSOCS HIBROZ MC
AR INC. III	N AS		KARL AV CHEL	AU CO
All the training	1 4 5	BINI LAWRENCE G (MABEL) (LARRY SERVICE GARAGE) HIGGO WESTMONT	ROBT C (VIRGINIA	BIX FURNITURE CHI FURN PAIN
The call in C. H.		SERVICE GARAGE	SURGICAL HER ALL SLEEN	REMOVERS SODE MC GLINCY
100 ms - m 1 160	3 6		KARL AV (MS)	REMOVERS SOLE MC GLINCY REMOVERS WHICH PITTA C BIXLER MARTIN (HANNA) REY
	0 5	BINKLEY T C RISTO HI CLY ENG	BISHOP BLAIN D REV (BETTY) PASTOR CALVARY BAPTITY KENNEDY RD (LG)	
100 (A) (C) 7 (V)	N		PASTOR CALL	BICHRUM MARTINE
10 M		- WHI L RISSYD TO THE DRIVER	KENNEDY RD (LG)	COROUTS!
COLUMN TO THE PARTY OF THE PART	286-2660 N STREETS,	BINLEY HERBERT P (YVONNE) DRIVER	KENNEDY RD (LG)	LOUIS CAROL A DEC WED
E W. I. W.	87		HZ80 LAS MIDANI	BUORNSON CT (5)
W 100 1 1 1 1 1 1 1 1 1 1 1 1 1 1 1 1 1		MILTON AV (C) BINNS MARGT STUDT READ RADEORD DR	BISHOP GRANT CHEVROLET CO (L.S.) BISHOP AUTO DLB CO (L.S.) BISHOP STATE ROLLS (L.S.) BISHOP GRANT R (BEURN)	MAL (GRACE) (GLENN)
West of the Control o	® 6 €	BINNS MARGT STUDY HEAV	BISHOP I AUTO DLA INCO ID	REALTOR) H12144 LARK
	200	(C) CARRY SCH	measure and the state of the st	THOS (SHARUMI HATE DOY
Annual Control of	T 408	BINZ LUCILLE MRS TOME T) SLEMM BIONDICH MARK J (MARY T) SLEMM	BISHOP GRANT R IBEVERLES FI BISHOP CHEVROLET COI HING SUNSET DR (S)	APT 18
BUT TO I WE	3 2	BIONDICH MARK J CHARLES		BLABON AUDREY V RZOAGO
	4.2	FORD MTRS H18920 EASTON PL	SUNSET DR (S) HINE SULCER SE	(5)
mu and a	-	(5)	JUHN R CHETTY 11 SPLICE	-LILLIAN B (WID WALTER
MA 10 J 40	1 Tel (0)	-PATRICIA M STUDT FOOTHILL RIB920	H161 M MILTON AV (C)LYLLE D (JOAN) EMPLOCKED H20338 CRAIGEN CTD (CKED)	WILLIAMS AV (S) -WALLACE (CAROL) H124
		EASTON PL (S)		DR (LG)
	2 4 3 1	BIONDO SARAH (WID DOMINIC) R18914	H20338 CRAIGEN CIR (8)	BACH DORIS MRS H REAR
0.07.0	ONE WEST	AFTON AV (5)		AV (C)
10 10 100	He		(FE)	- APK SEE ALSO BLOCK
O W I W	H H B		PAUL R JR (EVELYN K) SLIM	BYRLE OFC WER CAMPBE
W B 177		PLMB H REAR 14300 LA RINCONADA	THE THE THE THE	R2265 S WINCHESTER
	TELE		RAY DR (LG)	-CARL T (MAYME E) RET
1 × × × × × × ×		CONNIE MAS DENTAL ASST DR JACK M	BI SNETT BERNARD J (PATRICE)	MILTON AV (C)
		CHANBERLAIN RI956 A WHITE GAKS	THES LIMEAN SYSTEMS HIGH	-D E MACH HIBSA UNTO
J. 17 1 280	Z F &	(c)		WHILE WIED BY DEEDN W
		ERNEST B RETO H19366 OVERLOOK RD	BISON STEVEN (SUSAN) HIEL VILLE	APT 3
		(LG)	(LG)	EDNA (WID JAKE) (CI
11 111	7	HILTON (HELEN) LAB PERMANENTE	BISORDI DINO PISYLVIA ELEC	
12 1 13)	3 #	H14344 LA RINCONADA AV (LG)	PRES SEGUDIA MIGE H1950 H	BELGATOS RD (LG)
W. J. 11.	2	JOSEPH W (LOIS) PSYCHOLOGIST	REAL DR (S)	EL1Z M MRS H18240
20 1 10	0	COUNTY HOSP HI2579 NORTHAMPTON	BISSELL BETSY MRS OFC SEC	GATOS RD (MS)
W. J. Ch.		CT (S)		HAROLD R PNTR R24:
#11/			HAZELWOOD ELEM SCH R SAN	(1.6)
E / (E)		JUDSON (SANDRA) AGT PROVIDENT	BUFORD L JR (BETTY D) DATA	
27 0		MUT INS HEA MONTGOMERY AV (LG)	PROCESSING CONSULTANT HIS	K D HIGI TOWNE TE
10 1 10		BIRDSALL BARBARA E STUDT H13646	IONE CT (S)	KAE MRS H768 JEAN
40 1 10		RIVERDALE CT (S)	DAVID (SHIRLEY) HA960 HAT	M KENNETH F (JANIS'
E 100			*** ** C1 *** *	VIA ENCANTADA S'
10 / 16	X • • • • • • • • • • • • • • • • • • •	CLAUDE R (EILEEN J) ENG LOCKHEET	DWIGHT M (GERALDINE E) P	BLACK KNIGHT THE
		H13646 RIVERDALE CT (5)	HEIZGI CANYON VIEW OR	RESTR 1781 WINC
0.6		BIRDWELL EUG F (HELEN) ACCT HZ63	HEIZOI CANTON VIEW ON	BLACK M DIRECT DA
100		CALLE LOLITA ST (LG)	BISSETT WM (DOROTHY) CARRI	BLACK M RIBOST RAV
		BIRK SEE ALSO BERKE BIRKES BURKE	H265 WREN WY (C)	-ROBT J (ARDELLE
		AND BURKS	BISTOR E F HISO FULTON ST	HEZZ ROSALTE C
			1	FORM ILTO
100		EUG D (JUDITH) APPRAISER FIRST	10074	ALUMINUM H1275
		SAV & LOAN HOSA JEFFREY AV (C)		21 (3)
		BIRKELAND STEVE P (LUCILE N)	RANCH CIR (S)	WARREN G IDODE
		REALTOR HIBBI EL SOLYO AV (C)	MARCUS K DENTIST 14459	ATR LINES HIGH
7. 1	TOTAL PROPERTY.	BIRKES HAZEL H570 UNIVERSITY AV	WAY (S)	The Irel HIS
		(LG) APT 12	BITTINGER H M H14650 DK	BLACK WATCH IN A
		BIDVETT OFF WAR	211111111111111111111111111111111111111	COCTA-
		BIRKETT SEE ALSO BURKET AND	BITTLE SEE ALSO RIDDLE	CRUZ AY (LG)
		BURKITT	BITTLE SEE ALSO BLOOM	CHUZ AV (1 C)

05. Telephone Directory




06. News Article Evening News Published as San Jose News – September 14, 1961

CANAVERO JOSEPH H LOTTIE B 3520 UNION AV, SAN JOSE CA 95124	409-25-023 3006	119	LA	RINCONADA LOS	DR GATOS	6050L 8950	1750	2270719 62	R112 01
ROBINSON WILBUR J EVELYN M 123 LA RINCONADA DR, LOS GATOS CA 95030	409-25-024 3006	123	LA	RINCONADA LOS	DR GATOS	6050L 7900	1750	2636141 64	R112 01
BIRD CLARENCE L ALMA P 0 BOX 276, CAMPBELL CA 95008	409-14-021 62042	14294	LA	RINCONADA	DR	1900L 325		3715796 69	R18 01
BIRD C L ALMA N P O BOX 276, CAMPBELL CA 95008	409-14-023 62042	14300	LA	RINCONADA	DR	2350L 325		1349448 57	R18 01
PIPER RICHARD ET AL 1654 HILLSDALE AV, SAN JOSE CA 95124	409-14-024 62042	14301	LA	RINCONADA	DR	10225L 4475	E07E0	5842912 11/15/77	R18 01
BIRD CLARENCE L NADINE P 0 BOX 276, CAMPBELL CA 95008	409-14-022 62042	14314	LA	RINCONADA	DR	SALE_AMT= 2350L 325	58750	3885016 70	R18 01

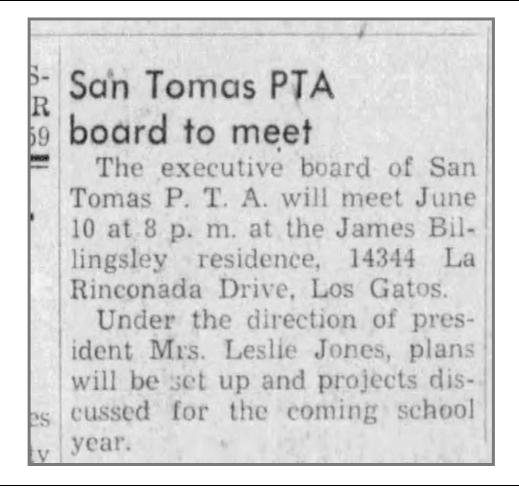
MP 1978-79 STREET	(SITUS) INDE	EX	COUNTY OF SANTA CLARA			PAGE	137
OWNERS NAME MAILING ADDRESS	PARCEL NO.	STREET NO.	CITY	IMPRVMT	EXEMPTION	RECORDERS NO DATE 5867989	ZONE USE R18
14330 LA RINCONADA DR, LOS GATOS CA 95030	409-14-020 62042	14330	LA RINCONADA DR	3500L 2625			01
PAGAN ANTONIO C CARMEN R 14333 LA RINCONADA DR, LOS GATOS CA 95030	409-14-025 62042	14333	LA RINCONADA DR	3225L 2200	1750	1266310 56	R18
HAYES ORVILLE JEWELL 3637 SNELL AV NO 151, SAN JOSE CA 95136	409-14-026 62042	* 14335	LA RINCONADA DR	3375L 1375		1527108 58	R18 01
BIRD LEWIS T MYRTLE M 14344 LA RINCONADA DR, LOS GATOS CA 95030	409 - 14-019 62042	14344	LA RINCONADA DR	3500L 2800		3223375 67	R18 01
PFAHNL JOSEPH W 14345 LA RINCONADA DR, LOS GATOS CA 95030	409-14-027 62042	14345	LA RINCONADA DR	49 00 0 5675	L 1750	5263548 76	R18 01
SCHWERTMAN JAMES A 14350 LA RINCONADA DR, LOS GATOS CA 95030	409-14-018 62042	14350	LA RINCONADA DR	38251 7150 SALE AMT			R18 01
FISHER GREGORY K 14355 LA RINCONADA DR, LOS GATOS CA 95030	409-14-028 62042	14355	LA RINCONADA DR	34751 1475	L	5184664	R18 01
HERTMAN JOHN W FLORENCE	409-14-029 62042	14365	LA RINCONADA DR	2500 3700	L 1750	1340797 0 57	R18 01
14365 LA RINCONADA DR, LOS GATOS CA 95030	02042			7700		E07E74E	018

07. Owners Names




08. Screenshot 2024-05-19 at 17.28

https://www.newspapers.com/image/696801232



Newspapers™



10. News Article San Jose Mercury News published as San Jose Mercury News- April 14, 1957