# ATTACHMENT G



DATE: April 7, 2022

AGENDA ITEM #

#### AGENDA REPORT

Meeting Date: April 7, 2022

**Subject**: 4350 El Camino Real – New Multiple-Family Development

**Prepared by:** Radha M. Hayagreev, Consulting Senior Planner

**Reviewed by:** Steve Golden, Interim Planning Service Manager

Laura Simpson, Interim Community Development Director

City Attorney's Office

Initiated by: Angela and Gregory Galatolo, Property Owner and Applicant

#### RECOMMENDATION:

Recommend denial to the City Council of Multiple-Family Design Review, Conditional Use Permit, Vesting Tentative Map, Density Bonus and Development incentives Application for 19-D-01, 19-UP-01 and 19-SD-01 – 4350 El Camino Real per the findings and conditions contained in the resolution.

#### **ATTACHMENTS:**

- A. Draft Resolution with Findings 2022\_XX
- B. Initial Study and Mitigated Negative Declaration, duly noticed and circulated
- C. Comments received and responses to comments for the IS-MND
- D. Complete Streets Study Session Reports and Minutes (August 28, 2019, and October 23, 2019) and PC Study session minutes (October 18, 2018)
- E. Modified Story Pole Plan, on-site Story Pole Installation and Story Pole Certification.
- F. Density Bonus Report and letter
- F1: Cover letter (March 9, 2022)
- G. Architectural plan set
- H. Project Consistency letter
- I. Project Completeness letter per Permit Streamlining Act
- J. Santa Clara County Fire Department Comments / Conditions
- K. Public Correspondences
- L. Public notice map
- M. Draft Conditions of Approval exhibit

#### **ENVIRONMENTAL REVIEW:**

The Notice of Intent to Adopt the Initial Study/Mitigated Negative Declaration (IS/MND) for the 4350 El Camino Real Residential Project was circulated for 30 days from January 11, 2022, through February 14, 2022. The City received two comment letters for the draft IS/MND during the 30-day public comment period from:

- Mountain View Los Altos School District (February 1, 2022)
- California Department of Transportation (Caltrans) (February 9, 2022)

Copies of these comment letters are included in Attachment-C. Attachment C also provides a summary of the written comments with responses to the environmental issues raised. No text revisions to the IS/MND are required.

The comments received do not raise any significant new information or substantial evidence in light of the whole record to warrant recirculation of the MND or preparation of an Environmental Impact Report per CEQA Guidelines 15064 and 15073.5. The City Council will review and consider the comments and responses prior to making a decision on the project. City Council adoption of the MND and Mitigation and Monitoring Program will be required to approve the project, but no action on the MND is required if the City Council decides to disapprove the project. Refer to Attachment B and C of this staff report for more details.

## **PROJECT LOCATION:**

The project site is a 0.66-acre parcel located at 4350 El Camino Real, which is at the southeast corner of the intersection of El Camino Real and Los Altos Avenue in northern Los Altos. The Assessor's Parcel number for the project site is 167-11-041.

The site is currently occupied by a gasoline service station, surface parking, and perimeter landscaping. The gasoline service station includes a 1,466 square-foot gasoline service station building comprising a convenience market and an auto repair shop and there are pump islands for outdoor fueling covered by canopies.

## PROJECT DESCRIPTION:

The project site is designated as 'Thoroughfare Commercial' in the General Plan and zoned CT (Commercial Thoroughfare.) The project proposes to demolish the existing gasoline service station buildings, and pump islands and canopies, and remove the asphalt paving and landscaping, and the underground fuel and oil storage tanks, and construct a new five-story residential building with two below-ground parking levels.

The Applicant requests approval applications for Design Review, Conditional Use permit, and a Tentative Parcel Map for a new multiple-family development on a 0.66-acre (28,562 sq. ft.) site at 4350 El Camino Real. The proposal includes 47 for-sale condominium units in 53.85 feet tall, five-story building with two levels of underground parking and a ground level common area at the rear of the building. The proposed design provides 40 new market-rate condominium residences, and seven affordable residences. The Project unit distribution includes ten one-bedroom, 32 two-bedroom, and 5 three-bedroom units. The one-bedroom units would range in size from 580 to 774 square feet, the two-bedroom units would range from 767 to 1,449 square feet, and the three-bedroom units would range from 1,023 to 1,675 square feet.

With regards to common space and private open space, the project includes new street trees planted in park strips along the El Camino Real and Los Altos Avenue frontages and landscape areas between the sidewalks and unit entrances on the ground floor, as well as perimeter landscaping along the southern and eastern property lines. A courtyard area that includes seating areas and raised planters is located on the ground floor of the building and provides approximately 12,359 square feet of common open space for project residents. Each unit provides approximately 64 square feet of private open

space in the form of either a balcony or patio. The conceptual architectural site plans, elevation and landscape plans are shown in Attachment-G of this staff report.

#### **BACKGROUND:**

#### SB330

Development project applications submitted after January 1, 2020 are subject to SB-330, the Housing Crisis Act of 2019. The application was submitted on December 27, 2018; therefore, the project is not considered an SB-330 project.

## Story Pole Installation

On January 26, 2021, the City Council approved a modified story pole installation for this project. The modified story pole installation that was approved requires the applicant to install and certify four poles and three balloons. The modified plan also required billboard signs to be installed on-site printed with QR codes that when scanned with a mobile device, opened walkthrough 3D elevation models of the proposed project that the applicant was to publish on the internet. The details of the modified story pole and billboard signs are available in Attachment-E, E1 and E2.

On February 13, 2022, the applicant installed all the approved story poles per the approved exemption plans.

On February 15, 2022, staff received a certified story pole installation for three of the six required story poles as verified by the Applicant's civil engineer/surveyor, also part of Attachment E.

On February 21, 2022, staff conducted a site visit to also confirm that only three of the story poles were installed on site. Staff also observed an inconsistency with the approved billboard signs since the installed billboard signs did not have the required QR codes as approved by the City Council and there was no link to the 3D walkthroughs.

On February 25, 2022, staff received final certification of all of the required story poles (see Attachment E).

On March 24, 2022, staff received confirmation that the billboard signs had an illegible QR code that did not link to the 3D model/walkthroughs per the approved story pole modification plan.

On March 29, 2022, staff received a communication from the applicant that one of the story poles had fallen.

On March 31, 2022, staff received confirmation that a revised QR code was placed on the billboard sign per the requirements and properly linked to the 3D models/walk throughs (Attachment E1 and E2).

## Planning Commission Study Session

On October 18, 2018, the Planning Commission conducted a study session to receive the project proposal and provide early feedback to the applicant on the project proposal. Detailed minutes of the study session is available for review in Attachment D.

## Complete Streets Commission

On October 23, 2019, the Complete Streets Commission (CSC) held a duly noticed public meeting to consider the Project. Pursuant to Section 14.78.090 of the Zoning Code, an application for City Council design review shall be subject to a multimodal transportation review and recommendation to the Planning Commission and City Council by the Complete Streets Commission as part of the approval process in order to assess potential project impacts to various modes of transportation such as but not limited to bicycle, pedestrian, parking, traffic impacts on public streets, and/or public transportation. The CSC members expressed the following concerns regarding the project which in turn have been reflected in the draft Conditions of Approval in Attachment B, which are recommended if the project is approved.

- 1. Install a "STOP" sign and stop bar at the garage exit to advise motorists to STOP before exiting the driveway.
- 2. The outbound garage ramp shall have a maximum slope of 2 percent within 20 feet of the top of the ramp.
- 3. No parking shall be permitted along the El Camino Real Street frontage.
- 4. The truck loading space shall be no less than ten (10) feet wide by twenty-five (25) feet long.
- 5. The loading space shall be accessible from a public street, and it shall not interfere or conflict with the driveway for the below-grade parking garage.
- 6. Replace existing shelter with a new VTA standard shelter (17' Full Back with Ad panel) consistent with VTA direction.
- 7. Locate the shelter out of the sidewalk by pushing it into the landscaping; provide a 7'x25' shelter pad consistent with VTA direction. This will improve sight distance from the driveway entrance if the driveway is not relocated
- 8. Install a new bus pad 10'x75' minimum per VTA Standards (see attachment "VTA Bus Stop Passenger Fac Standards 2010 (37)")
- 9. Remove street tree and landscaping adjacent to bus stop area consistent with VTA direction.

Following the discussion, the CSC voted 4-0 to recommend approval of the Project to the Planning Commission and City Council. The CSC agenda report and minutes is contained in Attachment D.

#### **DISCUSSION / ANALYSIS:**

## Housing Accountability Act

Pursuant to the Housing Accountability Act, Government Code Section 65589.5, if a housing development project complies with all applicable objective standards imposed by the City, then the City has limited discretion to condition the project, and it may not deny a conditional use permit or other discretionary entitlement for the project or approve the project at a lower density unless the approval authority finds that the project "would have a specific, adverse impact upon the public health or safety." A "specific, adverse impact" means "a significant, quantifiable, direct, and unavoidable

impact, based on objective, identified written public health or safety standards, policies, or conditions as they existed on the date the application was deemed complete." Here, however, the project does not comply with the City's objective standards.

The proposed project does not conform to several objective standards that are part of the Commercial Thoroughfare zoning district and the inclusionary housing obligations for unit distribution as described in various sections of this staff report. Therefore, the City has discretion to disapprove the project or condition it in a manner that would reduce density. Staff provided details of the project's inconsistencies with objective standards to the applicant in a letter dated October 22, 2021(Revised on October 23, 2022), Staff's correspondence is included in Attachment H and I.

## Zoning District and other Development Standards

Table-1 below shows the objective standards required by the Municipal code Chapter 14.50 Commercial Thoroughfare District for this proposal.

The following information summarize the project's technical details: **GENERAL PLAN DESIGNATION:** Thoroughfare Commercial

ZONING: Commercial Thoroughfare
PARCEL SIZE: 28,562 square feet (0.66-acres)

MATERIALS: Plaster, composite wood siding, glass, stone finish

material, Corten steel, metal and wood sunshade

structures on ground floor.

Table-1 Zoning Development Standard

Chapter 14.50 unless specified otherwise.	Standard	Proposed	Conforms (Yes/No)
			Notes
SITE AREA:	Min area = 20,000 sq. ft. Min. Site Frontage – 75ft.	Site area = 28.562 sq. ft. Site Frontage along El Camino Real = 109.04 ft.	Yes
DENSITY:	38 du/ acre	75 du/ac	No, unless Optional Density Bonus is Granted <sup>1</sup>
ALLOWED UNITS:	25 units	47 units (88% density bonus)	No, unless Optional density

\_\_\_

<sup>&</sup>lt;sup>1</sup> Applicant is requesting additional density bonus Per 14.28.040 E. 7. Optional Density bonus is requested. See Density bonus section and Attachment-F of this report for more details. <u>Chapter 14.28.040 E Density Bonus Standards 7. Optional density bonuses.</u> Nothing in this section shall be construed to prohibit the city from granting a density bonus greater than what is described in this section for a development that meets the requirements of this section or from granting a proportionately lower density bonus than what is required by this section for developments that do not meet the requirements of this section.

			bonus request is granted.	
AFFORDABLE HOUSING	Required 15% of base units – 4 units	Provided 7 units (4 Moderate, 3 Very-Low income)	Yes	
SETBACKS: Front yard Rear yard Side yard	0 feet 8.1		Yes Yes No	
HEIGHT: Top of roof deck	Not more than 45 feet			
HEIGHT Top of Elevator Override	Not more than 12ft above max. floor height	8ft over the roof deck.	Yes	
OPEN SPACE: Private Open Space	Optional 50 sq. ft., immediately 72.33 sq. ft on Floor, 63.87 sq. ft upper floors		Yes	
Common Open Space	For 26 to 50 units a min of 2,400 sq. ft.	6,126 sq. ft. courtyard and 6,233 sq. ft. front yard	Yes	
OFF STREET PARKING:	84 spaces <sup>4</sup>	84 spaces	Yes, parking is consistent with the Density Bonus Law's parking ratios.	
PARKING STANDARD  PARKING AISLE WIDTH	9ft by 18ft per space 26 ft for 90-degree parallel parking	9ft by 18ft  24 ft <sup>5</sup>	Yes, if Concession-2 is approved.	

As seen in Table-1 above, the project does not meet objective design standards because it exceeds the allowed density and is not entitled to the requested 88 percent density bonus as of right.

Prior to presenting this project to the city elected officials, staff has, on multiple occasions, informed the applicant via email and letters and verbal clarification the inconsistencies of the project proposal. On October 22, 2021, staff has provided an inconsistency letter to the applicant and is made available for reference in Attachment H.

<sup>&</sup>lt;sup>2</sup> CT district front setback requires minimum 50% landscaping.

<sup>&</sup>lt;sup>3</sup> Refer to page-A3.1 &A3.2 of Attachment-G Architectural Plan set of this staff report.

<sup>&</sup>lt;sup>4</sup> Density Bonus Law provisions: 0-1 BR – 1 space per unit, 2-3 BR – 1.5 spaces / unit, 4+ BR – 2.5 spaces / unit

<sup>&</sup>lt;sup>5</sup> Per Chapter 14.74.200 A. 1. Parking Standards Exhibit-A -

https://www.losaltosca.gov/sites/default/files/fileattachments/community\_development/page/41491/parking\_standa\_rds\_exhibit\_a.pdf

Since the project has not been revised to address inconsistencies and inconsistencies with zoning code development standards, the project can be denied and/or density can be reduced to be consistent with the required objective standards for projects in the CT zoning district.

## Design Control Standards (Ct District)

On September 23, 2021(revised on October 27, 2021), the Project was deemed complete as detailed in Attachment-I of this staff report. Per Ordinance number 2021-478 of the LAMC, all projects deemed complete prior to the adoption of the Objective Design Standards effective October 16, 2021, are not subject to the Objective Design Control Standards codified in Chapter 14.50.170 – Design control for the CT zoning district. Although the specific Design Control standards are not applicable to this project because the project was deemed complete before the effective date of the ordinance, there are several design review findings that the City Council needs to make such as architectural integrity and appropriate design to address mass and bulk appearances. The inconsistencies with the design review findings are discussed in the heading 'Discretionary Entitlement Review' section of this report.

#### Inclusionary Housing, Density Bonus and Unit Distribution

## **Inclusionary Housing**

The City's Affordable Housing Ordinance (LAMC Chapter 14.28.020) requires a minimum of 15 percent of the units be affordable, with a majority of the units designated as affordable at the moderate-income level and the remaining units designated as affordable at the low or very-low-income level. Under the City's Affordable Housing Ordinance, the project would require a minimum of four affordable units. The applicant is proposing forty-seven units in total, seven units are designated to be affordable units, and of those a majority of four units are dedicated to moderate-income level units and three very-low-income level units, which is consistent with the inclusionary ordinance.

#### Unit Distribution and Bedroom Count

LAMC 14.28.030.C states that: "Unless otherwise approved by the City Council, all affordable units in a project shall be constructed concurrently with market rate units, shall be dispersed throughout the project, and shall not be significantly distinguishable by size, design, construction, or materials." The project does not comply with this standard because the project's affordable units are not dispersed throughout the project, and they will be significantly distinguishable from the market rate units by size and type of unit, as indicated in the following tables:

Table-3: Dwelling Unit Summary

UNIT TYPES	Number	Size	Notes	
1 Bedroom - Total	10 (21%)	580 to 774 sf		
2 Bedroom - Total	32 (68%)	767 to 1,449 sf		
3 Bedroom - Total	5 (10%)	1,023 to 1,675 sf		
Moderate Income (4 total,	1	1-Bedroom (764 sf	Ground Level	
16 percent)				
	1	1-Bedroom 580 sf)	Third Levels	
	1	2-Bedroom (767 sf)	Second Level	
	1	2-Bedroom (767 sf)	Third Level	
Very-Low Income (3 total,	1	1- Bedroom (718 sf)	Ground Level	
12 percent)				

1	1-Bedroom (580 sf)	Second Level
1	1-Bedroom (580 sf)	Fourth Level

From the Table-3 above, there are no BMR units on the fifth floor and there are no 3-bedroom units in the BMR mix in this proposal.

See Table-4 below for the significant discrepancies between the unit sizes of the BMR units to the overall project unit sizes noting the comparison of one-bedroom and two-bedroom units between each category.

Table-4: Comparison of Below Market Rate (BMR) Unit Sizes to Overall Project

			BMR Units	Overall Project	
Number and	Percent	of	5 Units (3 VLI, 2 MI)	10	Units
1 BR Units			71% of BMR Units	21% of Total	
			100% of VLI Units		
Number and	Percent	of	2 Units (2 MI)	32	Units
2 BR Units			29% of BMR Units	68% of Total	
Number and	Percent	of	0 units	5	Units
3 BR Units			0% of BMR Units	11% of Total	
Median Size			767 Square Feet	1,326 Square Feet	

Note that of the total 89 bedrooms being proposed in the project, only 10.11 percent or 9 bedrooms are dedicated to BMR. The larger 3-bedroom unit has been excluded from the below market rate housing mix entirely. If most BMR units are dedicated to 1-2 person households, the larger families are left out in the availing a housing option through this inequitable mix.

## **Density Bonus**

Under the State's density bonus regulations (Section 65915 of the California Government Code) and the City's Affordable Housing Ordinance, the project qualifies for a density bonus based on very-low-income units if it provides at least five percent very-low-income units. With three affordable units at the very-low-income level (12 percent), the project qualifies for a density bonus of 38.75%. However, the applicant is requesting an 88% bonus, as reflected in the table below.

Table-2 – Project Density

Lot Size	28,562 square feet, or 0.656 acres		
General Plan	Thoroughfare Commercial 38 units per acre		
Zoning	Commercial Thoroughfare 38 units per acre		
Allowed Density -	Base Density 25 units		
Affordable Housing Requirement	(15%) 4 units		
Affordable Housing Provided	7 units (4 Moderate Income, 3 Very-Low Income)		
Eligible Density Bonus	38.75% =9.69 ~ 10 units		
Eligible Gross Density	35 units		
Additional Density Bonus Units	22 units		
Proposed			
Total Number Dwelling Units	47 units		
Proposed			
Percent Density Bonus Requested	88%		

In the Applicant's density bonus letter (Attachment F), the report states the 88% density bonus is necessary because: "the project provides three additional affordable housing units over the minimum City requirement, the developer's perspective that the number of overall project units is necessary to reduce the risk and provide a safety net because of the very high cost of land, the very high cost of construction trending even higher over time, and the uncertain nature of the housing market in the future when the project units will be delivered."

According to Section 14.28.040.E of the Zoning Code, the City's ordinance allows the City discretion to grant "a density bonus greater than what is described in this section for a development that meets the requirements of this section or from granting a proportionately lower density bonus than what is required by this section for developments that do not meet the requirements of this section." The granting of a larger density bonus would be in the Council's discretion. Without it, the project does not comply with the objective standards so that the Housing Accountability Act does not apply.

While the Applicant has advised the increased density bonus is necessary due to the inherent risk due to the cost of land and construction and the uncertainty of the market, the applicant has not substantiated this assertion.

Moreover, the Applicant has not identified any significant community benefit of the project that might justify a discretionary bonus. The Applicant claims that the provision of the affordable housing warrants as a community benefit which is not substantial for the requested 22-unit bonus.

As described below under the heading "Unit Distribution", the project also does not comply with the City's affordable housing requirements in that it is requires the units shall be dispersed throughout the project, and shall not be significantly distinguishable by size, design, construction, or materials. The fact that the unit type and size of the proposed affordable units is not consistent with the proportionality of the other units in the project, in violation of the City's affordable housing policies, is an additional basis to deny the applicant's request for a discretionary density bonus.

Under these circumstances, staff does not recommend granting a discretionary density bonus of 88 percent because nothing about the project warrants granting the Applicant's request.

#### Concessions

Since the project dedicates 12 percent of affordable units to very-low-income level units, pursuant to Chapter 14.28.040 of LAMC and Government Code section 65915 (2) (B), if approved the project would qualify for up to two incentives or concessions ("concessions")<sup>6</sup>. As detailed in Table-1 the project seeks a height concession and a concession for parking aisle width reduction Per Government Code 65915(d)

(1) An applicant for a density bonus pursuant to subdivision (b) may submit to a city a proposal for the specific incentives or concessions that the applicant requests pursuant to this section and may request a meeting with the city. The city shall grant the concession or incentive requested by the

-

<sup>&</sup>lt;sup>6</sup> The term "incentives or concessions" in the statute can cause confusion because it suggests that incentives and concessions are different, when in fact the entire term "incentives or concessions" refers to a single concept. For ease of reference, this report generally uses the term "concessions" instead.

applicant unless the city makes a written finding, based upon substantial evidence, of any of the following:

- (A) The concession or incentive does not result in identifiable and actual cost reductions, consistent with subdivision (k), to provide for affordable housing costs, as defined in Section 50052.5 of the Health and Safety Code, or for rents for the targeted units to be set as specified in subdivision (c).
- (B) The concession or incentive would have a specific, adverse impact, as defined in paragraph (2) of subdivision (d) of Section 65589.5, upon public health and safety or on any real property that is listed in the California Register of Historical Resources and for which there is no feasible method to satisfactorily mitigate or avoid the specific, adverse impact without rendering the development unaffordable to low-income and moderate-income households.
- (C) The concession or incentive would be contrary to state or federal law.

## Concession-1: Height

The maximum allowable height in the CT Zone is 45ft. The maximum height of the proposed project structure is 53.84 feet to the top of the roof deck (Refer to page-A3.1 &A3.2 of Attachment G Architectural Plan) set of this staff report, which is 8.84 feet over the max. allowable height.

Per chapter 14.28.040 F 1. (d) of the LAMC, the request for height increase is an on-menu concession. The height increase is within the max. allowed on-menu concession of 11ft increase as approved by the Council.

The request for the height increase does not result in adverse impact on public health or safety based on the objective standards or conditions, it is not inconsistent with State or Federal Law and can be granted if the project is approved

## Concession-2: Parking Aisle Reduction

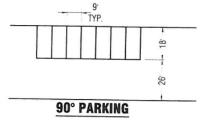


Figure-1: LAMC parking Appendix-A

The applicant requests a concession for a reduced parking aisle width of 24 feet whereas the standard parking aisle drive width for a 90-degree parking stall is 26 feet as shown in Figure-1 above, per the off-street parking standards in LAMC Appendix-A.

Per the density bonus report, "The back-up distance incentive to allow 24 feet versus the required 26 feet allows for a more economical parking garage by reducing its overall dimensions by four feet in the east/west direction and two feet in the north/south direction, which reduces construction costs of soil removal and concrete and costs of other building materials. The reduced back-up dimension is supported by the project's transportation report. The back-up distance incentive equates to an unquantified actual and specific project cost reduction."

Please find below the Garage Design summary excerpt from traffic report for clarification on the 24-foot aisle width analysis:

On each level of the parking garage, there would be four rows of parking to the west of the ramp, as well one row against the wall of the garage. On all rows, parking would be provided at 90 degrees to the main drive aisle. The drive aisles through the parking garage are shown to be 24 feet wide, which would provide sufficient room for vehicles to enter or back out of the 90-degree parking stalls. Site access and circulation were evaluated with vehicle turning movement templates for a typical AASHTO Passenger Car defined in AASHTO handbook 2011. Some examples of this type of vehicles are: 2018 Cadillac Escalade, 2018 GMC Yukon, 2018 Chevrolet Suburban, 2018 Ford Expedition, and 2018 Toyota Sequoia. The traffic report section of Attachment-B has Figure 8A and 8B which show the circulation patterns and turning templates for the proposed garage and reduced aisle widths.

The request for this reduced size in the parking garage does not result in adverse impact on public health or safety based on the objective standards or conditions, it is not inconsistent with State or Federal Law and can be granted if the project is approved.

#### General Plan

The General Plan contains goals and policies for the El Camino Real Corridor under the Special Planning Area in the Land Use Element, Community Design and Historic Resources Element, Housing Element and Economic Development Element. Together these elements discourage exclusive office use and promote inclusion residential development, encourage affordable housing projects, increased height for residential development, intensification of development to be compatible to the opposite side of the El Camino Real Corridor and streetscape improvement and pedestrian friendly streetscape designs.

Some of the Housing Element Goals are not consistent with the project proposal. Below are some Goals with which the project is inconsistent.

Goal 2, Policy 2.1.1 Encourage diversity of housing. Require diversity in the size of units for projects in mixed-use or multifamily zones to accommodate the varied housing needs of families, couples, and individuals. Affordable housing units proposed within projects shall reflect the mix of community housing needs.

In this case, however, the Below Market Rate (BMR) units are generally smaller than the market rate units in the project, and therefore do not reflect community need. As indicated above, 71% of the BMR units are one-bedroom units, which are not designed to meet the needs of more diverse household sizes.

Goal 4, Policy 4.3.2: Implement Chapter 14.28 of the Municipal Code, which defines the number of required BMR units by development size and type and requires on larger projects (greater than 10 market-rate units) that the BMR units generally reflect the size and number of bedrooms of the market rate units. Again, the project does not meet this goal.

Although the proposed project is not consistent with the above General Plan policies, it is generally consistent with the following goals and objectives of the General Plan:

Community and Historic Resources Element

- Goal 4: Policy 4.2: Evaluate site development and design to ensure consistency in site design.
- Goal 4: Policy 4.3: Evaluate development application to ensure compatibility with residential neighborhoods south of the corridor.

#### Land Use Element

Since this corridor is a six-lane arterial road with contiguous commercial development along the City's northern boundary, abutting cities of Mountain View and Palo Alto, there are significant opportunities for land use intensification and revitalization of the corridor without jeopardizing the small-town character of the community.

- Goal 4: Policy 4.1: Discourage projects, which are exclusively office uses.
- Goal 4: Policy 4.3: Encourage residential development on appropriate sites within the El Camino Real Corridor
  - Goal 4: Policy 4.4: Encourage the development of affordable housing.

Economic Development Element.

- Goal 4: Policy 4.3: Promote the development of mixed-use commercial and residential developments within the El Camino Real Area to provide housing opportunities within the community.
- Goal 4: Policy 4.5: Designate El Camino Real as the principal area of intensification of commercial and residential development.
- ED4:1. Allowing land use intensification throughout the area consistent with the land use and economic development policies outlined in the General Plan
- ED4:2. Promote the development of mixed-use commercial and residential and discourage development of exclusively office uses:
- ED4: 3. Implementing the Sherwood Gateway Specific Plan and the Thoroughfare commercial (CT) Zoning District.

#### **Parking**

Table-5 below shows the required parking standards per zoning code standards (section 14.78.080) and the parking reduction provisions pursuant to State Density Bonus Laws<sup>7</sup>

<sup>&</sup>lt;sup>7</sup> Chapter 14.28 Multiple Family Affordable Housing references two spaces per each two-bedroom unit, whereas State Law was updated January 1, 2021.

Type of unit	No. of Units	Bedroom Count	Required Parking Ratio per Zoning Code 14.74.080	Required Parking Spaces Per Zoning Code	State Law Density Bonus reduced Parking Ratio	Required Parking Spaces Per Density Bonus	Proposed parking
Three Bedrooms	5	15	2/unit	10	1.5/unit	7.5	
Two Bedrooms	32	64	2/unit	64	1.5 /unit	48	
One Bedroom	10	10	1.5/unit	15	1 /unit	10	
Guest Parking			1 per 4 units	12	None	-	
			Total Parking:	101		65.5 (66)	84

The parking spaces normally required in the Zoning Code are shown in the table above are for reference purposes only. Projects that qualify for a density bonus are entitled to the parking ratios in the Density Bonus Law, which are set forth in the table above. Using those ratios, the project is required to provide only 66 spaces, compared to the 84 spaces provided.

Each parking space is 9 feet by 18 feet, which conforms to the off-street parking code requirement.

## **Discretionary Entitlements**

Under the Housing Accountability Act, if a project complies with all applicable objective standards, the project must be approved at the density proposed, but it may be conditioned in ways that do not have the effect of a denial or reduction in project density. If the discretionary density bonus is granted, or if the project is modified to comply with the City's objective standards, conditions of approval that do not have the effect of a denial or reduction of density may be proposed so that all the findings of approval discussed in this section can be made.

#### **Design Review Permit**

Per Chapter 14.76.060 – Design Review Findings, The City Council needs to make the following findings for the approval of the Design Review Permit. As indicated above, note that because the project does not comply with all the City's objective standards, the City Council has discretion to deny the project or to approve it at a lower density based upon these findings.

A. The proposal meets the goals, policies and objectives of the general plan and any specific plan, design guidelines and ordinance design criteria adopted for the specific district or area.

Staff review: The project does not meet all the objectives standards of the zoning ordinance in the CT zoning district as detailed in Table-1 of this staff report, which is why a denial is recommended.

B. The proposal has architectural integrity and has an appropriate relationship with other structures in the immediate area in terms of height, bulk and design.

Staff review: The proposal is taller by an entire floor in relationship with the neighboring structures. Its bulk can be reduced further by articulating the vertical façade more, providing appropriate scale back using design as detailed in the design control chapter of the CT district.

C. Building mass is articulated to relate to the human scale, both horizontally and vertically. Building elevations have variation and depth and avoid large blank wall surfaces. Residential or mixed-use residential projects incorporate elements that signal habitation, such as identifiable entrances, stairs, porches, bays, and balconies.

Staff review: The vertical and horizontal articulation of the building mass can be further detailed and broken down, as addressed in the Design Control section of the CT zone. The pedestrian entrances and vehicular entrances are not detailed with elements that distinguish the spaces other than stairs and a door. The use of architectural elements can help break up the massing further in these areas and made more inviting. There are large vertical surfaces that extend five stories, that results in a more bulky appearance and massing. Design elements could be incorporated to break down these planes into smaller elements which would provide for a less bulky and less massive appearance.

D. Exterior materials and finishes convey high quality, integrity, permanence and durability, and materials are used effectively to define building elements such as base, body, parapets, bays, arcades and structural elements. Materials, finishes, and colors have been used in a manner that serves to reduce the perceived appearance of height, bulk and mass, and are harmonious with other structures in the immediate area.

Staff review: The current material and finishes include a limestone base with stone and wood siding material for most of the primary street facades. The corner of the building has a portion of the façade finished in Corten Steel panels and aluminum storefront windowpanes for the corner lobby entrance leading to the mailbox. The upper stories have vinyl windows which result in a lower quality appearance and is a less durable material than other exterior window materials available and as compared to the metal cladded windows. The rear of the building is shown to be finished in plaster. While there are several quality materials proposed, the use of these materials on the facades are not entirely serving to reduce the height, mass and bulk because of the lack of articulation and consistent visual elements to read base, body, parapets and other structural elements. The design can be articulated further to provide some relief between upper floors, body of the project and base level details.

E. Landscaping is generous and inviting, and landscape and hardscape features are designed to complement the building and parking areas, and to be integrated with the building architecture and the surrounding streetscape. Landscaping includes substantial street tree canopy, either in the public right-of-way or within the project frontage.

Staff review: Landscaping is generous and inviting, however, the project could incorporate more hardscape features at the lobbies and entrances to signify entry elements. The tree canopy is substantial along the street sides. The landscaped courtyard area could include additional amenities to be used for active and passive open space areas for the residents living in the development which may include families and children.

F. Signage is designed to complement the building architecture in terms of style, materials, colors and proportions.

Staff review: Staff has not received a signage package for review. If the project is approved, this would be a made a condition of project approval. However, most likely signs would be limited to address and directional signs.

G. Mechanical equipment is screened from public view and the screening is designed to be consistent with the building architecture in form, material and detailing.

Staff review: The rooftop mechanical and other mechanical equipment are not shown in the drawings. If the project is approved, screening of rooftop mechanical equipment could be a made a condition of project approval.

H. Service, trash and utility areas are screened from public view, or are enclosed in structures that are consistent with the building architecture in materials and detailing.

Staff review: The garbage staging area on the first floor is screened and is consistent with the building architecture.

Conclusion: Because all the foregoing findings cannot be made, staff recommends denial of the Design Review Permit.

#### **Conditional Use Permit**

With regard to Conditional Use Permit UP19-001, to approve the permit the City Council would need to find the following in accordance with Chapter 14.80.060 of the LAMC.

A. That the proposed location of the conditional use is desirable or essential to the public health, safety, comfort, convenience, prosperity, or welfare.

Staff review: Based upon the Initial Study/Negative Declaration (IS/MND) for the project, there is no evidence that the project will have an undesirable impact on the physical environment of the surrounding community.

B. That the proposed location of the conditional use is in accordance with the objectives of the zoning plan as stated in <u>Chapter 14.02</u> of this title;

Staff review: The project will not have a significant environmental impact and it will meet many of the goals and objectives of the General Plan. However, it does not comply with the City's inclusionary housing requirements, exceeds the allowed density, and as proposed does not meet all of the City's design policies and objectives, as set forth above with respect to the Design Review Permit findings. Therefore, the project does not fully comply with all the objectives set forth in Section 14.02.020 of the Los Altos Municipal Code.

C. That the proposed location of the conditional use, under the circumstances of the particular case, will not be detrimental to the health, safety, comfort, convenience, prosperity, or welfare of persons residing or working in the vicinity or injurious to property or improvements in the vicinity; Staff review: Because the project will not cause a significant environmental impact, as indicated in the IS/MND, the development of a housing project in the corner location of El Camino and Los Altos Ave. will not be detrimental to the health and safety. The project will not be injurious to property or improvements in the vicinity because of the proposed mitigated measures detailed in the IS/MND to take necessary precautions during the time of construction.

D. That the proposed conditional use will comply with the regulations prescribed for the district in which the site is located and the general provisions of <u>Chapter 14.02</u>;

Staff review: The specific use of a multi-family residential project does not fully comply with the regulations prescribed for the CT district as detailed in the staff report analysis and development standards Table-1.

Conclusion: Because all the foregoing findings cannot be made, staff recommends denial of the Conditional Use Permit.

#### Subdivision

With regard to Subdivision TM19-0001, to approve the map, the City Council would be required to determine that none of the following findings can be made, in accordance with Chapter 4, Article 1, Section 66474 of the Subdivision Map Act of the State of California:

A. The proposed subdivision is not consistent with applicable general and specific plans as specified in 65451.

Staff review: *This Finding can be made*. The proposal remains inconsistent with Housing Element Goal 2, Policy 2.1.1 and Goal 4, Policy 4.3.2. in that the proposal does meet required diversity in the size of units and that the affordable housing units are seventy one percent one-bedroom units and are generally smaller than the market rate units in the project.

B. That the design or improvement of the proposed subdivision is not consistent with applicable general and specific plans.

Staff review: *This Finding can be made*. The proposal remains inconsistent with Housing Element Goal 2, Policy 2.1.1 and Goal 4, Policy 4.3.2 because the proposal does not meet the required distribution of unit type, size and diversity of units in the affordable housing mix.

C. That the site is not physically suitable for the type of development.

Staff review: *This Finding cannot be made*. The site is physically suitable for this type of development because it is in conformance with the Thoroughfare Commercial land use designations of the General Plan, and complies with all applicable CT Zoning District site development standards excluding those exceptions otherwise approved;

D. That the site is not physically suitable for the proposed density of development.

Staff review: This Finding can be made. The site is not physically suitable for the proposed density of development because it exceeds the maximum allowable density of 45 du/acre by eighty eight percent which it is not entitled by right.

E. That the design of the subdivision or the proposed improvements are likely to cause substantial environmental damage or substantially and avoidably injure fish or wildlife or their habitat.

Staff review: *This Finding cannot be made.* The design of the subdivision and the proposed improvements would not cause substantial environmental damage, or substantially injure fish or wildlife if mitigation measures recommended in the Initial Study/Mitigated Negative Declaration ("IS/MND") prepared for the project are implemented, as indicated in the IS/MND.

F. That the design of the subdivision or type of improvements is likely to cause serious public health problems.

Staff review: *This Finding cannot be made*. The design of the subdivision will not cause serious public health problems because the site is located within an urban context and has access to urban services including sewer and water.

G. That the design of the subdivision or the type of improvements will conflict with easements, acquired by the public at large, for access through or use of, property within the proposed subdivision. In this connection, the governing body may approve a map if it finds that alternate easements, for access or for use, will be provided, and that these will be substantially equivalent to ones previously acquired by the public. This subsection shall apply only to easements of record or to easements established by judgment of a court of competent jurisdiction and no authority is hereby granted to a legislative body to determine that the public at large has acquired easements for access through or use of property within the proposed subdivision.

Staff Review: *This Finding cannot be made.* The design of the subdivision will not conflict with access easements because there are no known existing access easements encumbering this property.

Conclusion: Because all the foregoing findings cannot be made, staff recommends denial of the Subdivision Permit.

## PUBLIC NOTIFICATION AND CORRESPONDENCE:

For this meeting, a public hearing notice was published in the *Town Crier* and mailed to 332 property owners and current tenants within 1,000 feet of the site (Attachment L). A public notice billboard with color renderings was installed along the project's El Camino Real frontage and story poles to represent the walls and roof line of the building were installed in conformance with the City Council approved modified story pole installation for this project as detailed in Attachment E and discussed above.

At the time of report publication, 4 public correspondences were received and included as Attachment K. Staff will forward any additional correspondence received to the Commission.

MINUTES OF THE COMPLETE STREETS COMMISSION OF THE CITY OF LOS ALTOS, HELD ON WEDNESDAY, OCTOBER 23, 2019 AT 7:00 PM AT THE GRANT PARK COMMUNITY CENTER, 1575 HOLT AVENUE, LOS ALTOS, CALIFORNIA

PRESENT: Nadim Maluf (Chair), Stacy Banerjee, Randy Kriegh, Jenny Lam, Tom Madalena (Staff Liaison)

ABSENT: Suzanne Ambiel (Vice Chair), Paul Van Hoorickx, Herprit Mahal.

#### **PUBLIC COMMENTS**

None.

## ITEMS FOR CONSIDERATION/ACTION

#### 1. Minutes

Approve Minutes of regular meeting on August 28, 2019 Upon motion by Commissioner Banerjee, seconded by Commissioner Lam, the Commission

approved the Minutes of regular meeting on August 28<sup>nd</sup> with the following comments.
 Location of the meeting should be Los Altos City Hall – Community Chambers, not Los

• Add the following to Commissioner Reports and Comments section: City Council and CUSD held a Subcommittee meeting which included safe routes related discussion.

Approved with the following vote:

Altos Youth Center.

AYES: 4. NOES: 0. ABSTAIN:0. ABSENT: 3. Passed 4-0

#### 2. Fremont Avenue Pavement Rehabilitation

Jaime Rodriguez, City's transportation consultant, along with Daniel Leary and Anoop Admal from Bellecci and Associates presented the item to the Commission. Bellecci and Associates is the selected consultant team responsible for project design.

Commission was introduced to the project's work scope of pavement rehabilitation on Fremont Avenue, and the City's intent to take this opportunity to implement striping, signage and other safety improvements. Since a portion of the project is funded by grant from the One Bay Area Grant (OBAG) program, the project will have to go through an environmental review process with Caltrans, which is estimated to take approximately 10 months. City staff conducted a community open house prior to this meeting to give a chance for the community to look at the design and provide comments.

PowerPoint presentation included the following information:

- Map of Project Environment: predominantly residential neighborhood, few churches, Stanford medicine, and highway 85.
- Pavement Dig-out repair areas: Explanation of asphalt repair areas and indicated location of existing pedestrian pathways and crosswalks.
- City's traditional pavement rehabilitation methods and newer methods were considered for this project with the introduction of Cold in-place recycling, a more expensive but sustainable repair method.
- Bike lane considerations: A look at existing bike lane and consideration for solid green and dashed green street markings.
- Construction staging and detour route during construction.
- Project schedule:
  - o Design phase: Spring 2020.
  - o Caltrans review: Summer 2020.
  - o Project bid: Winter 2020.

City staff plans to return with this item with completed design in February 2020. City Staff seeks input from the Commission to advise design phase following the presentation.

## Question from Commission:

- What kind of topics are included in the Caltrans Review? Will there be any traffic studies?
  - O Caltrans will require types of study depending on project environment and work scope. Project close to a creek may require study for wildlife impact, excavation depth may trigger research on tribal burial areas. Traffic studies are usually only required when there are proposed changes of the roadway configuration such as lane reduction. Traffic study requirement for this project is not anticipated at this time.
- Is this one of the segments that will be looked at with the Complete Streets Master Plan? Will the work be coordinated?
  - O Concept plan line for the Complete Streets Master Plan will not include Fremont Avenue anymore since this project will take care of it.
- Will traffic accident data on Fremont Avenue be reviewed for the development of the design?
  - Yes, speed, volume and accident data has been collected and will be brought to presentation in the February meeting.
- What are the criteria that are used to determine the type of pavement treatment option?
  - o In addition to the survey that determined percentage of roadway failure, the team also took samples of roadway surface by "coring" down from the surface. Using all the data, the design team will draft a report with recommendation for a single treatment.

- Is there any trade-off when we are considering environmental options?
  - O When it comes to environmental effort required by Caltrans, City will have no choice but to follow their instruction. When we are looking at environmental considerations for pavement options, it is up to the City and Community to determine how environmentally friendly we would want to be with added construction cost to do pavement recycling. Cold in-place recycling is a relatively new method, and there are not much data that supports the estimated pavement life of 12-15 years so far.
- Commission would like more data on recycling method to be able to weigh the trade-off in February.
- Is there any consideration for pedestrian in this project?
  - O Yes, there is. Existing pathways and crosswalks are looked at as part of the project, and staff will pick up any inputs from the community.
- With the grant funding of \$336,000 in mind, what does our budget look like with the options presented?
  - O It is roughly estimated that it will be around \$800,000 for microsurfacing, \$1.3 Million for overlay, and \$1.9 Million for cold in-place recycling.
- What is meant by Complete Streets consideration on the report? What aspects of the project contributes to Complete Streets?
  - O Buffered bike lane, green striping, high visibility crosswalks, and improvements on existing pedestrian pathways are all considered Complete Streets improvements.
- How we keep track of the project and its progress?
  - o There will be a project website with updates on project. www.losaltosca.gov/FremontAvePavementRehab

#### **Public Comments:**

- Concerned with the quality of existing roadway on Fremont Avenue. Multiple utility
  patching and cracks over the roadway. Would like to see pedestrian pathway improvements
  as well. Wider range of community should be notified about the project.
- Concerned about the work scope changing from simple paving job into something different especially with Federal grant involved.

#### Comments and Feedback from Commission:

- Good opportunity to look at Complete Streets options. Think about connectivity if we are
  doing bike lane. Agree with the previous public speaker's point, adding Complete Streets
  treatments to this project may come short.
- Would like broader public outreach notification. Looking forward to the completed design with presented Complete Streets improvements.

- Encourage staff to continue collecting feedback from the community.
- Fremont Avenue is very congested during peak time. Although this is not part of work scope, this should be looked at.
- Cut through traffic issue.
- Fremont Avenue is very difficult to cross.
- Bike lane issue through corridor and at each of project limits.
- Public outreach is very important for a project to be successful. Encourage staff to not lose track of the community during the elongated design and review process.

## 3. <u>Development Project Review: 4350 El Camino Real</u>

Associate Planner Seam Gallegos presented the design review application for a new five-story multifamily development with 47 units. This item was brought back in order to address comments received from the Commission in the August meeting.

Presentation included consideration of the following topics:

- Driveway design and location.
- Removal of right turn lane on Los Altos Avenue.
- Parking restriction.
- Number of on-site parking spaces.
- Loading zone consideration.
- VTA bus stop modifications.
- On-site bicycle facilities.
- Elevator size to accommodate bicycle users.
- Landscape improvements.

Question and comments from Commission included the following topics:

- Delivery and moving truck access.
- Number of bicycle storage.
- Impact from new no parking zone.
- Number of parking spaces per ordinance.
- Landscaping plan and El Camino Real streetscape plan.
- VTA shelter and loading zone.
- Driveway location.
- New EV charging regulation.

Motion made by Commissioner Banerjee, seconded by Commissioner Lam to forward the item to the Planning Commission and the City Council with the following recommendation:

• Follow staff recommendation in the staff report.

Item 2.

- Follow the number of parking under the City Ordinance.
- Remove parking on El Camino Real.
- Review trash pick-up area for safety.
- EV readiness on for parking lot.
- Additional bicycle storage: 60 Class I bicycle parking.

Approved with the following votes: AYES:4 NOES:0 ABSTAIN:0 ABSENT:3. Passed 4-0

## 4. Complete Streets Master Plan

Verbal update from Staff Liaison Tom Madalena on the status of Complete Streets Master Plan RFP. Staff received a total of 1 proposal and is planning to start review and selection process shortly.

## 5. <u>Cuesta Drive – Arboleda Drive Traffic Calming Project</u>

Verbal update from Transportation Consultant Jaime Rodriguez on the design of Cuesta Drive – Arboleda Drive Traffic Calming Project. Comments on 65% design were sent back to Alta Planning. New all way "STOP" at Cuesta Drive and Clark Avenue to be installed by City Staff prior to project construction. 95% design is expected November 2019.

## Question and comments from Commission:

- Will the new "STOP" sign installation change any aspect of the design?
  - o No.
- Will there be any improvements on shoulder/swale area?
  - O That will not be part of this project. Shoulder/swale area is under property owner's responsibility to maintain.
- Encourage staff to revisit the shoulder area in question (revisit Jim Fenton's question from past meeting).

#### Public Comments:

- Appreciate staff's effort and looking forward to the project.
- Comments on cut-through issue and pedestrian safety.

## 6. <u>Capital Improvement Program (CIP) – Transportation Projects Update</u>

Verbal update from Jaime Rodriguez on Transportation CIP. Next update at the January meeting with quarterly updates moving forward.

#### Question and Comments from Commission:

- Clarification on Fremont Avenue Pavement Rehabilitation CIP budget.
- Some CIPs were not on the list, would it come to Complete Streets Commission?

- o Some CIPs such as First Street Streetscape project is lead by other Department within the City and is not included in the list provided.
- How many projects are on Schedule? How do we keep track of project delivery responsibility?
  - Many projects are far off from original proposed schedule such as Cuesta Drive.
     Staff is open for suggestion for project tracking system.

## 7. Complete Streets Commission Work Plan

Verbal update from Tom Madalena. This will be brought back to Commission with the Quarterly update.

#### **INFORMATIONAL ITEMS**

## 8. Monthly Staff Report

- Proposed date change for November 27<sup>th</sup> meeting since it is a Thanksgiving holiday.
- Open house meeting similar to this evening will take place almost every month for the next 6~8 months.
- Tom Madalena will be taking over the role of Staff Liaison as Jaime Rodriguez will shift focus to project design.

#### COMMISSIONERS' REPORTS AND COMMENTS

None.

## POTENTIAL FUTURE AGENDA ITEMS

- Quarterly meeting with Police Department.
- Work plan and next year's agenda items.
- Forming subcommittee.

## **ADJOURNMENT**

Chair Nadim adjourned the meeting at 9:55 PM

# MINUTES OF A REGULAR MEETING OF THE PLANNING COMMISSION OF THE CITY OF LOS ALTOS, HELD ON THURSDAY, OCTOBER 18, 2018 BEGINNING AT 7:00 P.M. AT LOS ALTOS CITY HALL, ONE NORTH SAN ANTONIO ROAD, LOS ALTOS, CALIFORNIA

## **ESTABLISH QUORUM**

PRESENT: Vice Chair Samek, Commissioners Ahi, Bodner, Lee, Meadows and Mosley

ABSENT: Chair Bressack

STAFF: Community Development Director Biggs and Planning Services Manager Dahl

## PUBLIC COMMENT ON ITEMS NOT ON THE AGENDA

None.

## ITEMS FOR CONSIDERATION/ACTION

#### **CONSENT CALENDAR**

## 1. <u>Planning Commission Minutes</u>

Approve the minutes of the September 20, 2018 Regular Meeting and Study Session.

Action: Upon motion by Commissioner Meadows, seconded by Commissioner Bodner, the Commission approved the minutes from the September 20, 2018 Regular Meeting and Study Session as amended.

The motion was approved (4-0-2) by the following vote:

AYES: Bodner, Lee, Meadows and Samek

NOES: None

ABSENT: Bressack

ABSTAIN: Ahi and Mosley

#### SPECIAL ITEM

#### 2. Commission Reorganization

Election of Chair and Vice Chair

Action: Upon motion by Commissioner Meadows, seconded by Commissioner Bodner, the Commission nominated Vice-Chair Samek as Chair.

The motion was approved (6-0) by the following vote:

AYES: Ahi, Bodner, Lee, Meadows, Mosley and Samek

NOES: None

ABSENT: Bressack

Action: Upon motion by Commissioner Meadows, seconded by Commissioner Bodner, the Commission nominated Commissioner Lee as Vice Chair.

The motion was approved (6-0) by the following vote:

AYES: Ahi, Bodner, Lee, Meadows, Mosley and Samek

NOES: None

ABSENT: Bressack

#### STUDY SESSION

## 3. 18-PPR-06 - Gregory and Angela Galatolo - 4350 El Camino Real

Design Review Study Session for a new multiple-family development at the corner of El Camino Real and Los Altos Avenue. The proposal includes 45 condominium units in a five-story building with two levels of underground parking. *Project Planner: Dahl/Gallegos* 

Planning Services Manager Dahl presented the staff report.

Project applicant Angie Galatolo Project architect Alex Siedel presented the project, providing an overview of the architectural design, noting that it is a good location for high density housing and will have a similar density to other nearby projects on El Camino Real.

#### Public Comment

Eric Steinle, resident and president of the Peninsula Real Homeowner's Association, expressed concern that the proposed five-story height is inconsistent with the surrounding context and noted that the proximity of the project's driveway could conflict with the existing driveway of their multi-family building and that the trash pick-up should be located along Los Altos Avenue.

Eric Noveutube, neighboring resident, noted the project incorporated a good use of materials, but expressed concern that the driveway on El Camino Real could create issues and that the project could create shadows and glare.

## Commission Discussion

The Commission discussed the project and provided the following comments:

#### • Vice-Chair Lee:

- o Good scale/mass breakdown;
- o Good focus on corner design;
- O Use a better wood material;
- o Concerned about scale and overall height;
- O Too tall and needs a better relationship to surroundings four stories would be a better transition to neighboring properties;
- o The garage entry on the El Camino Real is a concern;
- o Provide better landscaping between adjacent buildings more detail on the plans; and
- Need to better understand the function/purpose of the proposed porches on Los Altos Avenue.

#### Commissioner Meadows:

- An initial study should be done since it is a gas station site potential for contaminants needs to be explored;
- More details needed on courtyard show that project meets minimum open space requirements;
- o Look at material treatments on all elevations;
- o Likes Corten steel elements;
- o Needs more benefits/amenities to support an 80 percent density bonus;
- o Evaluate the entry at the street corner a bit more;
- Consider privacy for side/rear facing windows;
- o Need to provide for loading spaces; and
- o Improve mix of BMRs (size/beds) and identify the amenities project provides.

#### Item 2.

#### Commissioner Bodner:

- o Rethink the driveway on El Camino Real will have circulation impacts;
- o Explore a better location for garbage on El Camino Real;
- Use more interesting landscaping;
- o Good mix of materials;
- O Look at a delivery area on Los Altos Avenue;
- Placement of courtyard next to the adjoining multi-family is a good location;
- o Expressed concern with size of density bonus;
- o Review window reflectivity on neighbors; and
- o Improve prominence of entry.

## Commissioner Mosley:

- o Study garage entrance on El Camino Real;
- o Concerned about five-story height; significantly taller than adjacent buildings; and
- Need more affordable units improve size and number of bedrooms in the affordable unit mix.

#### Commissioner Ahi:

- o Consider a mixed-use project;
- o Concerned about size of density bonus;
- o Concerned about side yard setbacks improve placement of balconies;
- o Provide a solar study to evaluate shadows on adjacent properties;
- o More attention needed for the side/rear elevations;
- o Work on the corner element adjacent to the street intersection;
- o Study the driveway location; and
- o Use the courtyard space as a buffer to neighboring properties.

#### • Chair Samek:

- o Make sure the context elevations are to-scale;
- o Look at newer adjacent buildings;
- Okay with height in this context/setting;
- o Density should be balanced with more BMR units and amenities; and
- o Work on placement of the parking garage driveway.

#### **COMMISSIONERS' REPORTS AND COMMENTS**

None.

#### POTENTIAL FUTURE AGENDA ITEMS

None.

#### ADJOURNMENT

Chair Samek adjourned the meeting at 8:38 P.M.

Jon Biggs

# ATTACHMENT E

Item 2.

February 25, 2022 BKF No. 20180481



Angela Galatolo 4350 El Camino Real Los Altos, CA 94022 *Transmitted Via Email* 

**Subject:** 4350 El Camino Real, Los Altos

**Story Pole Certification** 

## Angela:

This is to state that in accordance with the City of Los Altos building code, BKF Engineers, on February 9, 2022, has staked the location of six story poles. Subsequently on February 24, 2022, BKF Engineers surveyed the top elevation of the story poles.

## Top story pole elevations:

Story Pole Number 9001 – 123.53 feet Story Pole Number 9002 – 123.51 feet Story Pole Number 9003 – 124.03 feet Story Pole Number 9004 – 123.66 feet Balloon Number 9005 – 123.56 feet Balloon Number 9006 – 123.58 feet

Danion Namber 3000 123130 feet

(See attached exhibit for location of story poles.)

The staking was performed under the direction of the undersigned.

Sincerely,







# MINUTES OF THE REGULAR MEETING OF THE CITY COUNCIL OF THE CITY OF LOS ALTOS 7:00 P.M., TUESDAY, JANUARY 26, 2021

## HELD VIA VIDEO/TELECONFERENCE

#### MEETING CALLED TO ORDER

At 7:05 p.m., Mayor Fligor called the meeting to order.

## **ESTABLISH QUORUM**

PRESENT:

Mayor Fligor, Vice Mayor Enander, Council Members Lee Eng, Meadows, and

Weinberg

ABSENT:

None

## PLEDGE OF ALLEGIANCE TO THE FLAG

Stella Berger-Morris led the Council in the Pledge of Allegiance.

#### REPORT ON CLOSED SESSION

Conference with Legal Counsel – Existing Litigation
Pursuant to Government Code Section 54956.9(d)(1)
Name of Case: Satish Ramachandran v. City of Los Altos, et al.
United States District Court, Northern District of California
Case No. 5:18-cv-01223-HRL

#### 2. Conference with Legal Counsel – Existing Litigation

Pursuant to Government Code Section 54956.9(d)(1)

Name of Case: Satish Ramachandran v. Best, Best and Krieger, a limited liability Partnership; Christopher Diaz; Christina Hickey; Kirk Ballard; David Kornfield; Christopher Jordan; Pamela Jacobs, and Does 1-20 United States District Court, Northern California District Case number: 5:20-cv-03963-NC

#### 3. Conference with Labor Negotiators:

Pursuant to Government Code Section 54957.6:

Employee organizations: Los Altos Peace Officers Association

Agency designated representatives: Lisa Charbonneau of Liebert Cassidy Whitmore and

Jennifer Leal, Human Resources Manager

Mayor Fligor reported that the City Council met in closed session prior to the meeting and had nothing to report.

City Council Minutes January 26, 2021 Regular Meeting Page 2 of 6

## SPECIAL ITEMS

 Recognition of Santa Clara Valley Science and Engineering Fair Association's 2020 Synopsys Championship Participants and Award Winners from the City of Los Altos

Mayor Fligor recognized the following Los Altos youth for their participation in the 2020 Synopsys Championship and presented each with certificates of recognition - Yash Golwala, Kallie Wang, Elie Meir Bodner, Arnav Swaroop, Aadit Golwala, Ben Freda-Eskenazi, Emma Biswas, Sidharth Ganapathi Dharmasanam, Nesyah Sarah Galatin, Vivek Bharati, Deven C Shah, Olivia Anne Colace, Russel James Michael Arbore, Audrey Xing-Yun Chang, Anushka Sanyal, Julia Biswas, Sophie Meiyang Wang, Josh Sanyal, Arthi Vaidyanathan, Sreoshi Sarkar, Michaela Ho-Young Yip, Alexander Guh-Siesel, Luke Almazan Sage and Carissa Wu.

Dr. Chaudhuri, Santa Clara Valley Science and Engineering Fair Association (SCVSEFA) Board Member, commented.

## CHANGES TO THE ORDER OF THE AGENDA

There were no changes to the order of the agenda.

#### PUBLIC COMMENTS ON ITEMS NOT ON THE AGENDA

None

## **CONSENT CALENDAR**

- 1. Council Minutes: Approve the (corrected) Minutes of the January 12, 2021 Regular Meeting.
- 2. <u>Final Map Approval</u>: Authorize the Interim City Manager to execute the Subdivision Improvement Agreement and approve Tract Map #10547 of 389 First Street

Council Member Lee Eng noted the corrected minutes and moved that the City Council approve the Consent Calendar. The motion was seconded by Council Member Weinberg and the motion passed 5-0 with the following roll call vote:

AYES:

Council Members Lee Eng, Meadows, Weinberg, Vice Mayor Enander and Mayor

Fligor.

NOES:

None

ABSENT:

None

ABSTAIN: None

## **PUBLIC HEARINGS**

3. Resolution No. 2021-04: Story Pole Policy Exception Request for 4350 El Camino Real Development: Adopt Resolution No. 2021-04 to grant or deny an exception from the City's Story Pole Policy to the proposed development at 4350 El Camino Real.

City Council Minutes January 26, 2021 Regular Meeting Page 3 of 6

Council Member Lee Eng reported that she had had ex parte communications with the applicant and with Planning Commissioner Steinle

Vice Mayor Enander reported that she also had had ex parte communications with the applicant and with Planning Commissioner Steinle.

Sean Gallegos, Associate Planner, provided a staff report and answered questions from the Council.

Applicant Angela Galatolo provided information and answered questions from the Council as well as her architect Alex Seidel.

Mayor Fligor opened the Public Hearing.

The following individuals commented: Erik Forslin, Mehruss Ahi, Salim Damerdji, Pierre Bedard, Eric Steinle.

There were no further public comments. Mayor Fligor closed the Public Hearing.

The applicant was given an opportunity to respond to comments and answer additional questions from the Council.

Following discussion, Vice Mayor Enander moved that the Council make the following modifications (to the resolution) and adopt Resolution No. 2021-04 to granting an exception from the City's Story Pole Policy to the proposed development at 4350 El Camino Real with the following conditions, and with concurrence of the applicant, that the previously established subcommittee comprised of Council Member Lee Eng and Vice Mayor Enander work with the applicant and the staff with the goal of making several changes to the plan as presented by improving the flyover and the street level/pedestrian video; adding Quick Response (QR) codes to each billboard linking the videos; with respect to billboard #1 remove and replace the text with another photo and discuss with the adjacent Homeowners Association its location andlook at repositioning of billboard #1 so that it is more proximate to and visible from the sidewalk with due respect for safety concerns and as determined and discussed with the staff and the applicant. The motion was seconded by Council Member Lee Eng and the motion passed 5-0 with the following roll call vote:

AYES:

Council Members Lee Eng, Meadows, Weinberg, Vice Mayor Enander and Mayor

Fligor.

NOES:

None

ABSENT:

None

ABSTAIN:

None

At 8:50 p.m., Mayor Fligor called for a brief recess. At 9:00 p.m., Mayor Fligor reconvened the meeting.

City Council Minutes January 26, 2021 Regular Meeting Page 4 of 6

#### **DISCUSSION ITEMS**

4. <u>Emergency Measures for Addressing COVID-19:</u> Receive an update from the Deputy City Manager and provide direction on additional potential measures to address COVID-19.

Deputy City Manager Maginot provided a presentation and answered questions from the Council.

Council Member Meadows provided additional information.

Resident Freddie Wheeler commented.

No action was taken.

5. <u>Resolution No. 2021-05</u>: <u>North County Library Authority Joint Powers Agreement (JPA) Amendment</u>: Adopt Resolution No. 2021-05 amending the North County Library Authority Joint Powers Agreement

Mayor Fligor provided background information on the matter.

Courtenay Corrigan and Pierre Bedard commented.

Discussion commenced.

Vice Mayor Enander moved to adopt Resolution No. 2021-05 amending the North County Library Authority Joint Powers Agreement. The motion was seconded by Council Member Weinberg and the motion passed 5-0 with the following roll call vote:

AYES:

Council Members Lee Eng, Meadows, Weinberg, Vice Mayor Enander and Mayor

Fligor.

NOES:

None

ABSENT:

None

ABSTAIN:

None

Vice Mayor Enander moved to direct staff that should the North County Library Authority seek reimbursement related to third party consultants (for administrative support) from any funds from the City of Los Altos that the matter be researched by staff and brought to Council for action. The motion was seconded by Council Member Lee Eng and the motion passed 5-0 with the following roll call vote:

AYES:

Council Members Lee Eng, Meadows, Weinberg, Vice Mayor Enander and Mayor

Fligor.

NOES:

None

ABSENT:

None

ABSTAIN:

None

City Council Minutes January 26, 2021 Regular Meeting Page 5 of 6

## INFORMATIONAL ITEMS ONLY

- Police Department Memo Police Radio Encryption
   Police Chief Galea provided information and answered questions from the Council.
- Community Center Construction Monthly Update Month of December
   Jim Sandoval, Engineering Services, and Project Manager Maslo provided an update and answered questions from the Council.
- Tentative Council Calendar

Council Members commented on the calendar.

Vice Mayor Enander and Council Member Lee Eng expressed support, as they did at the January 12, 2021 meeting, for placing on a future agenda a presentation on housing by the Embarcadero Institute. Discussion commenced. Mayor Fligor, Council Members Meadows and Weinberg did not support, at this time, inviting the organization to a Council meeting for a housing presentation. Vice Mayor Enander requested that the Council Members watch a short video of a presentation by the Embarcadero Institute to which she would provide a link.

# COUNCIL/STAFF REPORTS AND DIRECTIONS ON FUTURE AGENDA ITEMS

The Council Members reported on attendance at and matters related to their various Commissions, Committees and Boards, as assigned.

Council Member Lee Eng requested that the Legislative Committee review SB 9 and 10 and bring back a position letter to the Council. In addition, she requested a matter be placed on the agenda for discussion of the RHNA numbers assigned to Los Altos and the various options including appealing the numbers and/or providing staff direction.

Council Member Weinberg requested that on a future agenda the Council consider reconstituting the city's parking task force. Vice Mayor Enander suggested the matter be considered at the upcoming Council retreat. Council Member Weinberg agreed and withdrew his request.

Several other matters were brought up and there was consensus to discuss the matters at the upcoming City Council retreat.

# ADJOURNMENT

At 11:21 p.m., Mayor Fligor adjourned the meeting.

City Council Minutes January 26, 2021 Regular Meeting Page 6 of 6

Neysa Fligor, MAYOR

Andrea M. Chelemengos MMC, CITY CLERK

Item 2.

# 4350 El Camino Second SP Failure

# Angela Galatolo <angiegalatolo@gmail.com>

Mon 3/28/2022 2:02 PM

To: Radha Hayagreev <rhayagreev@losaltosca.gov>;Sean Gallegos <sgallegos@losaltosca.gov>

Hi Sean,

Please see photo below. A different SP landed on three of our customers cars.

Angie





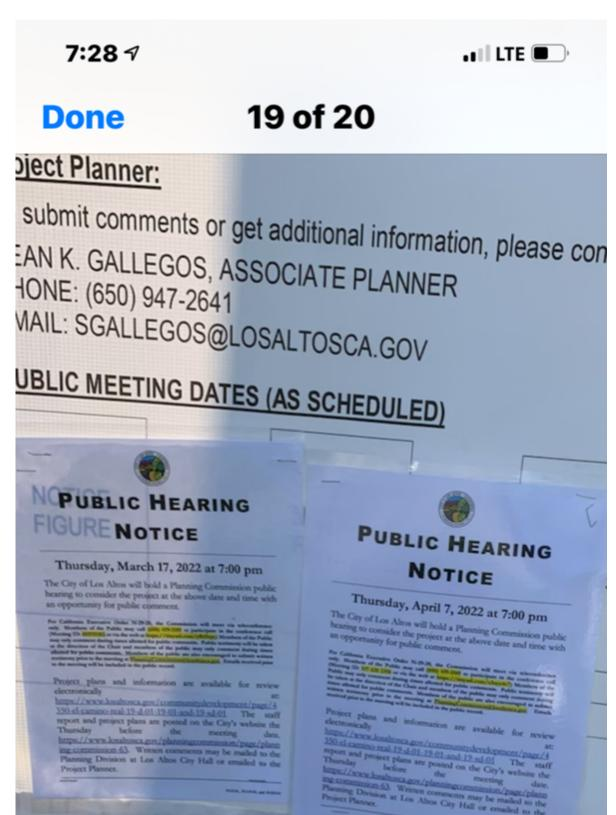
# 4350 El Camino QR Code & Notification


# Angela Galatolo <angiegalatolo@gmail.com>

Thu 3/24/2022 10:45 AM

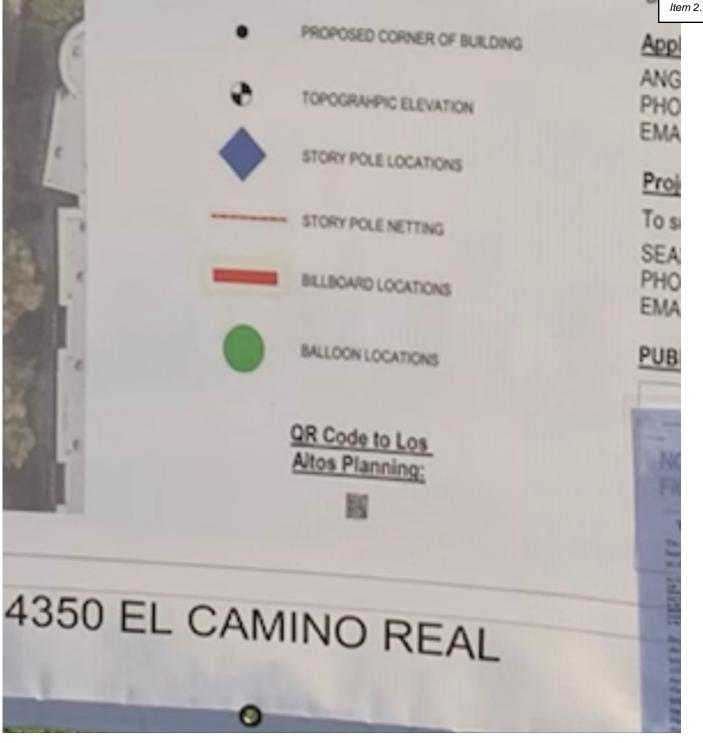
To: Radha Hayagreev <rhayagreev@losaltosca.gov>;Sean Gallegos <sgallegos@losaltosca.gov>

Please see snapshots below: The QR code on billboards and notification posted yesterday. Thanks, Angie









Sent from my iPhone

# **Public Notice Posted on 4350 El Camino**

# Angela Galatolo <angiegalatolo@gmail.com>

Mon 3/7/2022 4:53 PM

To: Radha Hayagreev <rhayagreev@losaltosca.gov>;Sean Gallegos <sgallegos@losaltosca.gov> Hi Sean and Radha,

Please see snapshots below. Public Notice is posted.

Thanks!

Angie





Sent from my iPhone

#### **RESOLUTION NO. 2021-04**

# A RESOLUTION OF THE CITY COUNCIL OF THE CITY OF LOS ALTOS GRANTING AN EXCEPTION FROM THE CITY'S STORY POLE POLICY TO THE PROPOSED DEVELOPMENT AT 4350 EL CAMINO REAL AND MAKING FINDINGS OF CEQA EXEMPTION

WHEREAS, the City Council adopted an Open Government Policy that included a requirement for all multi-story commercial, multiple-family, mixed-use and public facility development projects subject to Planning Commission and City Council review to erect story poles as part of the application and public review process (the "Story Pole Policy"); and

WHEREAS, the purpose of the Story Pole Policy is to help demonstrate for the public and decision-makers a proposed project's height, massing and profile in the context of the actual environment and provide a "visual notice" of the same; and

WHEREAS, the Story Pole Policy establishes specific, minimum objective standards and requirements for installation and duration of such poles' erection; and

WHEREAS, the City Council may grant exceptions to the Story Pole Policy due to a public health or safety concern, or if such an installation would impair the use of existing structure(s) or the site to the extent it would not be able to be occupied and the existing business and/or residential use would be infeasible; and

WHEREAS, by letters dated September 4, 2019, October 4, 2019, February 3, 2020, and April 4, 2020 the applicant for the proposed development at 4350 El Camino Real submitted a request for an exception from the City's Story Pole Policy due to public health and safety concerns and impairment of the existing structures and site related to placement of story poles in close proximity to drive aisles; and

WHEREAS, this action is exempt from CEQA each as a separate and independent basis, pursuant to CEQA Guidelines Section 15303 (new construction of small structures) and CEQA Guidelines Section 15061(b)(3), in that there is no possibility that the action will have a significant effect on the environment.

**NOW THEREFORE, BE IT RESOLVED**, that the City Council of the City of Los Altos hereby approves the applicant's request for an exception from the installation of story poles per the City's Story Pole Policy based on the following finding:

- 1. There is a public health and safety concern or impairment of the existing site or buildings due to the placement of the story poles and guy wires posing a threat of physical harm to users and a safety concern if a story pole or guy wire were to cause damage to personal property or result in personal injury to an individual attempting to access the site; and
- Installation of story poles per the City's Story Pole Policy would impair the use of the structure on the site to the extent that operation of the existing gasoline service station would be infeasible.

Resolution No. 2021-04

I HEREBY CERTIFY that the foregoing is a true and correct copy of a Resolution passed and adopted by the City Council of the City of Los Altos at a meeting thereof on the 26<sup>th</sup> day of January 2021 by the following vote:

**AYES:** 

Council Members Lee Eng, Meadows, Weinberg, Vice Mayor Enander and

Mayor Fligor

Andrea Chelemengos, MMC, CITY CLERK

NOES:

None

ABSENT:

None

ABSTAIN:

None

Neysa Fligor, MAYOR

Resolution No. 2021-04

## **EXHIBIT B**

#### **CONDITIONS**

#### **GENERAL**

# 1. Approved Plans

The project approval is based upon the plans received on November 17, 2020, except as modified by these conditions.

## 2. Story Pole Submittal Revisions

The City Council Subcommittee shall work with applicant and staff on the following revisions to the story pole plan:

#### a. 3D Model

The pedestrian-level and flyover 3D digital models shall be revised to include more information, such as sidewalk widths, and the proposed development and adjacent buildings within the broader streetscape area that represent the three-dimensional qualities of the proposed building within the existing context of the site's surroundings.

# b. Public Notice Billboards - Quick Response (QR) Code

The public notice billboards shall be revised to provide a QR Code that links to a webpage for the pedestrian-level and flyover 3 D digital models.

#### c. Public Notice Billboard No. 1 - Photorealistic Rendering

The public notice billboard No. 1 text shall be replaced with a photorealistic rendering, based on input from the Peninsula Real Homeowner's Association.

#### d. Public Notice Billboard No. 1 - Location

The public notice billboard No. 1 shall be relocated to be closer and better angled to the sidewalk to improve its visibility for pedestrians, with consideration of safety concerns.

# 4350 El Camino QR Code larger with Two Flyover Links

# Angela Galatolo <angiegalatolo@gmail.com>

Thu 3/31/2022 2:56 PM

To: Radha Hayagreev <rhayagreev@losaltosca.gov>;Sean Gallegos <sgallegos@losaltosca.gov>

Hi Radha and Sean, See below enlarged QR Code with both flyovers linked. Thanks! Angie

Item 2.

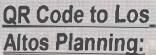
In stoops leading to direct exterior entries, enhancing the by is located at the corner, and features a unique massing treatment exterior building materials include stone, plaster, cementitious siding, re recessed providing 3-dimensional articulation to the building.

landscaped amenity space for the residents. The east and south sides ees on the adjacent property lines, provide effective screening and this project.

spaces, as well as secure bike parking.


# mer:

comments or get additional information, please contact:
GALLEGOS, ASSOCIATE PLANNER
(650) 947-2641
GGALLEGOS@LOSALTOSCA.GOV









## **GRAPHIC LEGEND:**



PROPOSED BUILDING FOOTPRINT



VEHICULAR SITE ACCESS



PROPOSED CORNER OF BUILDING



TOPOGRAHPIC ELEVATION



STORY POLE LOCATIONS



STORY POLE NETTING



**BILLBOARD LOCATIONS** 



BALLOON LOCATIONS

QR Code to Los Altos Planning:



AMINO REAL

the height limit of 45' per LAMC 14.28.040 and an incentive to propowide parking drive aisles.

The average set back along El Camino Real exceeds the required setback due to the "staggered" massing related to the angle of the roadway permitting an enhanced landscape frontage and robust articulation of the façade. The top floor has deeper setbacks on both El Camino Real and Li Altos Avenue reducing the scale and adding attractive character to the massing.

Along Los Altos Avenue, the ground floor residences are provided vistoops leading to direct exterior entries, enhancing the pedestrian charact of the street. A glassy, transparent building lobby is located at the corner, features a unique massing treatment above with projected wood balconie and corten elements. Other exterior building materials include stone, plast cementitious siding, glass railings, and ornamental metal work. Many of windows are recessed providing 3-dimensional articulation to the building

The resident courtyard has been designed to provide a pleasant landscaped amenity space for the residents. The east and south sides the courtyard are lined with trees, which combined with the trees on the adjacent property lines, provide effective screening and privacy for both adjacent residents, as well as the residents of this project.

The 2 level below grade parking garage provides 84 parking space as well as secure bike parking.

# Applicant / Property Owner:

ANGIE GALATOLO

PHONE: (650) 275-2163

EMAIL: ANGIEGALATOLO@GMAIL.COM

# **Project Planner:**

To submit comments or get additional information, please contact:

SEAN K. GALLEGOS, ASSOCIATE PLANNER

PHONE: (650) 947-2641

EMAIL: SGALLEGOS@LOSALTOSCA.GOV

# PUBLIC MEETING DATES (AS SCHEDULED)



Sent from my iPhone

#### **DENSITY BONUS REPORT**

4350 El Camino Real

Revised October 25, 2019

# **Summary**

The intent of this report is to outline the project's relationship to the state and local density bonus regulations and present the basis from the applicant's perspective.

The project is a 47-unit multiple-family condominium building to replace the Unocal 76 gas station at 4350 El Camino Real. The project includes seven affordable housing units and qualifies for at least a 35 percent density bonus and two development incentives. The project relies on two development incentives: an "on-menu" building height incentive, and an off-menu incentive for a reduction in parking space back-up distance. The project also applies parking space alterations consistent with state and local density bonus regulations.

The remainder of this report summarizes the project density, dwelling unit sizes and make up, costs to provide the affordable units, density bonus, development incentives and the applied parking alteration.

# **Project Density Table**

PROJECT DENSITY		
Lot Size	28,562 square feet, or 0.656 acres	
General Plan - Thoroughfare Commercial	38 units per acre	
Zoning - Commercial Thoroughfare	38 units per acre	
Allowed Density - Base Density	25 units	
Affordable Housing Requirement (15%)	4 units	
Affordable Housing Provided (28%)	4 Moderate Income, 3 Very-Low Income	
Density Bonus Units	22 units	
Total Number Dwelling Units	47 units	

# **Dwelling Unit Summary Table**

DWELLING UNIT SUMMARY				
UNIT TYPES	Number	Size	Notes	
1 Bedroom - Total	10	580 to 774 sf		
2 Bedroom - Total	32	767 to 1,449 sf		
3 Bedroom - Total	5	1,023 to 1,675 sf		
Moderate Income (4 total, 16 percent)	2	1-Bedroom (764 sf and 580 sf)	Ground and Third Levels	
	1	2-Bedroom (767 sf)	Second Level	
	1	2-Bedroom (767 sf)	Third Level	
Very-Low Income (3 total, 12 percent)	1	1- Bedroom (718 sf)	Ground Level	
	1	1-Bedroom (580 sf	Second Level	
	1	1-Bedroom (580 sf)	Fourth Level	

# **Proposed Affordable Housing Units and Costs**

The project provides four Moderate Income and three Very-Low Income units in representative sizes for their type. The affordable units are dispersed throughout the project located on the Ground, Second, Third and Fourth levels. The affordable units are indistinguishable by design.

The City's Density Bonus Regulations handout requests applicant's to provide information concerning the "identifiable and actual cost reductions" that result from the requested incentives. Even though the City of Los Altos has the burden to demonstrate that a requested incentive or waiver would not result in an identifiable and actual cost reduction, rather than the applicant's burden to demonstrate that it would, we provide the following cost analysis for the City's information.

The project recovers \$2,516,176 against a gross cost of \$4,280,400 resulting in a net loss of value of \$1,764,224 to produce the affordable housing units. The gross cost of the proposed affordable housing units is \$900 per square foot for the net living area including hard, soft and land value in current dollars. The net living area of the seven affordable units is 4,756 square feet. Thus, the gross cost of providing affordable housing units is \$4,280,400. Due to rising construction costs it is reasonable to expect

that such costs will be at least six to eight percent higher when the project is constructed in 2020 or 2021.

The restricted value of the three, one-bedroom, Very-Low Income units is \$448,964 (\$149,649 each). The restricted value of the two, one-bedroom, Moderate Income units is \$960,510 (\$480,255 each). The restricted value of the two, two-bedroom, Moderate Income units is \$1,106,702 (\$553,351 each).

An advantage of providing affordable one- and two-bedroom units is that they serve smaller households in the one- to three-person range. Such units are intrinsically more affordable by their smaller size. And it should be pointed out that the project is 90 percent one- and two-bedroom units.

# **Affordable Housing and Density Bonus**

Under the General Plan and Municipal Code the project is required to provide a base density is 25 housing units and four affordable housing units (15 percent). By local Code a project must designate a majority of its affordable units as Moderate Income and the remainder at the Low or Very-Low Income level. This equates to a requirement of three Moderate Income units and one Very-Low or Low Income unit. The project provides four Moderate Income units and three Very-Low Income units with an overall affordable percentage of 28 percent, exceeding the City's requirement by 13 percent.

The three Very-Low Income units, equaling 12 percent of the base units, qualifies the project for at least a 35 percent density bonus under state and local regulations. The minimum density bonus for the Low-Income units allows at least nine additional market-rate units for a minimum total of 34 units. Since the project provides three additional affordable housing units over the minimum City requirement an additional density bonus is requested to provide for a total of 47 units. From a developer's perspective the number of overall project units is necessary to reduce the risk and provide a safety net because of the very high cost of land, the very high cost of construction trending even higher over time, and the uncertain nature of the housing market in the future when the project units will be delivered.

The City's affordable housing regulations require a split in income types that when combined with the state law reduces the effective density bonus percentage in any single category. In accordance with Section 65915 (r) of the Government Code, the density bonus regulations shall be interpreted liberally in favor of producing the maximum number of units possible. Since the affect of the City's affordable housing regulations reduces the overall density bonus otherwise available by state law by splitting the income types of the required affordable units, the qualifying on-menu height incentive allows the project to make up the minimally afforded nine density bonus units and the remainder of the project otherwise maximizes the number of units within the permitted building envelope, which yields generally smaller and more intrinsically affordable market-rate units.

Item 2.

We feel this approach helps the community achieve more affordable housing units which is a benefit in itself in addition to more and more affordable market rate units that helps the City meet its overall housing goals with the state. The following section outlines the project's development incentives and the actual and specific cost reductions by granting such incentives.

# **Incentives for Height and Parking Space Back-Up**

With the three proposed Very-Low Income units, equaling 12 percent of the base units, the project qualifies for two development incentives under state and local regulations. The project requires two incentives. The first incentive is a local "on-menu" height incentive to add 11 feet of height to the project. The second is to allow a 24-foot back-up distance for the parking spaces in the parking garage, which is an off-menu incentive.

The height incentive allows the fifth floor at an overall height of 56 feet (45 feet plus 11 feet). As designed the project uses only nine feet of the allowed 11 feet for an overall building height of 54 feet. This minimizes the overall height of the building by two feet over what is allowed by the on-menu incentive. Even though the City has predetermined that its on-menu height incentive does not have a specific adverse impact, the project's two foot reduction in potential height further minimizes potential impacts from the height incentive. The height incentive is necessary to allow the project to make up floor area dedicated to the affordable housing units and to achieve nine additional units, which is exactly equal to the nine density bonus units minimally allowed by local code, and to defray cost to provide the affordable housing units.

The on-menu fifth floor equates to an actual and specific project cost reduction to the project by allowing a location for the required nine density bonus units and by providing an associated increase in project floor area and revenue thereby helping to make up the cost differential to provide the affordable housing units as follows:

- A. <u>The gross cost of building a conforming four-story building is \$40,085,100</u> assuming \$900 per square foot for hard and soft costs for 44,539 square feet of living area;
- B. The gross cost of building the five-story building is \$49,417,200 assuming \$900 per square foot for hard and soft costs for 54,908 square feet of living area;
- C. The gross cost of building the fifth floor is \$9,332,100 assuming \$900 per square foot for hard and soft costs for 10,369 square feet of living area;
- D. The gross revenue of the fifth floor is \$12,961,250 assuming a sales cost of \$1,250 per square foot for the 10,369 square feet of living area;
- E. The gross profit of the fifth floor is \$3,629,150 subtracting the gross cost from the gross revenue of the fifth floor; and

Item 2.

F. The net profit of the fifth floor is \$1,864,926 when subtracting the net cost (or lost value) of \$1,764,224 to the developer to provide the seven affordable housing units.

It should be underscored that the aforementioned analysis of the actual and specific project cost reduction by the on-menu height incentive is conservative from a developer's perspective given the trend of rising construction costs and the uncertainties of the housing market since the project is ultimately delivered in several years. The fifth floor helps increase the number of units to an appropriate threshold thereby reducing the developer's risk and ensuring the project's narrow margin of return.

The back-up distance incentive to allow 24 feet versus the required 26 feet allows for a more economical parking garage by reducing its overall dimensions by four feet in the east/west direction and two feet in the north/south direction, which reduces construction costs of soil removal and concrete and costs of other building materials. The reduced back-up dimension is supported by the project's transportation report. The back-up distance incentive equates to an unquantified actual and specific project cost reduction.

Government Code Section 65915 (d) (1) provides that a "city, county, or city and county shall grant the concession or incentive requested by the applicant unless the city, county, or city and county makes a written finding, based upon substantial evidence" that (a) the incentive does not result in identifiable and actual cost reductions; (b) the incentive would have a specific adverse impact on public health, safety, the physical environment, or historic resources; or (c) the incentive would be contrary to state or federal law.

Government Code Section 65915 (d) (4) provides that the city, county, or city and county shall bear the burden of proof for the denial of a requested incentive. The requested height incentive would not have a specific, adverse impact, upon health, safety, or the physical environment since the height incentive is a previously determined appropriate on-menu local incentive. The reduced back-up dimension for the parking spaces is supported by a professional transportation report (Traffic Report by Hexagon Transportation Consultants, Inc., dated June 21, 2019). Neither requested incentive is contrary to state or federal law. The traffic report is provided by reference in the project's environmental Initial Study/Mitigated Negative Declaration.

# **Parking Alteration**

This project uses the parking alteration allowed by Government Code Section 65915 (p) (2) and by Los Altos Municipal Code (LAMC) Section 14.28.040 (G) (2) (b). The project provides 84 parking spaces which meets the requirement of 84 spaces required by the Govt. Code. Under the LAMC the project far exceeds the minimum parking of 45 parking spaces (0.5 spaces per bedroom) since the project includes a maximum number of Very-Low Income units and is located adjacent to a major transit stop.

March 9, 2022

Planning Commission
City of Los Altos
One North San Antonio Road
Los Altos, CA 94022

#### SUBJECT: APPLICATION COVER LETTER FOR 4350 EL CAMINO REAL

Dear Honorable Chair Bodner:

It's been a long road to your dais after applying in late 2018 – and we are pleased to be here. As longtime residents raising our family here, owning and operating three small businesses (gas stations) and practicing as a top real estate professional, we have a deep commitment and exceptional knowledge of the community.

We made a family decision to redevelop one of our gas station properties into housing. This decision will allow a better use of our resources at our two remaining stations to help them survive; and it will help invest in our future, as well as the City's, by providing necessary housing and affordable housing. As you know, we are in a housing crisis! Housing is in such short supply and prices are so high, currently for a single-family residence the average sales price is \$4.1M. Children are no longer reasonably able to attain housing in the community they grew up in and love. Unless mitigated, this cycle will have a profound affect on the character of the community and likely affect the enduring and underlying family values and connections that are the foundation supporting Los Altos as a great place to live and raise a family.

In our view, the project location at 4350 El Camino Real is perfect for housing as the site is located in the City's most intensive Thoroughfare Commercial general plan area. The general plan highlights the El Camino Real Corridor as a Special Planning Area, and as such, "one of the few areas with underutilized land and potential to redevelop or intensify existing development without jeopardizing the small-town residential character.<sup>1</sup> As a presently underdeveloped in-fill site, our project will fit in nicely with the surrounding taller buildings, reasonably maximize the development potential, and equally important, help preserve the small-town residential character. The nearby single-family district to the south is progressively buffered from the

<sup>&</sup>lt;sup>1</sup> Community Design & Historic Resources Element, Los Altos General Plan 2002-2020, page 8.

Cover Letter to Planning Commission 4350 El Camino Real March 9, 2022 Page 2 of 5

project's visual impacts by virtue of the adjacent three-story condominiums and two-story townhouses.<sup>2</sup>

Our project will remove and clean-up the service station and create 47 high quality condominiums including seven affordable units. The building will contain a mix of unit types and sizes to help serve the varied needs of the community including those households that want to downsize, move up, and/or enjoy a more walkable, urban context. A highlight of the project is its open space: the approximately 6,100-square-foot, outdoor living room courtyard behind the building offers community connections and a generous amount of open space, light and air to the project and to the surrounding three-story, multiple-family building; the project exceeds the minimum open space requirement by 500 percent, which we feel is appropriate to help balance the more urban context and provide a quality befitting Los Altos. By foot, the project's residents may enter through an attractive lobby set behind the generously landscaped corner.

The project's residents will access an underground parking garage from El Camino Real via a wide driveway ramp concentrating the project's traffic impacts on the major thoroughfare. The 84 parking spaces located in the parking garage meets the City's regulations, especially so when considering that the project could apply an even more generous density bonus provision requiring only 0.5 parking spaces per unit for the transit oriented development.<sup>3</sup> The parking garage has a secure, well appointed bicycle storage area with room for 40 bikes and tools. The bike storage exceeds the Valley Transportation Authority's requirement by 200 percent.

To help ensure the most appropriate and compatible building design we hired Alex Seidel, an architect with excellent experience designing successful, urban and mixed-use residential projects in the City. Seidel Architects has designed some of the most accomplished and contextually challenging projects in the City including 4750 El Camino Real (Colonnade) and 960 N. San Antonio Road (De Anza Properties).

<sup>&</sup>lt;sup>2</sup> See Context Plan, Sheet A0.1 and North-South Section, Sheet A3.4 of the project plans for relationship to adjacent single-family district.

<sup>&</sup>lt;sup>3</sup> Per Section 65915 (p) (2) (A) of the Government Code.

Cover Letter to Planning Commission 4350 El Camino Real March 9, 2022 Page 3 of 5

The prominent corner site, located at a minor entry point to the City, is bordered by a three-story, multiple-family building to the east and south; across Los Altos Avenue is a three-story hotel; and, across El Camino Real immediately nearby are new five story buildings. To respond to this infill site, we designed a five-story ell shaped building. The ell shape provides an opportunity for a significant open space courtyard element behind it. The building's average setback along El Camino Real exceeds the required setback due to the staggered massing relating to the angle of the roadway. This helps achieve a robust articulation of the building face and respond to the mixture of scales evident in the area.

The staggered massing also allows for more landscape areas along the main frontage. The top floor has deeper setbacks on both the El Camino Real and Los Altos Avenue frontages reducing the scale and adding attractive character to the massing. A generous and inviting landscape plan takes advantage of both frontages to enhance the character of the building and to help create a more pedestrian friendly environment. The project's ground floor stoops enliven the character of Los Altos Avenue frontage by allowing occupants direct exterior access to the street.

The landscape plan includes pedestrian friendly elements such as wider sidewalks, street trees, light standards and a new Bus Stop; as well as including appropriate courtyard platings and buffer screening benefiting the adjacent multiple-family residential building.

An open feeling, transparent building lobby helps to define the corner. The lobby offers a distinctive massing treatment above with projected wood balconies and weathered, corten steel elements. Other high-quality building materials include natural limestone, plaster, composite wood siding, glass railings, and ornamental steel sunshades and metal fasciae help define the architectural elements and soften the building massing.

The proposed building relates very well to the adjacent buildings.<sup>4</sup> Looking at it from El Camino Real, the second through fourth floor massing nearest Peninsula Real is defined with a similar plaster material and height as the adjacent building parapet. The effect of this element (and other similar ones) create a strong design relationship

<sup>4</sup> See Perspective Views, Sheets A3.0a through A3.0c, and Streetscape Elevations, Sheet A3.3 of the project plans.

Cover Letter to Planning Commission 4350 El Camino Real March 9, 2022 Page 4 of 5

between the buildings. From the Los Altos Avenue perspective, the approach to define the fourth story is similar; also shown well from Los Altos Avenue is how the building's fifth floor massing is softened by the horizontal siding and setback from the lower floors. From both elevations the building design reflects a balanced rhythm of building elements: the building is divided vertically into thirds with each element defined by a different material; horizontally the building is defined by projecting wood and metal elements adding a fine grained pattern to the walls; the use of smaller scaled and deeply recessed windows and projecting balconies help add a richness and distinctive residential quality.

The design maintains a reasonable degree of privacy and exceeds expectations in a typical multiple-family context.<sup>5</sup> For example, windows are minimized on the closest ends of the building facing its neighbor. The main windows facing the interior are buffered by a very large courtyard and landscape elements.

Overall we feel the architecture presents an interesting, cohesive design that appropriately reflects the context and character of the area and community.

One of the greatest project benefits is affordable housing. The project provides seven affordable housing units, or 28 percent of the project, greatly exceeding the 15 percent minimum. Exceeding the minimum is important since the City is not on track to meet its regional housing needs assessment. This project has two, one-bedroom Moderate Income units, two, two-bedroom Moderate Income units and three, one-bedroom, Very-low Income units. The affordable units generally reflect the size and number of bedrooms of the market rate units in accordance with the general plan. The project's three, Very-Low Income units qualify the project for a density bonus and two development incentives; this is addressed in specific detail in the project's Density Bonus Report.

In addition to helping the City meet its affordable housing needs, the project benefits Los Altos in other ways. The 47 new households to the area will help support the neighborhood businesses and economic vitality by adding approximately 100

<sup>&</sup>lt;sup>5</sup> See Perspective View, Sheet A3.0c, and Courtyard Perspective Views, Sheets A3.0e through A3.0h of the project plans.

Cover Letter to Planning Commission 4350 El Camino Real March 9, 2022 Page 5 of 5

persons to the area.<sup>6</sup> The City will receive a significant increase in ongoing property tax revenue from the net increase in property value from the new housing units. The City's parks will benefit by the project's parkland by dedicating \$1,668,500 in park impact fees. The project will also benefit traffic programs in the City contributing \$177,519 in traffic impact fees.

We look forward to the Planning Commission's favorable response to our project. We also welcome your conversation to address concerns should they arise.

Sincerely,

Angie and Greg Galatolo Owner/Applicant 4350 El Camino Real

<sup>&</sup>lt;sup>6</sup> This assumes 1.7 persons per multiple-family household.



# Community Development Department One North San Antonio Road Los Altos, California 94022

October 22, 2021 (Revised on October 23, 2021)

Gregory and Angela Galatolo Via Email: agalatolo@apr.com 4350 El Camino Real Los Altos, CA 94022

Subject: 4350 EL CAMINO REAL (Application No. 19-D-01, 19-UP-01 and 19-SD-01)

Dear Mr. and Mrs. Galatolo:

This letter is being provided pursuant to Government Code Section 65589.5(j)(2), and is in response to the plans and documentation for the Commercial Design Review, Use Permit and Subdivision applications for a new multiple-family building at 4350 El Camino Real. Based on City staff review, this letter is a list of the consistency items that should be addressed or provided for the application.

Your timely response to these comments will help expedite your project's review. For questions regarding the following comments from the Planning Division, please contact Sean Gallegos, Associate Planner at 650-947-2641.

Consistency with City Ordinances, Policies, and Guidelines

This application has been reviewed for consistency with the following City documents. The remaining comments in this letter are based on the following:

- General Plan
- Other City Policies
- Zoning Ordinance
- Water Conservation in Landscaping Ordinance
- Multi Family Design Review Submittal Requirements
- Density Bonus Report Requirements
- Story Pole Requirements New Development
- Construction Management Plan Submittal Requirements
- Public Art Impact Fee handout

As proposed, the project is <u>inconsistent</u> with applicable objective standards. Staff recommends the following additional comments be addressed to maintain consistency with the Zoning Ordinance, General Plan, Density Bonus Report and Other City Policies and Requirements:

# 1. Chapter 14.50.180 (Off-Street Loading for Residential (CT)

In order to accommodate the delivery or shipping of goods at a multiple-family residential project, on-site loading/unloading space shall be provided:

- A. There shall be at least one loading/unloading space provided, which shall have minimum dimensions of at least ten (10) feet by twenty-five (25) feet, with fourteen (14) feet of vertical clearance;
- B. Loading and unloading spaces shall be located and designed so that the vehicles intended to use them can maneuver safely and conveniently to and from a public right-of-way without interfering with the orderly movement of traffic and pedestrians on any public way and complete the loading and unloading operations without obstructing or interfering with any parking space or parking lot aisle;
- C. No area allocated to loading and unloading facilities may be used to satisfy the area requirements for off-street parking, nor shall any portion of any of off-street parking area be used to satisfy the area requirements for loading and unloading facilities;
- D. A loading/unloading space may be located in the front yard setback, but shall comply with other required setbacks;
- E. All loading spaces shall be designed and maintained so that vehicles do not back in from, or onto, a public street;
- F. Loading spaces shall be striped indicating the loading spaces and identifying the spaces for "loading only." The striping shall be permanently maintained by the property owner/tenant in a clear and visible manner at all times; and
- G. Adequate signage shall be provided that directs delivery vehicles to the loading space.

As specified in the Zoning Code (Sec. 14.74.200), truck loading spaces shall not be less than ten (10) feet wide by twenty-five (25) feet long and each parking and loading space shall be accessible from a public street or alley. The project plans do not show a designated loading zone for the property. The site plan does not show the location of a truck loading spaces that does not interfere with access to the below grade garage, which would be required for trash collection or deliveries.

## 2. Chapter 14.72.020 (Maximum Fence Heights)

The maximum height of any fence, wall, or other similar structure erected, constructed, or maintained in the city shall not exceed six feet. A fence detail is shown in the project plans, but the location of the fence is not shown in the plan set. Therefore, staff is unable to determine if plans are consistent with the maximum permitted fence height <u>Chapter 14.72.020</u> of the <u>Zoning Code</u>. The site plan shall be updated to reflect compliance with the maximum permitted fence heights of <u>Chapter 14.72.020</u> of the <u>Zoning Code</u>.

3. Table LU-1 of the Land Use Classification System of the Land Use Element permits a maximum floor area ratio per net acre of 2.0:1 for a residential use.

Table B-40 of the Housing Element establishes a maximum density of 38 dwelling units per acre for sites in the Commercial Thoroughfare district.

Program 4.3.4 of the Housing Elements encourages the City to comply with maximum codified densities in the zones that allow multifamily housing.

Density Bonus Report: Any applicant requesting a density bonus and any incentive(s), waiver(s), or parking reductions provided by State Density Bonus Law shall submit a Density Bonus Report as described below concurrently with the filing of the planning application for the first discretionary permit required for the housing development.

The Land Use Element encourages a maximum floor area per net acre of 2.0 as a measure of intensity of the residential use in the Thoroughfare Commercial land use. The project proposes a floor area per net acre of 2.4:1. Staff recommends the project Information Table be updated to include the building Floor Area, which shall be related to the floor area ratio. The applicant shall address the floor area per net acre inconsistency in the density bonus letter.

The Housing Element encourages maximum densities of residential development as well as facilitating affordable housing. The permissible density is 38 dwelling units per acre, or a maximum of 25 dwelling unit. The project proposes 47 units or a density of 72 dwelling units per acre, which exceeds the permissible density of 38 dwelling units per acre.

The City's Affordable Housing Ordinance (LAMC Chapter 14.28) requires a minimum of 15 percent of the units be affordable, with a majority of the units designated as affordable at the moderate-income level and the remaining units designated as affordable at the low or very-low-income level. Under the City's Affordable Housing Ordinance, the project would require a minimum of four affordable units. The applicant is proposing seven affordable units, with four moderate-income level units and three very-low-income level units, which is consistent with the inclusionary ordinance.

Under the State's density bonus regulations (Section 65915 of the California Government Code) and the City's Affordable Housing Ordinance, the project qualifies for a density bonus based on very-low income units if it provides at least five percent very-low-income units. With three affordable units at the very-low-income level and four affordable units at the moderate level (7 affordable units total), the project is providing 28 percent of its base density as affordable, with 12 percent of its base density affordable at the very-low-income level. By providing 12 percent of its units as affordable at the very-low-income level, the project qualifies for a 38.75 percent density bonus Government Code 65915(f)(2)., or a total of 35 multiple family units. However, the applicant proposes a project with 47 units or a density of 72 dwelling units per acre. To achieve a total of 47 units, the applicant is requesting an 88% density bonus.

In the applicant's density bonus letter, the report state the 88% density bonus is necessary due to: "the project provides three additional affordable housing units over the minimum City requirement, the developer's perspective that the number of overall project units is necessary to reduce the risk and provide a safety net because of the very high cost of land, the very high cost of construction trending even higher over time, and the uncertain nature of the housing market in the future when the project units will be delivered."

According to Section 14.28.040.E of the Zoning Code, the multiple-family affordable housing codes does not "prohibit the city from granting a density bonus greater than what is described in this section for a development that meets the requirements of this section or from granting a proportionately lower density bonus than what is required by this section for developments that

do not meet the requirements of this section." The granting of a larger density bonus would be in the Council's discretion, but as proposed, the project does not comply with the objective standards.

While the applicant has advised the increased density bonus is necessary due to the inherent risk due to the cost of land and construction and the uncertainty of the market, the applicant has not provided any technical reports or evidence to support the claims related to land costs, constructions costs, real estate risks, or any other factor related to the unsubstantiated claims from the applicant for the density bonus of 88 percent.

A development with a density bonus greater than 35 percent should be based upon an increased number of BMR units consistent with the multiple-family affordable housing ordinance (Chapter 14.28 of the Zoning Code). As currently proposed, the project is not consistent with the Zoning Code (Chapter 14.28) and the objective standards of the Zoning Code. Staff recommends the density bonus report be revised to address the above listed items, or staff will recommend denial if/when it is scheduled for Planning Commission review. Overall, the project does not reflect a desired and appropriate development intensity for the CT District and the El Camino Real corridor.

4. Section 14.28.030 (Standards) of the Multiple-Family Affordable Code requires that all affordable units in a project shall be constructed concurrently with market rate units, shall be dispersed throughout the project, and shall not be significantly distinguishable by size, design, construction or materials.

The applicant proposes a 47-unit multiple-family development with 21 percent of the development with one-bedroom market-rate units (10 total units), 68 percent of the development with two-bedroom market-rate units (32 total units), and ten percent of the development with three-bedroom market-rate units (5 total units). The applicant proposes seven affordable units, with 71 percent of the affordable units being one bedroom (total of five), and 29 percent of the affordable units being two-bedroom units (total of 2), and the affordable units are distributed on floors one through three.

As currently proposed, multiple-family development is not consistent with Section 14.28.030 due to the affordable units not being dispersed throughout the development on all floors, and the two-story units being significantly distinguishable due to the size of the units being 767 square feet, while 90 percent of the market-rate units having a median unit size of 1,326 square feet. Consistent with Section 14.28.030 of the Zoning Code, staff recommends the applicant distribute the affordable units through all five floors, the percentage of affordable units be designed to not be distinguishable from the percentage of one-, two- and three-bedroom market-rate units, and the size of the affordable units not be significantly distinguishable from the market-rate units.

## INCONSISTENCIES WITH CITY REQUIREMENTS (Resolved with Conditions)

In order to enable staff to provide useful feedback, staff has provided comments outlining inconsistencies with City requirements that will be dealt with through conditions of approval. The following items will not be used to determine completeness; however, these items are recommended in order to enhance staff's understanding of the project.

1. Section 14.74.160 (Off-Street Loading Spaces) requires that loading spaces shall be provided on the site of each of the permitted uses in the Commercial Thoroughfare (CT) district when found by the commission to require the receipt or distribution of materials by vehicles or when found to be necessary for the public safety or welfare. The number of spaces shall be determined on the basis of the number of anticipated truck movements.

Since, the project's compliance with off-street loading spaces requirement is a matter of confirming consistency. Staff recommends the applicant provide information regarding the number of anticipated truck movements to assess whether the truck loading space for deliveries is necessary based on Section 14.74.160. At a future Planning Commission meeting, staff will request the commission consider whether loading spaces are required for deliveries.

## 2. Construction Management Plan

The proposed preliminary construction plan does not comply with the Construction Management Plan handout, and it must be incorporated into the plan set as directed in the Submittal Requirements handout for Commercial or Multiple-Family Design Review. We previously found the proposed CMP did not provide sufficient details for off-site truck staging for material deliveries that require multiple trucks at any one time (concrete, building materials, etc.). A Condition of Approval will be required for an updated CMP consistent with the Submittal Requirements Construction Management Plan handout, including providing greater detail on the truck staging for material deliveries that require multiple trucks at any one time (concrete, building materials, etc.) prior to the Building Permit being issued for the development. The Construction Management Plan handout is provided below:

https://www.losaltosca.gov/sites/default/files/fileattachments/community\_development/page/41491/construction\_management\_plan\_submital\_requirements\_and\_example.pdf

#### 3. Vesting Tentative Map

The Vesting Tentative Map requires the vacating of the ingress/egress easement on the subject site and a separate ingress/egress easement on the adjacent site (APN 167-60-MULT). Staff previously advised the vesting tentative map was incomplete due to lacking a letter from the neighboring property (APN 167-60—MULI) agreeing to vacating the easements. As Condition of Approval, evidence that an instrument has been recorded vacating the ingress/egress easement will be required prior to recordation of the Final Map.

#### 4. Signs

No signs were proposed for the project. Any potential signage must comply with Chapter 14.68 (Signs on Private Property). The web link to the Sign Ordinance is provided below:

https://library.municode.com/ca/los altos/codes/code of ordinances?nodeId=TIT14ZO C H14.68SIPRPR

# 5. California Department of Transportation Standard Specifications and the American Public Works Association Standard Specifications for Public works for construction Section 21 (Street Trees)

The furnishing and installation of street trees shall be in accordance with the plans and the specific standards of Section 21, Street Trees. The project plans are not consistent with Section 21, and the furnishing and installation of street trees shall be required as a Condition of Approval consistent with Section 21, Street Trees. The Section 21 standard is provided at the below link:

https://www.losaltosca.gov/sites/default/files/fileattachments/Public%20Works/page/210/guidance technical specification - section 21.pdf

# 6. Public Infrastructure Repairs

The public infrastructure shall be repaired consistent the specific standards of the Engineering Division if there are damaged to right-of-way infrastructures and otherwise displaced curb, gutter and/or sidewalks and City's storm drain inlet shall be removed and replaced as directed by the City Engineer or his designee

The infrastructure and sidewalk improvements shall be required as a Condition of Approval consistent with Engineering Standards in the attached surface improvement exhibit

https://www.losaltosca.gov/publicworks/page/surface-improvements

#### 7. Stormwater Management

The applicant shall submit a complete Stormwater Management Plan (SWMP) and a hydrology calculation showing that 100% of the site is being treated; is in compliance with the Municipal Regional Stormwater NPDES Permit (MRP). The SWMP must be reviewed and approved by a City approved third party consultant and the City Engineer at the applicant's expense. The project plans and submittal are not consistent with the Municipal Regional Stormwater NPDES Permit (MRP), but a Condition of Approval shall be required to obtain a complete Stormwater Management Plan (SWMP) and a hydrology calculation showing that 100% of the site is being treated. The Stormwater Pollution Prevention measures (Chapter 10.16) are provided at the following web link:

https://library.municode.com/ca/los altos/codes/code of ordinances?nodeId=TIT10PUSE CH10.16STPOPRME

#### 8. Sidewalk Lights

The new light fixture to be installed along El Camino Real in the vicinity of the existing bus stop shall be consistent with the Engineering Division Electrolier Specification (SL-1 and SL-2B). The project plans are not consistent with the City's Street Lighting requirements, but any sidewalk light improvements shall be required as a Condition of Approval consistent with the Street Lighting Standard Details provided at the below web link:

https://www.losaltosca.gov/publicworks/page/street-lighting

# ADDITIONAL COMMENTS (Not Related to Completeness of the Application)

In order to enable staff to provide useful feedback, it is recommended that additional information beyond the minimum requirements is provided for review. The following items will not be used to determine completeness; however, these items are recommended in order to enhance staff's understanding of the project.

1. Community Design Policy 1.7 addresses the enhancement of neighborhood character by promoting architectural design of and residential developments that is compatible in the context of surrounding neighborhoods.

Community Design Policy 4.2 requires projects improve the visual character of El Camino Real commercial area by ensuring compatibility with residential neighborhoods to the south of the corridor.

CDHR 1: Community Identity and Character: Enhance the City's unique identity and character by:

- a. Maintaining the low density, low profile residential character of the community through zoning regulations and design guidelines.
- b. Promoting site planning and project design with an emphasis on small town scale and pedestrian friendly development.
- c. Ensuring compatibility between residential and non-residential development through zoning regulations and design review.

As currently designed, the project does not meet the goals, policies and objectives of the General Plan and the Zoning Code design criteria for the CT District:

- The project does not have architectural integrity and an appropriate relationship with other structures in the immediate area in terms of height, bulk and design. The project requires a mixture of scales in building design, it should relate to the human scale, both horizontally and vertically, and be compatible and reflect the scale of surrounding structures, including the neighborhoods to the south of the corridor. The project given its prominent location on a corner lot, the design should provide lower scale elements and create more of a pedestrian scale on both of its street facing frontages.
- The horizontal and vertical building mass is not sufficiently articulated to relate to the human scale; it has variation and depth of building elevations to avoid large blank walls; and the residential elements that signal habitation such as entrances, stairs, porches, bays and balconies. The proposed building's five stories and height is not compatible with the lower scale of immediately adjacent properties, and it needs to improve its transition with adjacent lower-scaled two and three-story structures.; and
- The landscaping is not generous and inviting, the landscape and hardscape complements the building and is well integrated with the building architecture and surrounding streetscape, and the landscape includes substantial street tree canopy.

#### **ENVIRONMENTAL REVIEW**

The City of Los Altos, as the Lead Agency, has prepared an Initial Study (IS) and Mitigated Negative Declaration (MND) for the 4350 El Camino Real project in compliance with the California Environmental Quality Act (CEQA), the CEQA Guidelines (California Code of Regulations §15000 et. seq.) and the regulations and policies of the City of Los Altos, California.

Date(s)	Required Actions
October 21, 2021 to December 5, 2021 (Tentative)	AB52 Consultation: Tribal consultation under the provisions of the California Environmental Quality Act (CEQA) (Public Resources Code section 21080.3.1 subdivisions (b), (d) and (e)) for the mitigation of potential project impacts to tribal cultural resource for the above referenced project.
	A 30-day review period is proscribed by Public Resources Code section 21080.3.1, subd. (d), the tribal entity.
December 5, 2021 to December 19, 2021	Upon completion of AB52 Tribal Consultation, if these comments include substantial evidence that a potential environmental effect may occur despite the project revisions or mitigation measures included in the MND, the Lead Agency must either require further revisions to the project which would effectively avoid or mitigate that effect.
To be Determined	Notice of Intent to Adopt a Mitigated Negative Declaration to be mailed to required parties, noticed in a paper of general circulation, and posted at City Hall and the Santa Clara County Clerks Office, and any additional noticing will occur as required under Section 15072 of the California Environmental Quality Act.
To Be Determined	A 30-day public review and comment period for the Initial Study and Mitigated Negative Declaration, as required under Section 15.073 of the California Environmental Quality Act. During this period, the IS and MND will be available to local, state, and federal agencies and to interested organizations and individuals for review

Date(s)	Required Actions
To Be Determined	The City, as Lead Agency, will consider the comments it receives during the review period prior to adopting an MND.
	If these comments include substantial evidence that a potential environmental effect may occur despite the project revisions or mitigation measures included in the MND, the Lead Agency must either require further revisions to the project which would effectively avoid or mitigate that effect, or if that is not possible, prepare an EIR.
To Be Determined	Planning Commission Meeting
To Be Determined	Planning Commission Meeting
To Be Determined	City Council Meeting

As the project planner assigned to this project, you may contact me directly at (650) 947-2641 or <a href="mailto:sgallegos@losaltosca.gov">sgallegos@losaltosca.gov</a> if you have any questions.

Sincerely,

Sean K. Gallegos Associate Planner

Guido Persicone, AICP Planning Services Manager

Cc: Architect



# Community Development Department One North San Antonio Road Los Altos, California 94022

September 23, 2021 (Revised October 27, 2021)

Gregory and Angela Galatolo Via Email: agalatolo@apr.com 4350 El Camino Real Los Altos, CA 94022

Subject: 4350 EL CAMINO REAL (Application No. 19-D-01, 19-UP-01 and 19-SD-01)

Dear Mr. and Mrs. Galatolo:

This letter is an updated response to the plans and documentation for the Commercial Design Review, Use Permit and Subdivision applications for a new multiple-family building at 4350 El Camino Real. Based on City staff review, the application has been deemed **complete** for processing pursuant to the Permit Streamlining Act (California Government Code section 65920). This letter is a list of the items that will need to be addressed or provided in order for the application to be deemed complete.

The text in **black** pertains to the incompleteness letter June 30, 2019, and the comments in **red** reflect the City's new comments related to the updated submittal materials dated August 21, 2020 and the traffic report dated July 9, 2020. The City's comments in **green** reflect the new comments related to the updated submittal materials dated October 12, 2020. The City's comments in **blue** reflect the new comments related to the updated submittal materials dated November 17, 2020 and November 24, 2020. The City's comments in **brown** reflect the new comments related to the updated submittal materials dated January 27, 2021. The City's comments in **pink** reflect the new comments related to the updated submittal materials dated May 17, 2021. The City's comments in **purple** reflect the new comments related to the updated submittal materials dated July 7, 2021. The City's comments in **orange** reflect the comments related to the updated submittal materials dated August 23, 2021.

In this letter, we have included comments from the Planning Division. Your timely response to these comments will help expedite your project's review. For questions regarding the following comments from the Planning Division, please contact Sean Gallegos, Associate Planner at 650-947-2641.

Per Zoning Code Section 14.78.050, all necessary plan revisions, documentation and information to address the comments in this letter must be submitted within <u>180 days</u> of the date of this letter in order to avoid this application from being deemed expired. This application will be deemed expired on March 16, 2021. If additional time is necessary to fully address the City's comments, you may submit a written request for an extension of up to an additional 180 days. The request should include justification for the extension and outline the circumstances that have caused a delay in the submittal of the required information.

#### **Public Meeting Schedule**

The dates for the required public meetings before the Planning Commission and the City Council have not yet been scheduled and are contingent upon the application being deemed complete and publication of the environmental initial study.

Compliance with City Ordinances, Policies, and Guidelines

This application has been reviewed for compliance with the following City documents. The remaining comments in this letter are based on the following:

- General Plan
- Other City Policies
- Zoning Ordinance
- Water Conservation in Landscaping Ordinance
- Multi Family Design Review Submittal Requirements
- Density Bonus Report Requirements
- Story Pole Requirements New Development
- Construction Management Plan Submittal Requirements
- Public Art Impact Fee handout

#### Multi-Family Design Review

The comments from other City Departments are included as enclosures and the comments from the Planning Division are outlined in this letter. Consistent with 14.78.050 (Initial Application Review) of the Los Altos Municipal Code (LAMC), the following additional comments shall be addressed to comply with the Submittal requirements for Multi-Family Design Review and the Los Altos Municipal Code:

# Planning Division (Sean K. Gallegos, 650-947-2641)

#### List of Incompleteness Items

Consistent with 14.78.050 (Initial Application Review) of the Los Altos Municipal Code (LAMC), the following additional comments shall be addressed to comply with the Submittal requirements for Multi-Family Design Review and the Los Altos Municipal Code:

#### 1. Story Pole Exception - Incompleteness Items

As specified in the Zoning Code (Sec. 14.78.050), the following additional comments shall be addressed to comply with the Submittal requirements for Multi-Family Design Review. The story pole submittal must be revised to comply with the submittal requirements and City Council conditions of approval from the January 26, 2021 meeting. The City Council Direction conditions include the following:

The City Council Subcommittee shall work with applicant and staff on the following revisions to the story pole plan:

#### a. 3D Model

The pedestrian-level and flyover 3D digital models shall be revised to include more information, such as sidewalk widths, and the proposed development and adjacent buildings within the broader

streetscape area that represent the three-dimensional qualities of the proposed building within the existing context of the site's surroundings.

**Response from the City:** The City has not received a revised story pole submittal to address the comment. Therefore, the incompleteness issue has NOT been addressed by the applicant.

Response from the City: The City has not received a revised story pole submittal to address the incompleteness item. Therefore, the incompleteness issue has NOT been addressed by the applicant. The applicant's response letter received on July 7, 2021, states the City Council accepted the pedestrian-level and flyover 3D at its meeting on April 14, 2020. However, the minutes of the regular meeting of the City Council on Tuesday, January 26, 2021, states that "Council Member Lee Eng and Vice Mayor Enander shall work with the applicant and staff with the goal to make several changes to the plan by improving the flyover and street level/pedestrian video." The attached minutes indicate the City Council has not accepted the 3D models, and staff must again request the applicant work with Council Members Lee Eng and Vice Mayor Enander and staff to update the pedestrian-level and flyover 3D models. We must request the applicant provide confirmation the Council subcommittee has agreed to the proposed revisions to the 3-D digital model.

Response from the City regarding the submittal materials dated August 23, 2021: The previous incompleteness item has been resolved by the applicant. The item is now complete.

#### b. Public Notice Billboard No. 1 - Photorealistic Rendering

The public notice billboard No. 1 text shall be replaced with a photorealistic rendering, based on input from the Peninsula Real Homeowner's Association.

Response from the City: The City has not received a revised story pole submittal to address the comment. Therefore, the incompleteness issue has NOT been addressed by the applicant. For further clarification, the photorealistic rendering should be consistent with the perspective on Sheet A3.0a of the project plans dated November 17, 2020. The following text required from the Public Notice Sign Requirements for New Commercial Multi-Family and Mixed-Use Projects Handout shall be located along the top of the billboard:

4350 El Camino Real

The following text shall be added at the bottom quarter (or less) of the billboard:

- Project Description: The proposed design for 4350 El Camino Real provides 40 new market rate condominium residences, and 7 affordable residences.
- Applicant/owner name, applicant/owner phone number and applicant/owner email address
- Project planner name, project planner phone number and project planner email address.

Response from the City: The City has not received a revised story pole submittal that addresses the incompleteness item from the letter dated June 26, 2021. For further clarification, the incompleteness letter dated June 26, 2021 required the photorealistic rendering be consistent with the perspective on Sheet A3.0a of the project plans dated November 17, 2020. In the resubmittal, the billboard No. 1 includes three perspectives with the required text, including the perspective on Sheet A3.0a. However, the incompleteness letter requested that billboard No. 1 shall have a (one) photorealistic rendering, which shall be consistent with perspective on Sheet A3.0a of the project plans dated November 17, 2020 with the required text.

Therefore, the applicant has not addressed the incompleteness issue. We must request the billboard be revised consistent with the incompleteness letter dated June 26, 2021. As stated in the incompleteness letter dated June 26, 2021, and the City Council minutes of January 26, 2021, the applicant was required to work with the Council subcommittee, comprised of Council Member Lee Eng and Enander related to the billboard. We must request the applicant provide confirmation the Council subcommittee has agreed to the proposed revisions to the story pole plan.

Staff does acknowledge the billboard provides the correct text on the billboard, and no further action is required for the billboard text.

Response from the City regarding the submittal materials dated August 23, 2021: The previous incompleteness item has been resolved by the applicant. The item is now complete.

#### c. Public Notice Billboard No. 1 - Location

The public notice billboard No. 1 shall be relocated to be closer and better angled to the sidewalk to improve its visibility for pedestrians, with consideration of safety concerns.

**Response from the City:** The incompleteness issue has NOT been addressed by the applicant.

**Response from the City:** The City has not received a revised story pole submittal to address the comment. Therefore, the incompleteness issue has NOT been addressed by the applicant. For further clarification, billboard No. 1 shall be located along the eastern edge of the gas station (the one abutting PRLA), and it should be closer and better angled to the sidewalk to improve its visibility for pedestrians, with consideration of safety concerns.

Response from the City: As advised in the previous incompletes letter dated June 16, 2021, billboard No. 1 was to be revised to improve its visibility for pedestrian, with considerations for safety. In the City Council minutes of January 26, 2021, the applicant was to discuss the billboard's location with the adjacent Homeowners Association and look at the repositioning of billboard No. 1 to be more proximate and visible from the sidewalk, with due respect for safety concerns and as determined and discussed with the staff and applicant. In your response, you indicate the location of billboard No. 1 was adjusted to 1) provide the greatest visibility from the street and sidewalk; 2) recognize the safety concerns of both adjacent driveways; and allow for staff approval of the actual location prior to installation. In the resubmittal received by the City on July 7, 2021, the billboard plan continues to show billboard No. 1 in the same location as considered by the City Council on January 26, 2021.

In reviewing the Council direction from the January 26, 2021, you were directed to discuss the billboard's location with the HOA. In the resubmittal, staff did not receive documentation to confirm compliance with the incompleteness item, including proof of discussions with the HOA. However, staff separately has an email between an HOA representative, Eric Steinle and the applicant, Angie Galatalo. In the email, Mr. Steinle requested the following related to sign No. 1: the location shall be along "the eastern edge of the gas station (the one abutting PRLA) should have no text at all, and it should have a large picture showing what the building is expected to look like." In reviewing the billboard No. 1 location in the story pole plan, staff confirms the billboard is located along the eastern property line consistent with the direction from the HOA. Therefore, the applicant has resolved the incompleteness item related to the location of billboard No. 1, and no further action is required for the billboard text. As stated in your response to the City's incompleteness letter, staff will approve the actual location prior to installation.

Response from the City regarding the submittal materials dated August 23, 2021: The previous incompleteness item has been resolved by the applicant. The item is now complete.

#### ADDITIONAL COMMENTS

#### **Environmental Review**

The City of Los Altos, as the Lead Agency, has prepared an Initial Study (IS) and Mitigated Negative Declaration (MND) for the 4350 El Camino Real project in compliance with the California Environmental Quality Act (CEQA), the CEQA Guidelines (California Code of Regulations §15000 et. seq.) and the regulations and policies of the City of Los Altos, California.

## Timeline, Process and Resubmittal

Based on City staff review, the Commercial Design Review, Use Permit and Subdivision applications for a new multiple-family building at 4350 El Camino Real is deemed **complete** for processing pursuant to the Permit Streamlining Act (California Government Code section 65920).

Based on the determination of completeness, staff can provide the following preliminary and tentative schedule for the project:

Date(s)	Required Actions
September 28, 2021 to November 5, 2021 (Tentative)	AB52 Consultation: Tribal consultation under the provisions of the California Environmental Quality Act (CEQA) (Public Resources Code section 21080.3.1 subdivisions (b), (d) and (e)) for the mitigation of potential project impacts to tribal cultural resource for the above referenced project.
	A 30-day review period is proscribed by Public Resources Code section 21080.3.1, subd. (d), the tribal entity.
November 5, 2021 to November 19, 2021	Upon completion of AB52 Tribal Consultation, if these comments include substantial evidence that a potential environmental effect may occur despite the project revisions or mitigation measures included in the MND, the Lead Agency must either require further revisions to the project which would effectively avoid or mitigate that effect.
To be Determined	Notice of Intent to Adopt a Mitigated Negative Declaration to be mailed to required parties, noticed in a paper of general circulation, and posted at City Hall and the Santa Clara County Clerks Office, and any additional noticing will occur as required under Section 15072 of the California Environmental Quality Act.
To Be Determined	A 30-day public review and comment period for the Initial Study and Mitigated Negative Declaration, as

Date(s)	Required Actions
	required under Section 15.073 of the California Environmental Quality Act. During this period, the IS and MND will be available to local, state, and federal agencies and to interested organizations and individuals for review
To Be Determined	The City, as Lead Agency, will consider the comments it receives during the review period prior to adopting an MND.
	If these comments include substantial evidence that a potential environmental effect may occur despite the project revisions or mitigation measures included in the MND, the Lead Agency must either require further revisions to the project which would effectively avoid or mitigate that effect, or if that is not possible, prepare an EIR.
To Be Determined	Planning Commission Meeting
To Be Determined	Planning Commission Meeting
To Be Determined	City Council Meeting

In order to maintain the potential hearing dates, the following shall be submitted:

- 12 half-sized plan sets; and
- One digital version of plan set;

If you have any questions, please do not hesitate to contact me at (650) 947-2641 or by email at sgallegos@losaltosca.gov.

Sincerely,

Sean K. Gallegos Associate Planner

Juillo Parsicone

Guido Persicone, AICP

Planning Services Manager

Cc: Architect

Item 2.

# 19-D-01 19-UP-01 and 19-SD-01 - 4350 ECR - Completeness Letter\_revised 10.27.21

Final Audit Report 2021-10-27

Created: 2021-10-27

By: Sean Gallegos (sgallegos@losaltosca.gov)

Status: Signed

Transaction ID: CBJCHBCAABAACIBNRIyDyLvSnObRWCy2wyVTaHS85MNf

# "19-D-01 19-UP-01 and 19-SD-01 - 4350 ECR - Completeness Letter\_revised 10.27.21" History

- Document created by Sean Gallegos (sgallegos@losaltosca.gov) 2021-10-27 7:16:34 PM GMT- IP address: 73.71.169.206
- Document e-signed by Sean Gallegos (sgallegos@losaltosca.gov)

  Signature Date: 2021-10-27 7:17:15 PM GMT Time Source: server- IP address: 73.71.169.206
- Document emailed to Guido Persicone (gpersicone@losaltosca.gov) for signature 2021-10-27 7:17:19 PM GMT
- Email viewed by Guido Persicone (gpersicone@losaltosca.gov) 2021-10-27 9:33:38 PM GMT- IP address: 207.140.44.2
- Document e-signed by Guido Persicone (gpersicone@losaltosca.gov)

  Signature Date: 2021-10-27 9:33:49 PM GMT Time Source: server- IP address: 207.140.44.2
- Agreement completed. 2021-10-27 - 9:33:49 PM GMT



14700 Winchester Blvd., Los Gatos, CA 95032 | (408) 378-4010 | www.sccfd.org

PLAN REVIEW No.	21	2452	
BLDG PERMIT No.		•	

## **DEVELOPMENTAL REVIEW COMMENTS**

## Plans and Scope of Review:

## This project shall comply with the following:

The California Fire (CFC) & Building (CBC) Code, 2016 edition, as adopted by the City of Los Altos Municipal Code (LAMC), California Code of Regulations (CCR) and Health & Safety Code.

## The scope of this project includes the following:

Proposed new 105,660 SF five-story, 47-unit condominium development with two levels of underground parking.

### Plan Status:

Plans are **APPROVED** with the following conditions. (Rev. 06/09/21 KB)

## **Plan Review Comments:**

- 1. Review of this Developmental proposal is limited to acceptability of site access, water supply and may include specific additional requirements as they pertain to fire department operations, and shall not be construed as a substitute for formal plan review to determine compliance with adopted model codes. Prior to performing any work, the applicant shall make application to, and receive from, the Building Department all applicable construction permits.
- 2. **Fire Sprinklers Required:** (As noted on Sheet Ao.0.1) Approved automatic sprinkler systems in new and existing buildings and structures shall be provided in the locations described in this Section or in Sections 903.2.1 through 903.2.18 whichever is the more restrictive. For the purposes of this section, firewalls used to separate building areas shall be constructed in accordance with the California Building Code and shall be without openings or penetrations. NOTE: The owner(s), occupant(s) and any contractor(s) or subcontractor(s) are responsible for consulting with the water purveyor of record in order to determine if any modification or upgrade of the existing water service is required. A State of California licensed (C-16) Fire Protection Contractor shall submit plans, calculations, a completed permit application and appropriate fees to this department for review and approval prior to beginning their work. CFC Sec. 903.2 as adopted and amended by LOSPMC.

City	PLANS SPI	ECS NE	W RM	DL AS	OCCUPANCY	CONST. TYPE	Applica	ntName		DATE	PAGE			
LOS				X	R-2/S-2	IIIA/IA	•	Gregory & A	ngela Galatolo	06/08/2021	or	4		
SEC/FLOOR	AREA		LOAI	) [I	PROJECT DESCRIP	TION			PROJECT TYPE OR SYSTEM					
5+2UG	105,660	0			Commercial	Development								
NAME OF PRO	OJECT					LOCATION								
MULTI-FAMILY DWELLING						4350	4350 El Camino Real Los Altos							
TABULAR FIRE FLOW REDUCTION FOR FI					REDUCTIO	N FOR FIRE SPRINKL	ERS	REQUIRED FIRE F	LOW @ 20 PSI	BY				
4750						75%			1500	Baker	r, Kathy			



14700 Winchester Blvd., Los Gatos, CA 95032 | (408) 378-4010 | www.sccfd.org

PLAN REVIEW No.	21	2452	
BLDG PERMIT No.			

## **DEVELOPMENTAL REVIEW COMMENTS**

- 3. Water Supply Requirements: (As noted on Sheet C4.0) Potable water supplies shall be protected from contamination caused by fire protection water supplies. It is the responsibility of the applicant and any contractors and subcontractors to contact the water purveyor supplying the site of such project, and to comply with the requirements of that purveyor. Such requirements shall be incorporated into the design of any water-based fire protection systems, and/or fire suppression water supply systems or storage containers that may be physically connected in any manner to an appliance capable of causing contamination of the potable water supply of the purveyor of record. Final approval of the system(s) under consideration will not be granted by this office until compliance with the requirements of the water purveyor of record are documented by that purveyor as having been met by the applicant(s). 2019 CFC Sec. 903.3.5 and Health and Safety Code 13114.7.
- 4. **Standpipes Required:** (As noted on Sheet A0.0.1) Standpipe systems shall be provided in new buildings and structures in accordance with this section. Fire hose threads used in connection with standpipe systems shall be approved and shall be compatible with fire department hose threads. The location of fire department hose connections shall be approved. Standpipes shall be manual wet type. In buildings used for high-piled combustible storage, fire hose protection shall be in accordance with Chapter 32. Installation standard. Standpipe systems shall be installed in accordance with this section and NFPA 14 as amended in Chapter 47. CFC Sec. 905.
- 5. **Public/Private Fire Hydrant(s) Required:** (As noted on Sheet C4.0) Provide public fire hydrant (s) at location(s) to be determined jointly by the Fire Department and San Jose Water Company. Maximum hydrant spacing shall be 500 feet, with a minimum single hydrant flow of 1,500 GPM at 20 psi, residual. Fire hydrants shall be provided along required fire apparatus access roads and adjacent public streets. CFC Sec. 507, and Appendix B and associated Tables, and Appendix C.
- 6. **Emergency responder radio coverage in new buildings:** (As noted on Sheet A0.0.1) All new buildings shall have approved radio coverage for emergency responders within the building based upon the existing coverage levels of the public safety communication systems of the jurisdiction at the exterior of the building. This section shall not require improvement of the existing public safety communication systems.
- 7. **Two-way communication system:** (As noted on Sheet A0.0.1) Two-way communication systems shall be designed and installed in accordance with NFPA 72 (2016 edition), the California Electrical Code (2013 edition), the California Fire Code (2016 edition), the California Building Code (2016 edition), and the city ordinances where two way system is being installed, policies, and

City	PLANS SP	PECS	NEW	RMDL	AS	s oc	CUPANCY	CONS	T. TYPE	ApplicantName					D	ATE	PAGE	
LOS		]	X		X	I R	-2/S-2	III	[A/IA	Gregory & Angela Galatolo				06	/08/2021	0	of	
SEC/FLOOR	AREA			LOAD	F	PROJEC	T DESCRIPT	TION					PROJECT	TYPE OR SYST	ЕМ			
5+2UG	105,66	0				Com	mercial	Deve	opment Design Review									
NAME OF PR	OJECT								LOCATION									
MULTI-I	FAMILY	/ DV	NEI	LLING	G				4350	4350 El Camino Real Los Altos								
TABULAR FIRE FLOW REDUCTION FOR F						N FOR F	IRE SPRINKLE	ERS REQUIRED FIRE FLOW @ 20 PSI			В	· -						
4750					75	5%	1500					Bakeı	, Kathy	•				



14700 Winchester Blvd., Los Gatos, CA 95032 | (408) 378-4010 | www.sccfd.org

PLAN REVIEW No.	21	2452	
BLDG PERMIT No.			

## DEVELOPMENTAL REVIEW COMMENTS

standards. Other standards also contain design/installation criteria for specific life safety related equipment. These other standards are referred to in NFPA 72.

- 8. **Fire Alarm System Requirement:** (As noted on Sheet A0.0.1) The building shall be provided with a fire alarm system in accordance with CFC #907.2.9.
- 9. **Required Aerial Access**: (As noted on Sheet A8.0) Where required: Buildings or portions of buildings or facilities exceeding 30 feet (9144 mm) in height above the lowest level of fire department vehicle access shall be provided with approved fire apparatus access roads capable of accommodating fire department aerial apparatus. Overhead utility and power lines shall not be located within the aerial fire apparatus access roadway. 2. Width: Fire apparatus access roads shall have a minimum unobstructed width of 26 feet (7925) in the immediate vicinity of any building or portion of building more than 30 feet (9144 mm) in height. 3. Proximity to building: At least one of the required access routes meeting this condition shall be located within a minimum of 15 feet (4572) and a maximum of 30 feet (9144mm) from the building, and shall be positioned parallel to one entire side of the building, as approved by the fire code official. CFC Chp. 5 and SCCFD SD&S A-1. Fire Lane shall be provided along the full length of the Los Altos Avenue side of the structure.
- 10. **Fire Lanes Required:** (As noted on Sheet C2.0) Required fire apparatus access roads to include areas required for aerial apparatus access, shall be designated and marked as a fire lane as set forth in Section 22500.1 of the California Vehicle Code.
- 11. **Required Fire Dept. Access:** (As shown on Sheet C4.0) Commercial and Industrial Developments 1. **Buildings exceeding three stories or 30 feet in height.** Buildings or facilities exceeding 30 feet (9144 mm) or three stories in height shall have a least two means of fire apparatus access for each structure. 2. Buildings exceeding 62,000 square feet in area. Buildings or facilities having a gross building area of more than 62,000 square feet (5760 mm) shall be provided with two separate and approved fire apparatus access roads. Exception: Projects having a gross building area of up to 124,000 square feet (11520 mm) that have a single approved fire apparatus access road when all buildings are equipped throughout with approved automatic sprinkler systems. CFC Sec.903 as adopted and amended by LOSMC.
- 12. **Fire Department Connections:** (As noted on Sheet C4.0) Fire department connections shall be located within 10' of the main PIV and 100' of a public hydrant and with respect to hydrants, driveways, buildings and landscaping, shall be so located that fire apparatus and hose connected to supply the system will not obstruct access to the buildings for other fire apparatus. They shall be in a

City	PLANS SPECS NE	W RMDL	AS OC	CCUPANCY	CONST. TYPE	ApplicantName			DATE	PAGE	
LOS			<b>X</b> R	R-2/S-2	IIIA/IA	Gregory & Angela Galatolo			06/08/2021	3 of_	4
SEC/FLOOR	AREA	LOAD	PROJEC	CT DESCRIPT	ION			PROJECT TYPE OR SYSTEM			
5+2UG	105,660		Com	mercial l	nercial Development Design Review						
NAME OF PROJECT											
MULTI-FAMILY DWELLING					4350	El Ca	mino Real L	os Altos			
TABULAR FIRE FLOW REDUCTION FOR F						ERS	REQUIRED FIRE FL	OW @ 20 PSI	BY		
4750					75%			1500	Baker	, Kathy	



14700 Winchester Blvd., Los Gatos, CA 95032 | (408) 378-4010 | www.sccfd.org

PLAN REVIEW No.	21	2452	
BLDG PERMIT No.			

## **DEVELOPMENTAL REVIEW COMMENTS**

visible location on the street address side of the building and be immediately accessible and without obstructions at all times. A working space of not less than 36 inches, both in width and depth and 78 inches in height shall be provided and maintained. Physical protection in accordance with Section 312 shall be provided if subject to impact by a motor vehicle. Signs shall be provided and mounted on the FDC and shall indicate the location and connection they are serving. [CFC Section 912] [SCCFD SP-2 and W-3].

- 13. **Construction Site Fire Safety:** All construction sites must comply with applicable provisions of the CFC Chapter 33 and our Standard Detail and Specification SI-7. Provide appropriate notations on subsequent plan submittals, as appropriate to the project. CFC Chp. 33
- 14. **Address identification:** New and existing buildings shall have approved address numbers, building numbers or approved building identification placed in a position that is plainly legible and visible from the street or road fronting the property. These numbers shall contrast with their background. Address numbers shall be Arabic numbers or alphabetical letters. Numbers shall be a minimum of 4 inches (101.6 mm) high with a minimum stroke width of 0.5 inch (12.7 mm). Where access is by means of a private road and the building cannot be viewed from the public way, a monument, pole or other sign or means shall be used to identify the structure. CFC Sec. 505.1

This review shall not be construed to be an approval of a violation of the provisions of the California Fire Code or of other laws or regulations of the jurisdiction. A permit presuming to give authority to violate or cancel the provisions of the Fire Code or other such laws or regulations shall not be valid. Any addition to or alteration of approved construction documents shall be approved in advance. [CFC, Ch.1, 105.3.6]

City	PLANS SPE	CS NE	N RMD	_ AS	s oc	CUPANCY	CON	ST. TYPE	ApplicantName			DATE	PAGE						
LOS		X		X	R	k-2/S-2	II	IA/IA	•	Gregory & Angela Galatolo		C	06/08/2021	_4	OF_	4			
SEC/FLOOR	AREA		LOAD		PROJEC	T DESCRIPT							PROJECT TYPE OR SYS	TEM					
5+2UG	105,660	)			Com	mercial	Deve	lopment	opment Design Review										
NAME OF PR	OJECT							LOCATION											
MULTI-I	FAMILY	DWI	ELLIN	G				4350	El Ca	am	ino	Real	L	os Altos					
TABULAR FIR	E FLOW					REDUCTION	N FOR F	IRE SPRINKLE	RS	RE	QUIF	RED FIR	FL	.OW @ 20 PSI		ву			
4750				5%						1500		Baker	, Kath	y					

From: Neeraj Paliwal

To: Los Altos Planning Commission

**Subject:** We don't support apartments on 4350 El Camino

**Date:** Thursday, March 17, 2022 3:42:35 PM

## City Planner,

We appreciate the opportunity to share our opinion on the topic. We oppose this apartment development project.

Neeraj Paliwal 975 Mercedes Ave



# PLANNING COMMISSION PUBLIC HEARING NOTICE

Project Site: 4350 El Camino Real

Meeting Date and Time: 7:00 p.m., Thursday, March 17, 2022

Applicant: Gregory and Angela Galatolo

Project Description: Multiple-Family Design Review, Conditional Use Permit and Tentative Subdivision map for a new multiple-family development with a five-story building with 47 condominium units along El Camino Real with two levels of underground parking. The proposal includes seven affordable units with four moderate-income units and three very-low-income units, and a density bonus with development incentives to allow for increased building height and a reduced parking aisle width. A Mitigated Negative Declaration with Mitigation Monitorin and Reporting Program in compliance with the California Environmental Quality Act (CEQA) will be considered.

Per California Executive Order N-29-20, the Commission will meet via teleconference only. Members the Public may call (650) 419-1505 to participate in the conference call (Meeting ID: 481935182 or via tweb at <a href="https://tinyurl.com/yfhf3rpy">https://tinyurl.com/yfhf3rpy</a>) Members of the Public may only comment during times allotted for public comments. Public testimony will be taken at the direction of the Chair and members of the public may only comment during times allotted for public comments. Members of the public are also encouraged to submit written testimony prior to the meeting at <a href="mailto:PlanningCommission@losaltosca.gc">PlanningCommission@losaltosca.gc</a> Emails received prior to the meeting will be included in the public record.

Project Planner: Radha Hayagreev, (408)-796-4350

## rnayagreev@losaltosca.gov

Project plans and information are available for review electronically <a href="https://www.losaltosca.gov/communitydevelopment/page/4350-el-camino-real-19-d-01-19-01-and-19-sd-01">https://www.losaltosca.gov/communitydevelopment/page/4350-el-camino-real-19-d-01-19-01-and-19-sd-01</a> The staff report and project plans are posted on the City's website the Thursday before the meet date. <a href="https://www.losaltosca.gov/planningcommission/page/planniccommission-63">https://www.losaltosca.gov/planningcommission/page/planniccommission-63</a>. Written comments may be mailed to the Plannic Division at Los Altos City Hall or emailed to the Project Planner.

Notice Date: March 2, 2

From: <u>Parveen Panwar</u>

**To:** <u>Los Altos Planning Commission</u>

**Subject:** We don't support apartments on 4350 El Camino

**Date:** Thursday, March 17, 2022 4:13:50 PM

we don't support this project

Parveen Panwar 83 alma ct, los altos

--

Stay Humble, Stay Happy and Stay ACTIVATED

Best Regards,

Parveen Panwar

From: <u>Soniya Paliwal</u>

To: Los Altos Planning Commission

**Subject:** We say NO to the apartments on 4350 El Camino

**Date:** Thursday, March 17, 2022 3:54:52 PM

## City Planner,

We appreciate the opportunity to share our opinion on the topic. We oppose this apartment development project.

Soni Paliwal 975 Mercedes Ave



# PLANNING COMMISSION PUBLIC HEARING NOTICE

Project Site: 4350 El Camino Real

Meeting Date and Time: 7:00 p.m., Thursday, March 17, 2022

Applicant: Gregory and Angela Galatolo

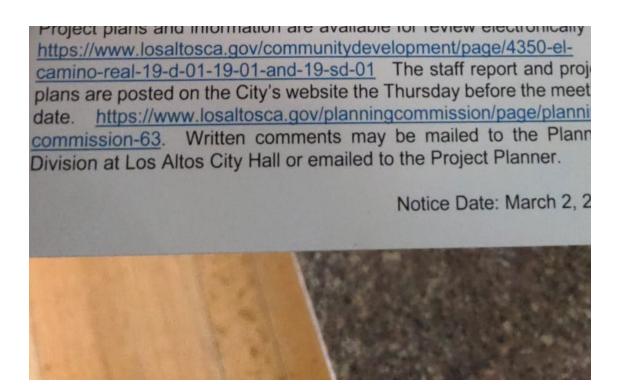
Project Description: Multiple-Family Design Review, Conditional Use Permit and Tentative Subdivision map for a new multiple-family development with a five-story building with 47 condominium units along El Camino Real with two levels of underground parking. The proposal includes seven affordable units with four moderate-income units and three very-low-income units, and a density bonus with development incentives to allow for increased building height and a reduced parking aisle width. A Mitigated Negative Declaration with Mitigation Monitorin and Reporting Program in compliance with the California Environmental Quality Act (CEQA) will be considered.

Per California Executive Order N-29-20, the Commission will meet via teleconference only. Members the Public may call (650) 419-1505 to participate in the conference call (Meeting ID: 481935182 or via tweb at <a href="https://tinyurl.com/yfhf3rpy">https://tinyurl.com/yfhf3rpy</a>) Members of the Public may only comment during times allotted for public comments. Public testimony will be taken at the direction of the Chair and members of the public may only comment during times allotted for public comments. Members of the public are also encouraged to submit written testimony prior to the meeting at <a href="mailto:PlanningCommission@losaltosca.go">PlanningCommission@losaltosca.go</a> Emails received prior to the meeting will be included in the public record.

Project Planner: Radha Hayagreev, (408)-796-4350

rhayagreev@losaltosca.gov

Desired along and information are quallable for review electronically



## Radha Hayagreev

**From:** manoj vittal <manojvittal1@gmail.com>

**Sent:** Friday, March 11, 2022 2:20 PM **To:** Los Altos Planning Commission

**Cc:** Radha Hayagreev **Subject:** 4350 El Camino project

Dear Sir/Madam,

I am a Los Altos resident and would like to convey my objection to the project at 4350 El Camino. It greatly increases congestion in our neighborhood in an already congested area. There are stricter rules in our city for even 2-storeyed single family home remodeling or construction, however I see many of these multi-storey buildings popping up along el camino. Yet another one is definitely not good for our neighborhood and city. Once again I strongly oppose the permit for such a project,

**Thanks** 

Manoj

Item 2.

Fw: Testimony for 4350 El Camino Real - 19-D-01, 19-UP-01 and 19-SD-01 on March 17, 2022

## Diana Tong < diktong@hotmail.com>

Mon 3/14/2022 1:13 PM

To: Radha Hayagreev <rhayagreev@losaltosca.gov>

3 attachments (7 MB)

test-los-altos-0314.pdf; test-los-altos-0314.pptx; losaltos-planningcomm-notice-4350-el-camino.pdf;

#### Resend for to correct the email address.

From: Diana Tong

Sent: Monday, March 14, 2022 1:07 PM

To: PlanningCommission@losaltosca.gov < PlanningCommission@losaltosca.gov >

Cc: rhayagreev@losaltoca.gov <rhayagreev@losaltoca.gov>

Subject: Testimony for 4350 El Camino Real - 19-D-01, 19-UP-01 and 19-SD-01 on March 17, 2022

Title: Testimony for 4350 El Camino Real - 19-D-01, 19-UP-01 and 19-SD-01 Public Hearing on March 17, 2022

To: Los Altos City Planning Commission (PlanningCommission@losaltosca.gov)

From: Diana Leung (Resident and Homeowner of 4388 El Camino Real, Los Alto, CA 94022)

cc: Radha Hayagreev Los Altos City Project Planner (rhayagreev@losaltoca.gov)

Data: March 14, 2022

My name is Diana Leung. I am a resident and homeowner of a condominium unit from

4388 El Camino Real Los Altos CA 94022. The property is just located next to the planning project. At least 24 units of 4388 El Camino Real Los Alto are seriously impacted by

this plan project 4350 El Camino Real - 19-D-01, 19-UP-01 and 19-SD-01 project request.

I *object to the 4350 El Camino project plan* for the following reasons listed in the attached documents

which are in both power point and pdf formats:

- 1. Existing 4388 El Camino Real Property
- 2. My Unit & Planning Project Interaction

- 3. Impact Street View from My Unit
- 4. Affect Air Flow & Sunlight To My Unit
- 5. Preserve My Unit Privacy
- 6. Rain Runoff Spill onto my balcony
- 7. Affect Existing Landscape
- 8. Decrease Property Value
- 9. Summary

I can be reached via email diktong@hotmail.com. Please let me know if you have any questions.

Sincerely, Diana Leung

diktong@hotmail.com

## Public Testimony for 4350 El Camino Real - 19-D-01, 19-UP-01 and 19-SD-01 Public Hearing on March 17, 2022

To: City of Los Altos CA Planning Commission (PlanningCommission@losaltosca.gov)

By: Diana Leung (resident & homeowner of 4388 El Camino Real) on March 14, 2022

## Contents

- 1. Existing 4388 El Camino Real Property
- 2. My Unit & Planning Project Interaction
- 3. Impact Street View from My Unit
- 4. Affect Air Flow & Sunlight to My Unit
- 5. Preserve My Unit Privacy
- 6. Rain Runoff May Spill on to My Unit Balcony
- 7. Affect Existing Landscape
- 8. Decrease Property Value
- 9. Summary


# 1. Existing 4388 El Camino Real Property

- Developed in 2009; Property Height is 38 feet
- Property is located next to planning project (which is currently a gas station site)
- Up to 24 units in this property are seriously impacted by the plan project



# 1. Existing 4388 El Camino Real Property (cont'd)

• Picture of affected units facing from El Camino east side



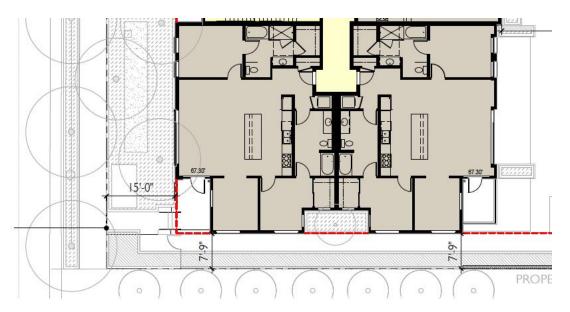
Picture 1
(South Side Bldg Property Line Pole)

# 2. My Unit & Plan Project Interaction

- My unit's window and balcony is facing El Camino Real east and is the 1<sup>st</sup> unit from Los Alto Ave
- My unit has 2 2x4 windows and 1 balcony facing El Camino Real east.
   And they are only source of air and sunlight to my units
- According to project planning document
   (attach\_b\_-\_4350\_ecr\_complete\_street\_commission\_plan\_set\_8.20.19.pdf)
  - A.3.2 SOUTH ELEVATION (Los Altos Ave) Height of Building is 65 feet
  - A.1.0 SOUTH ELEVATION (Los Altos Ave) Building is built from property line is 7 feet 9 inches

# 2. My Unit & Planning Project Interaction (cont'd)





Picture 2 Picture 3

# 2. My Unit & Planning Project Interaction (cont'd)

- Planning project south building with 7 feet 9 inches distance from property line
- The distance between my unit building and new south building will be less than 16 feet and the height of the new south building is 65 feet which is almost double the height of my property building

# 3. Impact Street View from My Unit

Existing street view from my unit

Picture 4
From my window





Picture 5
From my balcony

# 3. Impact Street View from My Unit (cont'd)

- With the south side building plan, the existing street view from my unit is all gone
- My unit street view will be completely blocked by the new project plan south side building

# 4. Affect Air Flow & Sunlight to My Unit

- Project planning south side building is built in front of my unit is less than 16 feet
- As mentioned in previous slides that east side window & balcony is the only source of fresh air and sunlight to my unit
- No direct air flow can be come to my unit with the project plan

# 4. Affect Air Flow to My Unit

- Project planning south side building is built in front of my unit
- As mentioned in previous slides that east side window & balcony is only source of fresh air to my unit.
- No direct air flow can be come to my unit. As a result, it will affect our health.

# 5. My Unit Privacy

- Distance between project plan south side building and my unit is less than 16 feet
- My existing privacy is lost due to project plan south side building is a 5-floor building; each floor has two units. Each unit has windows and balcony facing my unit
- Noise is another concern due to two buildings are so closed to each others
- During nighttime, light from new building's units affects my unit privacy

# 6. Rain Runoff May Spill into My Balcony

- Distance between project planning south side building and my unit is less than 16 feet
- Height of south side building is 65 feet and height of my unit building is 38 feet
- Rain runoff spill on to my balcony and water damage to my unit building can occur

# 7. Affect Existing Landscape

- Distance between project planning south side building and my unit is less than 16 feet
- Deprive the trees of sunlight that is needed for their survival

## 8. Decrease Property Value

Height and property line of project plan south side building
 DECREASES the value of my property

## 8. Summary

I object to the existing project plan on 4350 El Camino Real due to the following reasons:

- Loss of Street View
- Loss of Sunlight
- Loss of Fresh Air Flow
- Loss of Privacy
- Affects Existing Landscape
- Loss of Property value
- Water damage to my unit property

16

#### Item 2.

## Fwd: Proposed Development at 4350 El Camino Real

## carol redfield <carol.redfield@gmail.com>

Tue 3/22/2022 4:06 PM

To: Radha Hayagreev <rhayagreev@losaltosca.gov>

Cc: Los Altos Planning Commission < Planning Commission@losaltosca.gov>

View of flags for the proposed development from our kitchen window.



## Begin forwarded message:

**From:** carol redfield < <u>carol.redfield@gmail.com</u>>

Subject: Proposed Development at 4350 El Camino Real

Date: March 22, 2022 at 7:58:16 AM PDT

To: rhayagreev@losaltosca.gov

Cc: planningcommission@losaltosca.gov

Dear Ms Hayagreev -

We were sorry to miss your meeting on March 17 concerning the Galatolo development at 4350 El Camino Real.

We have lived at 1101 Los Altos Ave for 27 years. During this time, we have obviously seen a tremendous change in the neighborhood along the El Camino corridor near us. Most of the changes have been very positive and we are generally in support of the development at 4350 El Camino. We have one general concern about increased high rise development in this area and one specific concern about hte proposed plans for the site.

In general, the ambient noise level from air conditioners at these multi-unit sites has fundamentally changed our outdoor environment. We used to live in a quiet zone at night, but the regular hum of air conditioning noise is now present three seasons of the year. We would ask that you do everything possible to mitigate air conditioning noise in the new development. We have a clear line of site to the proposed new roofline indicating that we will have no buffer from any air conditioning noise from the roof.

Item 2.

Specifically, we are opposed to the unnecessary allowance for extra height being offered to the site which seems in every possible way an unnecessary aspect of the development which is harmful to the local community. We support the inclusion of high density and low income units, but only within the zoning restrictions that exist for a reason. We see no reason to make an exception for this development and ask that you require changes to the proposed plans to keep the development within the current zoning restrictions.

The flags defining the proposed roofline are clearly visible from our kitchen window but I can't seem to get them to show up in a photo. I will try at another time of day and will forward the photo to you if I can get them show.

We appreciate your consideration and would be happy to discuss this further with you.

Chris and Carol Redfield 1101 Los Altos Ave Los Altos, CA 94022 650-862-6958

## Radha Hayagreev

**From:** manoj vittal <manojvittal1@gmail.com>

**Sent:** Friday, March 11, 2022 2:20 PM **To:** Los Altos Planning Commission

**Cc:** Radha Hayagreev **Subject:** 4350 El Camino project

Dear Sir/Madam,

I am a Los Altos resident and would like to convey my objection to the project at 4350 El Camino. It greatly increases congestion in our neighborhood in an already congested area. There are stricter rules in our city for even 2-storeyed single family home remodeling or construction, however I see many of these multi-storey buildings popping up along el camino. Yet another one is definitely not good for our neighborhood and city. Once again I strongly oppose the permit for such a project,

**Thanks** 

Manoj

