



Date: 318/24

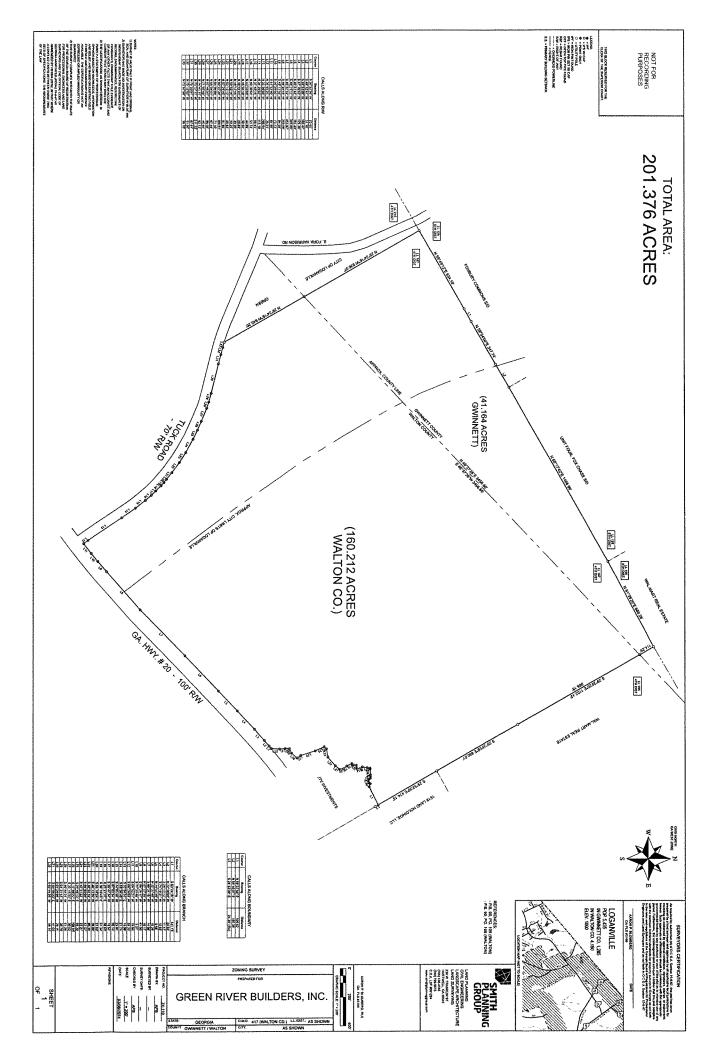
CITY OF LOGANVILLE Department of Planning & Development P.O. Box 39 4303 Lawrenceville Road Loganville, GA 30052 770.466.2633

Application # A 24-012

REQUEST FOR ANNEXATION

A PETITION TO ANNEX PROPERTY INTO THE CITY OF LOGANVILLE, GEORGIA

APPLICANT INFORMATION	PROPERTY OWNER INFORMATION*			
Green River Builders, Inc. c/o Mahaffey NAME: Pickens Tucker, LLP ADDRESS: 1550 North Brown Road, Suite 125 CITY: Lawrenceville STATE: Georgia Zip: 30043 PHONE: 770 232 0000	NAME: Multiplesee attached ADDRESS: CITY: STATE: Zip: PHONE: (*attach additional pages if necessary to list all owners)			
Applicant is: ☐ Property Owner ☑ Contract Purcha	ser			
CONTACT PERSON: Shane Lanham EMAIL: slanham@mptlawfirm.com	PHONE: 770 232 0000 FAX: 678 518 6880			
PROPERTY	INFORMATION			
MAP & PARCEL # Multiple PRESENT ZONING: (Separate rezoning request required) ADDRESS: Highway 20 at Tuck Road COUNTY: Walton & Gwinnett ACREAGE: 41.146 PROPOSED DEVELOPMENT: Mixed-use development				
You must attach: Depolication Fee Oblegal Description Plat of Property Officer of Intent Application Fee Oblegal Description Plat of Property Officer of Intent Application Fee Oblegal Description Plat of Property Officer of Intent Application Fee Oblegal Description Plat of Property Officer of Intent Application Fee Oblegal Description Plat of Property Officer of Intent Application Fee Oblegal Description Plat of Property Officer of Intent Application Fee Oblegal Description Officer of Intent A				
Pre-Application Conference Date: February 2nd 2024 Accepted by Planning & Development: DATE: 318/24 FEE PAID: \$300.00 CHECK #5896 RECEIPT #2000 TAKEN BY: B DATE OF LEGAL NOTICE: NEWSPAPER: THE WALTON TRIBUNE				
PLANNING COMMISSION RECOMMENDATION: Approve Approve w/conditions Deny No Recommendation Commission Chairman: DATE: 4/27/24				
CITY COUNCIL ACTION: Approved Approved vor Referred Back to Planning C				
Mayor City Clerk	Date			



PROPERTY OWNER LIST - REZONING

Name	Address	Parcel No.	County
Tuck Family Farm, LLLP	1221 Dials Plantation Dr	LG060010	Walton
	Statham, GA 3066		
Tuck Family Farm, LLLP	1221 Dials Plantation Dr	LG060010A00	Walton
-	Statham, GA 3066		
Tuck Family Farm, LLLP	1221 Dials Plantation Dr	LG060010ADP	Walton
	Statham, GA 3066		
Tuck Family Farm, LLLP	1221 Dials Plantation Dr	LG0600100DP	Walton
	Statham, GA 3066		
Stephens, Chad Tuck &	P.O. Box 1058	LG060009	Walton
Stephens, Sandra Pendley	Loganville, GA 30052		
CSAT Enterprises LLC	P.O. Box 1058	LG060011	Walton
	Loganville, GA 30052		

Application	#	A	

Applicant's Certification

The undersigned hereby certifies that they are authorized by and that all information contained herein is complete and a	
	3/7/24
Applicant's Signature	Date
Shane Lanham, Attoney for	Applicant
Print Name and Title	
Sworn to and subscribed before me this day of (Seal)	Yonna L. Bower
COUNTY CHILLIANS TO STONE EXPIRES MARCH	Signature of Notary Public
Property Owner's (complete a separate form	
The undersigned hereby certifies that they are: (check all the	nat apply)
a) the owner of record of property contained	in this application, and/or
b) the Chief Executive of a corporation or ot property and is duly authorized to make this application.	her business entity with ownership interest in the ation, and
that all information contained in this application is comple	te and accurate to the best of their knowledge.
Owner's Signature	Date
Print Name and Title	
Sworn to and subscribed before me this day of	, 20
(Seal)	Signature of Notary Public
	Numarite of Notary Public

Application #	A	
---------------	---	--

Applicant's Certification

	y certifies that they are a contained herein is com				
Charles !	Kupant 1			<u>03/07/</u>	2024
Applicant's Signature				Date	
CHARLES P.	RICHARDS C	FO			
Print Name and Title					
Sworn to and subscribe	d before me this	_day of <u>Mu</u>	mel, 20	24 N.	~
	Notary Public, Georgia Newton County My Commission Expires February 27, 2026	Sig	gnature of Nota	ary Public	
	Property (complete a se	Owner's Cert			
	(complete a se	parate form for	cacii owner)		
The undersigned hereby	certifies that they are: (check all that a	pply)		
a) the ow	ner of record of property	contained in t	his application	and/or	
b) the Ch	ief Executive of a corpor luly authorized to make	ation or other l	ousiness entity		interest in the
that all information con	tained in this application	is complete an	d accurate to t	he best of their l	knowledge.
Shuys Li		1			
Owner's Signature				Date	
Sherry S. Grid Print Name and Title	der, Managing	Prestner	Juck Fo	amily Fo	in LLLP
Sworn to and subscribed	I before me this	day of Ma	reh_, 20_	24	
(Seal)	TINA N. ULMER	t (In l	n	
	Notary Public, Georgia Newton County My Commission Expires February 27, 2026	Sig	nature of Nota	ry Public	
,		A.			Page 2 of

Application	# A	

Owners

Applicant's Certification

The undersigned hereby certifies that they are authorized by the property owner(s) to make this application and that all information contained herein is complete and accurate, to the best of their knowledge.

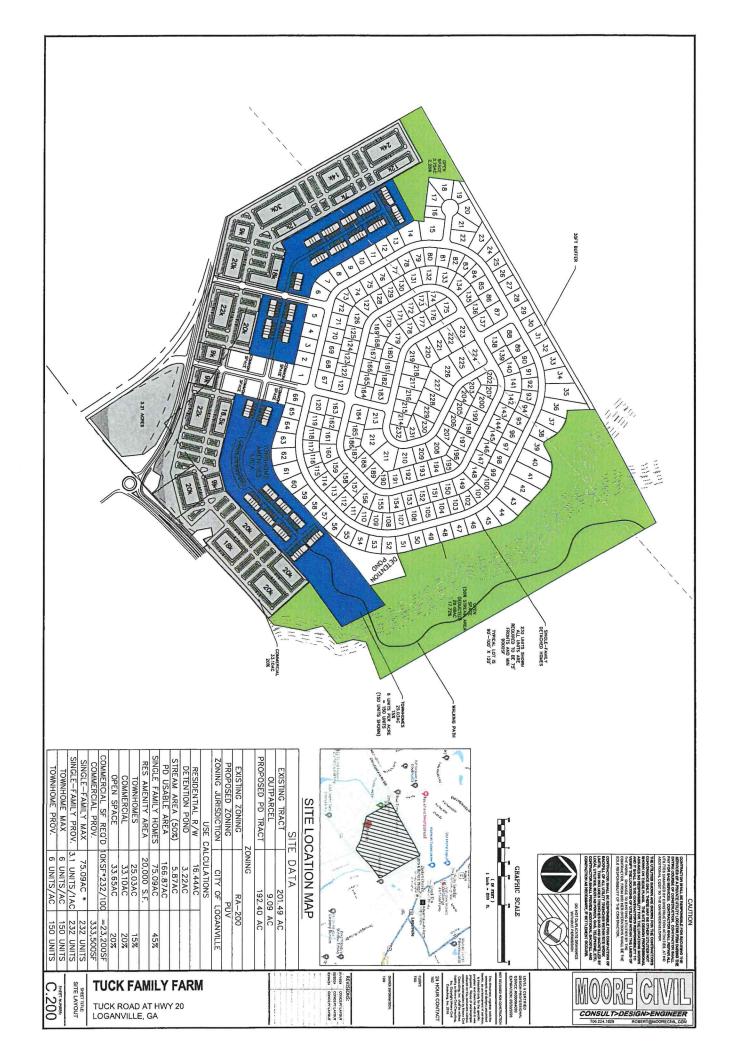
Chad T. Show	3-7-24
Applicant's Signature	Date
Chad Ti Staplens	
Print Name and Title	
(Seal) GABRIELLE SCHALLER	MMM, 2024. Belarle Fliels
Notary Public - State of Georgia Gwinnett County My Commission Expires Oct 27, 2026	Signature of Notary Public
Property Owner' (complete a separate fo	
The undersigned hereby certifies that they are: (check all	that apply)
a) the owner of record of property contain	ed in this application, and/or
b) the Chief Executive of a corporation or property and is duly authorized to make this appl	other business entity with ownership interest in the ication, and
that all information contained in this application is comp	lete and accurate to the best of their knowledge.
Owner's Signature	Date
Print Name and Title	
Sworn to and subscribed before me this day of	, 20
(Seal)	Signature of Notary Public

Application	#	A	
-------------	---	---	--

Ordners Applicant's Certification

The undersigned hereby certifies that they are authorized by the property owner(s) to make this application and that all information contained herein is complete and accurate, to the best of their knowledge.

Clark Tollar	3-7-24
Applicant's Signature	Date
	lenber
Print Name and Title	
(Seal) GABRIELLE SCHALLER	MMM, 2024. Pehull Mill
Notary Public - State of Georgia Gwinnett County My Commission Expires Oct 27, 2026	Signature of Notary Public
Property Owner's (complete a separate for	
The undersigned hereby certifies that they are: (check all t	hat apply)
a) the owner of record of property contained	l in this application, and/or
b) the Chief Executive of a corporation or or property and is duly authorized to make this application.	ther business entity with ownership interest in the ation, and
that all information contained in this application is comple	te and accurate to the best of their knowledge.
Owner's Signature	Date
Print Name and Title	
Sworn to and subscribed before me this day of	, 20
(Seal)	C' (NI)
	Signature of Notary Public



ABUTTING PROPERTY OWNERS LIST

Name/Address	Parcel Number
GREEN CHRISTOPHER JAMES &	C0040009B00
GREEN MICHELLE YVONNE	
4565 TUCK ROAD	
LOGANVILLE, GA 30052	
GREEN CHRISTOPHER J &	C0040009D00
GREEN MICHELLE Y	
4565 TUCK ROAD	
LOGANVILLE, GA 30052	
JTV INVESTMENT GROUP LLC	LG060008
PO BOX 235	
LOGANVILLE, GA 30052	
JTV INVESTMENT GROUP LLC	LG060007
PO BOX 235	
LOGANVILLE, GA 30052	
1618 LAND HOLDINGS LLC	LG060005
1550 NORTH BROWN RD	
SUITE 130	
LAWRENCEVILLE, GA 30043	
WAL-MART REAL ESTATE	LG040001
BUSINESS TRUST	
%RE PROPERTY TAX DEPT	
PO BOX 8050 MS 0555	
BENTONVILLE, AR 727160555	
WAL-MART REAL ESTATE BUSINESS	R5160 001
PO BOX 8050	
BENTONVILLE AR 72716-8055	
EPIC ENDEAVORS REAL ESTATE LLC	R5160 258
4560 TRUMBLE TER	
SNELLVILLE GA 30039	
MARTINEZ ANA MARINA	R5129 191
4411 FIDDLERS BND	
LOGANVILLE GA 30052	
SWH 2017-1 BORROWER LP	R5129 190
PO BOX 803467	
DALLAS TX 75380	
CANALES JOSE G	R5129 189
4391 FIDDLERS BND	
LOGANVILLE GA 30052	
SWH 2017-1 BORROWER LP	R5129 188
PO BOX 803467	
DALLAS TX 75380	

FYR SFR BORROWER LLC	R5129 187
PO BOX 4090	16125 107
SCOTTSDALE AZ 85261	
BTR SCATTERED SITE OWNER LLC	R5129 186
5001 PLAZA ON THE LK STE 200	
AUSTIN TX 78746	
POLMAN SHARON	R5129 185
4351 FIDDLERS BND	120.00
LOGANVILLE GA 30052	
CAULDER REX A & LINDA S	R5129 184
4341 FIDDLERS BND	
LOGANVILLE GA 30052	
CALDERON ISABELLA RINADA	R5129 183
4331 FIDDLERS BND	
LOGANVILLE GA 30052	
BUSTAMANTE LUIS HERRERA	R5129 175
MONCADA MARTHA J. AQUIRRE	
4310 FOX CHASE DR	
LOGANVILLE GA 30052	
FELDER KATHLEEN	R5129 174
4325 FOX CHASE DR	
LOGANVILLE GA 30052	
TAMAYO HECTOR A	R5129 173
PEREZ IRLENY TEJEDA	
4315 FOX CHASE DR	
LOGANVILLE GA 30052	
MORRIS THUYTIEN	R5129 297
MORRIS BRUCE	
293 FOX RUN	
LOGANVILLE GA 30052	
BURKE DAVID W	R5129 331
BURKE KAREN	
177 FOX RUN	
LOGANVILLE GA 30052	
ROBERTSON DARRYL B Jr	R5129 332
ROBERTSON LACINDA MICHELLE	
179 FOX RUN	
LOGANVILLE GA 30052	
IJITIMEHIN CHERLYN M	R5129 333
IJITIMEHIN OLARINDE	
181 FOX RUN	
LOGANVILLE GA 30052	
HUMANS ANGELA V	R5129 334
183 FOX RUN	
LOGANVILLE GA 30052	

DEPIETRO CLAUDIO	R5129 335
DEPIETRO SANDRA S	
185 FOX RUN	
LOGANVILLE GA 30052	
JONES KIM R	R5129 336
WILSON TONISHA	
187 FOX RUN	
LOGANVILLE GA 30052	
VALDEZ JENNY	R5129 337
ZAVALETA MARTHA ROJAS	
189 FOX RUN	
LOGANVILLE GA 30052	
COLGATE JAMES A ETAL	R5129 338
191 FOX RUN	
LOGANVILLE GA 30052	
WASHINGTON JAPRITA MATICE	R5129 339
WASHINGTON ALFONSO	
195 FOX RUN	
LOGANVILLE GA 30052	
HOPKINS JAN LISA	R5129 340
199 FOX RUN	
LOGANVILLE GA 30052	
CITY OF LOGANVILLE	R4216 024
4385 PECAN ST	
LOGANVILLE GA 30052	

All that certain tract or parcel of land, lying and being in Land Land 187 in the 4th District of Gwinnett County, Georgia, being partially in the City of Loganville containing 41.164 acres and being more fully described as follows:

Commencing at the Northern Right-of-Way intersection of Georgia Highway #20 and Tuck Road:

Thence along said Right-of-Way of Tuck Road N 36°03'25" W a distance of 38.21' to a Point;

Thence N 33°36'59" W a distance of 286.04' to a Point;

Thence N 34°20'52" W a distance of 118.18' to a Point;

Thence N 37°49'15" W a distance of 88.43' to a Point;

Thence N 40°30'54" W a distance of 53.72' to a Point:

Thence N 43°33'55" W a distance of 44.86' to a Point;

Thence N 45°34'10" W a distance of 50.92' to a Point;

Thence N 48°44'24" W a distance of 29.83' to a Point;

Thence N 49°17'45" W a distance of 30.39' to a Point;

Thence N 50°52'14" W a distance of 59.25' to a Point;

Thence N 53°13'13" W a distance of 88.83' to a Point;

Thence N 57°25'45" W a distance of 81.86' to a Point;

Thence N 60°57'34" W a distance of 106.61' to a Point;

Thence N 64°04'09" W a distance of 71.10' to a Point;

Thence N 65°54'41" W a distance of 67.48' to a Point;

Thence N 67°46'51" W a distance of 98.69' to a Point;

Thence N 71°07'45" W a distance of 46.85' to a Point;

Thence N 74°41'11" W a distance of 62.13' to a Point;

Thence N 75°57'11" W a distance of 211.32' to a Point;

Thence N 75°59'01" W a distance of 67.61' to a Point;

Thence N 75°12'02" W a distance of 51.85' to a Point; Thence N 73°57'56" W a distance of 36.70' to an IPF;

Thence leaving said Right-of-Way N 29°24'16" W a distance of 645.20' to a Point, said point being the True Point of Beginning;

Thence N 29°24'16" W a distance of 936.07' to a Point;

Thence N 59°49'12" E a distance of 634.10' to an IPF;

Thence N 59°37'56" E a distance of 100.02' to an IPF;

Thence N 59°54'04" E a distance of 347.74' to an IPF;

Thence N 59°46'07" E a distance of 185.38' to an IPF;

Thence N 60°17'42" E a distance of 1406.99' to a Point:

Thence N 61°35'20" E a distance of 680.28' to an IPF:

Thence S 29°26'20" E a distance of 114.25' to a Point;

Thence S 46°37'26" W a distance of 3456.60" to the True Point of Beginning.



Matthew P. Benson Catherine W. Davidson Gerald Davidson, Jr.* Brian T. Easley Rebecca B. Gober Christopher D. Holbrook Shane M. Lanham Jessica P. Kelly Julia A. Maxwell
Jeffrey R. Mahaffey
Steven A. Pickens
Jack M. Ryan
Gabrielle H. Schaller
S. Tess Shaheen
Andrew D. Stancil
R. Lee Tucker, Jr.

*Of Counsel

COMBINED LETTER OF INTENT FOR ANNEXATION, REZONING, AND CONCURRENT VARIANCE APPLICATIONS OF GREEN RIVER BUILDERS, INC.

Mahaffey Pickens Tucker, LLP submits this Letter of Intent and the attached annexation, rezoning, and concurrent variance applications (the "Applications") on behalf of Green River Builders, Inc. (the "Applicant"), relative to a proposed mixed-use development on an approximately 201.376-acre tract of land (the "Property") located at the intersection of Tuck Road at Conyers Road (State Route 20). The Property straddles the Gwinnett and Walton County line and includes portions that are within the municipal boundary of the City of Loganville as well as unincorporated portions. The Property is currently zoned A2, R-44, and CH and also includes a portion in Gwinnett County that appears to be unzoned according to Gwinnett County's official zoning map.

The proposed development would include a mix of land uses including single-family detached homes, single-family attached townhomes, commercial/retail/office, and open space. Two central boulevards provide access to the Property off of Tuck Road. The eastern boulevard would proceed through the commercial component into an area designated for common area which could accommodate a plaza, town green, or other gathering space. The commercial component is focused along the exterior right-of-way of Tuck Road and Highway 20 with building facades pushed up towards the road with the majority of parking to the sides or rear of the commercial buildings. This design will enhance the aesthetics of those roadways and contribute to the neighborhood village concept encouraged by the PUV zoning classification. The proposed townhome component would provide a transition between the commercial and single-family detached components. The proposed single-family detached component is located internal to the

Property with convenient access to open space areas and the proposed commercial areas. An internal sidewalk network and trails would provide walkability for residents and visitors with a potential trail connection to adjacent commercial uses which front on Highway 78. The proposed open space is provided in two main areas. The larger open space area is located in the northeastern portion of the site along an existing creek. This area would remain mostly natural and would provide passive recreational opportunities for residents. A smaller, +/-3.75-acre open space area is provided in the western corner of the Property adjacent to the City's Destination Park.

The proposed mixed-use development is designed to activate the existing node at the intersection of Tuck Road and Highway 20 while providing an appropriate transition to singlefamily detached homes to the north. The proposed development would also enhance the walkability of the surrounding area by creating opportunities for people to live, work, and play within walking distance of downtown Loganville. The proposed development is compatible with existing land uses and zoning classifications of the surrounding area, is in line with the policy and intent of the Comprehensive Plan, and is an appropriate land use due to the Property's location on and in close proximity to major transportation corridors. The surrounding area is characterized by a mix of zoning classifications and land uses including commercial, office, industrial, and residential. In fact, the Property lies in between two developed nodes—Tuck Road at Highway 20 and Highway 20 at Highway 78. To the east, the Property is located adjacent to land zoned CH including the Walmart as well as a large undeveloped commercial tract. To the west across Tuck Road are existing heavy commercial and/or industrial uses including land in the City zoned LI (Light Industrial) and CH (Commercial Highway). The proposed mixed-use development continues the existing development pattern of commercial uses along major corridors and then provides an appropriate internal transition. Moving north away from Highway 20, the proposed land uses step down from commercial, to townhomes and then to detached homes. The proposed development would also include a 30-foot wide buffer adjacent to the Foxbury Commons and Fox Chase subdivisions.

In order to develop the Property as depicted on the site plan, the Applicant also requests the relief from the Loganville Zoning Ordinance building permit concurrency requirements. As described in the Applicant's Responses to the Variance Evaluation Criteria, the concurrency requirements, as set forth in the Zoning Ordinance, would create an unnecessary hardship on the Property owner and Applicant. The subject property is exceptionally large and has significant

topography. A creek runs along the easterly property boundary line, which also presents challenges

for the development of the property and construction of buildings. Moreover, the proposed GDOT

project to align Tuck Road with Sharon Church Road and construction of a roundabout provide

significant challenges relative to the timing of construction. Forcing development of the

commercial component of the mixed-use development to occur before planning and/or

construction of such major road improvements would create an unnecessary hardship on the

Applicant and the property owner. Moreover, as evidenced by commercially-zoned, but vacant

properties in the area, commercial development relies on residential critical mass to be successful.

Prematurely constructing commercial uses before a stable market is present would result in

unnecessary risk and cost to the Applicant and property owner. Moreover, artificially restraining

residential development would prolong the development timeline and unnecessarily expose the

project to market risks. On the other hand, allowing the development to proceed according to

timelines dictated by the free market would allow the natural development of the project while

also increasing the attractiveness of the commercial component as residential units come online

and establish a built-in customer base.

The proposed development is compatible with surrounding zoning classifications and land

uses, is inline with the land use policy of the Comprehensive Plan, and would provide a vibrant,

attractive mixed-use development along a major transportation corridor. The Applicant welcomes

the opportunity to meet with staff of the City of Loganville Department of Planning and

Development to answer any questions or to address any concerns relating to the matters set forth

in this letter or in the Application filed herewith. The Applicant respectfully requests your approval

of the Application.

Respectfully submitted this 8th day of March, 2024.

MAHAFFEY PICKENS TUCKER, LLP

Shane M. Lanham

Attorneys for the Applicant

Shane Lanham

AMENDMENT TO AN APPLICATION TO AMEND THE OFFICIAL ZONING MAP OF THE CITY OF LOGANVILLE, GEORGIA

APPLICANT:	Green River Builders, Inc. c/o MAHAFFEY PICKENS TUCKER, LLC
ZONING CASE NUMBER(S):	A24-012, R24-013, V24-014
PRESENT ZONING DISTRICT(S):	A2, R44, CH, and unzoned
REQUESTED ZONING DISTRICT(S):	PUV
PROPERTY:	Tuck Farm
SIZE:	+/- 201.376 Acres
PROPOSED DEVELOPMENT:	Mixed-use development
The Applicant, Green River Builders, Inc., he zoning map of The City of Loganville, Georgia he Loganville, Georgia by the addition of the attached	<u> </u>
	Shane M. Lanham
	Attorneys for Applicant

JUSTIFICATION FOR REZONING APPLICATIONS

The portions of the Zoning Ordinance of Loganville, Georgia (the "Ordinance") which classify or may classify the property which is the subject of this application (the "Property") into any less intensive zoning classification other than as requested by the Applicant, are or would be unconstitutional in that they would destroy the Applicant's property rights without first paying fair, adequate and just compensation for such rights, in violation of Article I, Section I, Paragraph II of the Constitution of the State of Georgia of 1983, and the Due Process Clause of the Fourteenth Amendment to the Constitution of the United States.

The application of the Ordinance as applied to the subject Property, which restricts its use to the present zoning classification, is unconstitutional, illegal, null and void, constituting a taking of the Applicant's and the Owner's property in violation of the Just Compensation Clause of the Fifth Amendment and the Due Process Clause of the Fourteenth Amendment to the Constitution of the United States, Article I, Section I, Paragraph I, and Article I, Section I, Paragraph II of the Constitution of the State of Georgia of 1983, and the Equal Protection Clause of the Fourteenth Amendment to the Constitution of the United States denying the Applicant an economically viable use of its land while not substantially advancing legitimate state interests.

The Property is presently suitable for development under the PUV zoning classification as requested by the Applicant, and is not economically suitable for development under the present AZ, R44, CH, and Unzoned zoning classification of City of Loganville, Walton County and Gwinnett County. A denial of the Application would constitute an arbitrary and capricious act by the Loganville City Council without any rational basis therefore, constituting an abuse of discretion in violation of Article I, Section I, Paragraph I and Article I, Section I, Paragraph II of the Constitution of the State of Georgia of 1983, and the Due Process Clause of the Fourteenth Amendment to the Constitution of the United States.

A refusal by the Loganville City Council to rezone the Property to the PUV zoning classification as set forth in the application with such conditions as agreed to by the Applicant, so as to permit the only feasible economic use of the Property, would be unconstitutional and discriminate in an arbitrary, capricious and unreasonable manner between the Applicant and owners of similarly situated property in violation of Article I, Section I, Paragraph II of the Constitution of the State of Georgia of 1983 and the Equal Protection Clause of the Fourteenth Amendment to the Constitution of the United States. Any rezoning of the subject Property to the PUV zoning classification, subject to conditions which are different from the conditions by which the Applicant may amend its Application, to the extent such different conditions would have the effect of further restricting the Applicant's and the Owner's utilization of the subject Property, would also constitute an arbitrary, capricious and discriminatory act in zoning the Property to an

unconstitutional classification and would likewise violate each of the provisions of the State and Federal Constitutions set forth hereinabove.

Accordingly, the Applicant respectfully requests that the rezoning Application submitted by it relative to the Property be granted and that the Property be rezoned to the zoning classifications as shown on the application.

This 3rd day of April 2024.

Respectfully submitted,

MAHAFFEY PICKENS TUCKER, LLP

Shane M. Lanham

Attorneys for Applicant



TYPICAL COMMERCIAL CHARACTER ELEVATION





STAFF APPLICATION ANALYSIS REPORT

ZONING CASE #: A24-012

LANDOWNERS: Tuck Family Farm LLLP C/O Sherry S Grider

APPLICANT: Green River Builders Inc. C/O Pickens Tucker LLP

PROPERTY ADDRESS: Tuck Road, Conyers Road

MAP/PARCEL #: LG060010ADP, LG0600100DP, portion of 4580 Tuck Road (unzoned parcel in

Gwinnett County between Foxbury Commons and LG0600100DP)

PARCEL DESCRIPTION: Vacant Property

AREA: 61.213 acres

EXISTING ZONING: A2, Unzoned

PROPOSED ZONING: PUV

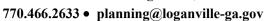
FUTURE LAND USE MAP: Neighborhood Residential (Walton) / Established Neighborhood

(Gwinnett)

REASON FOR REQUEST: Annexation is part of a 200+-acre mixed use development

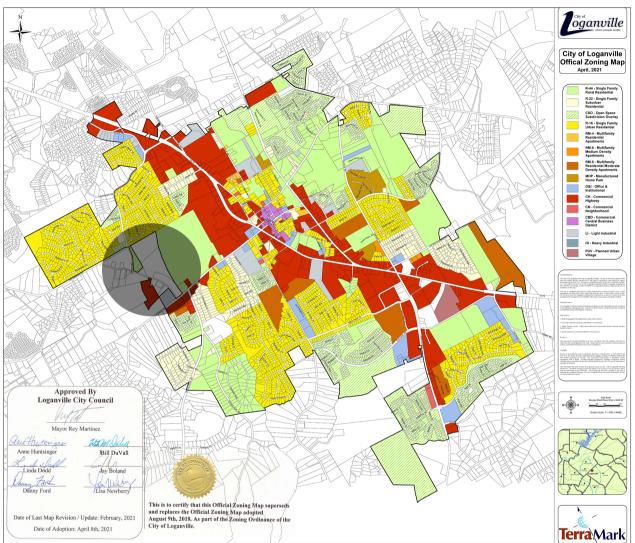
PLANNING COMMISSION HEARING: Was tabled April 25, 2024 until June 27, 2024

CITY COUNCIL HEARING: July 8, 2024 and July 11, 2024



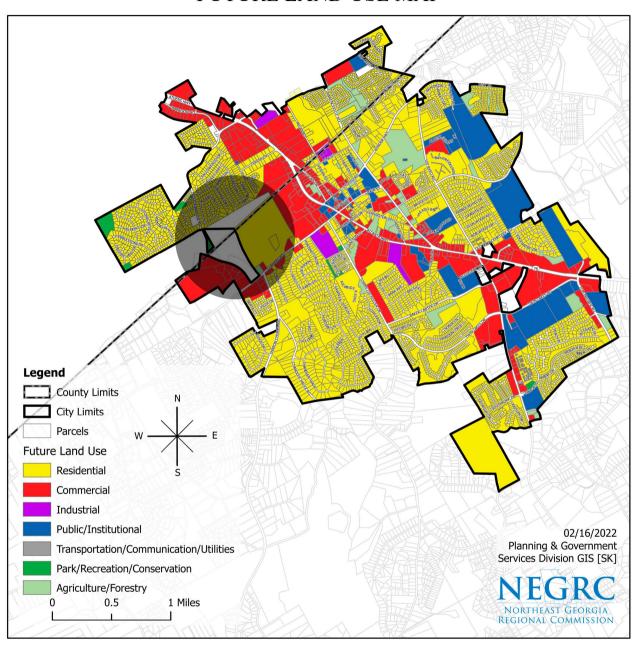


ZONING MAP





FUTURE LAND USE MAP





AREA ZONING







Applicant's Request

The applicant is applying to annex in 61.213 acres of land to become part of a larger project that will entail more than 200 acres of mixed use, including townhomes, single-family homes and commercial space.

Existing Conditions

The parcels are undeveloped and have been a part of the larger family farm. Both parcels are abutted by City limits by parcels LG060010 and LG060010A00.

Impact Analysis/Recommendation

What is the impact upon the overall appearance of the City and impacts upon aesthetic conditions of adjacent parcels? This annexation would bring inside city limits parcels that are almost completely encircled by land already part of the City of Loganville.

What is the impact upon thoroughfare congestion and traffic safety? Annexations by themselves do not have an inherent impact on congestion and traffic safety.

What is the impact upon population density and the potential for overcrowding and urban sprawl? Annexations by themselves do not have a direct impact on overcrowding and urban sprawl.

Is the proposed use consistent with the adopted Comprehensive Plan? The Future Land Use map of Walton and Gwinnett both show the areas as being residential.

What is the impact upon adjacent property owners if the request is approved? There would be no impact as an annexation does not change the character of the land itself.

What is the impact upon adjacent property owners if the request is not approved? The land would likely continue to remain undeveloped.

Recommended action: The parcels of land meet the requirements to be annexed into the City limits. *Recommendation is for approval of these annexations.*

Planning Commission Recommended Conditions

The Planning Commission vote was 3-3, with the Chairman casting the tiebreaking vote in favor of recommending approval of the annexation.





DATA APPENDIX

WATER

Is a water line adjacent to the property? If not, how far is the closest water line? No, water is not adjacent to the property. The closest water line is at the intersection of Tom Brooks Road and Tuck Road.

Size of the water line? 8 inches

Capacity of the water line? Unknown

Approximate water usage by proposed use? To be determined.

SEWER

Is a sewer line adjacent to the property? If not, how far is the closest sewer line? Yes, a sewer line is adjacent to the property.

Size of the sewer line? 8 inches that feeds into Highway 20 pump station

Capacity of the sewer line? Upgrade to the pump station will be required

Estimated waste generated by proposed development? To be determined.

DRAINAGE AND ENVIRONMENTAL CONCERNS

Does flood plain exist on the property? What percentage of the property is in a floodplain? Unknown.

What is the drainage basin for the property? Little Haynes Creek

Is there potential for the presence of wetlands as determined by the U.S. Environmental Protection Agency? If so, is the use compatible with the possible presence of wetlands? Unknown.

Do stream bank buffers exist on the parcel? Yes.

Are there other topographical concerns on the parcel? Unknown.

Are the storm water issues related to the application? No.



Planning & Development
4303 Lawrenceville Rd.
Loganville, GA 30052
770.466.2633 • planning@loganville-ga.gov

TRANSPORTATION

What is the road affected by the proposed change? What is the classification of the road? Highway 20 (state route), Tuck Road (minor collector), Old Loganville Road (minor collector)

What is the traffic count for the road? No official traffic counts exist for the immediate area of this project. Nearby traffic counts include 8,000 cars per day on Old Loganville Road south of Chase Court and 10,800 on Highway 20 at Center Hill Church Road.

Estimated number of cars generated by the proposed development? Unknown.

Estimated number of trips generated by the proposed development? Unknown.

Do sidewalks exist in the area? There are some along Old Loganville Road but none along Tuck Road or Highway 20.

Transportation improvements in the area? If yes, what are they? GDOT plans to expand Highway 20 to four lanes, adding sidewalks along the state route, as well as realigning Tuck Road with Sharon Church Road for the installation of a roundabout.

EMERGENCY SERVICES

Nearest city fire station from the development? Station 18 @ 180 Old Loganville Road

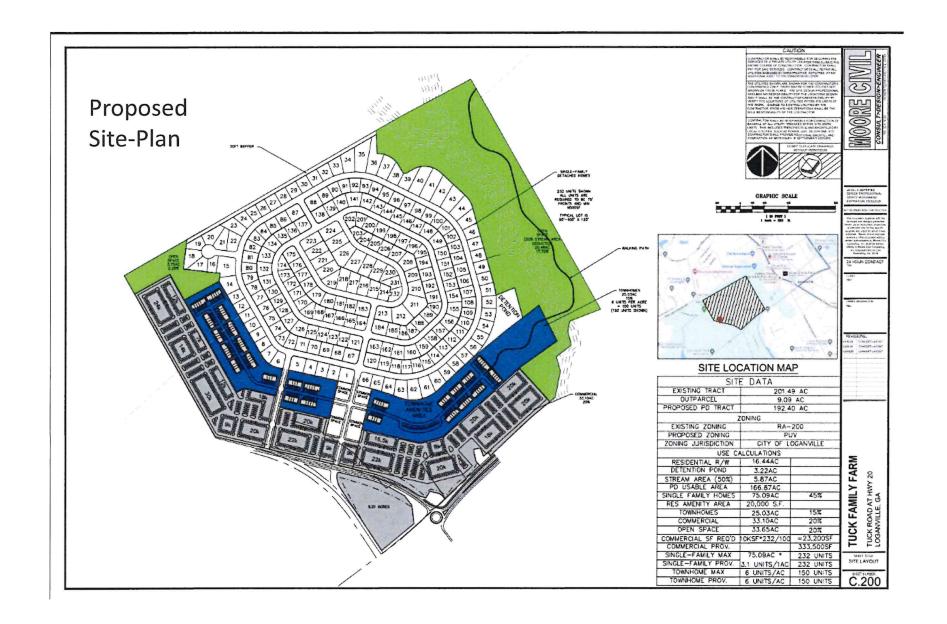
Distance of the nearest station? 2 miles

Most likely station for 1st response? Station 18


Service burdens at the nearest city fire station (under, <u>at</u>, or above capacity) No service burdens to the fire department.

The Landing @ Tuck Farm

Loganville, Ga









Single Family Street Scape



```
****** Legal Description ******
```

All that certain tract or parcel of land, lying and being in Land Land 187 in the 4th District of Gwinnett County, Georgia, also being in 417th G.M.D. of Walton County, Georgia containing 61.213 acres and being more fully described as follows:

Beginning at the Northern Right-of-Way intersection of Georgia Highway #20 and Tuck Road; Thence along said Right-of-Way of Tuck Road N 36°03'25" W a distance of 38.21' to a Point; Thence N 33°36'59" W a distance of 286.04' to a Point; Thence N 34°20'52" W a distance of 118.18' to a Point; Thence N 37°49'15" W a distance of 88.43' to a Point; Thence N 40°30'54" W a distance of 53.72' to a Point; Thence N 43°33'55" W a distance of 44.86' to a Point; Thence N 45°34'10" W a distance of 50.92' to a Point; Thence N 48°44'24" W a distance of 29.83' to a Point: Thence N 49°17'45" W a distance of 30.39' to a Point; Thence N 50°52'14" W a distance of 59.25' to a Point; Thence N 53°13'13" W a distance of 88.83' to a Point; Thence N 57°25'45" W a distance of 81.86' to a Point; Thence N 60°57'34" W a distance of 106.61' to a Point; Thence N 64°04'09" W a distance of 71.10' to a Point; Thence N 65°54'41" W a distance of 67.48' to a Point: Thence N 67°46'51" W a distance of 98.69' to a Point; Thence N 71°07'45" W a distance of 46.85' to a Point; Thence N 74°41'11" W a distance of 62.13' to a Point: Thence N 75°57'11" W a distance of 211.32' to a Point: Thence N 75°59'01" W a distance of 67.61' to a Point; Thence N 75°12'02" W a distance of 51.85' to a Point: Thence N 73°57'56" W a distance of 36.70' to an IPF; Thence leaving said Right-of-Way N 29°24'16" W a distance of 645.20' to a Point; Thence N 29°24'16" W a distance of 936.07' to a Point; Thence N 59°49'12" E a distance of 634.10' to an IPF; Thence N 59°37'56" E a distance of 100.02' to an IPF; Thence N 59°54'04" E a distance of 347.74' to an IPF; Thence N 59°46'07" E a distance of 185.38' to an IPF; Thence N 60°17'42" E a distance of 193.37' to a Point:

Thence with a curve turning to the left with an arc length of 3157.40', with a radius of 5280.00', with a chord bearing of S 22°25'21" E, with a chord length of 3110.56', to a point on the northern Right-of-Way of Georgia Highway #20;

Thence along said Right-of-Way S 48°28'15" W a distance of 93.50' to a Point;

Thence S 49°11'16" W a distance of 94.58' to a Point;

Thence S 50°29'06" W a distance of 73.73' to a Point;

Thence S 51°53'40" W a distance of 87.99' to the Point of Beginning.