The ICPZ@LEVYCOUNTY.ORG 352-486-5203	nary Plat Application
Filing Date: 1-26-24	Petition Number: PP-24-01

PP Fee: <u>\$500.00</u>

TO THE LEVY COUNTY PLANNING COMMISSION

Application is hereby made to the Planning Commission of Levy County, pursuant to the provisions of Chapter 163, Florida Statutes, as amended, and the Levy County Land Development Code, Chapter 50-532, petitioning for a Preliminary Plat on the following described:

Agent Name (if applicable): Theodor M. Burc
Agent Address: P.O. BUX 308, Tranton, FT. 32693
Agent Telephone: 352-463-2348 Gr 2
Agent Email: <u>ted burflaw @gina; L.co.n</u>
Owner(s) Name: Berta Jenkins Enducidation and as Person 1 Representation
OF the Estate of Colin Dewoyne Jenkin. Owner(s) Address: 1550 Niw 167 M Place Trenton, Fl. 32693
Owner(s) Telephone: 352-221-0796
Owner(s) Email: <u>Derta sentins@jenkinspaintinginc.com</u>
Parcel ID Number(s): 01434-000-00 Acreage 22.88
01434-002-00 Acreage 58,09
Acreage
Acreage
Acreage
Total Acreage: <u>多</u> 0, 97
Locational Description (Please attach copy of legal description or existing plat if property in

questional Description (Please attach copy of legal description or existing plat if property in see legal description on a charter of the second seco

Kural Kosicential	
Current Zoning Designation: <u>A - RR</u>	
Proposed Zoning: <u>A- RR</u>	
Number of Lots:4	
Do you propose deed restrictions? Yes	□ No ∑
What type of sewage disposal do you propose?	on site septic system

List all proposed improvements, utilities and state your intention to install or post a guarantee prior to actual installation:

NOTE: Board of County Commissioners' approval of a preliminary plat shall expire after a period of eighteen (18) months, unless an extension is requested and granted by the BOCC, or unless a construction permit, if required is granted within the eighteen(18) month period and construction is performed continuously until completion with any break in construction lasting for no more than six (6) months.

To Be Supplied At The Time of Submission:

Attach the supporting documents in the order listed below. The application will not be processed without these items. Applications are screened for completeness. Depending on the proposed use, additional information may be required. Failure to provide all information and submission material required shall delay the public review of the application until such time as all materials are received. Any information changes must be submitted in writing to the Levy county Planning & Zoning Department and received one week prior to the Planning Commission Public Hearing.

- (1) Property statement from the Tax
 (4) Preliminary Plats
 Collector's Office
- (2) Property Deed, the most recent of the property requested to be subdivided. Can be obtained at the Clerk of Court's Office
- □ (3) Preliminary Plat Application

 (6) Location map identifying subject parcel with either a color or pattern

□ (5) Concurrency form

NOTE: Being located within a municipal service district may delay your plat being placed on the agenda, as review and comment from the appropriate municipality is required before scheduling can be done.

Preliminary Plat Application Instructions

Step 1: <u>Plat Review</u> (Must submit plat (s) on the third Friday of the month to be reviewed on the 1st Thursday of the next month)

- □ Submit three (3) paper copies (must be signed and sealed) of the proposed plat for review by the County Engineer, Road Department and Planning and Zoning Director with owner's signature (if representing themselves) or authorized agent's signature with a notarized letter from the property owner giving permission for the surveyor to act as agent.
- □ Submit one original and three copies of the completed concurrency form along with the required fee.
- Fee in the amount of \$500.00 MUST BE PAID AT SUBMITTAL OF THE PLATS FOR PLAT REVIEW.
- Schedule Plat Review Meeting:

Step 2: <u>Plat Submittal (after the go ahead from Plat Review meeting)</u>

- (a) If the applicant is not the owner of record of the property, the owner must agree to this application either by signing the application form, or by submitting a notarized letter authorizing the applicant to act as an agent. **Owner's authorization is required at the time this application is submitted.**
- (b) Twelve (12) copies of the Preliminary Plat with corrections that were recommended by the Plat Review Committee and one electronic version. (Three copies must be signed and sealed). Additional copies may be needed depending on the application. (i.e. Plat located in an MSD, etc.)

ALL COPIES MUST BE FOLDED, 3-HOLE PUNCHED AS NECESSARY OR IN A JACKET SLEEVE AND BOUND FOR SUBMITTAL AND RETURNED NO LATER THAN TWO WEEKS PRIOR TO THE SCHEDULED MEETING.

In person orLevy County Planning and Zoning Department at 320 Mongo Street, Bronson, FLby mail:32621

(d) *Public notice and public hearings.* Notice of public hearings shall be given in accordance with secs. 50-2 and 50-3.

.

(c) The zoning official and the applicant (in person, by agent or by attorney) shall appear at the hearings. At the completion of its public hearing, the planning commission will make a recommendation regarding the preliminary plat petition to the board. The board will then hold a public hearing on the preliminary plat petition. At the completion of its public hearing, the board may approve or deny (with brief statement of reasons therefor) the petition.

I Gut Shum , have read and understand the instructions and submission requirements stated in this application. Approval granted by said Commission in no way constitutes a waiver from any applicable Local, State, or Federal regulation.

I hereby certify that the information contained in this application and its supplements are true and correct, and that I am the legal owner or authorized agent of the above described property.

Owner/Agent Signature Walun Date:

OFFICE USE ONLY:

Planning Commission Public Hearing Date:_____

Planning Commission Action: Approval
Denial
D

BOCC Public Hearing Date: _____

BOCC Action: Approval
Denial

	2693 OF NE1/4 & SE1/4 OF NW1/4 & N1/2 OF N1/2 OF NW1/4 OF SE1/4 OR						
		BOOK 1366 PAGE 72 AND E1/2 OF E					
		AD VALORE		TYENDTIONS T			
SCHOOL SCHOOL SCHOOL SCHOOL	OF CO COMMISSIONERS - STATE - LOCAL -BASIC DISC TER MGT DIST	MILLAGE 9.0000 3.1950 1.5000 .7480 .3113	ASSESSED E 32,810 32,810 32,810 32,810 32,810 32,810	XEMPTIONS T 0 0 0 0 0 0	AXABLE TAXI 32,810 32,810 32,810 32,810 32,810 32,810	ES LEVIED 295.29 104.83 49.22 24.54 10.21	
EXEMPTION : NONE							
	TOTAL MILL	AGE 14.7543	100500MENTO	AD VALOREM T	AXES	484.09	
		NON-AD VALOREM	ASSESSMENTS RATE/BASIS	STATISTICS IN CONTRACTOR		MOUNT	
				ALOREM ASSESSME & ASSESSMENTS		0.00 484.09	
		1550 NW	167 PL TRE				
		1550 NW		S AND ASSESSMEN	TS	484.09	
IF PAID BY: PLEASE PAY:	JA		COMBINED TAXE	S AND ASSESSMEN APR 1, 2024 484.09	TS DELINQUEN APRIL 2		
PLEASE PAY: *SEE RE MICHELE LANGI LEVY COUNTY TAX CO	EVERSE SIDE FOR INSTRUCTIO	N 31, 2024 F 474.41	COMBINED TAXE EB 29, 2024 479.25 ND RETURN BOTTOM I	APR 1, 2024 484.09 PORTION WITH YOUR	DELINQUEN APRIL 2 R PAYMENT* M ASSESSME	TON	
PLEASE PAY: *SEE RE MICHELE LANGI LEVY COUNTY TAX CO DUPLICATE IF PAID BY: PLEASE PAY:	EVERSE SIDE FOR INSTRUCTIO FORD NOTIO DILLECTOR	N 31, 2024 F 474.41 NS PLEASE DETACH AI CE OF AD VALOR REAL ESTATE AN 31, 2024 F 474.41	COMBINED TAXE EB 29, 2024 479.25 ND RETURN BOTTOM F EM TAXES & NO EB 29, 2024 479.25	APR 1, 2024 484.09 PORTION WITH YOUR ON-AD VALORE APR 1, 2024 484.09	DELINQUEN APRIL 2 RPAYMENT* MASSESSME 363584 DELINQUEN APRIL 2	T ON ENTS 46.0000 T ON	
PLEASE PAY: *SEE RE MICHELE LANGI LEVY COUNTY TAX CO DUPLICATE IF PAID BY: PLEASE PAY: ACCOUNT NUMBER 01434-002-00	EVERSE SIDE FOR INSTRUCTIO FORD NOTIO DILLECTOR JZ TAX YEAR EX 1 2023	N 31, 2024 F 474.41 NS PLEASE DETACH AI CE OF AD VALOR REAL ESTATE AN 31, 2024 F 474.41 YPE ESCROW M	COMBINED TAXE EB 29, 2024 479.25 ND RETURN BOTTOM F EM TAXES & NO EB 29, 2024 479.25 ILL CD Remit to: Mit	APR 1, 2024 484.09 PORTION WITH YOUF N-AD VALORE	DELINQUEN APRIL 2 RPAYMENT* MASSESSME 363584 DELINQUEN APRIL 2 County Tax Collec	T ON ENTS 46.0000 T ON tor	
PLEASE PAY: *SEE RE MICHELE LANGI LEVY COUNTY TAX CO DUPLICATE IF PAID BY: PLEASE PAY: ACCOUNT NUMBER	EVERSE SIDE FOR INSTRUCTIO FORD NOTIO DILLECTOR JZ TAX YEAR EX 1	N 31, 2024 F 474.41 NS PLEASE DETACH AI CE OF AD VALOR REAL ESTATE AN 31, 2024 F 474.41	COMBINED TAXE EB 29, 2024 479.25 ND RETURN BOTTOM F EM TAXES & NO EB 29, 2024 479.25 ILL CD Remit to: Mit	APR 1, 2024 484.09 PORTION WITH YOUR ON-AD VALORE APR 1, 2024 484.09 chele Langford, Levy	DELINQUEN APRIL 2 RPAYMENT* MASSESSME 363584 DELINQUEN APRIL 2 County Tax Collec	T ON ENTS 46.0000 T ON tor	
PLEASE PAY: *SEE RE MICHELE LANGI LEVY COUNTY TAX CO DUPLICATE IF PAID BY: PLEASE PAY: ACCOUNT NUMBER 01434-002-00 ASSESSMENT	EVERSE SIDE FOR INSTRUCTIO FORD NOTIO DILECTOR JZ TAX YEAR EX 1 2023 32,810 TAXES	N 31, 2024 F 474.41 NS PLEASE DETACH AI CE OF AD VALOR REAL ESTATE AN 31, 2024 F 474.41 YPE ESCROW M 484.09	COMBINED TAXE EB 29, 2024 479.25 ND RETURN BOTTOM F EM TAXES & NO EB 29, 2024 479.25 ILL CD Remit to: Mit	APR 1, 2024 484.09 PORTION WITH YOUR N-AD VALORE APR 1, 2024 484.09 chele Langford, Levy School Street, Bron	DELINQUEN APRIL 2 RPAYMENT* MASSESSME 363584 DELINQUEN APRIL 2 County Tax Collec	T ON ENTS 46.0000 T ON tor	

	TRENTC	DN, FL	326	93
--	--------	--------	-----	----

SW1/4 OF NE1/4 & IN THE SE1/4 OF NW 1/4 OR BOOK 1702 PAGE 867

AD VALOREM TAXES								
TAXI	ING AUTHORITY	MILLAGE	ASSESSED	EXEMPTIONS	TAXABLE	TAXES LEVIED		
COUNTY	BOARD OF CO COMMISSIONERS	9.0000	258,468	50,000	208,468	1,876.21		
SCHOOL	SCHOOL - STATE	3.1950	258,468	25,000	233,468	745.93		
	SCHOOL - LOCAL	1.5000	258,468	25,000	233,468	350.20		
	SCHOOL-BASIC DISC	.7480	258,468	25,000	233,468	174.63		
WATER	SR WATER MGT DIST	.3113	258,468	50,000	208,468	64.90		

EXEMPTION : HOMESTD DBL HMST

WATER EX

TOTAL MILLAGE 14.7543 AD VALOREM TAXES 3,211.87 NON-AD VALOREM ASSESSMENTS LEVYING AUTHORITY PURPOSE RATE/BASIS AMOUNT AMBULANCE AMBULANCE (BD OF CO COMM) 154.00 FIRE TAX (BD OF CO COMM) FIRE ASSESSMENT 129.00 ENVIR-SOLID WASTE (BOCC) ENVIR-SOLID WST 116.00 NON AD VALOREM ASSESSMENTS: 399.00 COMBINED TAXES & ASSESSMENTS TOTAL: 3,610.87 1550 NW 167 PL TRE

				COMBINED	TAXES AND ASSESSMENTS	3,610.87
IF PAID BY:		JAN 31,	2024 FEB	29, 202	4 APR 1, 2024	DELINQUENT ON
PLEASE PAY:		3,538.	65 3	,574.76	3,610.87	APRIL 2
SEE R	EVERSE SIDE FOR INSTRU	CTIONS PLEAS	SE DETACH AND	RETURN BO	TTOM PORTION WITH YOUR P	AYMENT
MICHELE LANG	FORD N	OTICE OF A	AD VALORE	I TAXES	& NON-AD VALOREM	ASSESSMENTS
LEVY COUNTY TAX C	OLLECTOR	REAL	ESTATE			3635844.0000
ORIGINAL	CORRECTED 11/08/2	23				
IF PAID BY:		JAN 31,		29, 202		DELINQUENT ON
PLEASE PAY:		3,538.	65 3	,574.76	3,610.87	APRIL 2
ACCOUNT NUMBER	TAX YEAR	EX TYPE	ESCROW MILL	CD Remit	to: Michele Langford, Levy Co	ounty Tax Collector
01434-000-00	2023	12 11 12 12	SF		310 School Street, Bronso	n, FL 32621-6424
ASSESSMENT	258,468 TAXES	3	8,610.87			
TAXABLE	208,468 TOTAL	3	8,610.87			
HOMESTD	25,000					
DBL H <mark>MST</mark>	25,000					
WATER EX	50 <mark>,0</mark> 00					
				1550 NW	167 PL TRE	
				A 10 15	000022.88 ACRES IN	тне
					NE1/4 & IN THE SE1	

uddren: 15507. W. 167 per. pl. Tunton, the. 3263 This Instrument Prepared by: Address 1550 7. W. 167 th pl. Trenton, 7th, 32193 Property Appraisers Parcel Identification: 01434-000-00 (SPACE ABOVE THIS LINE FOR PROCESSING DATA) -(SPACE ABOVE THIS LINE FOR PROCESSING DATA) This Quit Claim Deed, Made the_ 16 day of September ___, 2015 , by Dewayne C. Jenkins a/K/a Downune Jenkins sirst party, 10 Colin Dewayne Jenking whose post office address is 1550 n. W. 167 th. of Juston, Ala 32693 second party. (Wherever used herein the tarms "first party" and "second party" include all the parties to this instrument and the heirs, legal representatives, and assigns of individuals, and the successors and assigns of corporations, wherever the context so admits or requires.) Witnesseth, That the first party, for and in consideration of the sum of \$ 10.00 in hand paid by the said second party, the receipt whereof is hereby acknowledged, does hereby remise, release, and quit claim unto the second party forever, all the right, title, interest, claim and demand which the said first party has in and to the following described lot, piece or parcel of land, situate, lying and being in the County of Levy, State of Florida , to-wit: ættachmant - A To pathe and to path, The same together with all and singular the appurtenances thereunto belonging or in anywise appertaining, and all the estate, right, title, interest, lien, equity and claim whatsoever of the said first party, either in law or equity to the only proper use, benefit and behoof of the said second party forever. In Witness Whereof, the said first party has signed and sealed these presents the day and year first above written. Signed, sealed and delivered in the presence of: Audroa Esterit Andrea Esteves Witness Signature (as to Co-Granter, If any) Cu-Grantor Signature, (if any) Printed Name Printed Name Post Office Address Witness Signature (as to Co-Grantor, if any) Printed Name STATE OF Hovida I hereby Certify that on this day, before me, an officer duly authorized COUNTY OF LENY to administer oaths and take acknowledgments, personally appeared Colin Dewayne Tenkins known to me to be the person Q) described in and who executed the foregoing instrument, who acknowledged before me that he executed the same, and an oath was not taken. (Check one:) Said person(s) is/are personally known to me. Said person(s) provided the DL: 138-11-2018 following type of identification: _ hand and affected and in the former

Prepared by and return to BEAUCHAMP & KOCH, P. A. P. O. Box 10 Chiefland, FL 32644	Security Title	LUIS/2000 2:30PM Filed & Recorded in Official R LEVY COUNTY Danny J. Shipp 10/13/2005 2:30PM DEED STAMPS CL: MA UNIVERSITY OF A STATEMENT LT2-978-136-1	lecords of \$0.70
Property appraiser's parcel ID #34-10-15-01	434-000-00 Special Warranty	II IN II INI II II II II II II II II II	

I. KAREN JENKINS, married to Grantee, whose mailing address is P.O. Box 36, Chiefland, Florida 32644, herein called grantor, in consideration of the sum of \$10.00 and other good and valuable consideration paid to grantor by the grantee herein named, the receipt and sufficiency of which is acknowledged, grants, sells, and conveys unto DEWAYNE JENKINS, of 1550 NW 167th Place, Trenton, Florida 32693, herein called grantee, all of that certain property situated and located in the County of Levy, State of Florida, and more fully described as follows:

SW ¼ of NE¼ of Section 34, Township 10 South, Range 15 East, TOGETHER WITH SE ¼ of NW ¼ of Section 34, Township 10 South, Range 15 East, TOGETHER WITH N ½ of the N ½ of the NW ¼ of the SE ¼ of Section 34, Township 10 South, Range 15 East, all lying in Levy County, Florida, LESS County Road Right of Way in the NE corner and SUBJECT TO AND TOGETHER WITH a non-exclusive easement over the Easterly 30 feet thereof for the purpose of ingress and egress. Containing 90 acres more or less.

To have and to hold the premises together with all of the rights, hereditary property, ways, and appurtenances belonging or at all appertaining to the premises, to the grantee above named, grantee's heirs, successors, and assigns forever.

Grantor covenants that the premises are free from all encumbrances made by grantor, and grantor does bind grantor and grantor's heirs, successors, and assigns to warrant and forever defend the title to the property to the grantee above named and grantee's heirs, successors, and assigns, against every person lawfully claiming the property, or any part thereof, by, through, or under the grantor, but not otherwise.

In witness whereof, grantor has executed this deed at Trenton, Florida on July 20, 2005.

Witness:

Debilere Wel Witness: Debbie Wi

STATE OF FLORIDA COUNTY OF GILCHRIST

KAREN 8. JENKINS

1550 NW 1674 Trenton, EL. 32693

Bk# 978 Pg# 136

The foregoing instrument was acknowledged before me this day of July, 2005 by KAREN S. JENKINS, who is personally known to me produced FL. Driv.Lic. # as identification.

> 4 COMMISSION # DD 309337 CXP:REB: May \$1, 2008

KATHY M. HIGHLEY-SERRANO



I, KAREN JENKINS, married to Grantee, whose mailing address is P.O. Box 36, Chiefland, Florida 32644, herein called grantor, in consideration of the sum of \$10.00 and other good and valuable consideration paid to grantor by the grantee herein named, the receipt and sufficiency of which is acknowledged, grants, sells, and conveys unto DEWAYNE JENKINS, of 1550 NW 167th Place, Trenton, Florida 32693, herein called grantee, all of that certain property situated and located in the County of Levy, State of Florida, and more fully described as follows:

SW ½ of NE¼ of Section 34, Township 10 South, Range 15 East, TOGETHER WITH SE ½ of NW ½ of Section 34, Township 10 South, Range 15 East, TOGETHER WITH N ½ of the N ½ of the NW ½ of the SE ½ of Section 34, Township 10 South, Range 15 East, all lying in Levy County, Florida, LESS County Road Right of Way in the NE corner and SUBJECT TO AND TOGETHER WITH a non-exclusive easement over the Easterly 30 feet thereof for the purpose of ingress and egress. Containing 90 acres more or less.

To have and to hold the premises together with all of the rights, hereditary property, ways, and appurtenances belonging or at all appertaining to the premises, to the grantee above named, grantee's heirs, successors, and assigns forever.

Grantor covenants that the premises are free from all encumbrances made by grantor, and grantor does bind grantor and grantor's heirs, successors, and assigns to warrant and forever defend the title to the property to the grantee above named and grantee's heirs, successors, and assigns, against every person lawfully claiming the property, or any part thereof, by, through, or under the grantor, but not otherwise.

In witness whereof, grantor has executed this deed at Trenton, Florida on July 20, 2005.

Bk# 978 Pg# 136


KAREN D. JENKINS 1220 UM 107 Trenton, FL. 32693

Witness: Debbie W

STATE OF FLORIDA COUNTY OF GILCHRIST

The foregoing instrument was acknowledged before me this 2 day of July, 2005 by KAREN S. JENKINS, who is personally known to me or produced FL. Driv.Lis.#______as identification.

KATHY M. HIGHLEY-SERRANO "" CONMISSION # DD 308337 CV@ 555: May 31, 2008 Donaled This haven't Area Un



File Number: 2015-6067

General Warranty Deed

Made this March 31, 2015 A.D. By Judy Price and Alix Spurlock, hereinafter called the grantor, to Colin Dewayne Jenkins, whose post office address is: 1550 NW 167th Place, Trenton, Florida 32693, hereinafter called the grantee:

(Whenever used herein the term "grantor" and "grantee" include all the parties to this instrument and the heirs, legal representatives and assigns of individuals, and the successors and assigns of curporations)

Witnesseth, that the grantor, for and in consideration of the sum of \$38,000.00 and other valuable considerations, receipt whereof is hereby acknowledged, hereby grants, bargains, sells, aliens, remises, releases, conveys and contirms unto the grantee, all that certain land situate in Levy County, Florida, viz:

See Attached Schedule "A"

Parcel ID Number: 01427-002-00

Said property is not the Homestead of the Grantor(s) as defined by the laws and constitution of the State of Florida in that neither Grantor(s) nor any member of their family resides thereon.

Together with all the tenements, hereditaments and appurtenances thereto belonging or in anywise appertaining.

To Have and to Hold, the same in fee simple forever.

And the grantor hereby covenants with said grantee that the grantor is lawfully seized of said land in fee simple; that the grantor has good right and lawful authority to sell and convey said land; that the grantor hereby fully warrants the title to said land and will defend the same against the lawful claims of all persons whomsoever; and that said land is free of all encumbrances except taxes accruing subsequent to December 31, 2014.

In Witness Whereof, the said grantor has signed and sealed these presents the day and year first above written.

Signed, sealed and delivered in our presence:

rtson

July Price

ssom Witness Printe State of Florida

(Seal) Address: 16891 NW 20th Avenue, Trenton, Florida 32693

(Seal)

Alix Spurlock

Address: 5475 NW 160th Street, Reddick, Florida 32686

County of Gilchrist

The foregoing instrument was acknowledged before me this 31st day of March, 2015, by Judy Price and Alix Spurlock, who are personally known to me or who have produced Driver as identification.

HOLLY W RANDOLPH MY COMMISSION # EE 135761 EXPIRES October 04, 2015 FRETERIOR SERVICE COT

Notary Public Print Name: My Commission Expires:

Prepared by: Holly Helgesson Gilchrist Title Services 302 North Main Street Trenton, Florida 32693

File Number: 2015-6067

.

"Schedule A"

The East 1/2 of the following described property:

Commence at the Northeast corner of the Southwest 1/4 of the Northwest 1/4 of Section 34, Township 10 South, Range 15 East for the Point of Beginning. Thence run West along the North line of said Forty a distance of 12.54 chains; run thence South parallel to the East line of said Forty to the South line of said Forty; thence run East to the Southcast corner of said Southwest 1/4 of the Northwest 1/4, a distance of 12.54 chains; thence run North along said East line to the point of beginning, all lying and being in Levy County, Florida.

IN AND FOR LEVY COUNTY, FLORIDA PROBATE DIVISION

IN RE: ESTATE OF

COLIN DEWAYNE JENKINS,

Deceased.

 FILE NO.:
 38 - 2022 - CP - 00138

 Instrument # 723720
 OR BK:
 1702 PG: 867-3pg(s)

 REC:8/24/2023 2:53 PM
 Danny J. Shipp, Levy County Clerk, Florida

Deputy Clerk MBASS1

ORDER DETERMINING HOMESTEAD STATUS OF REAL PROPERTY

On the petition of **BERTA JENKINS**, for an Order Determining Homestead Status of Real Property, all interested persons have been served proper notice of this petition, and no objection having been filed thereto, the court finds that:

 The decedent died testate and was domiciled in Levy County, Florida;

 The decedent was survived by a spouse but no minor child;

3. Decedent's homestead is validly devised to the decedent's spouse;

4. At the time of death, the decedent owned and resided on the real property described in the petition; it is

ADJUDGED that the following-described property (the "Property"):

Commence at the Northwest corner of the Southwest 1/4 of the Northeast 1/4 of Section 34, Township 10 South, Range 15 East for the Point of Beginning. Thence thereof, a distance of 237.87 feet; thence run N 00°20'24" E, a distance of 1324.08 feet to the North line of said Southeast 1/4 of the Northwest 1/4; thence run N 88°21'58" E, along the North line thereof, a distance of 237.80 feet to the Point of Beginning. All lying and being in Levy County, Florida. Containing 22.88 acres, more or less.

Portion of Parcel No. 0143400000

constituted the homestead of the decedent within the meaning of Section 4 of Article X of the Constitution of the State of Florida.

ADJUDGED FURTHER that the title to the Property was validly devised to and the constitutional exemption from the claims of decedent's creditors inured to the surviving spouse, **BERTA JENKINS**.

ADJUDGED FURTHER that the personal representative is authorized and directed to surrender all of the Property which may be in the possession or control of the personal representative, to the surviving spouse, and the personal representative shall have no further responsibility with respect to it.

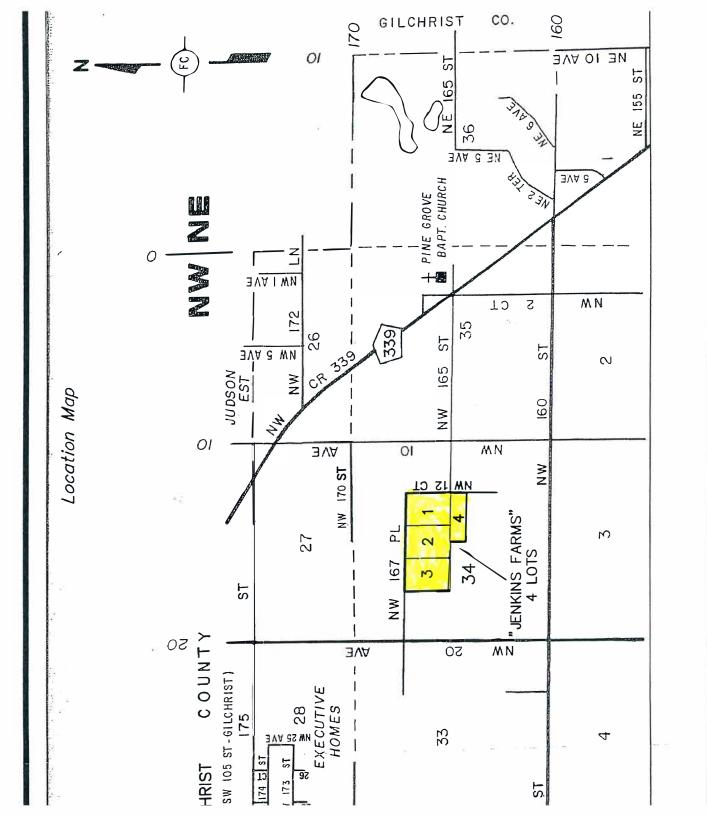
ORDERED on Wednesday, August 23, 2023.

38-2022-CP-000138-CPA-08/23/2023-05-03-00 PM

Craig C. DeThomasis, Circuit Judge 38-2022-CP-000138-CPA 08/23/2023 03:03:00 PM I HEREBY CERTIFY that a true copy of the foregoing has been furnished by email delivery to *THEODORE M. BURT, ESQ.*, Attorney for Personal Representative, at tedburtlaw@gmail.com, on Wednesday, August 23, 2023.

38-2022 CP-000138-CPA 08/23/2023 03:08:51 PM

Shea Hagan, Judicial Assistant 38-2022-CP-000138-CPA 08/23/2023 03:08:51 PM



THEODORE M. BURT

Attorney at Law 403 East Wade Street Post Office Box 308 Trenton, Florida 32693

Theodore M. Burt tedburtlaw@gmail.com

(352) 463-2348 fax (352) 463-6908

0

February 13, 2024

CERTIFIED PARTY: Levy County, Board of County Commissioners P.O. Box 310, Bronson, FL 32621

Jenkins Property Information Report - Our File: 14072 Re:

Proposed Subdivision Name: "JENKINS FARMS"

LEGAL SHOWN ON PROPOSED PLAT:

(Parcel No. 0143400200 as surveyed)

(Part 1)

A part of the Southwest 1/4 of Northeast 1/4 of Section 34, Township 10 South, Range 15 East, Levy County, Florida, being more particularly described as follows:

Commence at the Northwest corner of the Southwest 1/4 of the Northeast 1/4 of Section 34, Township 10 South, Range 15 East for a Point of Reference. Thence run N 88°21'31" E, along the North line thereof, a distance of 515.93 feet to the Point of Beginning; thence continue N 88°21'31" E, along the North line thereof, a distance of 815.17 feet to the Northeast corner of the Southwest 1/4 of the Northeast 1/4 of said Section 34; thence run S 00°24'33" W, along the East line of the Southwest 1/4 of the Northeast 1/4 of said Section 34, a distance of 1321.75 feet to the Southeast corner of the Southwest 1/4 of the Northeast 1/4 of said Section 34; thence run S 88°17'19" W, along the South line of the Southwest 1/4 of the Northeast 1/4 of said Section 34, a distance of 813.61 feet; thence run N 00°20'24" E, a distance of 1322.69 feet to the Point of Beginning.

SUBJECT TO county road right of way along the East and North margins thereof.

(Part 2) A part of the Southeast 1/4 of the Northwest 1/4 of Section 34, Township 10 South, Range 15 East, Levy County, Florida, being more particularly described as follows:

Commence at the Northeast corner of the Southeast 1/4 of the Northwest 1/4 of Section 34, Tcwnship 10 South, Range 15 East for the Point of Reference. Thence run S 88°21'58" W, along the North line thereof, a distance of 237.80 feet to the Point of Beginning; thence continue S 88°21'58" W, a distance of 752.54 feet to the Northeast corner of the lands conveyed in Official Records Book 1624, Page 986, Public Records of Levy County, Florida; thence run S 00°20'24" W, along the East line of said conveyed lands, a distance of 1326.48 feet to the Southeast corner of said conveyed lands, said point being on the South line of the Southeast 1/4 of the Northwest 1/4 of said Section 34; thence run N 88°11'01" E, along the South line of the Southeast 1/4 of the Northwest 1/4 of said Section 34, a distance of 752.62 feet; thence run N 00°20'24" E, a distance of 1324.08 feet to the Point of Beginning.

SUBJECT TO county road right of way along the North margin thereof.

AND

(Part 3)

The North 1/2 of the North 1/2 of the Northwest 1/4 of the Southeast 1/4 of Section 34, Township 10 South, Range 15 East, all lying in Levy County, Florida, SUBJECT TO county road right of way in the Northeast corner and subject to and together with a non-exclusive easement over the Easterly 30 feet thereof for the purpose of ingress and egress.

AND

(Part 4) (Parcel No. 0143400000 as surveyed) Commence at the Northwest corner of the Southwest 1/4 of the Northeast 1/4 of Section 34, Township 10 South, Range 15 East for the Point of Beginning. Thence run N 88°21'31" E, along the North line thereof, a distance of 515.93 feet; thence run S 00°20'24" W, 1322.69 feet to the South line of the Southwest 1/4 of the Northeast 1/4 of said Section 34; thence run S 88°17'19" W, along said South line, a distance of 515.92 feet to the Southeast corner of the Southeast 1/4 of the Northwest 1/4 of said Section 34;

AND

thence run S 88°11'01" W, along the South line thereof, a distance of 237.87 feet; thence run N 00°20'24" E, a distance of 1324.08 feet to the North line of said Southeast 1/4 of the Northwest 1/4; thence run N 88°21'58" E, along the North line thereof, a distance of 237.80 feet to the Point of Beginning. All lying and being in Levy County, Florida.

SUBJECT TO a county maintained road along the North margin thereof.

Pursuant to F.S. 177.041(2) and F.S. 177.081(2), and Levy County Code of Ordinances Sec. 50-556(h), we have made a search of the Public Records of Levy County, Florida, in connection with the above, and certify as follows:

RECORD FEE SIMPLE TITLE HOLDER:

Berta Jenkins, a single person, Individually and as Personal Representative of the Estate of Colin Dewayne Jenkins, by virtue of the following documents:

Order Determining Homestead Status of Real Property in the Estate of Colin Dewayne Jenkins, Levy County, Eighth Judicial Circuit, File No. 38-2022-CP-000138, dated August 23, 2023.

AND

Berta Jenkins as Personal Representative of the Estate of Colin D. Jenkins, a/k/a Colin Dewayne Jenkins, Deceased, as evidenced by Letters of Administration issued in the Estate of Colin Dewayne Jenkins, Levy County, Eighth Judicial Circuit, File No. 38-2022-CP-000138 and recorded 06/28/2022 in Official Records Book 1647, Page 62, of the Public Records of Levy County, Florida, and by virtue of the following:

Quit Claim Deed recorded 09/16/2015 in Official Records Book 1366, Page 72 of the Public Records of Levy County, Florida.

Warranty Deed recorded 04/02/2015 in Official Records Book 1651, Page 124 of the Public Records of Levy County, Florida.

Special Warranty Deed recorded 10/13/2005 in Official Records Book 978, Page 138 of the Public Records of Levy County, Florida.

Ad Valorem Taxes are paid through the year 2023.

MORTGAGES: None

EASEMENT OF RECORD: A non-exclusive easement for ingress, egress, and utilities over the Easterly 30 feet of the Northwest ¼ of the Southeast Quarter, and the Westerly 30 feet of the Northeast ¼ in Section 34, Township 10 South, Range 15 East, Levy County, Florida as recorded in Official Records Book 566, Page 952, of the Public Records of Levy County, Florida. (The easement includes the Easterly 30 feet of proposed Lot 4 on the preliminary plat of Jenkins Farms.)

REAL ESTATE TAX INFORMATION:

2023 Taxes Assessed to: The Estate of Colin Dewayne Jenkins Tax ID: 0143400200 and 0143400000

DELINQUENT TAXES: NO

NOTE: This report does not in any way purport to show ownership of any underlying oil, gas and/or mineral rights.

This report is not title insurance. Pursuant to s. 627.7843, Florida Statutes, the maximum liability of the issuer of this property information report for errors or omissions in this property information report is limited to the amount paid for this property information report, and is further limited to the person(s) expressly identified by the name in the property information report as the recipient(s) of the property information report.

This report is being provided for the use and benefit of the Certified Party only, and it may not be used or relied upon by any other party.

Should you have any questions concerning this certification, or any other matter, we will be happy to assist you.

Sincerely,

DAMMe M. Burt

Theodore M. Burt

TMB/mh



LEVY COUNTY PLANNING & ZONING DEPARTMENT

320 Mongo Street • Bronson, FL 32621 • 352-486-5203

Fax - 352-486-5405 • email: LCPZ@levycounty.org

AGENT AUTHORIZATION FORM ta Jenkins hereby give Theodore M. Burt the **Representative's Name** Property Owner's Na authority to act as my Authorized Agent to facilitate the Platting Process upon " JENKINS FARMS _____" on the following parcel located in: Subdivision Name Section 34, Township 10 South, Range 5 East County LEVY City Trenton State Florida 0 and 0143400200 Parcel ID Number(s) 01434 Property Owner Signature: <u>Berta Olys</u> Junhim Printed Name: <u>Berta Jenkins</u> Date: <u>Feb 8, 2024</u> Property Owner Signature: Printed Name: Date: Property Owner Signature: Printed Name: Date: STATE OF FLORIDA Printed Name - Notary Public COUNTY OF Gilchrist Ir U LAURA CABEZA Notary Public - State of Florida Commission # HH 423889 My Comm. Expires Oct 30, 2027 ignature - Notary Public Bonded through National Notary Assn.

Personally known _____OR Produced Identification _____ Type of Identification Produced: Identification Expiration Date:

APPLICATION FOR CONCURRENCY EVALUATION Levy County, Florida

This application, together with ALL REQUIRED ATTACHMENTS, shall be completed and filed with the Planning and Zoning Department prior to or concurrent with making application for any development, development order or development permit (herein "development permit"). The fee required with this application is \$50 (for small projects generating 1 to 200 average daily trips); or \$250 (for projects generating greater than 200 average daily trips), plus any additional fees incurred by the County for review by professional consultants.

Date: 2/13/2024	Project Name: _	lenkins Farms
Type of Development Perm subdivision plat, rezoning,	it being applied for (e.g. bu special exception, etc.):	ilding permit, preliminary or final eliminary Plat
New Construction or Rede	velopment? (Check one)	
New construction	Redevelopment	Both

OWNERSHIP

1. Name: Berta Jenkins, Individually and as Personal Representative of the Estate of Colin Dewayne Jenkins

Address: 1550 NW 167th Place

City/State: Trenton, Florida 32693

Phone No. 352-221-0796

2. AGENT (IF APPLICABLE)

Name: Theodore M. Burt

Address: P.O. Box 308

City/State: Trenton, Florida 32693

Phone No. 352-463-2348, ext. 2

3. PROPERTY IDENTIFICATION

Site Address and Adjacent Roads (attach 8 ½ x 11 map): _____

1550 NW 167th Place, Trenton, Florida 32693

Tax Parcel Number, including Section, Township and Range: <u>34-10-15-01434-000-00</u> and <u>34-10-15-01434-002-00</u>

4. DEVELOPMENT INFORMATION

Present or previous use of property (include square footage for non-residential uses or number of dwelling units for residential uses):

no

.

Rural Residential

Subdivision name (if applicable): ______

Is this project (phase) part of a larger project? _____ yes

Please provide the below information for each phase *(if this is a single phase project, please fill out the first line)*

Residential

Туре	Phase	Number of Dwelling Units or Lots	Acres	Expected beginning date	Expected completion date
Single-family, detached	1	4 lots	80.97	February 2024	July 2024
Single-family, attached					
Multi-family					
Condominium					
Other (specify)					

Non-Residential

Types(s) Specify	Phase	Square Footage	Acres	Expected beginning date	Expected completion date
					•

STATEMENT OF IMPACT ON LEVELS OF SERVICE

TRAFFIC

1. Identify any existing roads which provide direct access to the parcel to be developed. Indicate whether the road is paved or unpaved:

Unpaved

NW 167th Place

NW 12th Court and NW 165th Street provides access to NW 12th Court

2. Provide the existing traffic count for all paved road segments within 1/4 mile. Submit the attached form to the Levy County Road Department for completion or provide the information within a traffic study, if required.

3. Provide the **average daily** and **peak hour** trips to be generated (by phase for the project), using the trip generation rate(s) for the appropriate land use(s), as contained in the most recent edition of the ITE Trip Generation Manual *(see attached for common land use trip generation rates)*. Submit to the Levy County Road Department along with attached form.

The Levy County Road Department advised the proposed plat does not require compliance with paragraph 2, 3, and 4.

4. Projects generating equal to or greater than 200 average daily trips, or projects that will impact more than 5% of the maximum service volume for an impacted road segment, shall provide a traffic study examining all roadway segments wholly or partially within ½ mile of the project entrance/exits, or to the nearest intersecting roadway, whichever is greater.

POTABLE WATER

(check applicable category and provide required information)

1. ____ Water distribution and treatment provided by a municipality, special district or other entity Name of provider:

Please provide a letter verifying capacity from the service provider for each development phase

2. Privately owned and operated potable water distribution system and treatment plant

Please attach the name of the civil engineer or firm responsible for the design of the potable water distribution system and treatment plant, the capacity of the system in gallons per

.

STORMWATER MANAGEMENT

The proposed project lies within the jurisdiction of the:

\checkmark	Suwannee River Water	Management Dis	strictSo	uthwest Florida V	Water Management	
				istrict		

The project construction plans:

have been approved by the appropriate water management district (attach ERP)

have not been approved by the appropriate water management district

are exempt from water management district requirements (attach letter) Exemption letter attached. No Construction is being performed.

e

SOLID WASTE

Estimate the daily generation of solid waste: a) *Residential:* # _____ units x 2.43 persons per household = <u>9.72</u> x 2.8 lbs. = <u>27.22</u>

b) *Non-residential:* Estimate based on the type and intensity of the specific use. *Attach documentation of the assumption and calculations in determining the estimated generation rate.*

RECREATION

Determine recreation demand by using the following formulas (residential use only)

a) Public parks and recreation:

 $\frac{4}{.005}$ Residential units x 2.43 persons per households divided by 1,000 x 2acres = $\frac{1}{.005}$ acres of demand.

b) Open Space

 $\underbrace{4}_{.00001}$ Residential units x 2.43 persons per household divided by 1,000 x 100 acres = acres if demand.

Itemize proposed recreational facilities and/or acreage to be provided by applicant, if any:

None

Identify name of nearest Levy County or state owned and operated park or recreational Fanning Springs State Park facility:

Certification

The undersigned has read the above application and is familiar with the information submitted herein. It is agreed and understood that the undersigned will be held responsible for its accuracy.

Signatures of all owners or their agent are required on this form. Signatures by other than the owner(s) will be accepted with notarized proof of authorization by the owner(s).

Owner/Agent Signature

Jebuar 13, 2024 Date

STATE OF FLORIDA

COUNTY OF GILCHRIST

Sworn to and authorized before me this 13th day of February 2024 Signature-Notary Public

OR Produced Identification Personally Known /



Road Capacity Analysis STAFF USE

Date:

Project Name: _____

.

0

Applicant:

County Roads

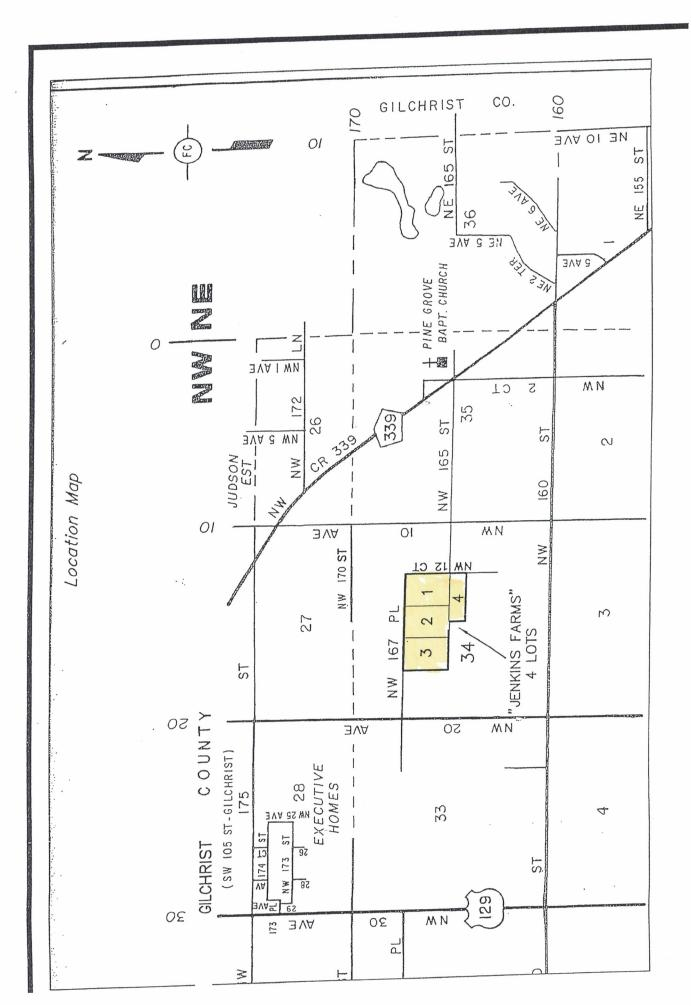
(To be completed by the Levy County Road Department)

Roadway Segment	Daily count	LOS Std.	ADT	Total additional trips created by project	Total traffic with impact created by amendment	Maximum volume for adopted level of service C	LOS with impact from project
		С		5			
		С				a.	
		C					
		C					

State Roads (see FDOT Annual Report)

Roadway Segment	Avg. annual daily traffic counts	LOS Std.	ADT	Total additional trips created by project	Total traffic with impact created by amendment	Maximum volume for adopted level of service C	Level of service with impact from project
							,

Does this project impact more than 5% of the maximum service volume for an impacted road segment? Yes _____ No _____



Ted Burt

From:"Church, Ethan" <Ethan.Church@flhealth.gov>Date:Wednesday, February 07, 2024 2:23 PMTo:<tedburtlaw@gmail.com>Cc:"Stivender, Andrea I" <Andrea.Stivender@flhealth.gov>Subject:Question about septic

Hello,

My name is Ethan I'm from the health department and was getting back to you regarding the 2 properties you were inquiring about. Both lots are large and septic systems have been installed in the area plenty of times in the past. Soil conditions might impact factors such as drain field size and the whether it will be above ground or below, which we can only determine accurately during a site evaluations. Overall, I don't see any issues with being able to put a septic on either property, a site evaluation will tell us specifics.

Thanks,

Ethan Church Environmental Health Specialist II Levy: 66 West Main St. Bronson FL 352-577-6045 FDOH Levy/Dixie/Gilchrist County Mission: Protect, promote, and improve the health of all people in Florida through integrated state, county, and community efforts. Vision: To Be the Healthiest State in the Nation!

Values: Innovation, Collaboration, Accountability, Responsiveness, and Excellence

Tell me how my service was today.



SUWANNEE RIVER

February 12, 2024

Berta Jenkins 1550 NW 167th PI Trenton, FI 32693-8238

SUBJECT: Environmental Resource Permit (ERP) Exemption, Jenkins Farms, ERP-075-247982-1, Levy County

Dear Berta Jenkins,

The above referenced proposed project has been determined by the Suwannee River Water Management District (District) to be an exempt activity. This decision was based on the documentation submitted on or before February 12, 2024. The proposed activity is for the replat of parcel 0143400000 and parcel 0143400200 in Levy County into 4 parcels. No construction is authorized with this letter. The proposed activity is considered exempt in accordance with subsection 373.406(6) of the Florida Statutes (F.S.) and section 62-330.051(2), of the Florida Administrative Code (F.A.C.).

Please ensure that turbidity, sedimentation, and erosion are controlled during and after construction of the exempt activity to prevent violations of state water quality standards, including any antidegradation provisions of paragraphs 62-4.242(1)(a) & (b), subsections 62-4.242(2) & (3) and Rule 62-302.300, F.A.C., and any special standards for Outstanding Florida Waters and Outstanding National Resource Waters. Erosion and sediment control best management practices shall be installed and maintained in accordance with the guidelines and specifications described in the State of Florida Erosion and Sediment Control Designer and Reviewer Manual (Florida Department of Environmental Protection and Florida Department of Transportation June 2007) (https://www.flrules.org/Gateway/reference.asp?No=Ref-02530), and the Florida Stormwater Erosion and Sediment Section, Tallahassee, Florida, July 2008) (https://www.flrules.org/Gateway/reference.asp?No=Ref-02531).

In addition, construction, alteration, and operations shall not:

- Exceed any of the thresholds as found in 62-330.051, F.A.C.
- Adversely impound or obstruct existing water flow, cause adverse impacts to existing surface water storage and conveyance capabilities, or otherwise cause adverse water quantity or flooding impacts to receiving water and adjacent lands;
- Cause an adverse impact to the minimum flows and levels established pursuant to Section 373.042, F.S.
- Cause adverse impacts to a Work of the District established pursuant to Section 373.086, F.S.
- Adversely impede navigation or create a navigational hazard.
- Allow any excavated or dredged material to be placed in a location other than a self-contained upland disposal site, except as expressly allowed in rule 62-330.051, F.A.C.

Water for Nature. Water for People.

0

.

This authorization does not exempt you from obtaining permits from any other regulatory agency. Any modifications to the authorized plans shall require reconsideration by the District prior to commencement of construction.

If you have any questions, please contact the Division of Resource Management at 386.362.1001.

Sincerely,

Chris Martins Engineer Specialist

Cc: Theodore Mark Burt