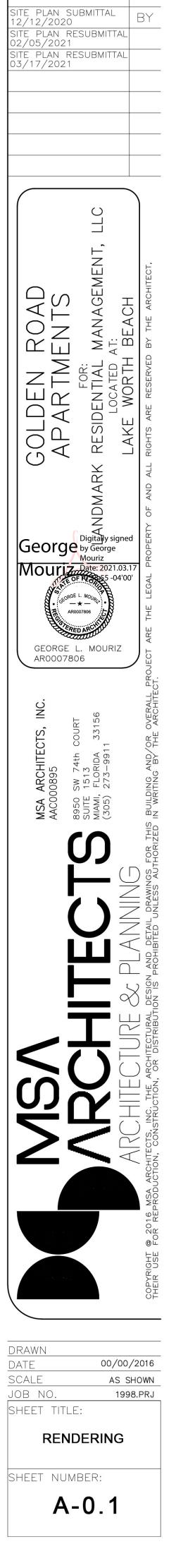
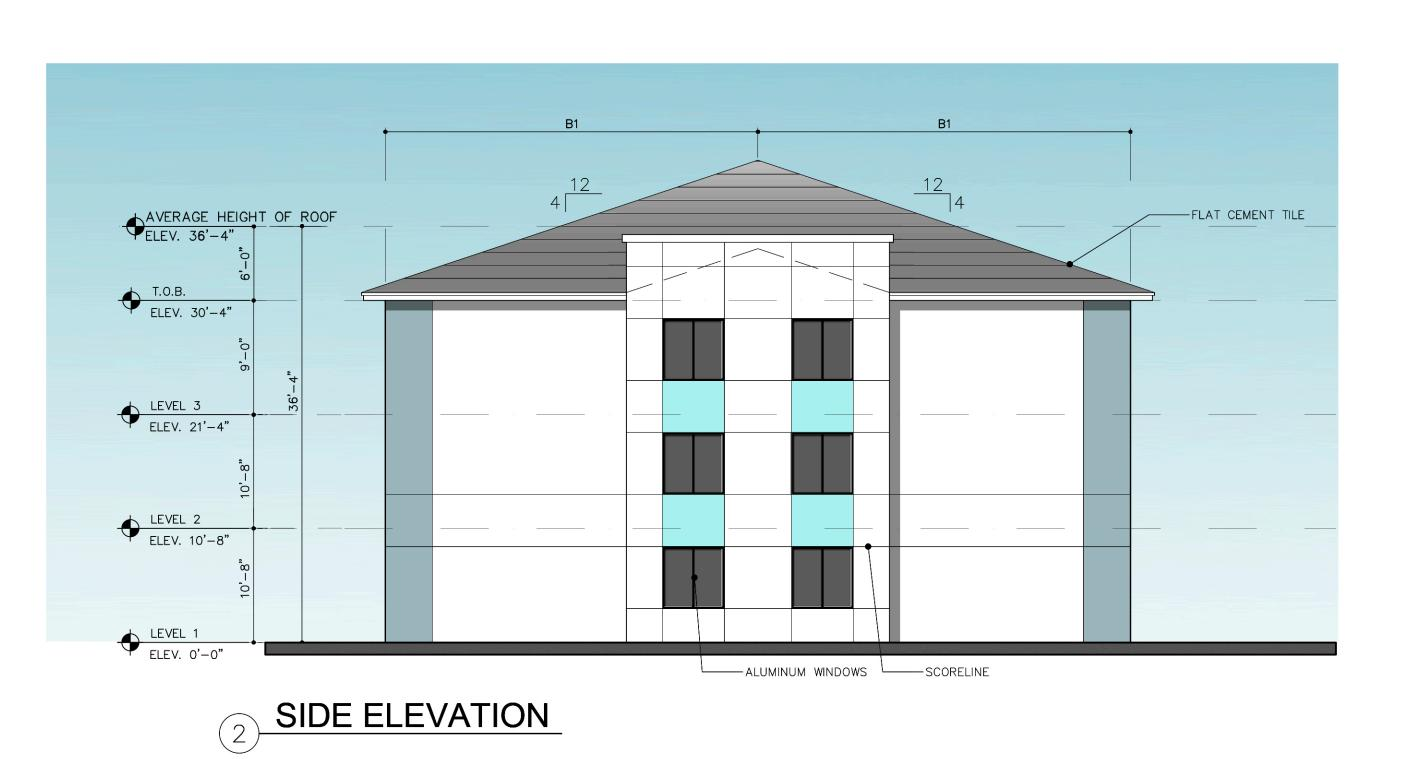


VIEW LOOKING NORTH EAST FROM 10TH AVE.

RENDERING










1

COLOR SCHEME



MAIN STUCCO










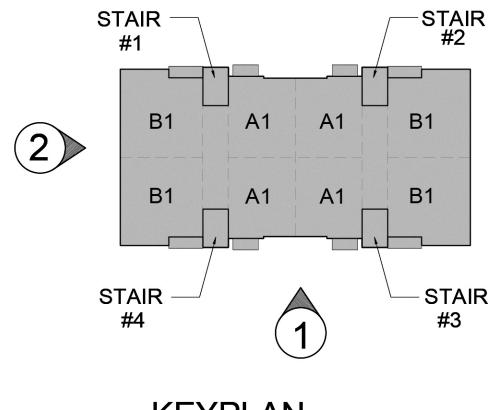
ACCENT #2



ACCENT #3



FLAT CEMENT TILE ROOF





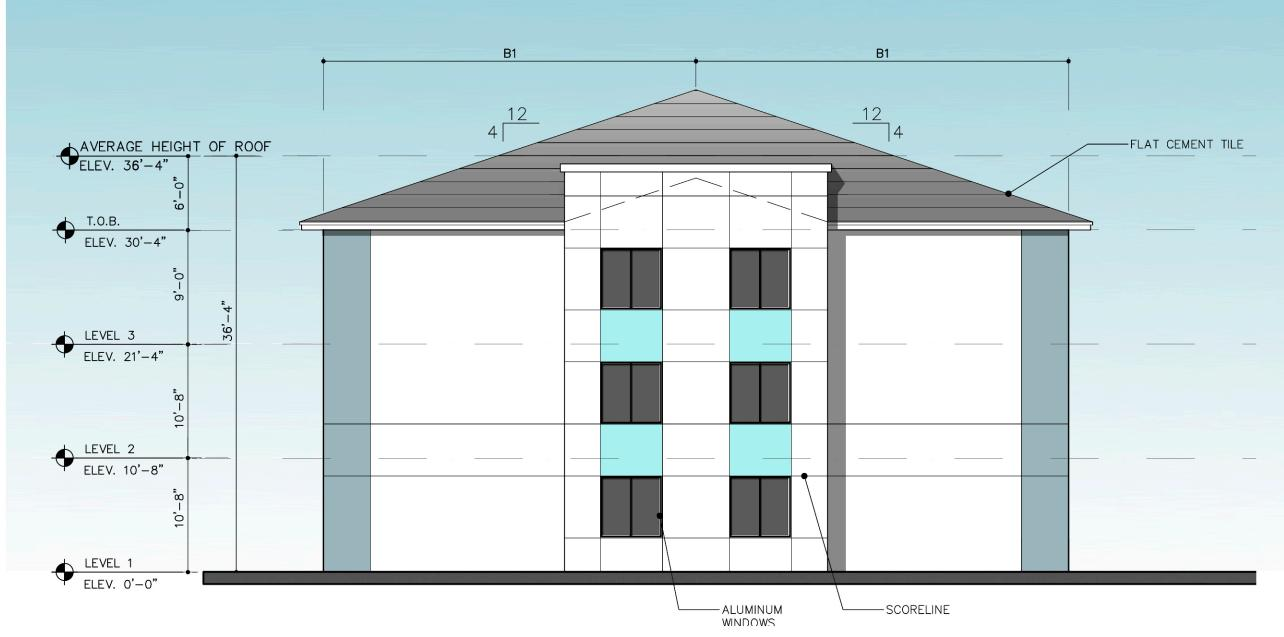




DRAWN		
DATE	00/00/2016	
SCALE	AS SHOWN	
JOB NO.	1998.PRJ	
SHEET TITLE:		
ELEVATIONS		
SHEET NUMBER	२:	
A 2 4 4		
A-3.1.1		



FRONT / REAR ELEVATION

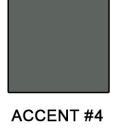


2 SIDE ELEVATION

COLOR SCHEME

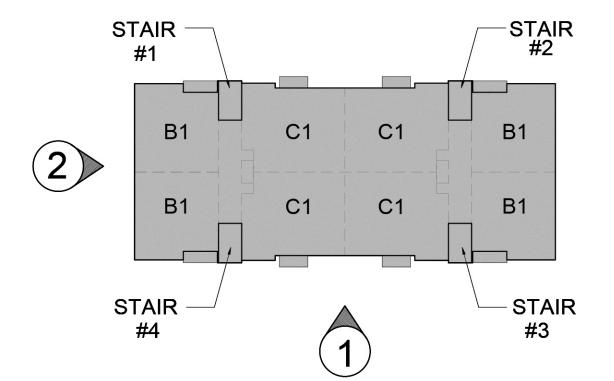


ACCENT #3



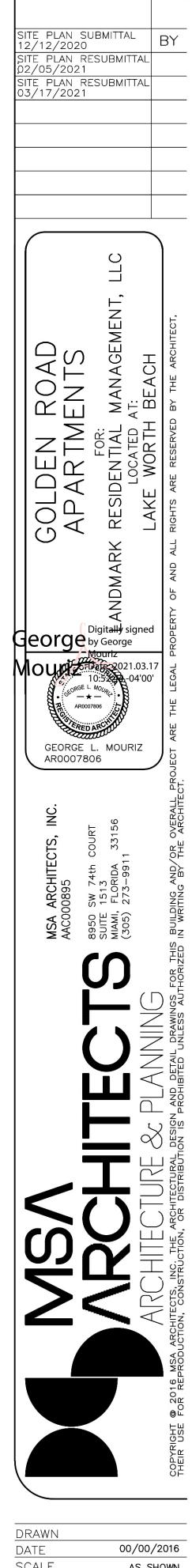






KEYPLAN N.T.S





00/00/2016		
AS SHOWN		
1998.PRJ		
ELEVATIONS		
२:		
A-3.2.1		



FRONT ELEVATION



2 SIDE ELEVATION

SCORELINE

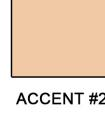
NOTE: ROOF EQUIPMENT TO BE SCREENED BY PARAPET (SEE ROOF PLANS FOR A/C LOCATION)

COLOR SCHEME

MAIN STUCCO

ACCENT #3

ACCENT #1



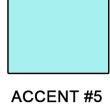


ACCENT #2



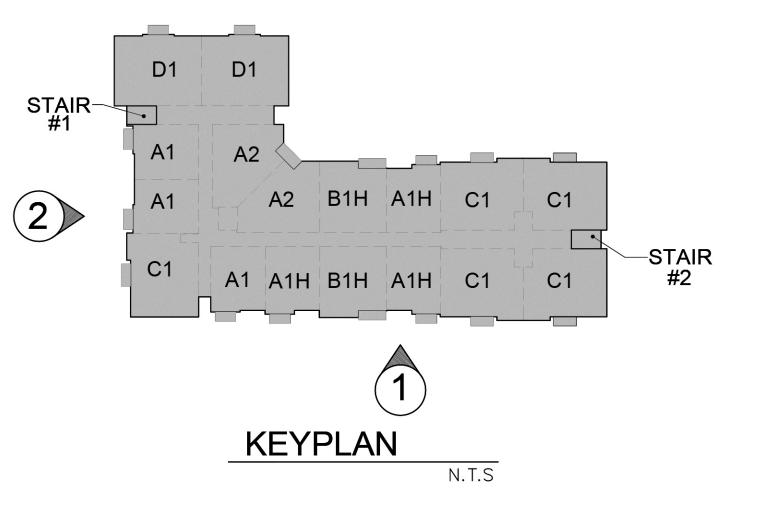


ACCENT #4






FLAT CEMENT TILE ROOF



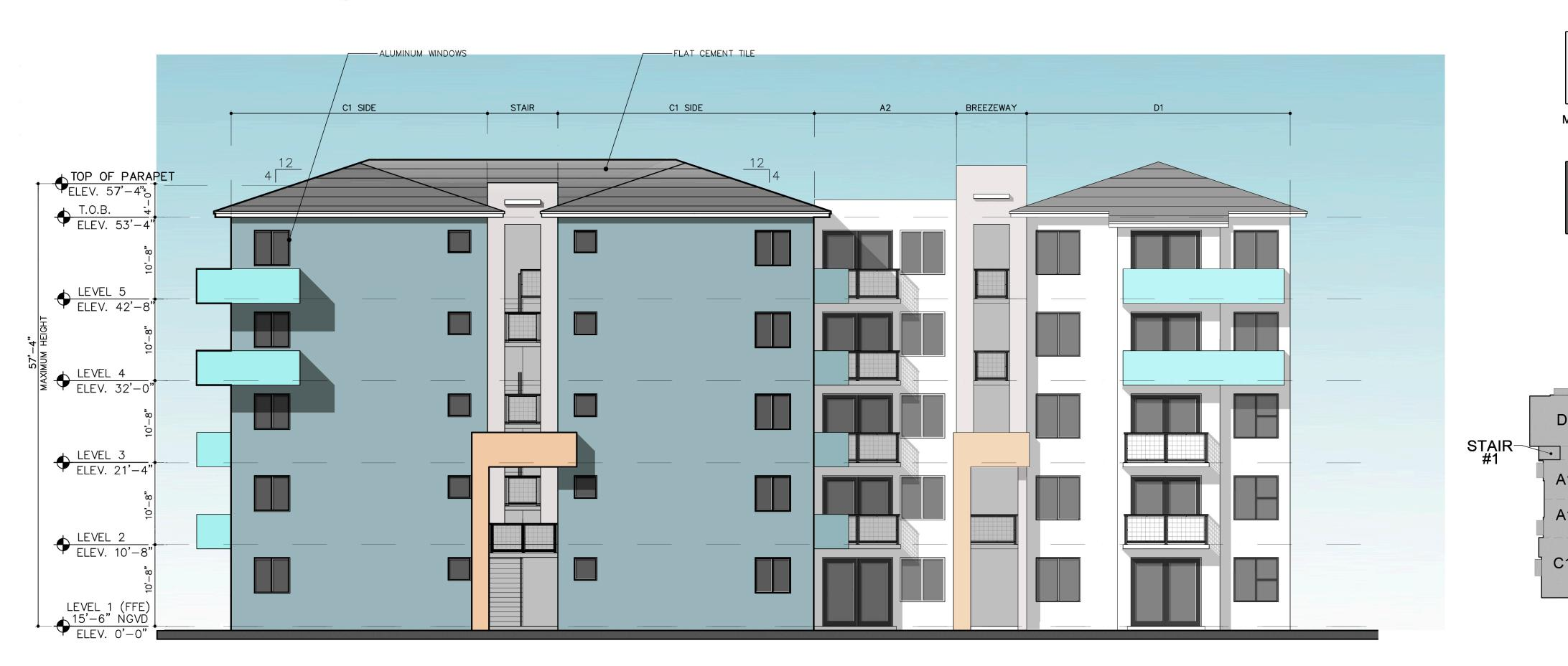
BUILDING TYPE III - ELEVATIONS SCALE: 1/8"=1'-0"



DRAWN		
DATE	00/00/2016	
SCALE	AS SHOWN	
JOB NO.	1998.PRJ	
SHEET TITLE:		
ELEVATIONS		
SHEET NUMBER	R:	
A-3.3.1		



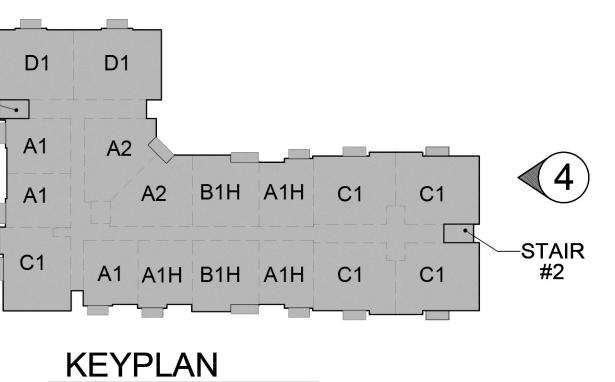
3 REAR ELEVATION



SIDE ELEVATION (4)

> **NOTE:** ROOF EQUIPMENT TO BE SCREENED BY PARAPET (SEE ROOF PLANS FOR A/C LOCATION)

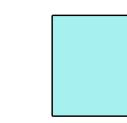
BUILDING TYPE III - ELEVATIONS SCALE: 1/8"=1'-0"



N.T.S

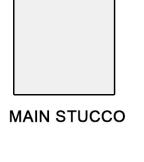


ACCENT #5






ACCENT #2




ACCENT #3

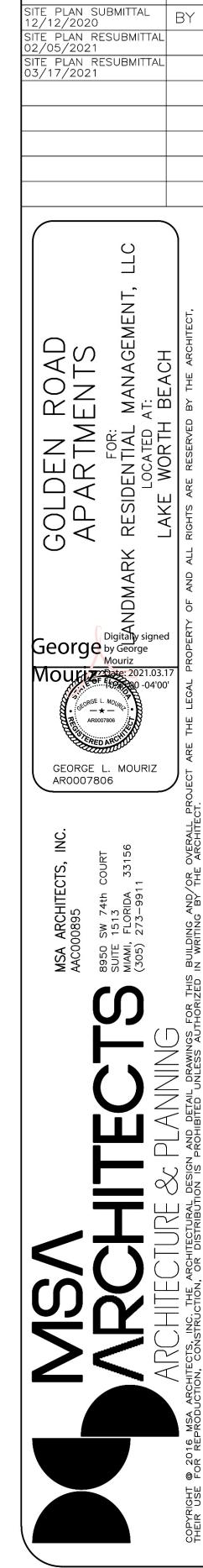
ACCENT #1

ACCENT #4

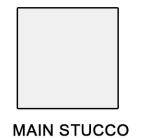








NOTE: ROOF EQUIPMENT TO BE SCREENED BY PARAPET (SEE ROOF PLANS FOR A/C LOCATION)



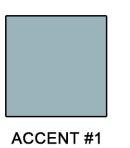
FRONT ELEVATION (2)




SIDE ELEVATION



COLOR SCHEME







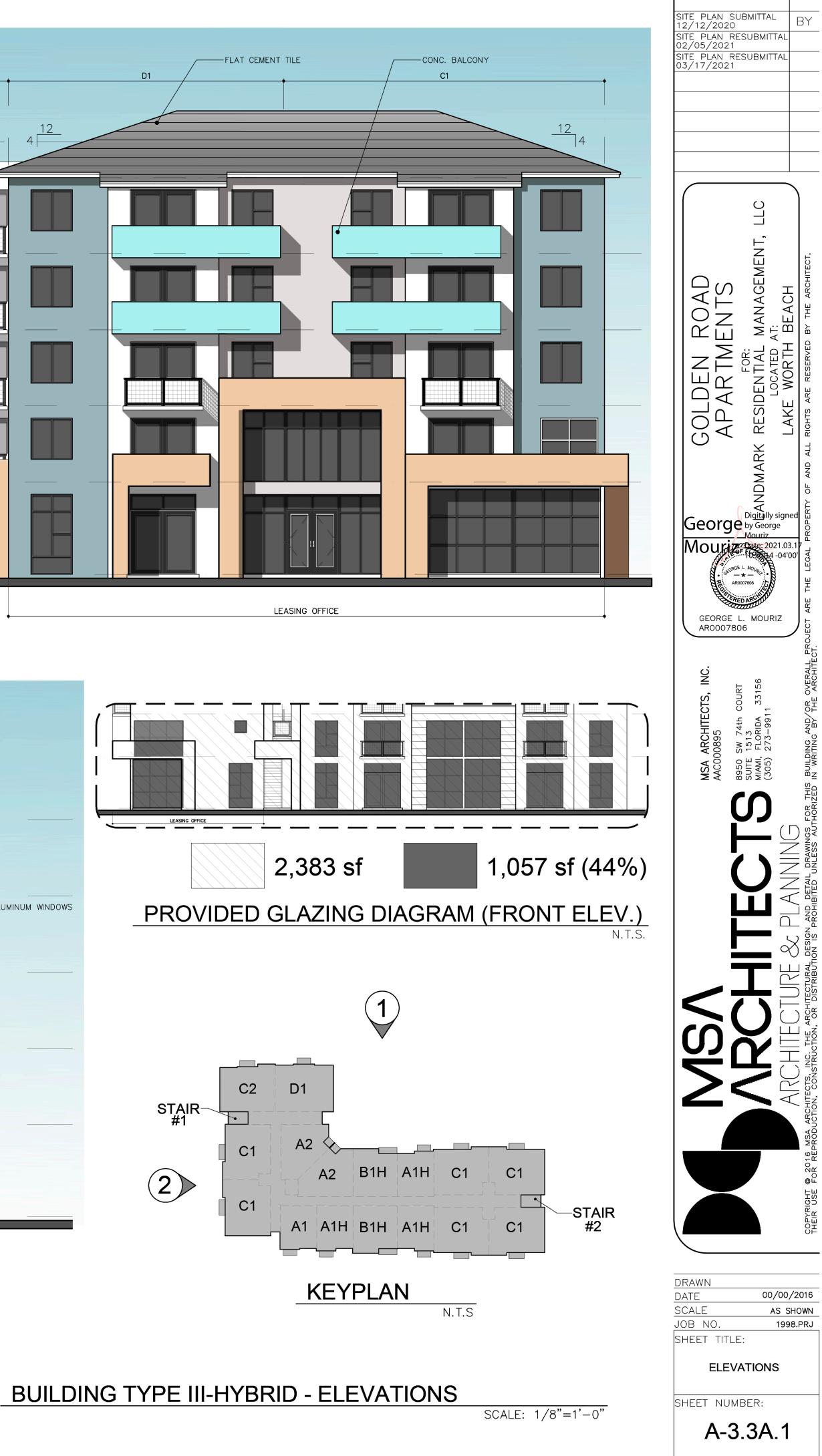
ACCENT #5



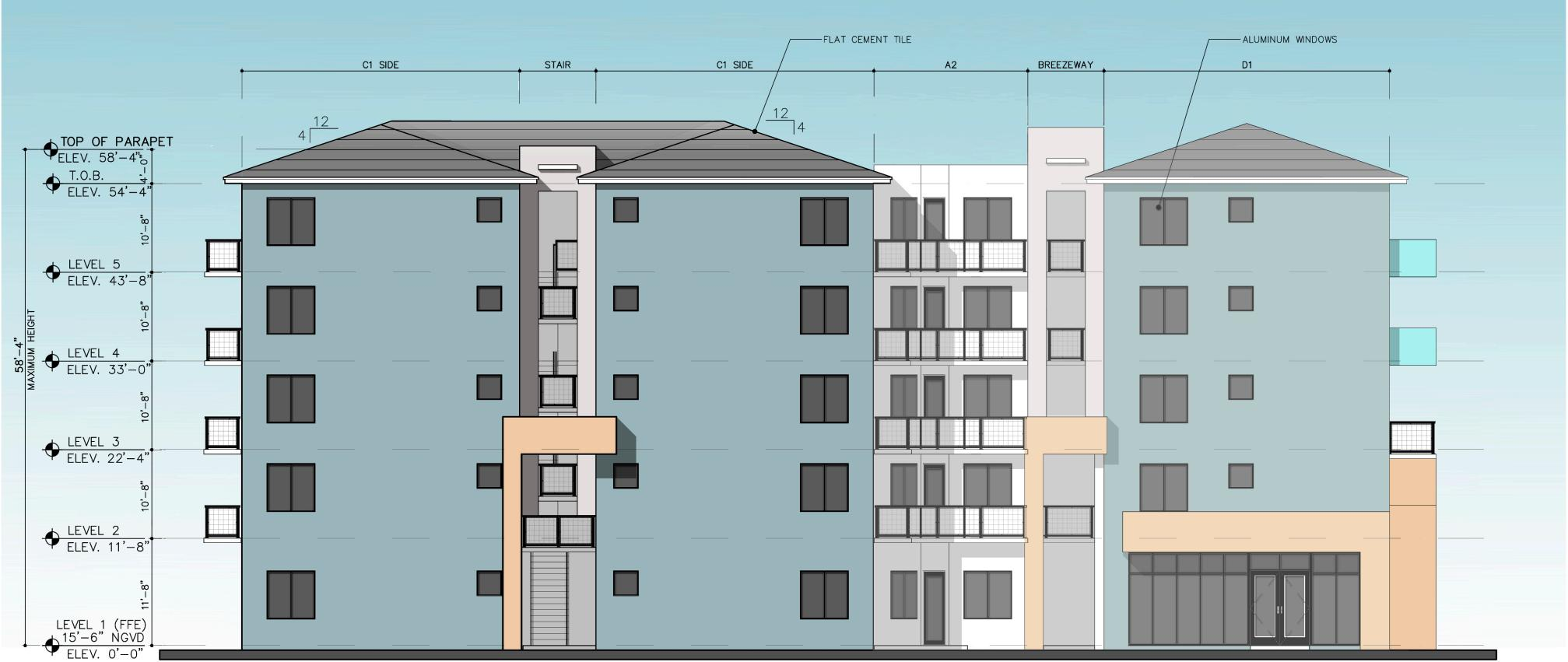
FLAT CEMENT TILE ROOF

ACCENT #3

ACCENT #4

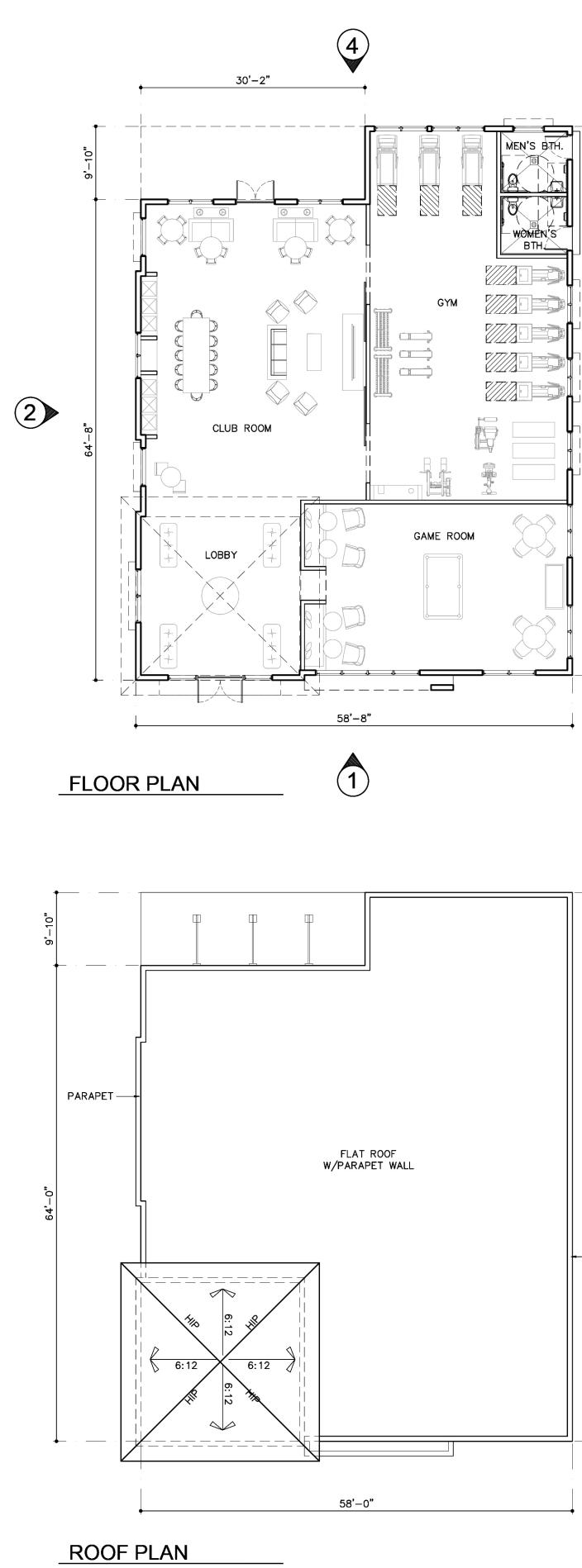







(SEE ROOF PLANS FOR A/C LOCATION)

A-3.3A.2






PARAPET

COLOR SCHEME

MAIN STUCCO





ACCENT #2



FLAT CEMENT TILE ROOF



ACCENT #3







TOP OF PARAPET ELEV. 18'-6" TOP OF C FLAT ROOF ELEV. 12'-6"

2 SIDE ELEVATION

AVERAGE HEIGHT OF ROO

TOP OF PARAPET ELEV. 18'-0"

TOP OF TOP OF FLAT ROOF ELEV. 12'-6"

LEVEL I (FFE) 15'-6" NGVD ELEV. 0'-0"

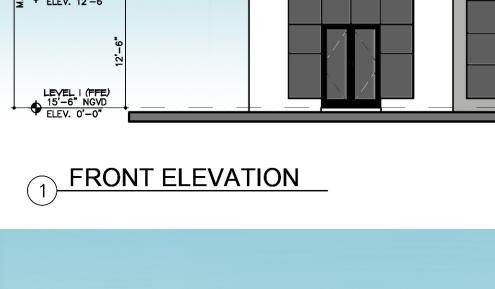
LEVEL 1 (FFE) 15'-6" NGVD ELEV. 0'-0"

AVERAGE HEIGHT OF ROOF

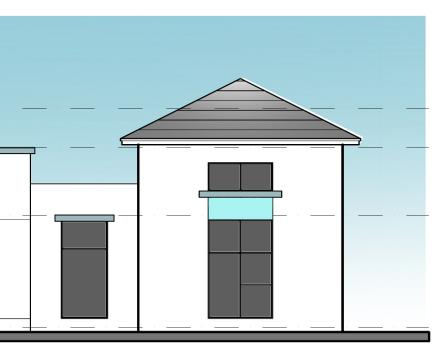
3 SIDE ELEVATION

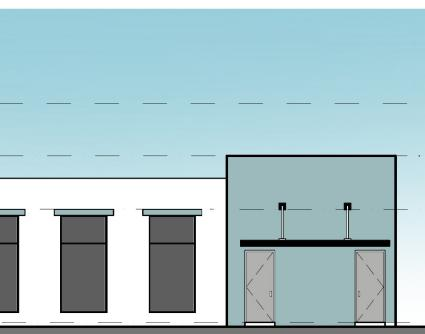


4 REAR ELEVATION

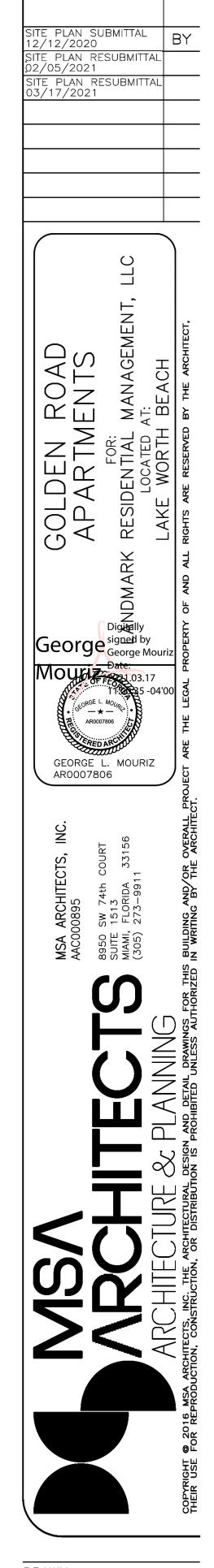




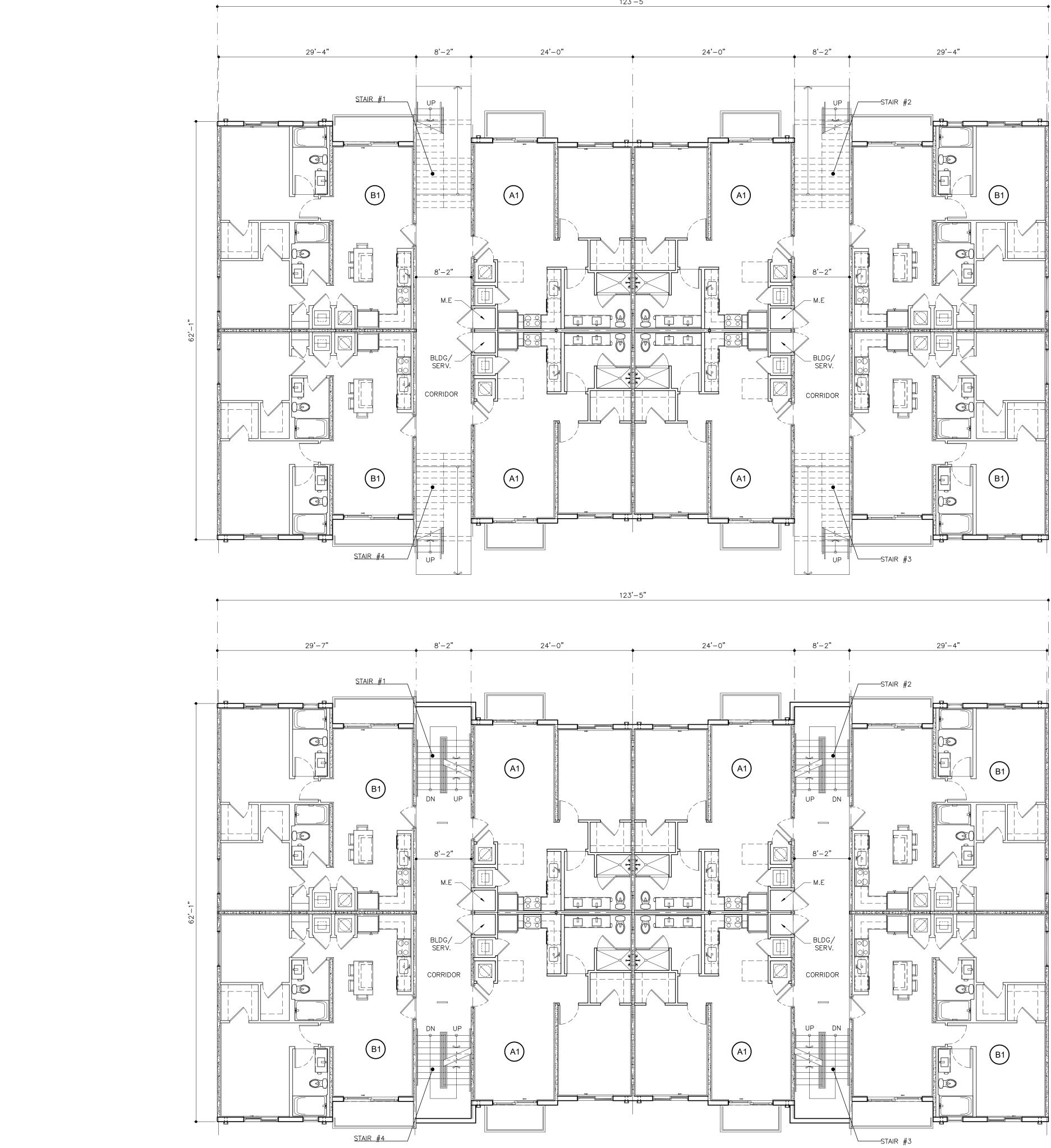





CLUBHOUSE



<u>DRAWN</u>	
DATE	00/00/2016
SCALE	AS SHOWN
JOB NO.	1998.PRJ
SHEET TITLE:	
CLUBHOUSE	
SHEET NUMBEI	R:
CH-2.1	



123'-5"





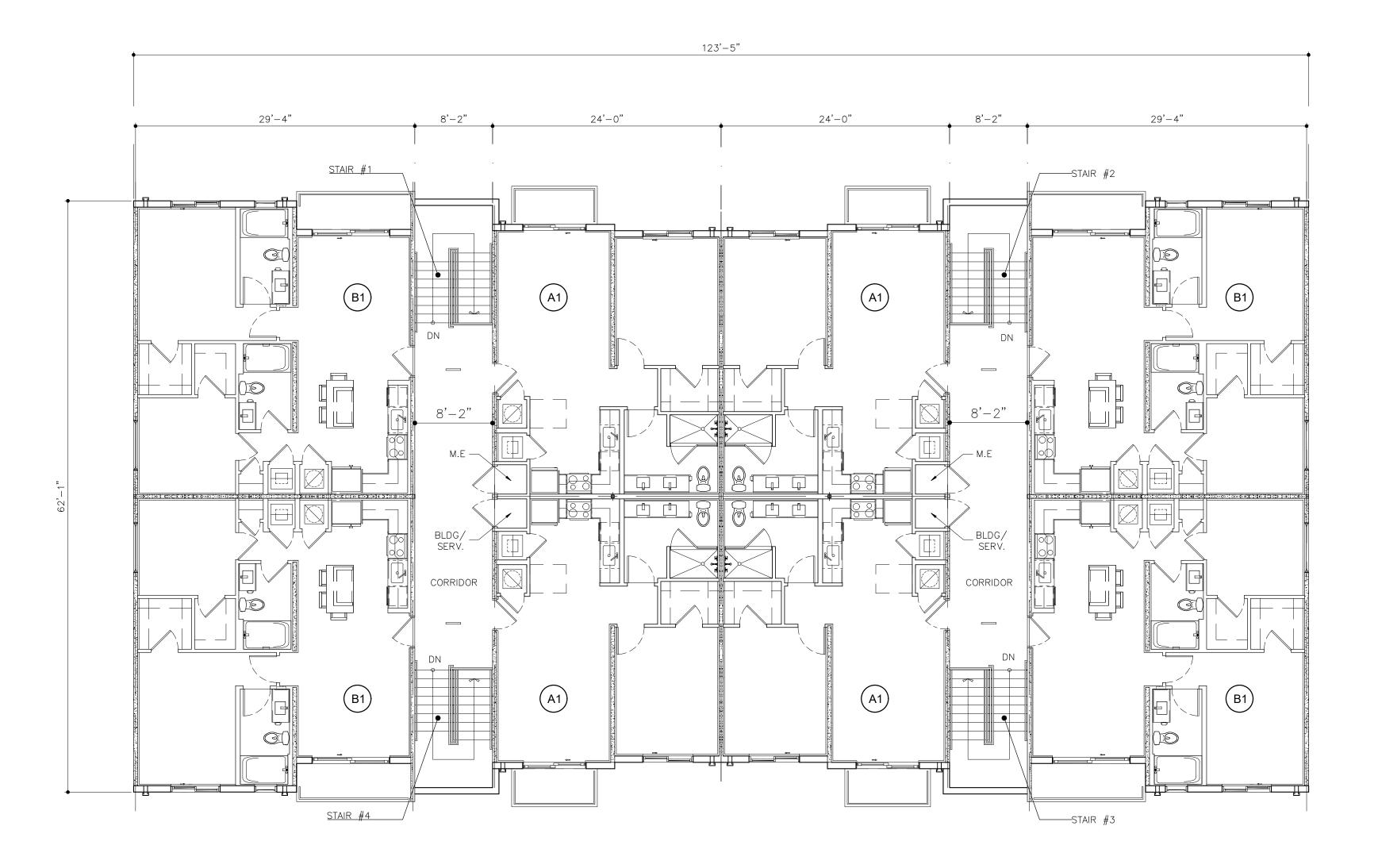
DRAWN DATE SCALE 00/00/2016 AS SHOWN JOB NO. Sheet title: 1998.PRJ BUILDING PLANS TYPE I SHEET NUMBER: A-2.1.1

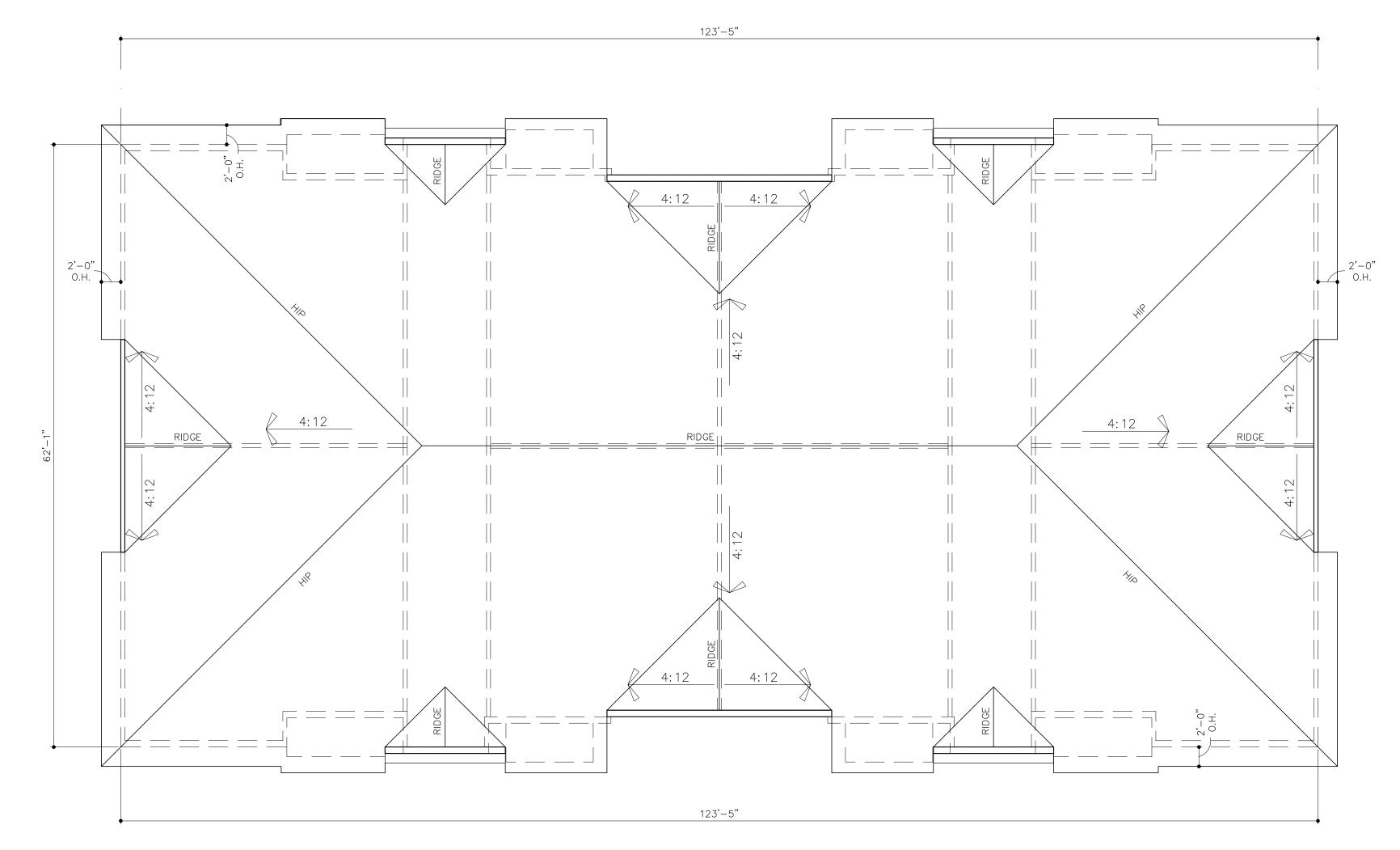
LEVEL 1

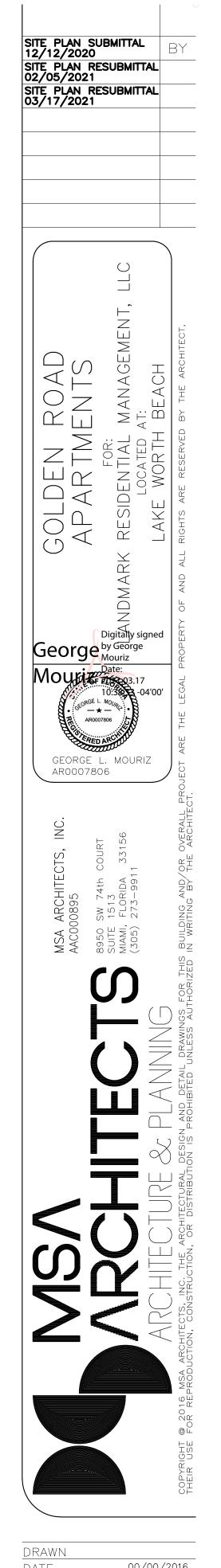
LEVEL 2

BUILDING TYPE I 3 STORIES / 24 DU'S

SCALE: 1/8"=1'-0"







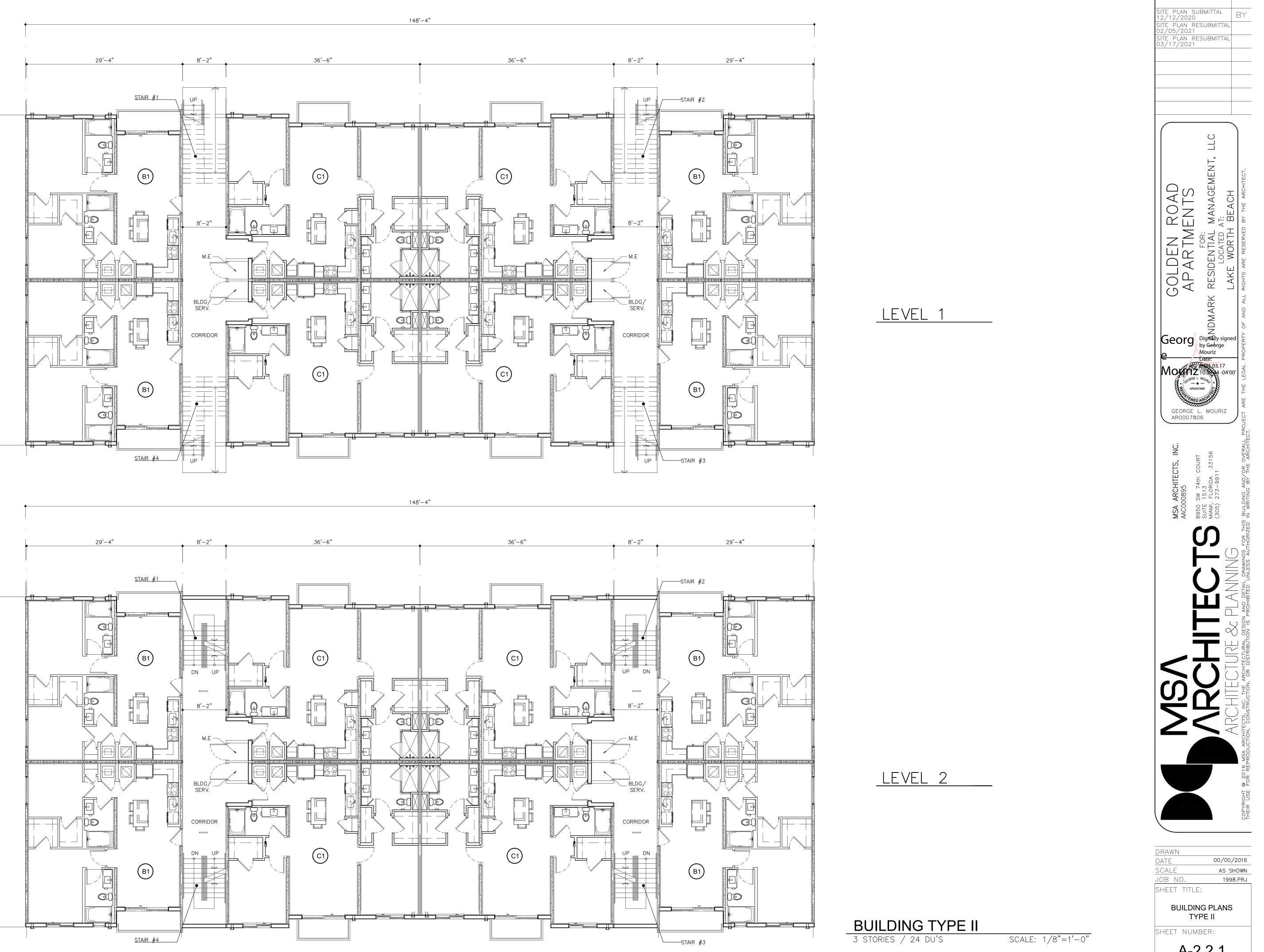
RAWN		
DATE	00/00/2016	
SCALE	AS SHOWN	
OB NO.	1998.PRJ	
HEET TITLE:		
BUILDING PLANS TYPE I		
HEET NUMBER:		
A-2.1.2		

LEVEL 3

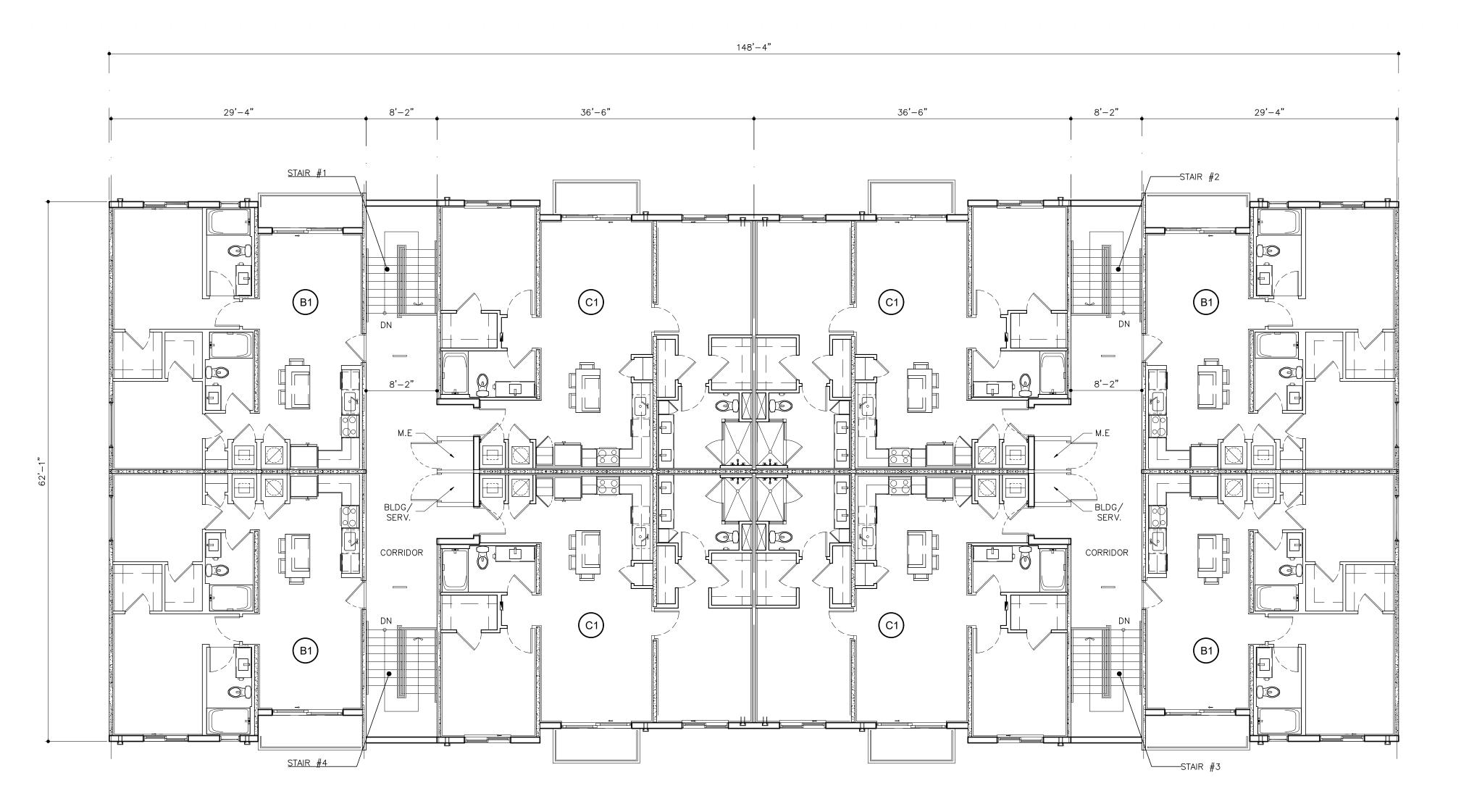
ROOF

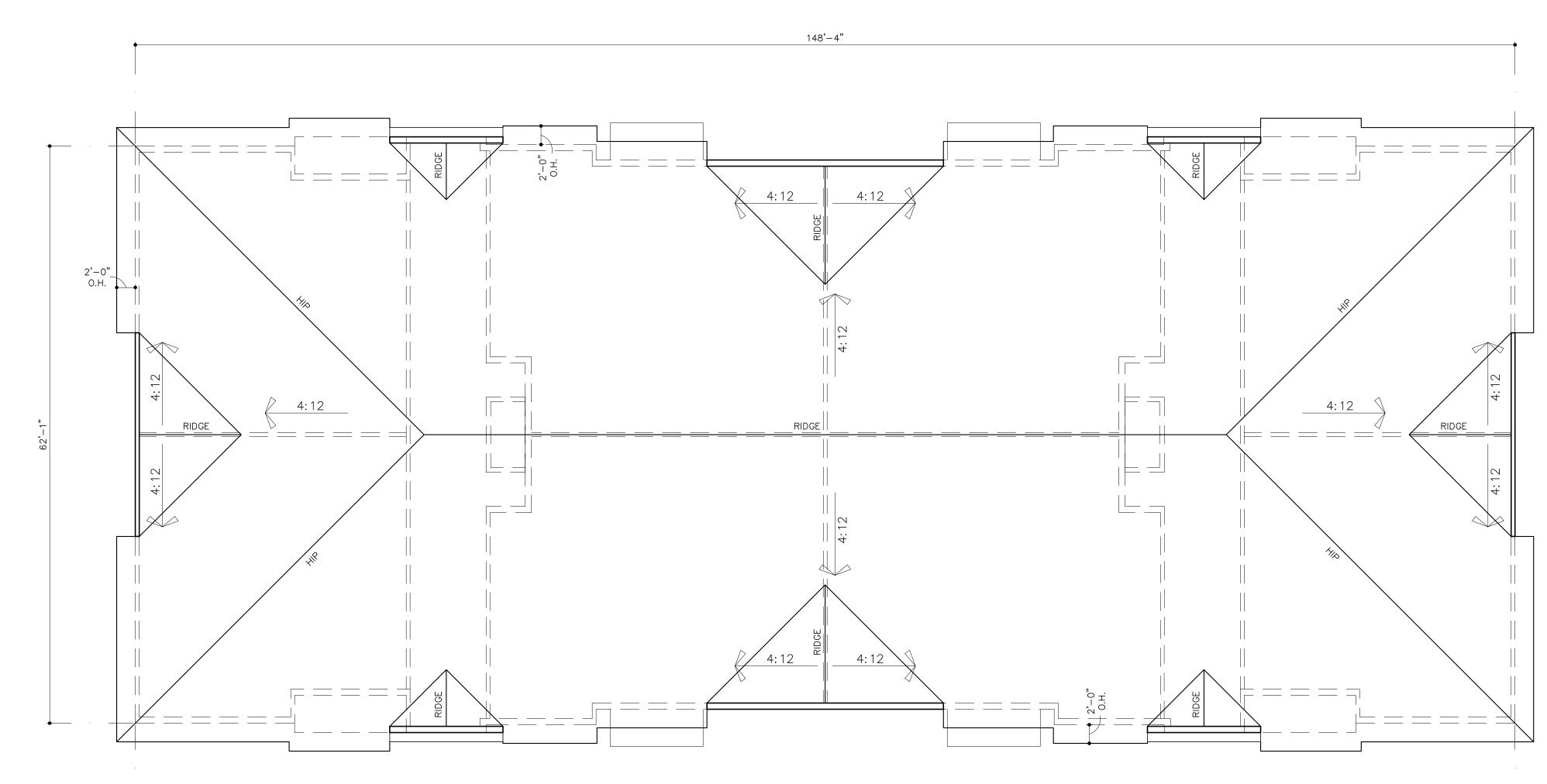
BUILDING TYPE I 3 STORIES / 24 DU'S

SCALE: 1/8"=1'-0"

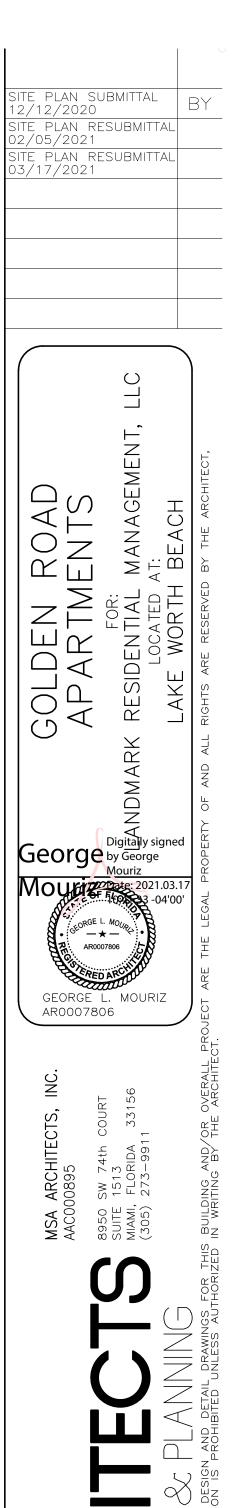


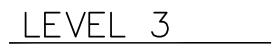
A-2.2.1





148'-4"





ROOF

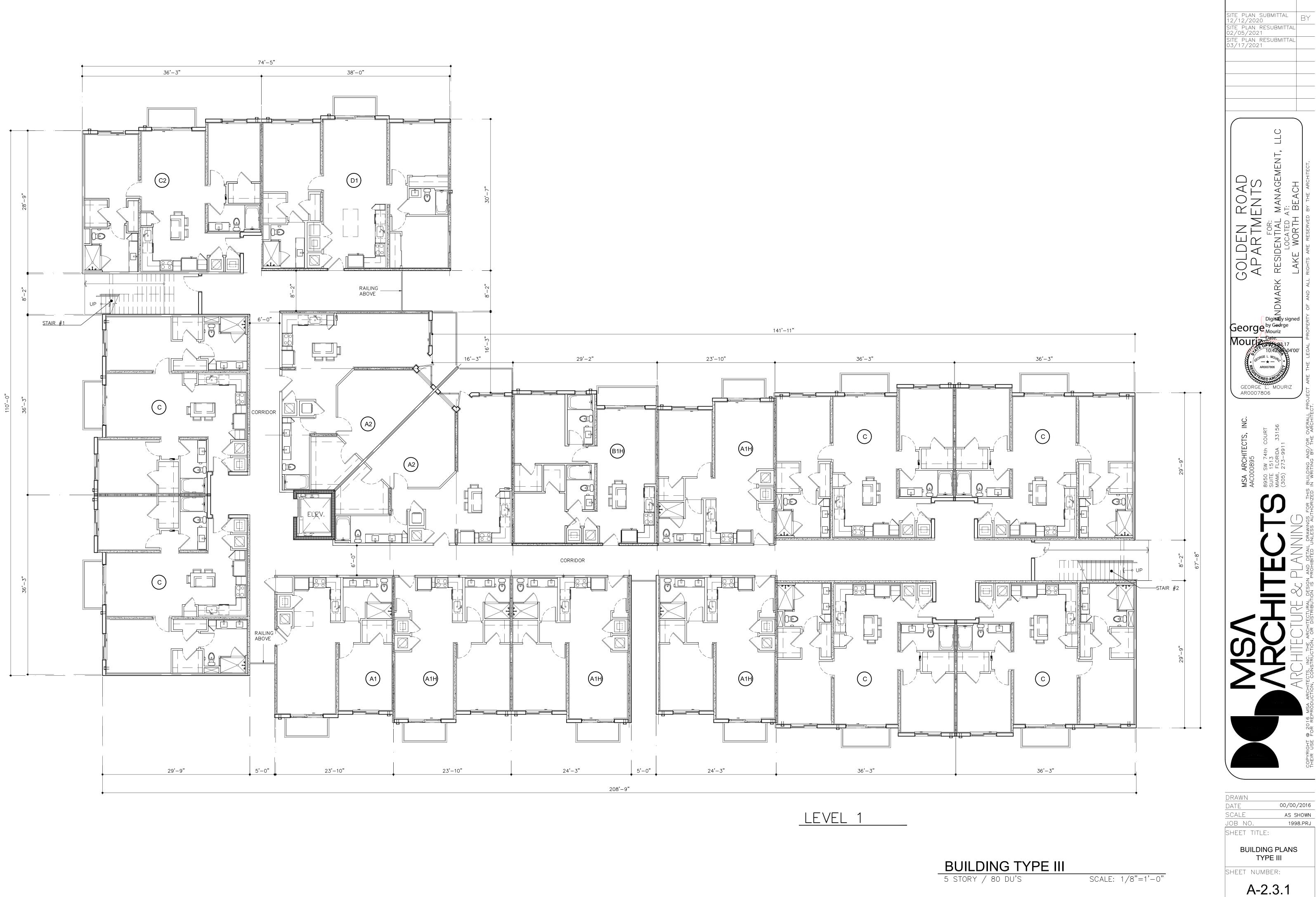
BUILDING TYPE II 3 STORIES / 3 STORY

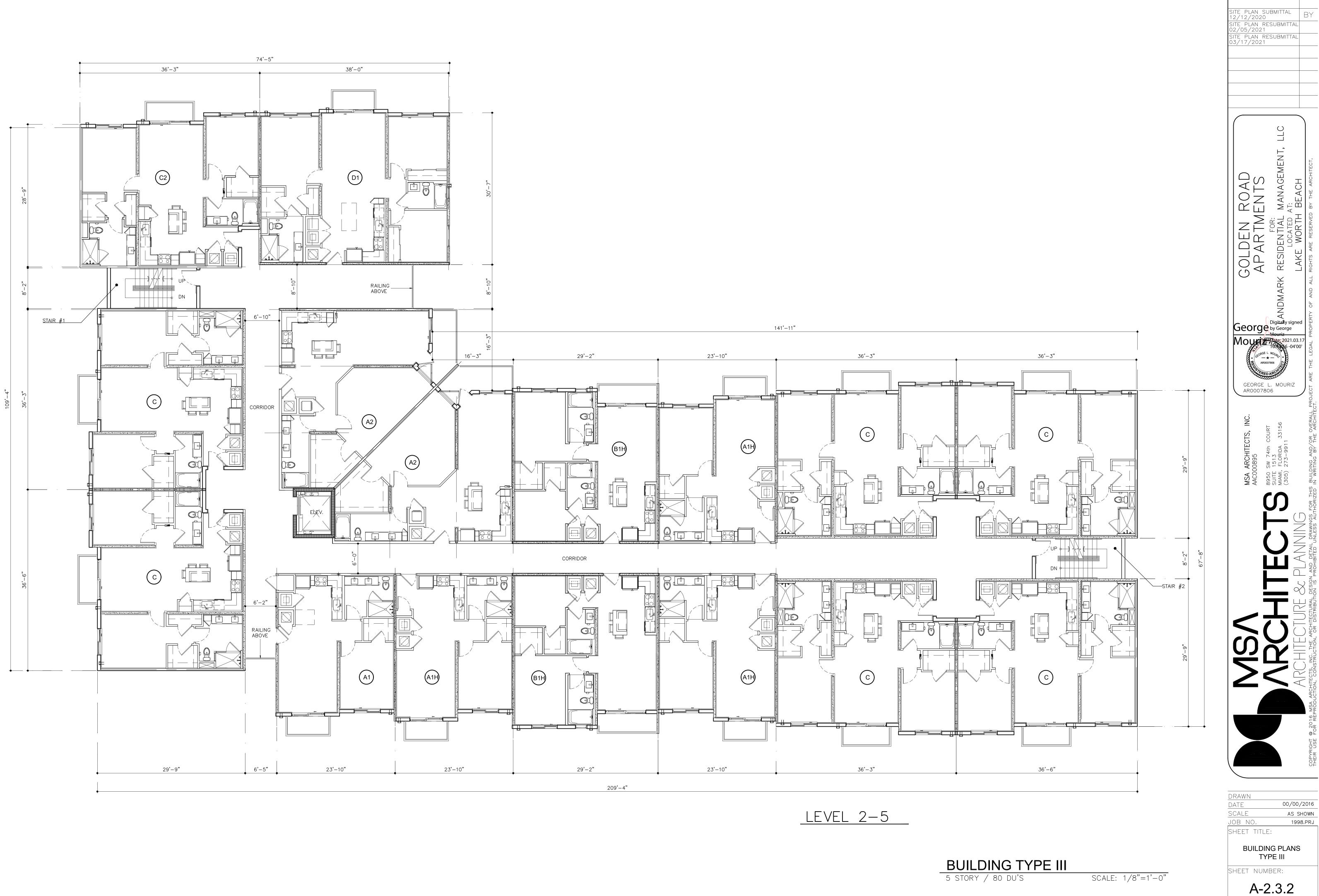
DRAWN DATE SCALE 00/00/2016 AS SHOWN JOB NO. Sheet title:

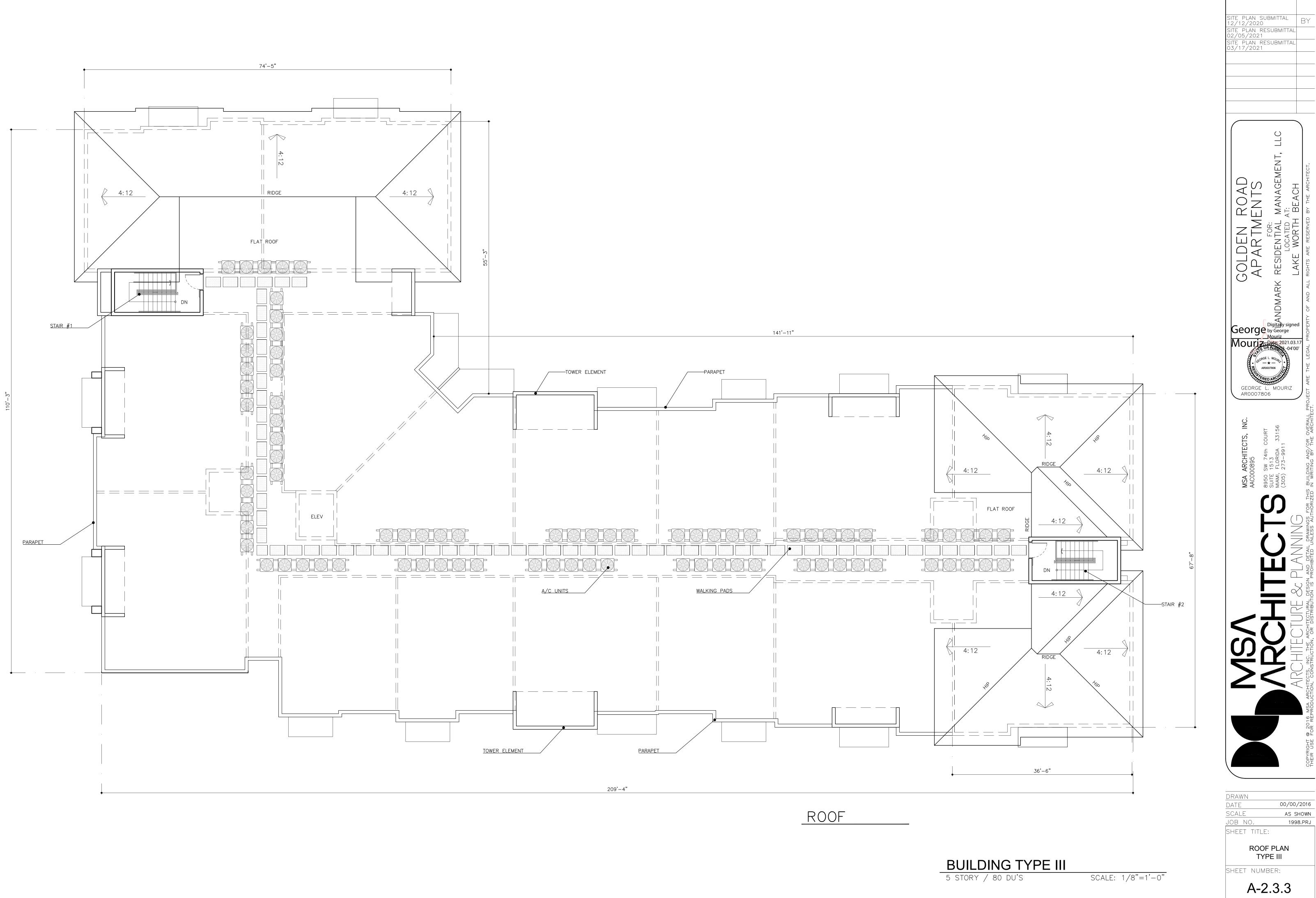
1998.PRJ

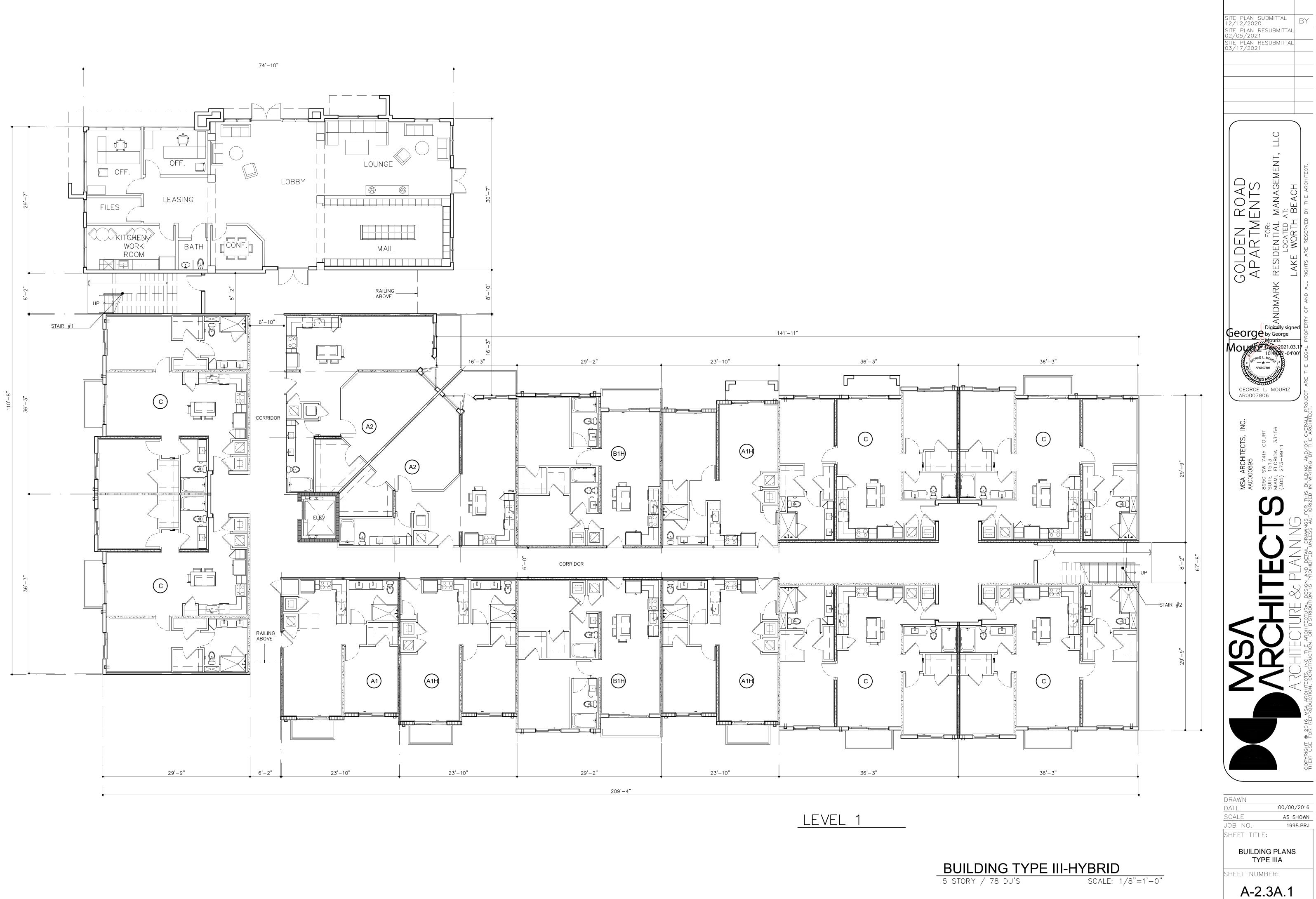
CHT USE FIC

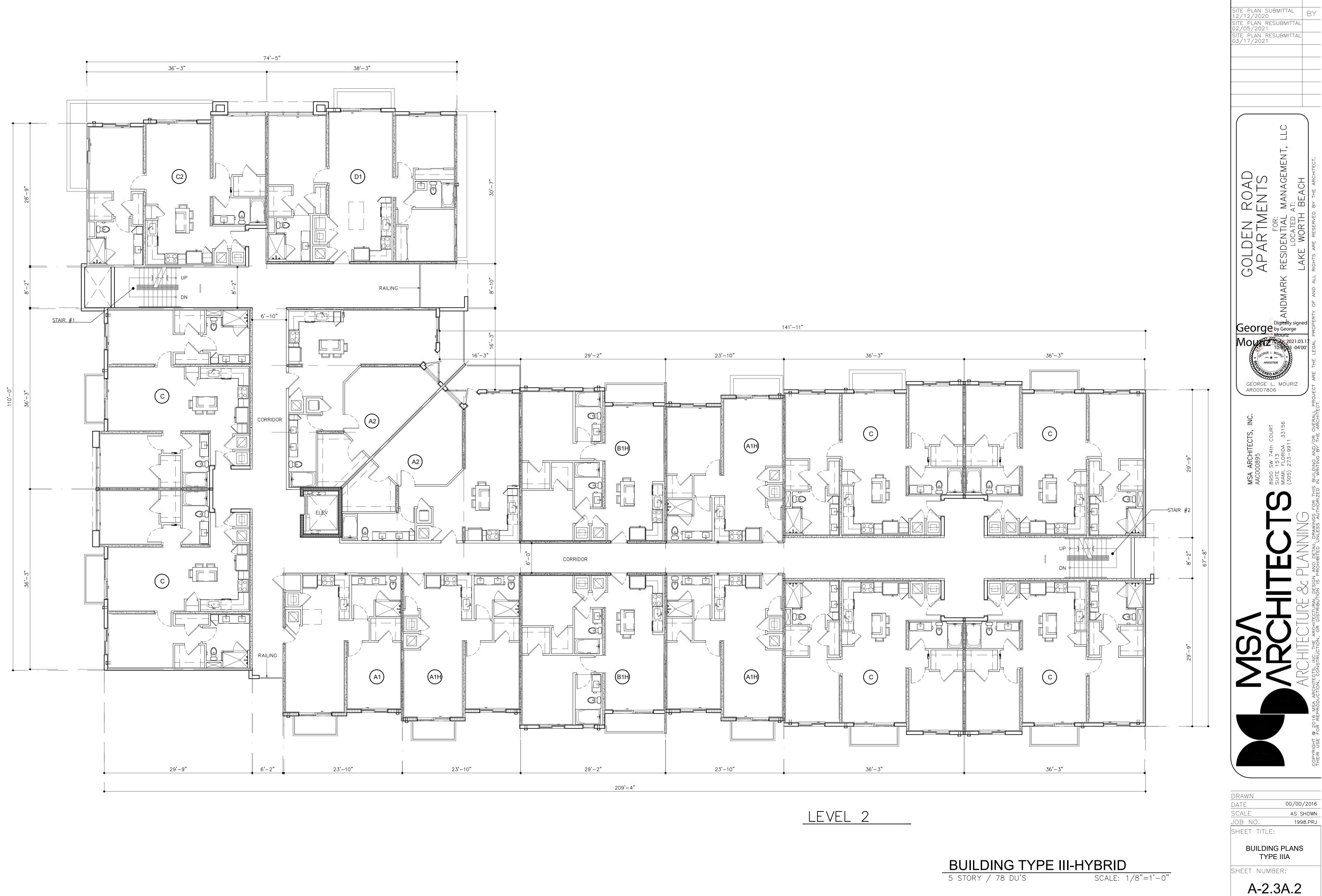
BUILDING PLANS TYPE II SHEET NUMBER: A-2.2.2

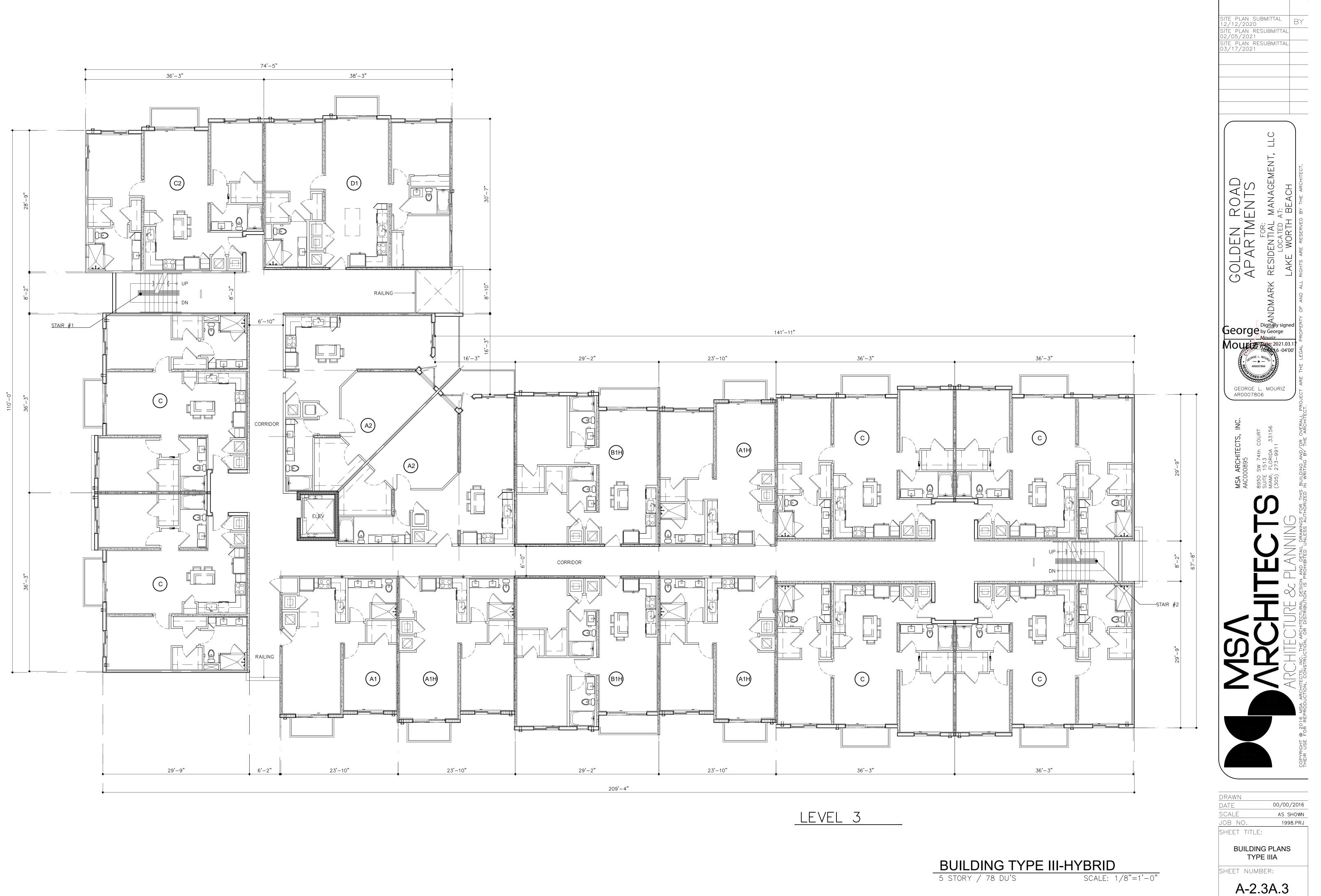


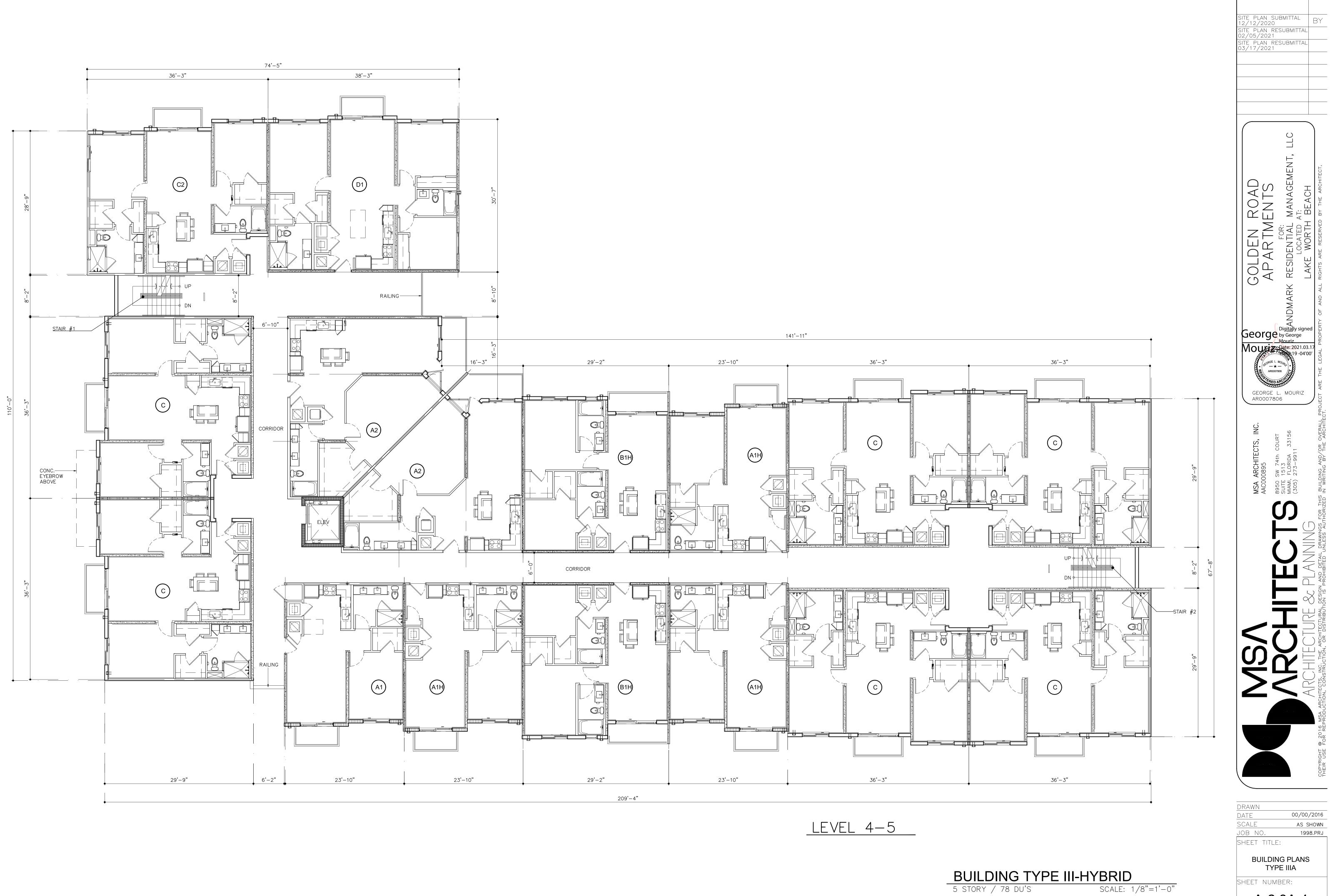




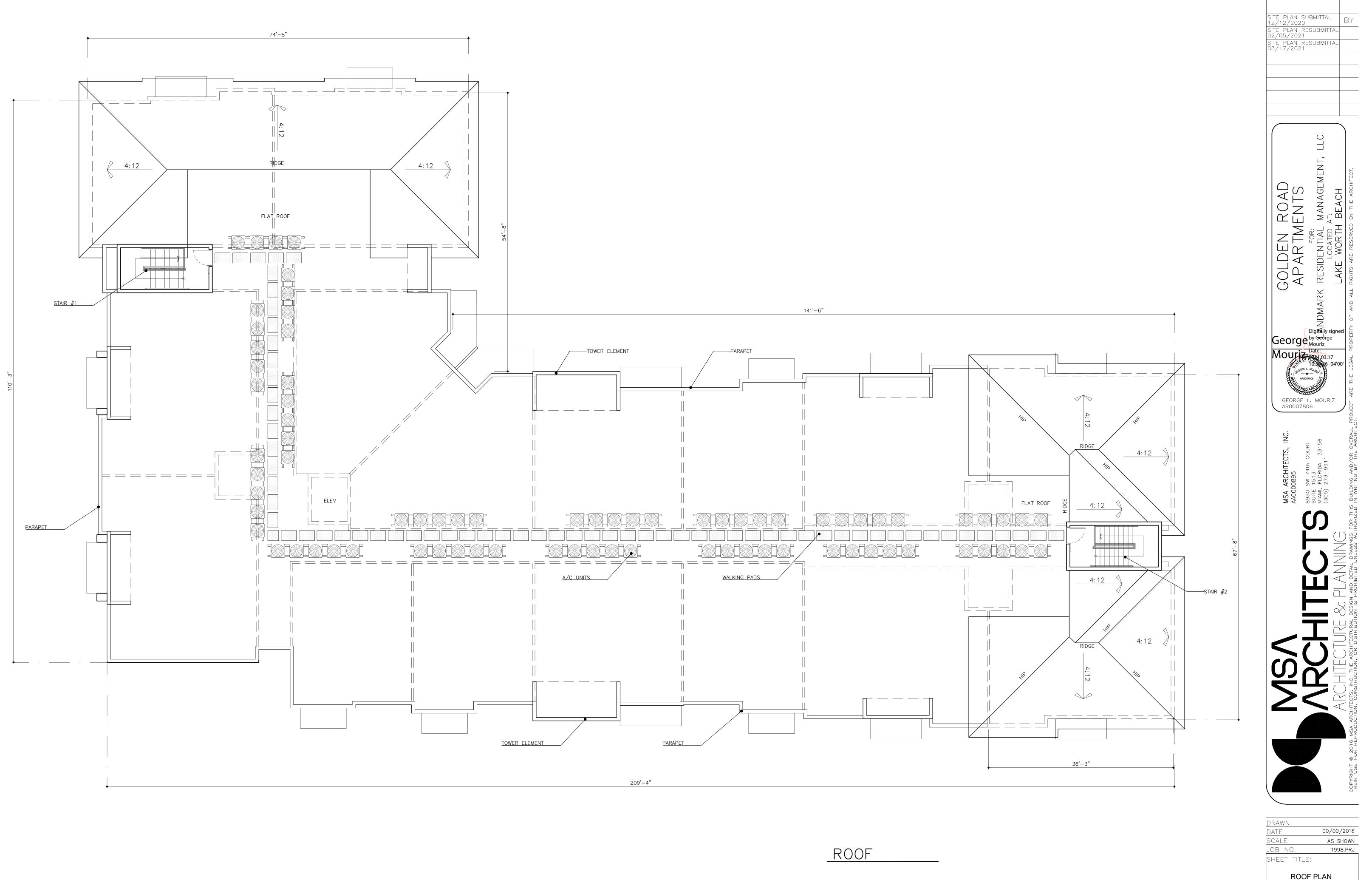








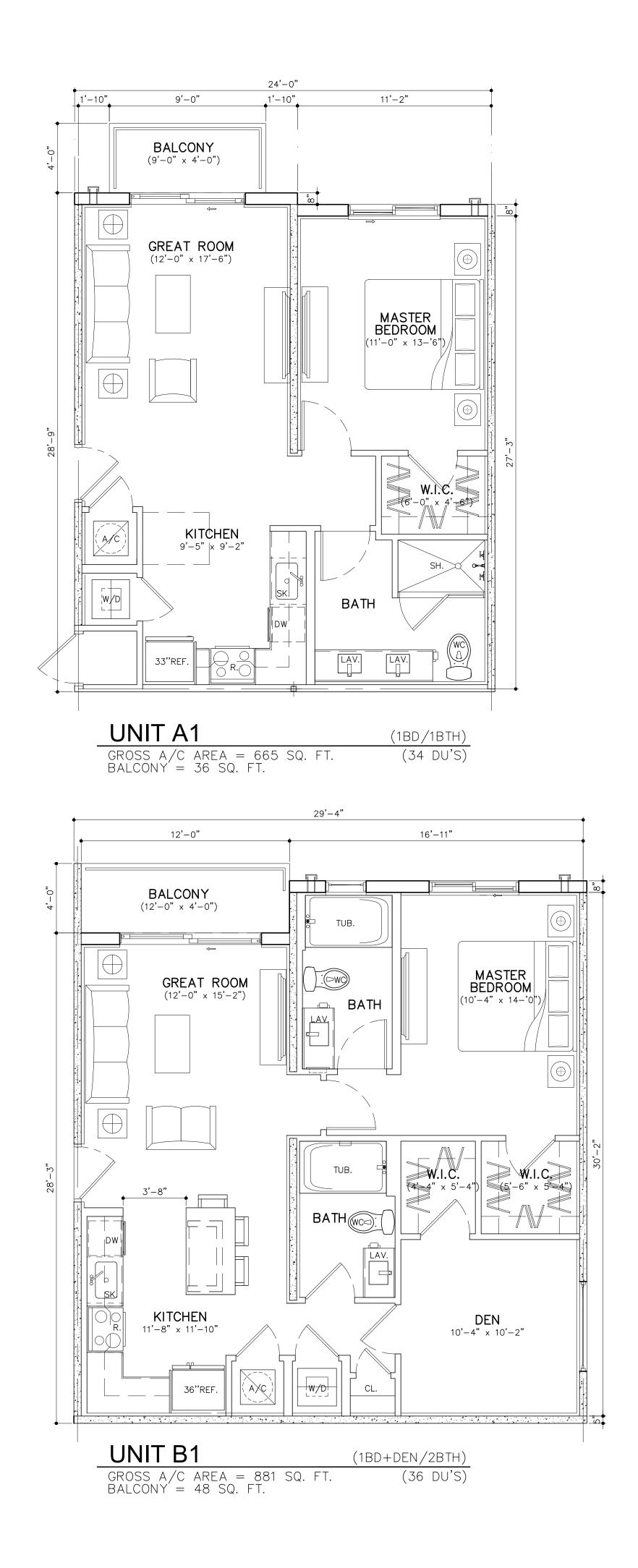
A-2.3A.4

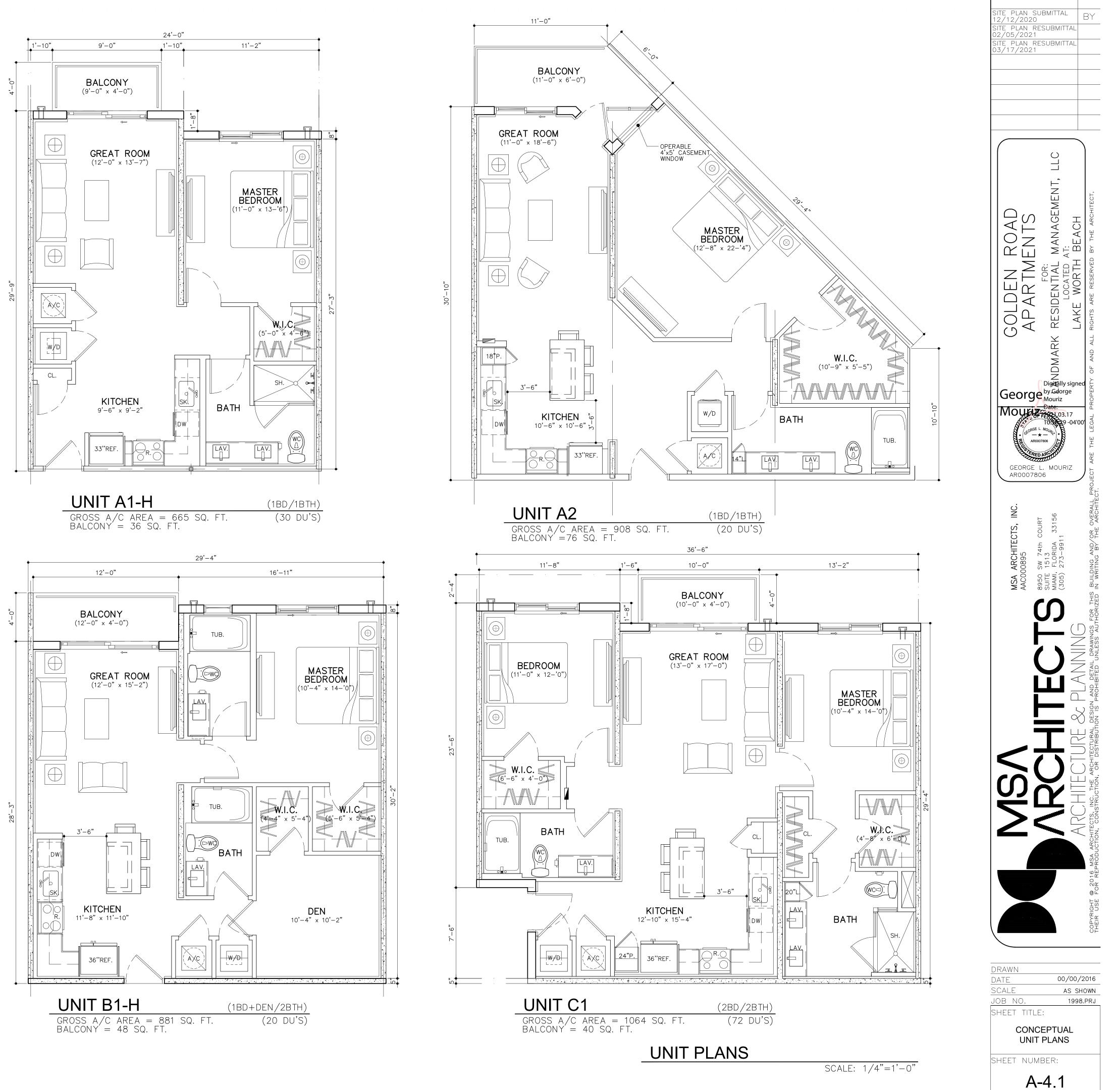


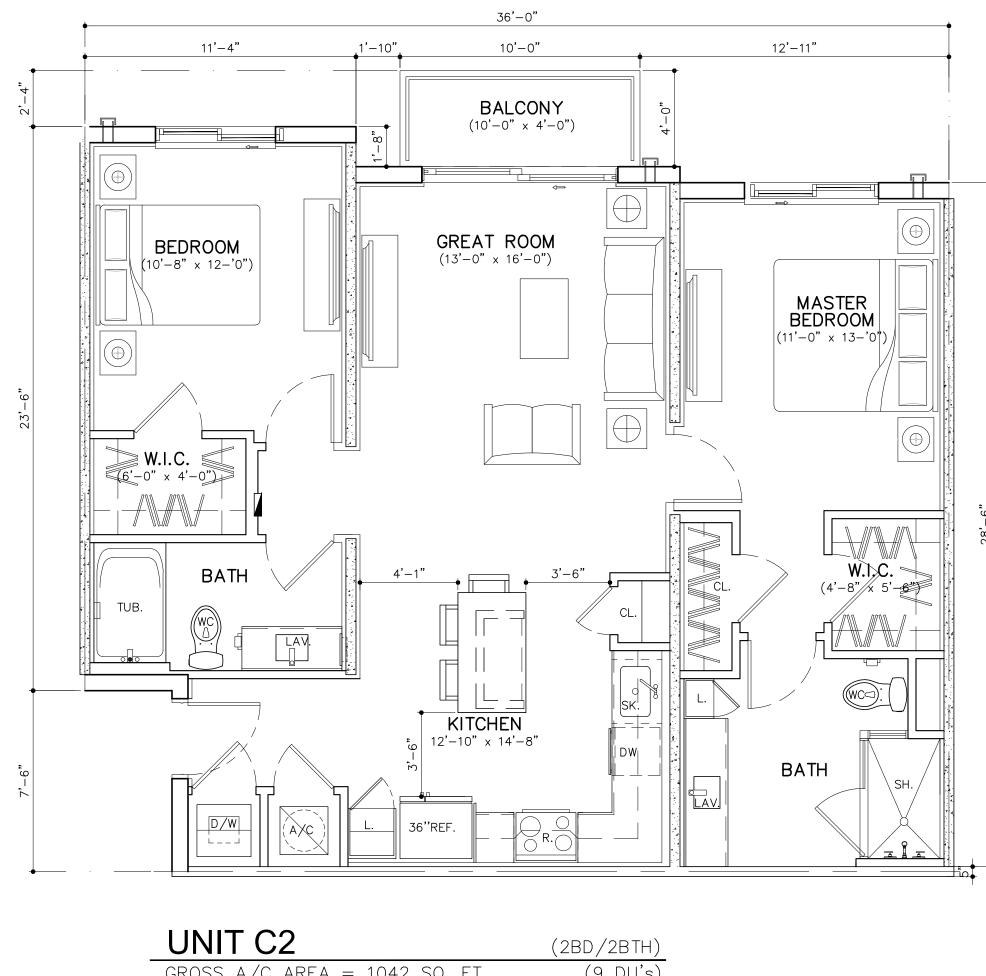
BUILDING TYPE III-HYBRID5 STORY / 78 DU'SSCALE: 1/ SCALE: 1/8"=1'-0"

ROOF PLAN TYPE IIIA SHEET NUMBER:

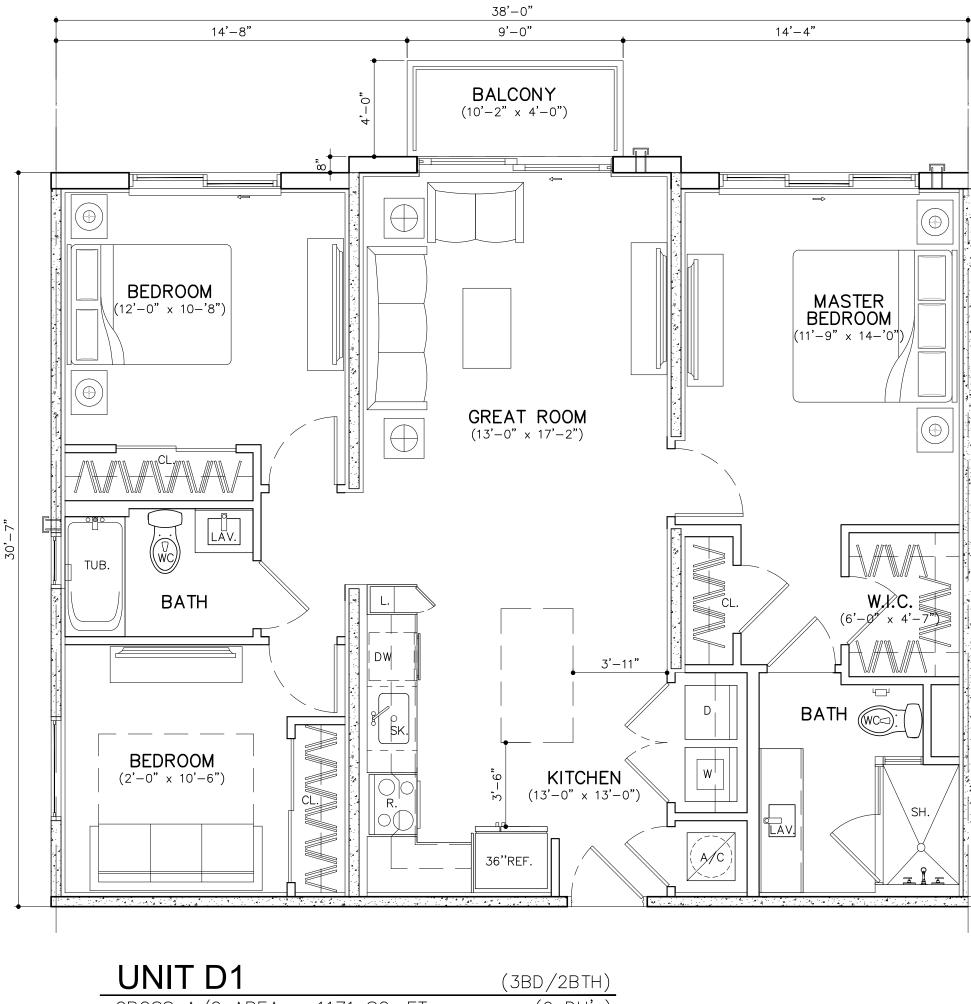
A-2.3A.5








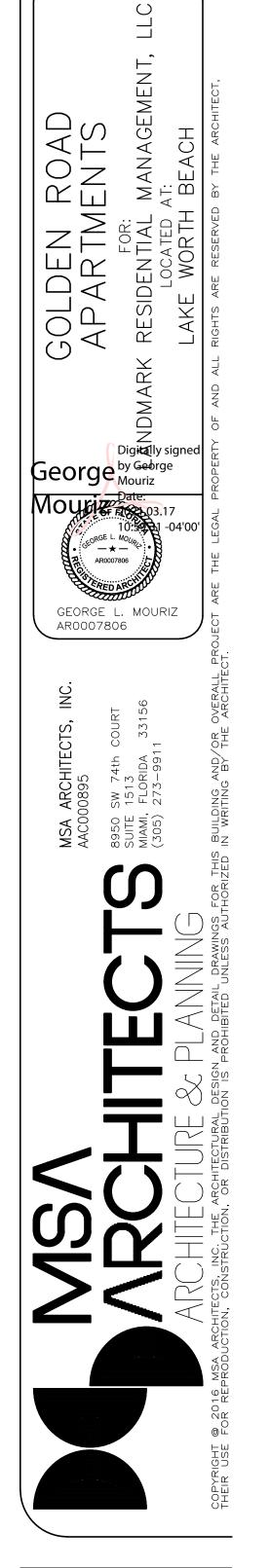
GROSS A/C AREA = 1042 SQ. FT. BALCONY = 40 SQ. FT. (9 DU's)

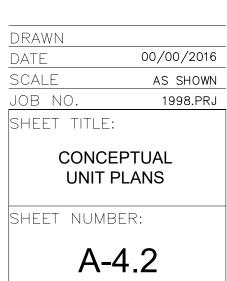


GROSS A/C AREA = 1171 SQ. FT. BALCONY = 36 SQ. FT.

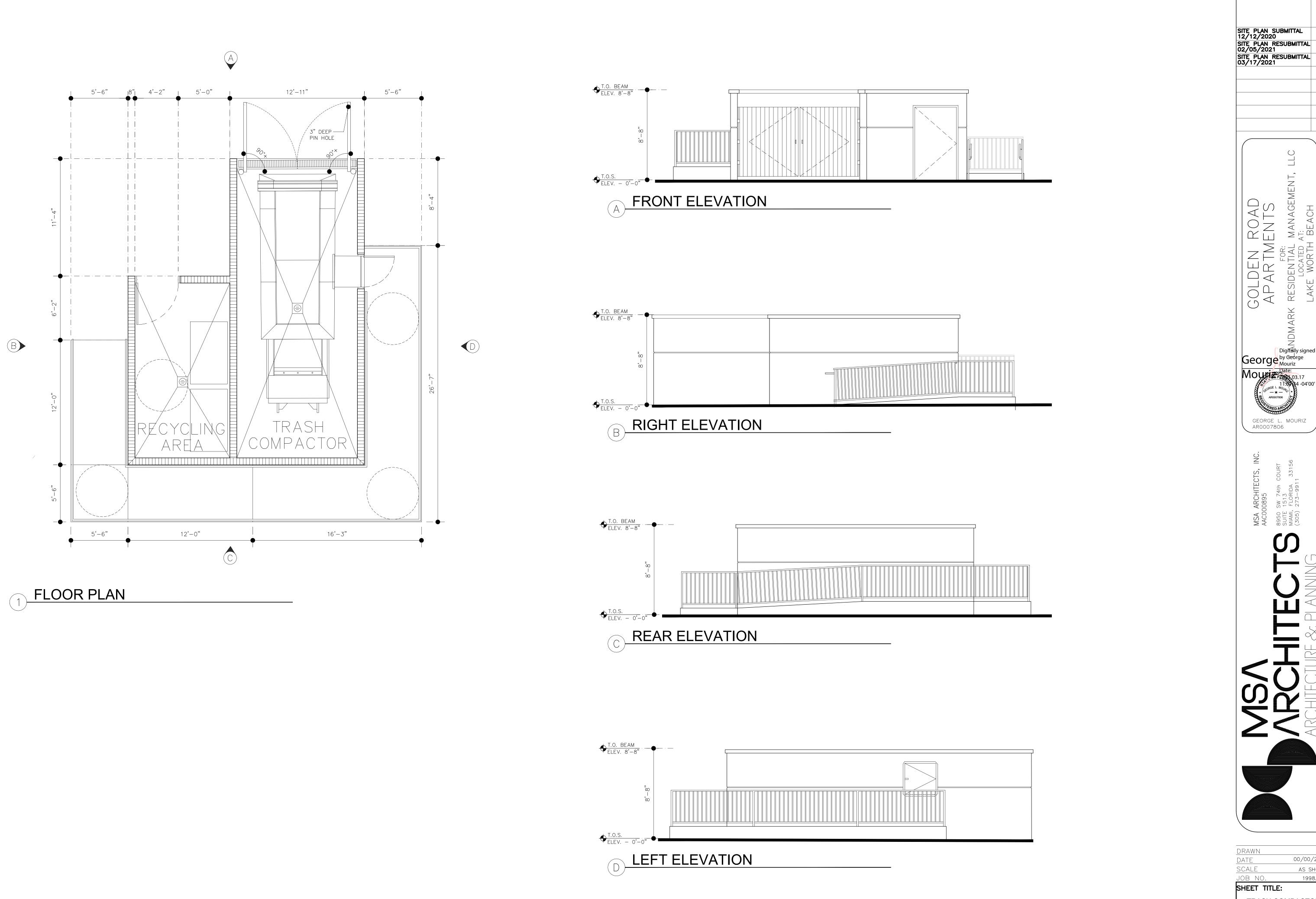
(9 DU's)







UNIT PLANS



TRASH COMPACTOR PLAN & ELEVATIONSSCALE: 1/4" = 1'-0"

00/00/2016 AS SHOWN 1998.PRJ TRASH COMPACTOR PLAN & ELEVATIONS SHEET NUMBER: TC-1

BEACH

AKE