#### 1 **CITY OF LABELLE** 2 **ORDINANCE 2024-10** 3 OLD GROVES PLANNED UNIT DEVELOPMENT AMENDMENT 4 5 AN ORDINANCE OF THE CITY OF LABELLE, FLORIDA, AMENDING ORDINANCE 6 2022-03 FOR THE OLD GROVE PLANNED UNIT DEVELOPMENT (AKA 7 OAKBROOKE LAKE) LOCATED NORTH OF HELMS ROAD, SOUTH OF COWBOY 8 WAY, AND 3/4 MILES WEST OF STATE ROAD 29, CITY OF LABELLE, HENDRY 9 COUNTY, FLORIDA; AMENDING THE CONDITIONS AND SCHEDULE OF USES; 10 PROVIDING FOR INTENT; PROVIDING FOR SEVERABILITY; PROVIDING FOR AN 11 EFFECTIVE DATE. 12 13 WHEREAS, Deanna Hansen is the "Owner" of real property, located at 1185 W. Cowboy 14 Way, generally to the north of Helms Road, south of Cowboy Way and 3/4 miles west of SR 29, 15 City of LaBelle, Florida, further described in Exhibit "A", attached hereto; 16 17 WHEREAS, the City of LaBelle adopted the Employment Village Old Groves Mixed Use 18 Subdistrict future land use category to allow for development of master-planned communities 19 providing a range of housing types; and 20 21 WHEREAS, the Hendry County School District, filed an application to amend the 22 property's Planned Unit Development zoning district to allow for the development of a public 23 school facility on the site consistent with the City's intent for the Old Groves Mixed Use 24 Subdistrict future land use category; and 25 26 WHEREAS, after duly advertised public hearings held on October 10, 2024before the 27 LaBelle Local Planning Agency "LPA", and on October 10, 2024 and November 14, 2024 before 28 the City Commission; and, 29 30 WHEREAS, the City Commission for the City of LaBelle has determined that the requested 31 PUD amendment is in compliance with the land use designation of "Old Groves Mixed Use 32 Subdistrict" and intent for the Planned Unit Development to provide for requisite infrastructure 33 within the property, which will further the goals and objectives of the City of LaBelle 34 Comprehensive Plan; and, 35 36 WHEREAS, the subject application and plans have been reviewed by City of LaBelle 37 Planning Department in accordance with applicable regulations for compliance with all terms of 38 the administrative approval procedures; and 39 40 **NOW, THEREFORE, BE IT ORDAINED** by the City Commission of the City of LaBelle, 41 Florida: 42

**Section 1.** The forgoing recitals are true and correct and are incorporated herein by this

43

44

45

reference.

<u>Section 2</u>. The above-mentioned Planned Unit Development (PUD) is hereby amended, upon a finding that this is the most appropriate use of the property and this use will promote, protect and improve the health, safety, comfort, good order, appearance, convenience and general welfare of the public subject to the following conditions:

# BE IT ENACTED BY THE CITY COMMISSION OF THE CITY OF LABELLE, FLORIDA, that:

1. The Rezone request applied to the property is described in Exhibit 'A'.

- 2. The PUD is limited to a maximum of 1,249 dwelling units and 80,000 SF of commercial uses.
- 3. A minimum of 10% of the land area shall be used for multi-family residential development.
- 4. Commercial development shall not exceed 10 acres with a maximum of 8,000 square feet per acre up to a maximum of 80,000 gross square feet of commercial uses. A maximum FAR of 0.35 is allowed for commercial development. No single commercial use shall exceed 10,000 square feet of gross floor area, except that a grocery store or supermarket may not exceed 45,000 gross square feet.
- 5. Residential density within the commercial component of the project is limited to multifamily and will not exceed 6 dwelling units per acre.
- 6. Allowable uses shall be limited to those listed in the Schedule of Uses, attached as Exhibit 'B'.
- 7. Development Standards will conform to the Development Standards Table, attached as Exhibit 'C'.
- 8. All development must conform to the general design of the Master Concept Plan contained in Exhibit 'D' and the requirements of the Land Development Code.
- 9. Design elements of the PUD will be based on a common architectural theme with emphasis on a pedestrian friendly development. The unified theme shall be reflected through colors, materials, details, signage, lighting and any other elements or materials that visibly impact the unity of the development. The project development will include sidewalks, bicycles lanes, and other types of pedestrian connectivity between the commercial and residential components of the project and where possible, will connect or provide for future connection to pedestrian linkages off-site. All common areas and structures shall be complimentary to the architectural theme of the overall development. Site construction plans must demonstrate an internal sidewalk system to connect the residential buildings to on-site amenities and recreational areas, parking, and to the external sidewalk network.
- 10. Development must connect to the City's potable water and sanitary sewer system. A demonstration of capacity will be required at the time of development, in addition to sufficient water pressure for a hydrant system and sprinklers within the building, if required by the Florida Building Code and NFPA Fire Prevention Code.
- 11. The developer/owner or their designee, which may include a property owners association (POA) or homeowner's association (HOA) must maintain common areas, parking areas, and infrastructure within the community, except for the Hendry County school site which will be independently owned and maintained by the School District. If a POA/HOA is established, documents must be provided to the City at the time of site construction plan permitting.

- 91 12. A minimum of 35% of the development of open space shall be provided within the PUD. 92 At minimum of 10% of the site must be in the form of useable open space as defined in the 93 Land Development Code, and which may include both passive and active recreational uses.
  - 13. Residential front yards shall maintain an average five-foot wide landscape area.

- 14. The Developer may construct a minimum 5-foot-wide concrete sidewalk within the rights-of-way or, at the Developer's discretion, the sidewalk may meander onto the Developer's property. The Developer shall provide the City with an easement for placement of any portion of the sidewalk placed on private property. The easement shall be recorded prior to issuance of Certificate of Completion. At the time of site construction permitting, future sidewalk connections must be provided from the school site to the future development tracts in the PUD.
- 15. Lake maintenance easements with a minimum width of 20 feet shall be provided.
- 16. The developer shall make every attempt to preserve the existing native trees on site. Construction plans shall include a tree preservation plan and a tree protection detail indicating how trees will be preserved during construction. This approval does not authorize the removal of any significant oak trees.
- 17. A minimum of 5.47 acres of preserve area shall be provided on site.
- 18. Minimum width of preserve areas shall be an average of 25 feet.
- 19. Landscaping and buffering shall be in compliance with LDC Section 4-80 and 4-90, except that streetscape buffers must be provided along Cowboy Way, consisting of a 15-foot-wide buffer with a double hedgerow planted at 24 inches and maintained at 48 inches, two (2) large trees, and two (2) medium trees per 100 linear feet.
- 20. Primary entrances to all retail and commercial uses shall be designed for access from the interior of the site. Pedestrian and bicycle access shall be provided to Cowboy Way and the proposed Helms Road.
- 21. All buildings shall be interconnected with ground level pedestrian walkways.
- 22. Parking areas shall be screened from Cowboy Way and proposed Helms Road and from any properties adjacent to this development.
- 23. All necessary easements, dedications or other instruments shall be granted to the City of LaBelle as necessary to insure continued operation and maintenance of all service utilities.
- 24. All private roadways and common areas shall be continually maintained, at the Developer's or private entity's expense. The City of LaBelle shall have not responsibility for maintenance of privately owned facilities.
- 25. The horticultural waste recycling facility is permitted as an interim use until such time as the first certificate of occupancy is issued for the first phase of development within 1,500 feet of the limits of the facility, at which time the operation must cease, or upon approval of a PUD amendment to allow the use on permanent basis.
- 26. Hours of operation for the horticultural waste recycling facility are limited to 7 a.m. to 5 p.m. Monday through Friday, and 8 a.m. to 2 p.m. on Saturdays.
- 27. The operations will consist of horticultural debris piles no greater than 25 feet in height and approximately 200' x 100' in size. Piles must be separated by a minimum of 30 feet.
- 28. Debris will be processed by an on-site emission free incinerator to be operated a minimum of 700 feet from the PUD boundaries. The burning of debris with emissions or grinding of materials on site is prohibited.

29. On-site retail sales of horticultural materials is prohibited. A maximum of 40 truck trips per day are allowed and must be documented by the Applicant and/or operator via a daily log.

- 30. The Applicant must provide the City with copies of all required state and federal agency permits, including a Florida Department of Environmental Protection permit prior to commencement of any interim horticultural waste recycling facility activities.
- 31. Approval of this PUD does not in any way create any rights on the part of the applicant to obtain a permit from a state or federal agency and does not create any liability on the part of the City for issuance of the permit if the Applicant fails to obtain the requisite approvals or fulfill obligations imposed by a state or federal agency or undertakes actions that result in a violation of state or federal law. All other applicable state or federal permits must be obtained before commencement of the development.
- 32. All development and activities within the PUD must comply with all applicable NFPA standards, including but not limited to NFPA 1, Chapter 31, as may be amended, and the Operating Plan and Fire Protection, Control & Mitigation Plan.
- 33. Internal roadways and all access roads to the site from Cowboy Way and Helms Road to serve the interim horticultural waste recycling facility must be stabilized to accommodate emergency vehicles and be a minimum of 20 feet in width. No staging of trucks outside the PUD boundaries is permitted at any time.
- 34. Prior to issuance of a site construction permit for residential or commercial uses, a detailed site plan demonstrating the proposed residential and commercial development areas, including building footprints, must be scheduled for one (1) public meeting before the City Commission.
- 35. The PUD Master Concept Plan will remain valid for not more than five (5) years from the date of City Commission approval. Horizontal construction must commence within five (5) years or the MCP will be deemed vacated. Upon such time a new PUD zoning approval must be filed and approved by the City Commission.
- <u>Section 3</u>. <u>Conflict with other Ordinances</u>. The provisions of this article shall supersede any provisions of existing ordinances in conflict herewith to the extent of said conflict.
- <u>Section 4.</u> <u>Severability</u>. In the event that any portion of this ordinance is for any reason held invalid or unconstitutional by any court of competent jurisdiction, such portion shall be deemed a separate, distinct and independent provision, and such holding shall not affect the validity of the remaining portions of this ordinance.

<u>Section 5.</u> Effective Date. This Ordinance shall become effective immediately upon its adoption.

181	PASSED AND ADOPTI	E <b>D</b> in open ses	sion this _	day	, 2024.	
182						
183						
184				THE CITY	OF LABELLE, FLO	ORIDA
185						
186						
187				By:		
188				Julie C	. Wilkins, Mayor	
189					-	
190	Attest:					
191	Attest: Tijauna Warner, D	eputy City Cle	rk			
192	•					
193		AF	PROVED	AS TO FOR	M AND	
194		LE	EGAL SUF	FICIENCY:		
195						
196						
197			By:		ty Attorney	
198			Dere	k Rooney, Ci	ty Attorney	
199						
200						
201	Vote:	AYE	NAY			
202						
203	Mayor Wilkins					
204	Commissioner Vargas					
205	Commissioner Ratica					
206	Commissioner Akin					
207	Commissioner Spratt					
208						
200						

210	EXHIBIT A
211	LEGAL DESCRIPTION
212	
213	PARCEL 1
214	THE NORTHEAST 1/4 OF THE NORTHWEST 1/4 OF THE SOUTHWEST 1/4 OF SECTION
215	17, TOWNSHIP 42 SOUTH, RANGE 29 EAST, HENDRY COUNTY, FLORIDA.
216	
217	PARCEL 2
218	THE NORTHWEST 1/4 OF THE NORTHWEST 1/4 OF THE SOUTHWEST 1/4 AND THE
219	NORTH 1/2 OF THE SOUTHWEST 1/4 OF THE NORTHWEST 1/4 OF THE SOUTHWEST
220	1/4 OF SECTION 17, TOWNSHIP 43 SOUTH, RANGE 29 EAST, HENDRY COUNTY,
221	FLORIDA.
222	
223	PARCEL 3
224	THE SOUTH 1/2 OF THE SOUTH 1/2 OF THE SOUTHWEST 1/4 OF THE NORTHWEST 1/4
225	OF SECTION 17, TOWNSHIP 43 SOUTH, RANGE 29 EAST, HENDRY COUNTY, FLORIDA.
226	A/K/A/ LOT 16, W.T. WILLIAMS UNRECORDED SUBDIVISION.
227	
228	PARCEL 4
229	THE EAST 1/2 OF THE NORTHEAST 1/4; EXCEPT THE NORTHEAST 1/4 OF THE
230	NORTHEAST 1/4 OF THE NORTHEAST 1/4; EXCEPT ROAD RIGHT OF WAY, AS
231	DESCRIBED IN OFFICIAL RECORDS BOOK 513, PAGE 313; EXCEPT THE NORTH 7.00
232	FEET THEREOF AND THE SOUTHEAST 1/4 OF THE SOUTHEAST 1/4 AND THE
233	NORTHEAST 1/4 OF THE SOUTHEAST 1/4; EXCEPT LOTS 1 AND 2, BLOCK 1, BELLE
234	LA CASA SUBDIVISION; EXCEPT LOT 1, BLOCK B, BELLE LA CASA SUBDIVISION,
235	ACCORDING TO THE PLAT THEREOF RECORDED IN PLAT BOOK 2, PAGE 26, ALL
236	LYING IN SECTION 18, TOWNSHIP 43 SOUTH, RANGE 29 EAST, HENDRY COUNTY,
237	FLORIDA.
238	DADCEL 5
239	PARCEL 5 THE SOUTHWEST 1/4 OF THE NORTHWEST 1/4 OF THE NORTHWEST 1/4 AND THE
<ul><li>240</li><li>241</li></ul>	NORTH 3/4 OF THE SOUTHWEST 1/4 OF THE NORTHWEST 1/4; EXCEPT THE NORTH
	,
242	60 FEET OF THE EAST 30 FEET THEREOF; AND THE SOUTH 1/2 OF THE SOUTH 1/2 OF THE SOUTHEAST 1/4 OF THE NORTHWEST 1/4; AND THE SOUTH 1/2 OF THE
<ul><li>243</li><li>244</li></ul>	SOUTHWEST 1/4 OF THE NORTHWEST 1/4, AND THE SOUTHWEST 1/4; AND THE
245	SOUTHWEST 1/4 OF THE NORTHWEST 1/4 OF THE SOUTHWEST 1/4, AND THE SOUTHWEST 1/4 OF THE SOUTHWEST 1/4; AND THE SOUTHEAST 1/4 OF THE
246	NORTHWEST 1/4 OF THE SOUTHWEST 1/4; AND THE NORTHEAST 1/4 OF THE
247	SOUTHWEST 1/4, ALL LYING IN SECTION 17, TOWNSHIP 43 SOUTH, RANGE 29 EAST,
248	HENDRY COUNTY, FLORIDA.
249	TILNORT COUNTY, LORIDA.
250	PARCEL 6
251	LOTS 1 AND 2, BLOCK 1, BELLE LA CASA SUBDIVISION. ACCORDING TO THE PLAT
252	THEREOF RECORDED IN PLAT BOOK 2, PAGE 26, PUBLIC RECORDS OF HENDRY
253	COUNTY, FLORIDA.

254	EXHIBIT B
255	SCHEDULE OF USES
256	General:
257	Essential Services
258	Water management facilities and features, such as lakes or fountains
259	Temporary construction, sales and administrative offices
260	Model homes (limited to 8)
261	Kiosks
262	Ornamental towers such as clock towers, flagpoles, etc., limited to a
263	height of 30 feet
264	Temporary uses as defined in LDC Section 4-70
265	
266	Residential:
267	Single –family dwellings
268	Two-family dwellings
269	Multi-family dwellings, including condominiums, lofts, apartments
270	Townhouses
271	Community and recreational facilities
272	Accessory uses
273	Manager's office (limit 1)
274	Gatehouse
275	Signs per LDC Chapter 4-81
276	Schools, public
277	
278	Recreational:
279	Food and confectionary kiosks
280	Band shell/stage, gazebo and other similar structures
281	Recreational facilities such as bocce ball, shuffleboard, lawn bowling
282	courts, swimming pools
283	Parking lots and parking structures that service the recreational amenities
284	Community buildings
285	Pumping stations, emergency generators – must be screened from public view
286	Outdoor dining areas
287	Sidewalk sales areas – require Special Exception approval
288	Parks, passive areas, trails, etc.
289	Accessory uses
290	
291	Commercial:
292	Multi-family dwellings, above commercial uses or as stand-alone buildings, not to
293	exceed 6 du/acre
294	Uses allowed in the B-1 zoning district, with or without Special Exception as
295 296	described in the Use Table, LDC Section 4-70.9[5]
296 297	Restaurants— no drive-throughs Personal services
297 298	
290	Museums, art galleries

299	Photographic studios
300	Gyms
301	Supermarkets and pharmacies
302	Communication facilities – require Special Exception approval
303	Clubs, lodges
304	Congregate living facilities
305	Animal sales and services
306	Convenience stores with gas pumps – limited to 8 two-sided pumps
307	Day Care
308	Drinking establishments as per LDC Chapter 3
309	Alcoholic beverage establishments, bars (neighborhood only, limited to max.
310	5,000 gross square feet)
311	Outdoor sales, service or storage areas – only as accessory uses, must be screened
312	from public areas
313	Temporary Uses, as per LDC Section 4-70.9[5]
314	Accessory Uses
315	Outdoor restaurant seating
316	Signs per LDC Chapter 4-81
317	
318	Interim Agricultural:
319	Agricultural uses
320	Horticultural Waste Recycling, limited to fully enclosed incinerator and to be
321	sited on the location shown on Exhibit E
322	

## EXHIBIT C SITE DEVELOPMENT REGULATIONS

324325326

323

Commercial/School Tracts:

Site development regulations must comply with the B-2 zoning district standards set forth in the LDC

328

329330

327

#### Residential:

331

<b>Residential Devel</b>	opment Sta	ndards					
Allowable Use	Max. Min. Bldg. Lot Living Coverage Area (s ft. per unit)	Min. Living	Min. Lot Width (feet)	Minimum Setbacks (feet)			Max. Height
		ft. per		Front	Side	Rear	
Single Family up to 2 Bedrooms	45%	700	60	15	7.5	20	35
Single Family, 3 bedrooms	45%	900	60	15	7.5	20	35
Two-Family, up to 2 Bedrooms	45%	900	70	15	7.5	20	35
Two-Family, max. 3 Bedrooms	45%	1,020	70	15	7.5	20	35
Multi-family Studio*	70%	500	N/A	20	25	20	35
Multi-family, One Bedroom	70%	750	N/A	20	25	20	35
Multi-family, Two Bedroom	70%	900	N/A	20	25	20	35
Multi-Family, Three Bedroom	70%	1,100	N/A	20	25	20	35
Townhouse, Two Bedroom	70%	900	15	20	0/25**	20	35
Accessory Structures	4.1			Same as above	Same as above	5	35

<sup>\*</sup>Living area with kitchenette, minimum of stove and refrigerator, sink in kitchen area, separate full bath, no separate bedroom.

334335336

332

333

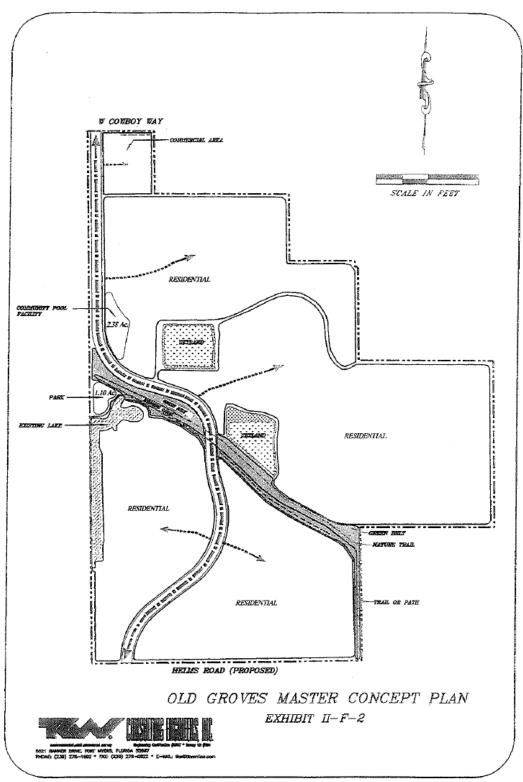
Interim Agricultural:

Minimum 100 foot setback from all property lines for structures and material piles. The fully-enclosed incinerator must be a minimum of 250 feet from all property lines.


338339


<sup>\*\*</sup>Requires a minimum 25-foot setback between structures, 0 feet between attached units.

### **EXHIBIT D - MASTER CONCEPT PLAN**



### EXHIBIT E – INTERIM HORTICULTURAL RECYCLING SITE PLAN





349