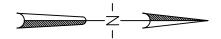
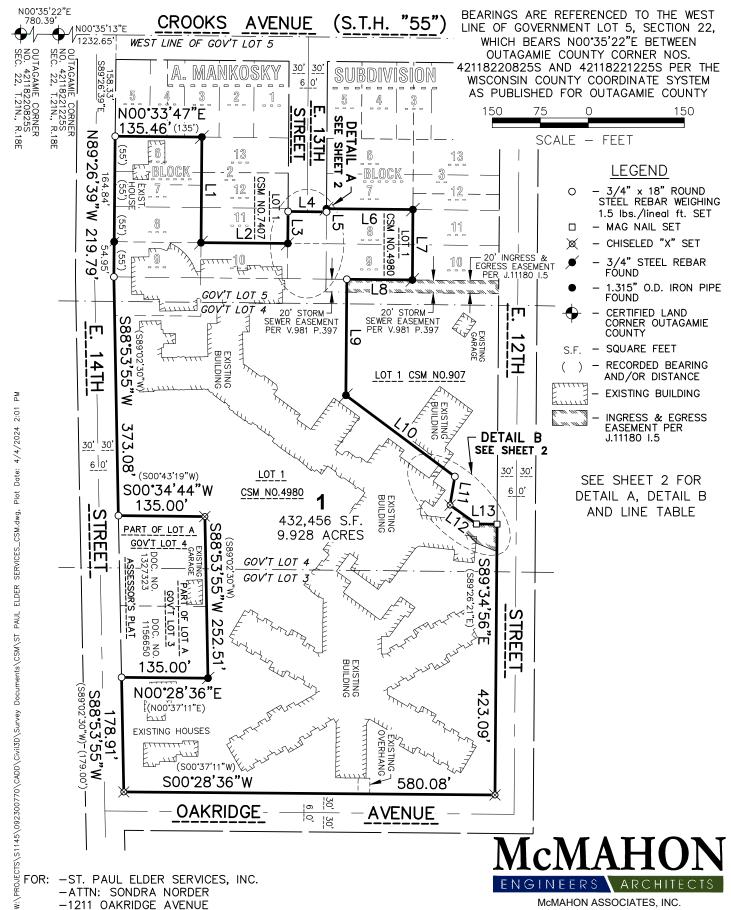
#### CERTIFIED SURVEY MAP SHEET 1 OF 5

ALL OF LOT 1 OF CERTIFIED SURVEY MAP NO. 4980, RECORDED IN VOLUME 28 OF CERTIFIED SURVEY MAPS ON PAGE 4980, AS DOCUMENT NO. 1643684; ALL OF LOTS 6, 7, 8, 9 AND 10, BLOCK 2, A. MANKOSKY SUBDIVISION, RECORDED IN VOLUME 8 OF PLATS ON PAGE 18; ALL OF VACATED EAST 13TH STREET, AS RECORDED IN DOCUMENT NOS. 2062612 AND 2103759; PART OF LOT A, GOVERNMENT LOT 5, ACCORDING TO THE RECORDED ASSESSOR'S PLAT OF THE CITY OF KAUKAUNA; ALL BEING LOCATED IN GOVERNMENT LOTS 3, 4 AND 5 OF SECTION 22, TOWNSHIP 21 NORTH, RANGE 18 EAST, SOUTH SIDE OF THE FOX RIVER, CITY OF KAUKAUNA, OUTAGAMIE COUNTY, WISCONSIN

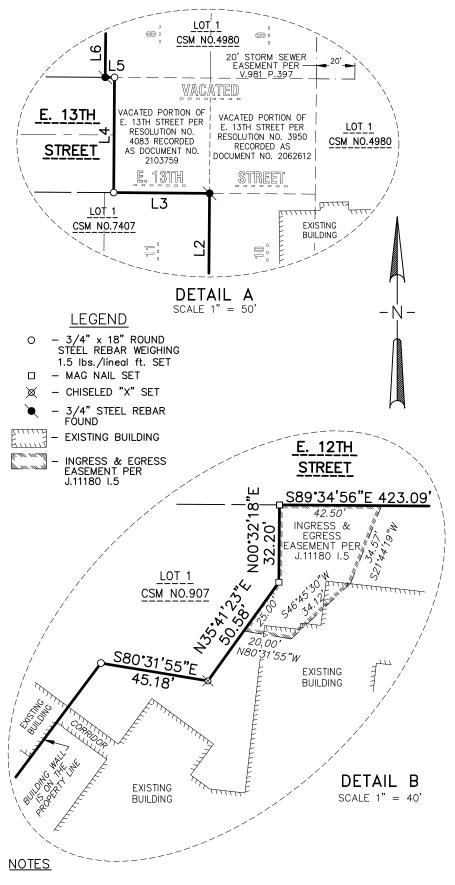




FOR: -ST. PAUL ELDER SERVICES, INC. -ATTN: SONDRA NORDER -1211 OAKRIDGE AVENUE

-KAUKAUNA, WI 54130 DRAFTED BY: AMY M. SEDLAR

McMAHON ASSOCIATES, INC 1445 McMAHON DRIVE NEFNAH WI 54956 Mailing: P.O.BOX 1025 NEENAH, WI 54957-1025 PH 920.751.4200 FX 920.751.4284 MCMGRP.COM ALL OF LOT 1 OF CERTIFIED SURVEY MAP NO. 4980, RECORDED IN VOLUME 28 OF CERTIFIED SURVEY MAPS ON PAGE 4980, AS DOCUMENT NO. 1643684; ALL OF LOTS 6, 7, 8, 9 AND 10, BLOCK 2, A. MANKOSKY SUBDIVISION, RECORDED IN VOLUME 8 OF PLATS ON PAGE 18; ALL OF VACATED EAST 13TH STREET, AS RECORDED IN DOCUMENT NOS. 2062612 AND 2103759; PART OF LOT A, GOVERNMENT LOT 5, ACCORDING TO THE RECORDED ASSESSOR'S PLAT OF THE CITY OF KAUKAUNA; ALL BEING LOCATED IN GOVERNMENT LOTS 3, 4 AND 5 OF SECTION 22, TOWNSHIP 21 NORTH, RANGE 18 EAST, SOUTH SIDE OF THE FOX RIVER, CITY OF KAUKAUNA, OUTAGAMIE COUNTY, WISCONSIN



| LINE TABLE |  |                      |  |
|------------|--|----------------------|--|
| LINE       | DIRECTION  | LENGTH               |  |
| L1         | S89*30'58"E                                      | 164.94'<br>(165')    |  |
| L2         | N00°32'52"E                                      | 135.62'<br>(135')    |  |
| L3         | N89°34'56"W                                      | 49.94'               |  |
| L4         | N00°34'44"E                                      | 60.00'               |  |
| L5         | N89*34'56"W<br>(N89*26'21"W)                     | 4.99'                |  |
| L6         | N00°34'44"E<br>(N00°43'19"E)                     | 135.00'              |  |
| L7         | S89°34'56"E<br>(S89°26'21"E)                     | 109.91'<br>(110.00') |  |
| L8         | S00°38'04"W<br>(S00°43'19"W)<br>(S00°39'30"W)    | 102.46'              |  |
| L9         | S89°34'56"E<br>(S89°26'21"E)<br>(S89°33'30"E)    | 181.33'              |  |
| L10        | N36°44'55"E<br>(N36°53'30"E)<br>(N36°46'21"E)    | 212.35'              |  |
| L11        | \$80°31'55"E<br>(\$80°23'20"E)<br>(\$80°30'29"E) | 45.18'               |  |
| L12        | N35°41'23"E<br>(N35°49'58"E)<br>(N35°42'49"E)    | 50.58'               |  |
| L13        | N00°32'18"E<br>(N00°40'53"E)<br>(N00°33'44"E)    | 32.20'               |  |

- -THIS CSM IS ALL OF TAX PARCEL NUMBERS 324043200, 324034300, 324034100, 324034000 AND 324034400
- -THE PROPERTY OWNER OF RECORD IS ST. PAUL ELDER SERVICES, INC., F/K/A ST. PAUL HOME, INC.
- -THIS PROPERTY IS CONTAINED WHOLLY WITHIN LANDS DESCRIBED IN DOCUMENT NOS. 939131, 1019824, 1223016, 1475309, 1698250, 2012052, 2012413, 2062612, 2103759 AND 2177700.

## CERTIFIED SURVEY MAP

SHEET 3 OF 5

ALL OF LOT 1 OF CERTIFIED SURVEY MAP NO. 4980, RECORDED IN VOLUME 28 OF CERTIFIED SURVEY MAPS ON PAGE 4980, AS DOCUMENT NO. 1643684; ALL OF LOTS 6, 7, 8, 9 AND 10, BLOCK 2, A. MANKOSKY SUBDIVISION, RECORDED IN VOLUME 8 OF PLATS ON PAGE 18; ALL OF VACATED EAST 13TH STREET, AS RECORDED IN DOCUMENT NOS. 2062612 AND 2103759; PART OF LOT A, GOVERNMENT LOT 5, ACCORDING TO THE RECORDED ASSESSOR'S PLAT OF THE CITY OF KAUKAUNA; ALL BEING LOCATED IN GOVERNMENT LOTS 3, 4 AND 5 OF SECTION 22, TOWNSHIP 21 NORTH, RANGE 18 EAST, SOUTH SIDE OF THE FOX RIVER, CITY OF KAUKAUNA, OUTAGAMIE COUNTY, WISCONSIN

### **SURVEYOR'S CERTIFICATE:**

I, Douglas E. Woelz, Wisconsin Professional Land Surveyor S-2327, certify that I have surveyed, combined and mapped all of Lot 1 of Certified Survey Map No. 4980, recorded in Volume 28 of Certified Survey Maps on Page 4980, as Document No. 1643684; all of Lots 6, 7, 8, 9 and 10, Block 2, A. Mankosky Subdivision, recorded in Volume 8 of Plats on Page 18; all of vacated East 13th Street, as recorded in Document Nos. 2062612 and 2103759; part of Lot A, Government Lot 5, according to the recorded Assessor's Plat of the City of Kaukauna; all being located in Government Lots 3, 4 and 5 of Section 22, Township 21 North, Range 18 East, South side of the Fox River, City of Kaukauna, Outagamie County, Wisconsin containing 432,456 square feet (9.928 acres) of land more or less and described as follows:

Commencing at Outagamie Corner No. 42118220825S on the West line of said Government Lot 5; Thence N00°35'22"E, 780.39 feet along said West line to Outagamie Corner No. 42118221225S; Thence N00°35'13"E, 1232.65 feet along said West line to the Westerly extension of the North right—of—way line of E. 14th Street; Thence S89°26'39"E, 158.33 feet along said Westerly extension and the North right—of—way line of E. 14th Street to the Southwest corner of said Lot 6, Block 2 of A. Mankosky Subdivision and the Point of Beginning; Thence N00°33'47"E, 135.46 feet (recorded as 135 feet) along the West line of said Lot 6 to the Northwest corner thereof; Thence S89°30'58"E, 164.94 feet (recorded as 165 feet) along the North lines of Lots 6, 7 and 8 of said Block 2 of A. Mankosky Subdivision to the Northeast corner of said Lot 8; Thence N00°32'52"E, 135.62 feet (recorded as 135 feet) along the West line of Lot 10 of said Block 2 of A. Mankosky Subdivision to the Northwest corner thereof and the South line of Vacated E. 13th Street as recorded in Document No. 2103759; Thence N89°34′56"W, 49.94 feet along said South line to the Southwest corner thereof; Thence N00°34'44"E, 60.00 feet along the West line of Vacated E. 13th Street of said Document No. 2103759 to the North right-of-way line of E. 13th Street; Thence N89°34'56"W (recorded as N89°26'21"W), 4.99 feet along said North right—of—way line to the most Westerly line of Lot 1 of Certified Survey Map No. 4980; Thence N00°34'44"E (recorded as N00°43'19"E), 135.00 feet along said West line to a corner of said Lot 1; Thence S89°34'56"E, 109.91 feet (recorded as S89°26'21"E, 110.00 feet) along a North line of said Lot 1 to the West line of Lot 1 of Certified Survey Map No. 907, recorded in Volume 5 of Certified Survey Maps on Page 907, as Document No. 1003710; Thence S00°38'04"W (recorded as S00°43'19"W and S00°39'30"W), 102.46 feet along the West line of said Lot 1 of Certified Survey Map No. 907 to the Southwest corner thereof; Thence S89°34'56"E (recorded as S89°26'21"E and S89°33′30″E), 181.33 feet along the South line of said Lot 1; Thence the following four courses are along the Easterly line of said Lot 1; Thence N36°44′55″E (recorded as N36°53′30″E and N36°46′21″E), 212.35 feet; Thence S80°31′55″E (recorded as S80°23′20″E and S80°30′29″E), 45.18 feet; Thence N35°41'23"E (recorded as N35°49'58"E and N35°42'49"E), 50.58 feet; Thence N00°32'18"E (recorded as N00°40′53″E and N00°33′44″E), 32.20 feet to the South right—of—way line of E. 12th Street and the end of the said four courses; Thence S89°34′56″E (recorded as S89°26′21″E), 423.09 feet along said South right-of-way line to the West right-of-way line of Oakridge Avenue; Thence S00°28'36"W (recorded as S00°37'11"W), 580.08 feet along said West right—of—way line to the North right—of—way line of E. 14th Street; Thence S88°53'55"W, 178.91 feet (recorded as S89°02'30"W, 179.00 feet) along said North right—of—way line to the Southeast corner of Lands described in Document No 1156650; Thence N00°28'36"E (recorded as N00°37'11"E), 135.00 feet along the East line of said Lands to the Northeast corner thereof; Thence S88°53'55"W (recorded as S89°02'30"W), 252.51 feet along the North line of said Lands and the North line of Lands described in Document No. 1327323 to the Northwest corner thereof; Thence S00°34'44"W (recorded as S00°43'19"W), 135.00 feet along the West line of said Lands to the North right-of-way line of E. 14th Street; Thence S88°53'55"W (recorded as S89°02'30"W), 373.08 feet along said North right-of-way line to the Southeast corner of Lot 9, Block 2 of A. Mankosky Subdivision; Thence N89°26'39"W, 219.79 feet along said North right-of-way line to the Southwest corner of Lot 6, Block 2 of A. Mankosky Subdivision and the Point of Beginning.

That I have made this survey by the direction of the Owners of said Land.

I further certify that this map is a correct representation of all exterior boundary lines of the land surveyed and the combination of that land, and that I have complied with section 236.34 of the Wisconsin Statues and the City of Kaukauna Subdivision Ordinance in surveying, combining and mapping the same.

| Dated this day of | , 20 |
|-------------------|------|
|-------------------|------|

# CERTIFIED SURVEY MAP

SHEET 4 OF 5

ALL OF LOT 1 OF CERTIFIED SURVEY MAP NO. 4980, RECORDED IN VOLUME 28 OF CERTIFIED SURVEY MAPS ON PAGE 4980, AS DOCUMENT NO. 1643684; ALL OF LOTS 6, 7, 8, 9 AND 10, BLOCK 2, A. MANKOSKY SUBDIVISION, RECORDED IN VOLUME 8 OF PLATS ON PAGE 18; ALL OF VACATED EAST 13TH STREET, AS RECORDED IN DOCUMENT NOS. 2062612 AND 2103759; PART OF LOT A, GOVERNMENT LOT 5, ACCORDING TO THE RECORDED ASSESSOR'S PLAT OF THE CITY OF KAUKAUNA; ALL BEING LOCATED IN GOVERNMENT LOTS 3, 4 AND 5 OF SECTION 22, TOWNSHIP 21 NORTH, RANGE 18 EAST, SOUTH SIDE OF THE FOX RIVER, CITY OF KAUKAUNA, OUTAGAMIE COUNTY, WISCONSIN

CITY OF KAUKAUNA COMMON COUNCIL APPROVAL:

| Resolved by the Common Council of the City of Kaukauna, this Certified Survey I<br>approved as surveyed and mapped.  | Map is hereby  |
|--|--|
| Anthony J. Penterman, Mayor Date   |  |
| STATE OF WISCONSIN<br>)ss<br>COUNTY OF OUTAGAMIE   |  |
| I, Sally Kenney, being the duly elected, qualified and acting clerk of the City of Rounty, do hereby certify that the Common Council of the City of Kaukauna pas Number on, authorizing me to issue a ce of this Certified Survey Map, upon satisfaction of certain conditions, and I do he conditions were satisfied and the APPROVAL WAS GRANTED ON THE day, 2024. | assed Resolution certificate of approval nereby certify that all |
| Dated  |  |
| <u>CERTIFICATE OF CITY TREASURER</u><br>I, being the duly elected, qualified and acting City Treasurer, do hereby certify th<br>with the records in my office there are no unpaid taxes or unpaid special asses:<br>affecting any of the lands included in this Certified  | essments as of   |
| City Treasurer, William Van Rossum Date  |  |
| CERTIFICATE OF COUNTY TREASURER  I, being the duly elected, qualified and acting County Treasurer, do hereby certify my office show no unredeemed tax sales and no unpaid taxes or unpaid special affecting any of the lands included in this Certified  | al assessments as of   |
| County Treasurer. Rochelle Oskey Date  |  |

# CERTIFIED SURVEY MAP

SHEET 5 OF 5

ALL OF LOT 1 OF CERTIFIED SURVEY MAP NO. 4980, RECORDED IN VOLUME 28 OF CERTIFIED SURVEY MAPS ON PAGE 4980, AS DOCUMENT NO. 1643684; ALL OF LOTS 6, 7, 8, 9 AND 10, BLOCK 2, A. MANKOSKY SUBDIVISION, RECORDED IN VOLUME 8 OF PLATS ON PAGE 18; ALL OF VACATED EAST 13TH STREET, AS RECORDED IN DOCUMENT NOS. 2062612 AND 2103759; PART OF LOT A, GOVERNMENT LOT 5, ACCORDING TO THE RECORDED ASSESSOR'S PLAT OF THE CITY OF KAUKAUNA; ALL BEING LOCATED IN GOVERNMENT LOTS 3, 4 AND 5 OF SECTION 22, TOWNSHIP 21 NORTH, RANGE 18 EAST, SOUTH SIDE OF THE FOX RIVER, CITY OF KAUKAUNA, OUTAGAMIE COUNTY, WISCONSIN

#### OWNER'S CERTIFICATE

St. Paul Elder Services, Inc. (f.k.a. St. Paul Home, Inc.), as owner, we hereby certify that we caused the land described on this Certified Survey Map to be surveyed, combined and mapped as represented on this Certified Survey Map. We also certify that this Certified Survey Map is required by s.236.10 or s.236.12 of the Wisconsin Statues to be submitted to the following for approval or objection: City of Kaukauna

| WITNESS the hand and seal of said owners this<br>Presence of:  | day of, 20 In the    |
|--|----------------------|
| <br>Signature  | Signature            |
| Print Name and Title   | Print Name and Title |
| State of)<br>)SS<br>County)  |                      |
| Personally came before me this day of, 20, the above named person to me known to be the person(s) who executed the foregoing instrument and acknowledged the same. | 4                    |
| Notary Public County,  |                      |
| State of   |                      |
| My Commission Expires:   |                      |