

Town of Johnstown

VISTA COMMONS ZONING

Change of Zone

Town Council November 20, 2023

LOCATION & BACKGROUND

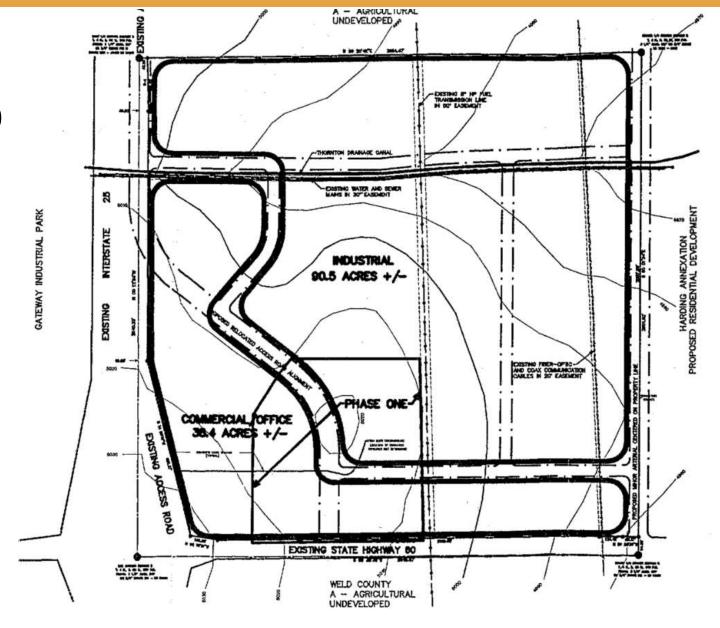
- Acreage: 147.4
- Current Zone: PUD-MU(Commercial & Industrial)
- Annexed 2000 as Pratt Technology Campus
- Proposed: MU-RC (Regional Commercial) and R-3
- Comp Plan: High Density/ Intensity Area (SW) to Medium Density/Intensity Area (NE)





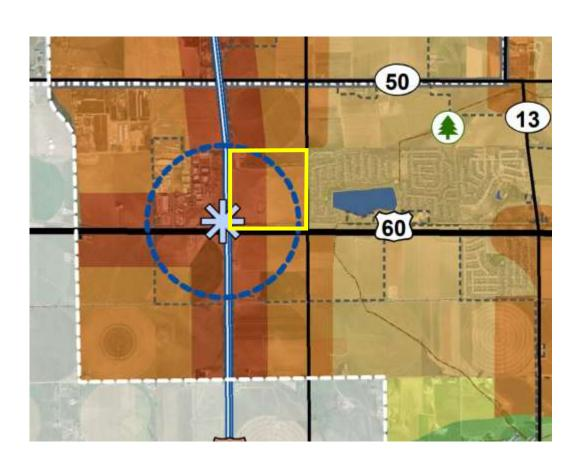
PRATT TECHNOLOGY CAMPUS - ODP

- Original Zoning Map from 2000
- Various Preliminary
 Development Plans proposed
 but no changes to zoning
- Major change from Industrial to Residential
- Minor change in outline of internal collector roads

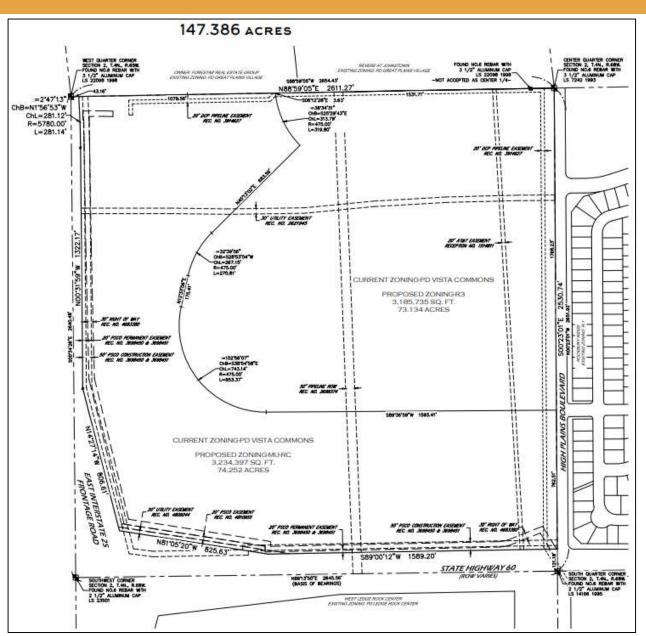




VISTA COMMONS REZONE PLAT







PROJECT SUMMARY & ANALYSIS

- ROW Dedication and Traffic Impact Study will come with future subdivision and development.
- Change of Zone aligns with 2021 Comprehensive Plan of Medium to High Density/Intensity uses and offset zoning and development
- Change of Zone allows Town staff and Applicant to work off updated
 2023 TOJ Land Use Development Code.
- Staff recommends approval.
- Planning and Zoning Commission Recommendation for Approval.

