SERVICE PLAN FOR

WELTY RIDGE METROPOLITAN DISTRICT NO. 1

(AMENDED AND RESTATED SERVICE PLAN FOR HIGH PLAINS METROPOLITAN DISTRICT NO. 3)

TOWN OF JOHNSTOWN, COLORADO

Prepared

by

LAW OFFICE OF MICHAEL E. DAVIS, LLC 1151 Eagle Drive, Suite 366 Loveland, Colorado 80537

[Approval DATE]

TABLE OF CONTENTS

INT	KODUC	<u> </u>	1
A.	Intent	t and Purpose	1
B.	Need	for the District	1
C.	Town	's Objective	2
<u>DEI</u>	FINITIO	<u> </u>	2
BOU	J NDAR I	<u>IES</u>	6
VAI	LUATIO	D LAND USE/POPULATION PROJECTIONS/ASSESSED ON	
DES		ION OF PROPOSED POWERS, IMPROVEMENTS AND SERV	
A.	Powe	rs of the District and Service Plan Amendment	7
	<u>1.</u>	Operations and Maintenance Limitation	7
	<u>2.</u>	Trails and Amenities	7
	<u>3.</u>	Fire Protection, Ambulance and Emergency Services Limitation	7
	<u>4.</u>	Television Relay and Translation Limitation	8
	<u>5.</u>	Telecommunication Facilities	8
	<u>6.</u>	Construction Standards Limitation	8
	<u>7.</u>	Zoning and Land Use Requirements; Sales and Use Tax	8
	<u>8.</u>	Growth Limitations	8
	<u>9.</u>	Conveyance	8
	<u>10.</u>	Privately Placed Debt Limitation	9
	<u>11.</u>	Inclusion Limitation	9
	<u>12.</u>	Overlap Limitation.	10
	<u>13.</u>	Debt Limitation	10
	14.	Maximum Debt Authorization	10

		<u>15.</u>	Recurring Fee Limitation	10	
		<u>16.</u>	Monies from Other Governmental Sources	10	
		<u>17.</u>	Consolidation Limitation	10	
		<u>18.</u>	Public Improvement Fee Limitation	10	
		<u>19.</u>	Bankruptcy Limitation	11	
		<u>20.</u>	Water Rights/Resources Limitation	11	
		<u>21.</u>	Eminent Domain Limitation	11	
		<u>22.</u>	Covenant Enforcement and Design Review Services	12	
		<u>23.</u>	Special Improvement Districts	12	
		<u>24.</u>	Reimbursement Agreement with Adjacent Landowners	12	
		<u>25.</u>	Land Purchase Limitation	12	
		<u>26.</u>	Developer Reimbursement of Public Improvement Related Costs	12	
		<u>27.</u>	Developer Reimbursement of Administration, Operations and Mainter Related Costs		
		<u>28.</u>	Board Meetings and Website Limitations	13	
		<u>29.</u>	Financial Review	13	
	B.	Servi	ce Plan Amendment Requirement	14	
	C.	Capital Plan		14	
VI.	FINA	NCIA	<u>L PLAN</u>	14	
	A.	General		14	
	B.		mum Voted Interest Rate, Maximum Underwriting Discount, Maxiest Rate on Developer Debt.		
	C.	Mill Levies1			
	D.	<u>Developer Debt Mill Levy Imposition Term</u>			
	E.	Debt Instrument Disclosure Requirement			

	F.	Publicly-Marketed Debt	17		
	G.	Security for Debt	17		
	H.	District Operating Costs	17		
VII.	ANN	UAL REPORT AND CALLS FOR NOMINATIONS	18		
VIII.	DISS	SOLUTION	19		
IX.	INTERGOVERNMENTAL AGREEMENTS20				
Χ.	NON	-COMPLIANCE WITH SERVICE PLAN	20		
XI.	MIS	CELLANEOUS	20		
	A.	Headings	20		
	B.	Town Consent	20		
	C.	Town Expenses	20		
XII.	CON	ICLUSION	21		

LIST OF EXHIBITS

EXHIBIT A-1 Legal Description – Initial District Boundaries

EXHIBIT A-2 Legal Description – Inclusion Area Boundaries

EXHIBIT B Johnstown Vicinity Map

EXHIBIT C-1 Initial District Boundary Map

EXHIBIT C-2 Inclusion Area Boundary Map

EXHIBIT C-3 Proofs of Ownership and Consents of Owners

EXHIBIT D Intergovernmental Agreement between the District and Johnstown

EXHIBIT E Capital Plan

EXHIBIT F Financial Plan

EXHIBIT G Form of District Disclosure Notice

EXHIBIT H Indemnification Letters

00239819-2 iV

I. <u>INTRODUCTION</u>

A. <u>Intent and Purpose.</u>

The original service plan for High Plains Metropolitan District No. 3 ("HPMD3") was approved by the Town Council of the Town of Johnstown (the "Town"), County of Weld, State of Colorado on March 17, 2008 (Resolution No. 2008-07C) (the "Original Service Plan"). The Original Service Plan contemplated a multi-district structure and anticipated that HPMD3 would undertake the planning, design, acquisition, construction, installation and financing of the public improvements contemplated therein in a collective effort with High Plains Metropolitan District Nos., 1, 2 and 4. The proponents of HPMD3 proceeded with the organization of the district, conducted a public election in accordance with the Special District Act on May 6, 2008, and obtained an order from the Weld County District Court on May 19, 2008 establishing HPMD3 pursuant to Section 32-1-305, C.R.S. Since the entry of the District Court order, HPMD3 has undertaken the administrative and ministerial activities as required by State law to remain a lawfully existing political subdivision of the State. As of the approval date of this Service Plan, HPMD3 has levied no debt service mill levy, imposed no Fees, constructed no Public Improvements, and incurred no Debt.

During 2021 the service plan for High Plains Metropolitan District No. 2 was amended and restated to describe the "Revere at Johnstown" development project which is separate and distinct from the Project (defined below). In order to accommodate the Project phasing and to ensure the proper planning, design, acquisition, construction, installation and financing of the Public Improvements for the Project, the Board (defined below) has determined it is necessary to amend and restate the Original Service Plan. In addition, to better align with the planned development Project the Board has determined to change the name of the District to "Welty Ridge Metropolitan District No. 1" (the "District"). This Service Plan for Welty Ridge Metropolitan District No. 1 (Amended and Restated Service Plan for High Plains Metropolitan District No. 3) (the "Service Plan") incorporates a revised financing plan and capital project cost estimates to reflect the phased development and financing of the District, as well as a revised Inclusion Area Boundary Map that shows the property that may be included, in whole or in part, within the District's Boundaries. The Inclusion Area Boundary Map does not include any property that is intended to be or will be included in any other metropolitan district. The Original Service Plan for HPMD3 is replaced in its entirety by this Service Plan, as to HPMD3 only.

The Town intends that this Service Plan grant authority to the District to provide for the planning, design, acquisition, construction, installation and financing of Public Improvements for the use and benefit of all anticipated inhabitants and taxpayers of the District. The Town and the District acknowledge that the District is an independent unit of local government, separate and distinct from the Town, and, except as may otherwise be provided for by State or local law, this Service Plan or an intergovernmental agreement with the Town, the District's activities are subject to review by the Town only insofar as the activities may deviate in a material manner from the requirements of the Service Plan.

B. <u>Need for the District.</u>

There are currently no other governmental entities, including the Town, located in the immediate vicinity of the District that consider it desirable, feasible or practical to undertake the planning, design, acquisition, construction, installation and financing of the Public Improvements or the ownership, operation and maintenance of the Public Improvements that are not accepted for ownership, operation and maintenance by the Town or another entity. The District is therefore necessary in order for the Public Improvements to be provided in the most economic manner possible.

C. Town's Objective.

The Town's objective in approving the Service Plan is to authorize the District to provide for the planning, design, acquisition, construction, installation and financing of the Public Improvements from the proceeds of Debt that may be issued by the District and to provide for the ownership, operation and maintenance of any Public Improvement not otherwise accepted for ownership, operation or maintenance by the Town or another entity. Debt is expected to be repaid by an ad valorem property tax no higher than the Maximum Debt Mill Levy and other legally available revenues of the District. Debt issued within these parameters and, as further described in the Financial Plan, is intended to insulate property owners from excessive tax and financial burdens and result in a timely and reasonable repayment. Public Improvements costs that cannot be funded within these parameters are not costs to be paid by the District.

The Town intends to authorize the District to have the ability to plan, design, acquire, construct, install and finance the initial Public Improvements necessary to develop the Project and seeks the timely payment of Debt related to those initial Public Improvements so that the financial burden on End Users is minimized. The District shall be required to obtain authorization of the Town, in the form of an intergovernmental agreement, prior to issuing Debt for redevelopment of an existing Public Improvement.

The Town prefers that all property classified as Residential Property shall be located solely within the boundaries of a residential district and that all property classified as Commercial Property shall be located solely within the boundaries of a commercial district. The distinction facilitates two goals: (1) to have similarly situated properties governed by a Board with common interests, and (2) to apply a lower maximum tax burden on residential owners. The foregoing shall not prohibit a residential district, commercial district or mixed-use district from sharing the costs of Public Improvements in compliance with the provisions of this Service Plan and applicable law, as long as each district is responsible for costs approximately proportionate to the benefit to that district. The District is a residential district, and inclusion of Commercial Property into the District without the prior written approval of the Town Council would constitute a material modification of this Service Plan.

Unless the District has operational responsibilities for any of the Public Improvements or Covenant Enforcement and Design Review Services, the Town intends that the District dissolve upon payment or defeasance of all Debt incurred or upon a court determination that adequate provision has been made for the payment of all Debt and for continuation of any operations.

II. <u>DEFINITIONS</u>

In this Service Plan, the following terms shall have the meanings indicated below, unless the context hereof clearly requires otherwise:

Approved Development Plan: means the Subdivision Development and Improvement Agreement for Town of Johnstown (Welty Ridge Subdivision Filing No. 1) by and between the Town and Platte Land & Water, LLC recorded in the office of the Weld County Clerk & Recorder on December 15, 2021 at reception number 4785367, together with the Welty Ridge Subdivision – Filing No. 1 plat recorded on even date therewith at reception number 4785368, as amended by the Outline Development Plan Amendment 1 – Welty Ridge recorded March 10, 2022 at reception number 4809242, as may be amended or revised by the Town from time to time.

Assessment Rate Adjustment: means, if, on or after January 1, 2023, there are changes in the method of calculating assessed valuation or any constitutionally mandated tax credit, cut or abatement, the Maximum Debt Mill Levy and Maximum Operations and Maintenance Mill Levy may be increased or decreased to reflect such changes, such increases and decreases to be determined by the Board in good faith (such determination to be binding and final) so that to the extent possible, the actual tax revenues generated by the applicable mill levy, as adjusted for changes occurring after January 1, 2023, are neither diminished nor enhanced as a result of such changes. For purposes of the foregoing, a change in the ratio of actual valuation to assessed valuation shall be deemed to be a change in the method of calculating assessed valuation.

Board: means the board of directors of the District.

<u>Bond, Bonds or Debt</u>: means bonds, notes, contracts, reimbursement agreements or other multiple fiscal year financial obligations issued by the District or other obligations for the payment of which a District has promised to impose an ad valorem property tax mill levy and/or impose and collect Development Fees.

<u>Bond Counsel Opinion</u>: means the opinion, to be provided by an attorney licensed in Colorado and published in the then current publication of the Bond Buyer Directory of Municipal Bond Attorneys, providing that the Debt that is the subject of the opinion was issued in accordance with the provisions of the Service Plan.

<u>Capital Plan</u>: means the Capital Plan described in Section V.C. below which includes: (a) a list of the Public Improvements that may be developed by the District; (b) an engineer's estimate of the cost of the Public Improvements; and (c) a pro forma capital expenditure plan correlating expenditures with development.

<u>Commercial Property</u>: means all property other than residential real property as that term is defined in Article X, Section 3(1)(b) of the Colorado Constitution.

<u>Cost Verification Report</u>: means a report provided by an engineer or accountant as required pursuant to Section V.A.30. below.

<u>Covenant Enforcement and Design Review Services</u>: means those covenant enforcement and design review services authorized in the Special District Act.

<u>Debt</u>: See Bond, Bonds or Debt.

<u>Developer</u>: means the owner or owners of the property within the Service Area, any affiliates of such owner or owners and their successors and assigns other than End Users. As of the date of this Service Plan, the Developer is Platte Land & Water, LLC.

<u>Developer Debt</u>: means bonds, notes, contracts, reimbursement agreements or other multiple fiscal year financial obligations issued by the District to the Developer within the District for reimbursement of sums advanced or paid for funding of Public Improvements and/or operation and maintenances expenses. Developer Debt shall be subordinate to other Debt of the District.

<u>Developer Debt Mill Levy Imposition Term</u>: means the Developer Debt Mill Levy Imposition Term set forth in Section VI.D.1. below.

<u>Development Fee</u>: means a one-time development or system development fee that may be imposed by the District on a per unit (residential) or per square foot (non-residential) basis at or prior to the issuance of the initial building permit for the unit or structure to assist with the planning and development of the Public Improvements or the repayment of Debt.

<u>District</u>: means Welty Ridge Metropolitan District No. 1 (formerly known as High Plains Metropolitan District No. 3).

<u>End User</u>: means any owner, tenant or occupant of any taxable Residential Property within the District after such property has been vertically developed, other than a real estate or construction company that developed the property. By way of illustration, an individual homeowner or renter is an End User. The Developer and any business entity that constructs homes or commercial structures is not an End User.

External Financial Advisor: means a consultant who is (i) a municipal advisor, as defined in Section 15b of the federal "Securities Exchange Act of 1934", that is registered with the Securities and Exchange Commission under Section 15b of the Federal "Securities Exchange Act of 1934"; and (ii) is not an officer or employee of the Developer or the District.

<u>External Financial Advisor Certification</u>: means the certification required to be provided pursuant to Section V.A.13. below.

<u>Financial Plan</u>: means the Financial Plan described in Section VI below, which describes (i) how the Public Improvements are to be financed; (ii) how Debt may be incurred; and (iii) the estimated operating and debt service revenue derived from property taxes.

<u>Inclusion Area Boundaries</u>: means the boundaries of the area described in the Inclusion Area Boundary Map.

<u>Inclusion Area Boundary Map</u>: means the map attached hereto as **Exhibit C-2**, describing the property proposed for inclusion within one, but not any more than one, of the boundaries of the District.

<u>Initial District Boundaries</u>: means the boundaries of the area described in the Initial District Boundary Map for each District.

<u>Initial District Boundary Map</u>: means the map attached hereto as **Exhibit C-1**, describing the District's initial boundaries.

<u>Maximum Debt Authorization</u>: means the total Debt the District is permitted to incur as set forth in Section V.A.17. below.

<u>Maximum Debt Mill Levy</u>: means the maximum mill levy the District is permitted to impose for payment of Debt as set forth in Section VI.C below.

<u>Maximum Operations and Maintenance Mill Levy</u>: means the maximum mill levy the District is permitted to impose for payment of Operation and Maintenance Expenses, as set forth in Section VI.C below

<u>Maximum Debt Mill Levy Imposition Term</u>: means the maximum term for imposition of a mill levy on Residential Property for repayment of Debt, as set forth in Section VI.E. below.

<u>Operations and Maintenance Mill Levy</u>: means the mill levy the District is permitted to impose for payment of administrative, operations and maintenance expenses as set forth in Section VI.C. below.

<u>Privately Placed Debt</u>: means Debt that is issued by the placement of the Debt directly with the Debt purchaser and without the use of an underwriter as a purchaser and reseller of the Debt, and includes, but is not limited to, Developer Debt and bank loans.

<u>Project</u>: means the development or property commonly referred to as the Welty Ridge residential development.

<u>Public Improvements</u>: means a part or all of the improvements authorized to be planned, designed, acquired, constructed, installed and financed as listed on the Capital Plan, attached as **Exhibit E**, and generally described in the Special District Act, or as set forth in the Approved Development Plan or intergovernmental agreement with the Town, to serve the anticipated inhabitants and taxpayers of the Service Area, except as specifically limited in Section V below, and as approved by the Board from time to time.

<u>Publicly Marketed Debt</u>: means Debt that is offered for sale to the public by the District with the use of an underwriter as a purchaser and reseller of the Debt.

<u>Recurring Fee(s)</u>: means any recurring fee, rate, toll, penalty or charge imposed by the District for administrative or operations and maintenance costs related to services, programs or facilities provided by the District as limited by the provisions of Section V.A.18. below, but in no event to be used for payment of Debt.

<u>Refunding Bonds or Refunding Debt</u>: means Debt issued for purposes of refunding any Bond or Debt.

<u>Residential Property</u>: means "residential real property" as that term is defined in Article X, Section 3(1)(b) of the Colorado Constitution.

<u>Service Area</u>: means the property within the Initial District Boundary Map and Inclusion Area Boundary Map.

<u>Service Plan</u>: means this service plan for the District approved by the Town Council.

<u>Service Plan Amendment</u>: means an amendment to the Service Plan approved by the Town Council in accordance with the Town's ordinance and the applicable State law.

<u>Special District Act</u>: means Sections 32-1-101, et seq., of the Colorado Revised Statutes, as amended from time to time.

State: means the State of Colorado.

<u>Taxable Property</u>: means real or personal property within the Service Area subject to ad valorem property taxes imposed by the District.

Town: means the Town of Johnstown, Colorado.

Town Code: means the Johnstown Municipal Code.

Town Council: means the Town Council of the Town of Johnstown, Colorado.

<u>Transfer Fee</u>: means a fee assessed upon each sale of real property within the District.

III. BOUNDARIES

The area of the Initial District Boundaries includes approximately one (1) acre and the total area proposed to be included in the Inclusion Area Boundaries is approximately Fifty-Two (52) acres. A legal description of the Initial District Boundaries is attached hereto as **Exhibit A-1** and the Inclusion Area Boundaries is attached hereto as **Exhibit A-2**. A vicinity map is attached hereto as **Exhibit B**. A map of the Initial District Boundaries is attached hereto as **Exhibit C-1**, and a map of the Inclusion Area Boundaries is attached hereto as **Exhibit C-2**. Proofs of Ownership and consents of the owners to organization of the District for all properties within the Initial District Boundaries and Inclusion Area Boundaries are attached hereto as **Exhibit C-3**. The District's boundaries may change from time to time as the District undergoes inclusions and exclusions pursuant to the Special District Act, subject to the limitations set forth in Section V below and as authorized by the Town.

IV. PROPOSED LAND USE / POPULATION PROJECTIONS / ASSESSED VALUATION

The Service Area consists of approximately Fifty-Three (53) acres of residential land. The estimated assessed valuation of the Service Area is \$12,000 for purposes of this Service Plan and, at build out, is expected to be sufficient to reasonably discharge the Debt under the Financial Plan.

The population of the District at build-out is estimated to be approximately Nine Hundred Fifty (950) people.

The Town's approval of this Service Plan does not imply approval of the development of a specific area within the District, nor does it imply approval of the 442 residential units that may be identified in this Service Plan.

V. DESCRIPTION OF PROPOSED POWERS, IMPROVEMENTS AND SERVICES

A. Powers of the District and Service Plan Amendment.

The District shall have the power and authority to provide the Public Improvements and operation and maintenance of the Public Improvements within and without the boundaries of the District as such power and authority is described in the Special District Act and in other applicable statutes, common law and the Constitution, subject to the limitations set forth herein.

- 1. Operations and Maintenance Limitation. The purpose of the District is to provide for the planning, design, acquisition, construction, installation and financing of the Public Improvements for the use and benefit of all anticipated inhabitants and taxpayers of the District. The District shall only operate and maintain those Public Improvements that are not accepted for ownership, operations and maintenance by the Town or other appropriate entity in a manner consistent with the Approved Development Plan and other rules and regulations of the Town and the Town Code.
- 2. <u>Trails and Amenities</u>. The District may own, operate and maintain trails and related amenities within the District. All parks and trails shall be open to the general public, including Town residents who do not reside in the District, free of charge. Any fee imposed by the District for access to recreation improvements owned by the District, other than parks and trails, shall not result in Town residents who reside outside the District paying a user fee that is greater than, or otherwise disproportionate to, amounts paid by residents of the District and shall not result in the District's residents subsidizing the use by non-District's residents. The District shall be entitled to impose a reasonable administrative fee to cover additional expenses associated with use of District recreational improvements, other than parks and trails, by Town residents who do not reside in the District to ensure that such use is not subsidized by the District's residents.
- 3. Fire Protection, Ambulance and Emergency Services Limitation. The District shall not be authorized to plan for, design, acquire, construct, install, relocate, redevelop, finance, operate or maintain fire protection facilities or services, unless such facilities and services are provided pursuant to an intergovernmental agreement with the Town. The authority to plan for, design, acquire, construct, install, relocate, redevelop or finance fire hydrants and related improvements installed as part of the water system shall not be limited by this provision. The District shall not be authorized to provide for ambulance or emergency medical services unless the provision of such service is approved by the Town in an intergovernmental agreement.
- 4. <u>Television Relay and Translation Limitation</u>. The District shall not be authorized to plan for, design, acquire, construct, install, relocate, redevelop, finance, operate or maintain television relay and translation facilities and services, other than for the installation of

conduit as a part of a street construction project, unless such facilities and services are provided pursuant to an intergovernmental agreement with the Town.

- 5. <u>Telecommunication Facilities</u>. The District agrees that no telecommunication facilities owned, operated or otherwise allowed by the District shall affect the ability of the Town to expand its public safety telecommunication facilities or impair the Town's existing telecommunication facilities.
- 6. <u>Solid Waste Collection Limitation</u>. The District shall not provide for collection and transportation of solid waste, other than waste generated by the activities of the District, unless such services are provided pursuant to an intergovernmental agreement with the Town.
- 7. <u>Transportation Limitation</u>. The District shall not provide transportation services unless such services are provided pursuant to an intergovernmental agreement with the Town; however, nothing in this subsection shall prohibit the District from providing streets and traffic and safety control services.
- 8. New Powers. If, after the Service Plan is approved, the Colorado General Assembly grants new or broader powers for metropolitan District, to the extent permitted by law, any or all such powers shall be deemed to be a part hereof and available to be exercised by the District only following written approval by the Town, subject to the Town's sole discretion.
- 9. <u>Construction Standards Limitation</u>. The District shall ensure that the Public Improvements are designed and constructed in accordance with the standards and specifications of the Town and of other governmental entities having proper jurisdiction, unless otherwise approved in writing by the Town or such other governmental entities. The District shall obtain the Town's approval of civil engineering plans and applicable permits for construction and installation of Public Improvements prior to performing such work.
- 10. Zoning and Land Use Requirements; Sales and Use Tax. The District shall be subject to all of the Town's zoning, subdivision, building code and other land use requirements. The District shall not exercise any exemption from Town sales or use tax, whether directly or indirectly.
- 11. <u>Growth Limitations</u>. The District acknowledges that the Town shall not be limited in implementing Town Council or voter approved growth limitations, even though such actions may reduce or delay development within the District and the realization of District's revenue.
- 12. <u>Conveyance</u>. The District agrees to convey to the Town, at no expense to the Town and upon written notification from the Town, any real property owned by the District that is necessary, in the Town's sole discretion, for any Town capital improvement projects for streets, transportation, utilities, trails or drainage. The District shall, at no expense to the Town and upon written notification from the Town, transfer to the Town all rights-of-way, fee interests and easements owned by the District that the Town determines are necessary for access to and operation and maintenance of the Public Improvements to be owned, operated and maintained by the Town, consistent with the Approved Development Plan.

13. <u>Privately Placed Debt Limitation</u>. Prior to the issuance of any Privately Placed Debt, including but not limited to any Developer Debt, the District shall obtain the certification of an External Financial Advisor approved by the Town, in form substantially as follows:

We are [I am] an External Financial Advisor within the meaning of the District's Service Plan.

We [I] certify that the interest rate does not exceed the lessor of (i) the interest rate allowed under Section 32-1-1101(7)(b), C.R.S. or (ii) the current market interest rate for the debt based on criteria determined by us [me], including the structure of the debt, the maturities, redemption provisions, the revenue pledged for repayment, and other terms of the debt considering the financial circumstances of the District.

Within ten (10) days subsequent to the issuance of Privately Placed Debt, the District shall provide the Town with copies of the relevant Debt documents, the statement from the registered municipal advisor, and the Bond Counsel Opinion addressed to the District regarding the issuance of the Debt.

- 14. <u>Inclusion Limitation</u>. The District may include all property or a portion of the property within the Inclusion Area Boundaries pursuant to § 32-1-401, C.R.S. and shall provide written notice to the Town of all such inclusions concurrently therewith. The District shall not include within its boundaries any property outside the Inclusion Area Boundaries without the prior written consent of the Town. The District shall only include within its boundaries property that has been annexed to the Town and no portion of any of the District shall ever consist of property not within the Town's corporate boundaries.
- 15. <u>Overlap Limitation</u>. The boundaries of the District shall not overlap unless the aggregate Debt mill levies within the overlapping Districts will not at any time exceed the lesser of the Maximum Debt Mill Levy that applies to either of the overlapping District.
- 16. <u>Debt Limitation</u>. Unless otherwise approved in an intergovernmental agreement with the Town, on or before the effective date of approval by the Town of this Amended and Restated Service Plan the District shall not: (a) issue any Debt; (b) impose a mill levy for the payment of Debt by direct imposition or by transfer of funds from the operating fund to the Debt service funds; or (c) impose and collect any Development Fees.
- 17. <u>Maximum Debt Authorization</u>. The District shall not issue Debt in excess of Twenty Million, Five Hundred Sixty-Eight Thousand, Nine Hundred Dollars (\$20,568,900). Refunded Debt, wherein the initial debt issuance counted toward the Maximum Debt Authorization, and Debt in the form of an intergovernmental agreement between one or more of the District shall not count against the Maximum Debt Authorization set forth herein.
- 18. <u>Recurring Fee Limitation</u>. The District may impose and collect Recurring Fees for administrative, operations or maintenance expenses related to services, programs or facilities provided by the District. Any Recurring Fees for administrative, operations and maintenance expenses not specifically set forth in the Financial Plan, including a subsequent

increase in such Recurring Fees, shall be subject to review and approval by the Town, either administratively or by formal action of Town Council, at the discretion of the Town Manager. If the Town does not respond to a request for the imposition of the Recurring Fee or an increase in such Recurring Fee within forty-five (45) days of receipt of a written request from the District, the Town shall be deemed to have approved the ability of the District to impose or increase the Recurring Fee as described in the request. Any Recurring Fees imposed or increased for operation and maintenance expenses without approval as set forth herein shall constitute a material departure from the Service Plan. The revenue from a Recurring Fee shall not be used to pay for Debt.

- 19. <u>Monies from Other Governmental Sources</u>. The District shall not apply for or accept Conservation Trust Funds, Great Outdoors Colorado Funds or other funds available from or through governmental or non-profit entities for which the Town is eligible to apply, except pursuant to an intergovernmental agreement with the Town. This Section shall not apply to specific ownership taxes which shall be distributed to and a revenue source for the District without any limitation.
- 20. <u>Consolidation Limitation</u>. The District shall not file a request with any Court to consolidate with another Title 32 district without the prior written consent of the Town, unless such consolidation is with one of the other District.
- 21. <u>Public Improvement Fee Limitation</u>. The District shall not collect, receive, spend or pledge to any Debt or use to pay for operations and maintenance services, any fee, assessment, tax or charge which is collected by a retailer in the District on the sale of goods or services by such retailer, including without limitation a lodging or use fee, except pursuant to an intergovernmental agreement with the Town.
- 22. <u>Transfer Fee Limitation</u>. The District shall not be authorized to impose a transfer fee on sale of real property within the District, except pursuant to an intergovernmental agreement with the Town; however, this limitation shall not prevent imposition of a one-time per property Development Fee upon issuance of the initial building permit for the property. No Development Fees shall be assessed for subsequent building permits obtained by End Users, such as for remodeling or addition to an existing structure.
- 23. <u>Bankruptcy Limitation</u>. It is expressly intended that all of the limitations contained in this Service Plan, including, but not limited to, those pertaining to the Maximum Debt Mill Levy and the Recurring Fees, that have been established under the authority of the Town to approve a Service Plan with conditions pursuant to Section 32-1-204.5, C.R.S.:
- (a) Shall not be subject to set-aside for any reason or by any court of competent jurisdiction, absent an amendment to the Service Plan; and
- (b) Are, together with all other requirements of Colorado law, included in the "political or governmental powers" reserved to the State under the U.S. Bankruptcy Code (11 U.S.C.) Section 903, and are also included in the "regulatory or electoral approval necessary under applicable nonbankruptcy law" as required for confirmation of a Chapter 9 Bankruptcy Plan under Bankruptcy Code Section 943(b)(6).

The filing of any bankruptcy petition by the District shall constitute, simultaneously with such filing, a material departure of the express terms of this Service Plan, and thus an express violation of the approval of this Service Plan. The District shall immediately notify the Town and propose an amendment to the Service Plan to address the future of the District.

- 24. <u>Water Rights/Resources Limitation</u>. The District shall not acquire, own, manage, adjudicate or develop water rights or resources except pursuant to an intergovernmental agreement with the Town.
- 25. Eminent Domain Limitation. Absent the prior written approval of the Town, the District shall not exercise its statutory power of eminent domain or dominant eminent domain for the purpose of condemning property outside of the Service Area. Additional approval from the Town shall not be required prior to the District's exercise of its statutory power of eminent domain or dominant eminent domain with respect to property within the Service Area, except that, absent approval of the Town, the District may not exercise its statutory power of eminent domain or dominant eminent domain with respect to property in the Inclusion Area Boundaries until such property is included in the District's boundaries. In no event shall the District exercise its statutory power of dominant eminent domain to condemn property owned by the Town.
- 26. <u>Covenant Enforcement and Design Review Services</u>. The District shall have the power, but not the obligation, to provide Covenant Enforcement and Design Review Services within the District in accordance with the Colorado Revised Statutes as they are amended from time to time. The Town shall not bear any responsibility for Covenant Enforcement and Design Review Services within the boundaries of the District. The Town's architectural control, design review and other zoning, land use, development, design and other controls are separate requirements that must be met in addition to any similar controls or services undertaken by the District.
- 27. <u>Special Improvement Districts</u>. The District shall not be entitled to create a special improvement district pursuant to Section 32-1-1101.7, C.R.S., unless otherwise provided pursuant to an intergovernmental agreement with the Town.
- 28. Reimbursement Agreement with Adjacent Landowners. If the District utilizes reimbursement agreements to obtain reimbursements from adjacent landowners for costs of improvements that benefit the third-party landowners, such agreements shall be in accordance with the Town Code and subject to prior written approval of the Town Council. Any and all resulting reimbursements received for such improvement shall be used to re-pay the cost of the Public Improvement that is the subject of the reimbursement agreement or shall be deposited in the District's debt service fund and used for the purpose of retiring Debt. The District shall maintain an accurate accounting of the funds received and disbursed pursuant to reimbursement agreements.
- 29. <u>Land Purchase Limitation</u>. Proceeds from the sale of Debt and other revenue of the District may not be used to pay the Developer for the acquisition from the Developer of any real property, easements or other interests required to be dedicated for public use by annexation agreements, the Approved Development Plans, the Town Code or other

11

development requirements, unless otherwise provided pursuant to an intergovernmental agreement with the Town. Examples of ineligible reimbursements include, but are not limited to: the acquisition of rights of way, easements, water rights, land for public drainage, parkland, or open space, unless separate consent is given by resolution of the Town Council or approved pursuant to an intergovernmental agreement with the Town.

- 30. Developer Reimbursement of Public Improvement Related Costs. Prior to the reimbursement to the Developer for costs incurred in the organization of the District, or for funds expended on the District's behalf related to the Public Improvements or for the acquisition of any part of the Public Improvements, the District shall receive the following Cost Verification Reports: a) the report of an engineer retained by the District, independent of the Developer and licensed in Colorado, verifying that, in such engineer's professional opinion, the reimbursement for the costs of the Public Improvements that are the subject of the reimbursement or acquisition and the costs of organization of the District, including the construction costs and the soft costs, but excluding the accounting and legal fees, are reasonable and are related to the provision of the Public Improvements or are related to the District's organization; and b) the report of an accountant retained by the District, independent of the Developer and licensed in Colorado, verifying that, in such accountant's professional opinion, the reimbursement for the accounting and legal fees that are the subject of the reimbursement or acquisition, are reasonable and related to the Public Improvements or the District's organization. Upon request, the District shall provide the reports to the Town.
- Maintenance Related Costs. Prior to the reimbursement to the Developer for costs incurred or for funds expended on behalf of the District related to the administration of the District or the operation and maintenance of the Public Improvements, the District shall receive the report of an accountant retained by the District, independent of the Developer and licensed in Colorado, verifying that, in such accountant's professional opinion, the reimbursement of the funds advanced for such administration, operations or maintenance costs, are, in such accountant's opinion, receivable and related to the administration, operations or maintenance of the District or the Public Improvements. Upon request, the District shall provide the report to the Town.
- 32. <u>Board Meetings and Website Limitations</u>. Once an End User owns property in the Service Area, the District's Board meeting(s) shall be conducted within the boundaries of the Town of Johnstown or conducted virtually via internet or telephone platform available for free access by the public. The District shall establish and maintain a public website and shall include the name of the Project or a name that allows property owners and residents of the District to readily locate the District online and shall also include an updated street map for those properties within the Service Area that have constructed streets that are open for public use. In addition, each District shall timely post a copy of all of the following documents on its public website: a) each call for nominations, required pursuant to Section 1-13.5-501, C.R.S., b) the transparency notices provided pursuant to Section 32-1-809, C.R.S, c) each recorded declaration of covenants if the District provides Covenant Enforcement and Design Review Services, d) a copy of this Service Plan and all amendments thereto, e) all approved budgets, audits, meeting minutes, Board orders and resolutions, f) any Rules and Regulations adopted by the Board, and g) all meeting agendas and meeting packets; and h) all information required pursuant to Section 32-1-104.5(3), C.R.S

33. <u>Financial Review</u>. The Town shall be permitted to conduct periodic reviews of the financial powers of the District in the Service Plan in the manner and form provided in Section 32-1-1101.5, C.R.S. As provided in the statute, the Town may conduct the first financial review in fifth calendar year after the calendar year in which a special district's ballot issue to incur general obligation indebtedness was approved by its electors. After such fifth calendar year and notwithstanding the provisions of the statute, the Town may conduct the financial review at any time, by providing sixty (60) days written notice to the District, except that the Town may not conduct a financial review within sixty (60) months of the completion of its most recent financial review. The Town's procedures for conducting a financial review under this Paragraph, and the remedies available to the Town as a result of such financial review, shall be identical to those provided for in Section 32-1-1101.5(2), C.R.S. The District shall be responsible for payment of the Town's consultant and legal and administrative costs associated with such review, and the Town may require a deposit of the estimated costs thereof.

B. Service Plan Amendment Requirement.

This Service Plan has been designed with sufficient flexibility to enable the District to provide required services and facilities under evolving circumstances without the need for numerous amendments. Actions of the District which violate the limitations set forth in this Service Plan shall be deemed to be material modifications to this Service Plan and the Town shall be entitled to all remedies available under State and local law to enjoin such actions of the District, including the remedy of enjoining the issuance of additional authorized but unissued debt, until such material modification is remedied.

C. Capital Plan.

The District shall have authority to provide for the planning, design, acquisition, construction, installation and financing of the Public Improvements within and without the boundaries of the District. A Capital Plan, attached hereto as Exhibit E, includes: (1) a list of the Public Improvements to be developed by the District, supported by an engineering or architectural survey; (2) a good faith estimate of the cost of the Public Improvements; and (3) a pro forma capital expenditure plan correlating expenditures with development. The Public Improvements described in the Capital Plan may be modified in the Approved Development Plan or an intergovernmental agreement with the Town, and may differ from the Capital Plan without constituting a material modification of this Service Plan. To the extent that the Capital Plan sets forth the timing of the construction of the Public Improvements, such timing may also deviate from the Capital Plan without constituting a material modification of this Service Plan. As shown in the Capital Plan, the estimated cost of the Public Improvements is approximately Twenty-Three Million, Seven Hundred Fifty Thousand, Nine Hundred Twenty Dollars (\$23,750,920). Costs of required Public Improvements that cannot be financed by the District within the parameters of this Service Plan and the financial capability of the District is expected to be financed by the Developer of the Project.

VI. <u>FINANCIAL PLAN</u>

A. General.

The District shall be authorized to provide for the planning, design, acquisition, construction, installation and financing of the Public Improvements from its revenues and by and through the proceeds of Debt to be issued by the District. The Financial Plan for the District shall be to issue such Debt as the District is reasonably able to pay from revenues derived from the Maximum Debt Mill Levy and other legally available revenues. The total Debt that the District shall be permitted to issue shall not exceed the Maximum Debt Authorization, Twenty Million, Five Hundred Sixty-Eight Thousand, Nine Hundred Dollars (\$20,568,900), and shall be permitted to be issued on a schedule and in such year or years as the District determines shall meet the needs of the Financial Plan referenced above and phased to serve development as it occurs. This Maximum Debt Authorization allows for issuance of Debt in the amount of up to 115% of the expected Debt shown in the Financial Plan and proforma projections to provide an additional contingency for changes in actual construction, increases in assessed valuation and unforeseen changes and contingencies. All Debt issued by the District may be payable from any and all legally available revenues of the District, as set forth in this Service Plan, including ad valorem property taxes or Development Fees.

The Financial Plan, prepared by Piper Sandler, and attached hereto as **Exhibit F**, sets forth (i) how the Public Improvements are to be financed; (ii) how Debt may be incurred; and (iii) the estimated operating revenue and debt service revenue derived from property taxes for the District. The Maximum Debt Authorization is supported by the Financial Plan.

B. <u>Maximum Voted Interest Rate, Maximum Underwriting Discount, Maximum Interest Rate on Developer Debt.</u>

The interest rate on any Debt is expected to be the market rate at the time the Debt is issued. In the event of a default, the proposed maximum interest rate on any Debt is not to exceed Eighteen percent (18%). The proposed maximum underwriting discount shall be Four Percent (4.0%). Debt, when issued, shall comply with all relevant requirements of this Service Plan, State law and Federal law as then applicable to the issuance of public securities. Failure to observe the requirements established in this paragraph shall constitute a material modification under the Service Plan.

The interest rate on Developer Debt shall not exceed the lesser of the current Bond Buyer 20-Bond GO index plus four percent (4%) or twelve percent (12%). Developer Debt shall be subordinate to other Debt of the District and shall be subject to the Developer Debt Mill Levy Imposition Term provided in Section VI.D below.

C. <u>Mill Levies.</u>

1. <u>Maximum Debt Mill Levy</u>. The Maximum Debt Mill Levy shall be forty (40.000) mills subject to an Assessment Rate Adjustment, if applicable. For the portion of any aggregate Debt which is equal to or less than fifty percent (50%) of the District's assessed valuation, either on the date of issuance or at any time thereafter, the mill levy to be imposed to repay such portion of Debt shall not be subject to the Maximum Debt Mill Levy if a majority of the Board of the District is End Users, and such District Board authorizes such a Maximum Mill Levy "roll-off" through the issuance of Debt or refunding thereof, and, as a result, the mill levy

may be such amount as is necessary to pay the Debt service on such Debt, without limitation of rate.

- 2. <u>Maximum Operations and Maintenance Mill Levy</u>. The maximum Operations and Maintenance Mill Levy shall be a mill levy the District is permitted to impose for payment of the District's administrative, operations and maintenance costs, which shall include, but not be limited to, the funding of operating reserves and sufficient ending fund balances to assure sufficient cash flow to fund expenses as they come due. The maximum Operations and Maintenance Mill Levy of a District shall be ten (10.000) mills subject to an Assessment Rate Adjustment, if applicable and shall at all times not exceed the maximum mill levy necessary to pay those expenses. If a majority of the Board of Directors of a District is End Users, such Board may eliminate the maximum Operations and Maintenance Mill Levy upon written notice and approval of the Town, which shall not be unreasonably withheld.
- 3. <u>Subdistricts and Director Districts</u>. To the extent that a District is composed of or subsequently organized into one or more subdistricts as permitted under Section 32-1-1101, C.R.S., the term "District" as used herein shall be deemed to refer to each District and to each such subdistrict separately, so that each of the subdistricts shall be treated as a separate, independent district for purposes of the application of this definition; provided that the Maximum Debt Authorization shall be an aggregate limit for all of the property within the District regardless of subdistricts. The District shall notify the Town prior to establishing any such subdistricts and shall provide the Town with details regarding the purpose, location, and relationship of the subdistricts. The District shall notify the Town if it establishes director districts pursuant to Sec. 32-1-902.7, C.R.S.

D. <u>Mill Levy Imposition Term.</u>

- 1. <u>Developer Debt Mill Levy Imposition Term.</u> Developer Debt shall expire and be forgiven twenty (20) years after the date of the initial imposition by the District of an ad valorem property tax to pay any Debt, unless otherwise provided pursuant to an intergovernmental agreement with the Town. Refunding Bonds shall not be subject to this Developer Debt Mill Levy Imposition Term so long as such Refunding Bonds are not owned by the Developer or by a party related, directly or indirectly, to the Developer. Developer Debt shall not have any call protection.
- 2. <u>Maximum Debt Mill Levy Imposition Term</u>: In addition to the Developer Debt Mill Levy Imposition Term, the District shall not impose a levy for repayment of any and all Debt (or use the proceeds of any mill levy for repayment of Debt) on any single property developed for residential uses more than forty (40) years from the year of the initial imposition of such mill levy unless a majority of the Board of the District imposing the mill levy are End Users and have voted in favor of a refunding of a part or all of the Debt for a term exceeding the Maximum Debt Mill Levy Imposition Term and such refunding will result in a net present value savings as set forth in Section 11-56-101, C.R.S., et seq.

E. Debt Instrument Disclosure Requirement.

In the text of each Bond and any other instrument representing and constituting Debt, the District shall set forth a statement in substantially the following form:

By acceptance of this instrument, the owner of this Bond agrees and consents to all of the limitations in respect of the payment of the principal of and interest on this Bond contained herein, in the Resolution of the District authorizing the issuance of this Bond and in the Service Plan for creation of the District.

Similar language describing the limitations in respect of the payment of the principal of and interest on Debt set forth in this Service Plan shall be included in any document used for the offering of the Debt for sale to persons, including, but not limited to, the Developer of property within the boundaries of the District.

F. Notice of Debt to Town.

At least fifteen (15) business days prior to the issuance of any Debt, the District shall submit to the Town a copy of the resolution approving the Debt.

Within ten (10) business days subsequent to the issuance of Debt, the District shall provide the following to the Town: (i) the marketing documents that have been published; (ii) the Bond Counsel Opinion addressed to the District regarding the issuance of the Debt; and (iii) a certification of the Board of the District that the Debt is in compliance with the Service Plan (if such certification is not already contained in the resolution approving the Debt).

G. Security for Debt.

The District shall not pledge any revenue or property of the Town as security for the indebtedness set forth in this Service Plan. The Town's approval of this Service Plan shall not be construed as a guarantee by the Town of payment of any of the District's obligations; nor shall anything in the Service Plan be construed so as to create any responsibility or liability on the part of the Town in the event of default by the District in the payment of any such obligation.

H. District Organizational and Operating Costs.

The estimated cost of acquiring land, engineering services, legal services and administrative services, together with the estimated cost of the District's organization and initial operations, are anticipated to be Fifty Thousand Dollars (\$50,000), which will be eligible for reimbursement from Debt proceeds.

In addition to the capital costs of the Public Improvements, the District will require operating funds for administration and to plan and cause the Public Improvements to be constructed and maintained. The first year's operating budget is estimated to be Fifty Thousand Dollars (\$50,000) for all of the District combined, which is anticipated to be derived from operations and maintenance mill levy and other revenues.

VII. ANNUAL REPORT AND CALLS FOR NOMINATIONS

The District shall be responsible for submitting an annual report to the Town no later than August 1st of each year following the year in which the Order and Decree creating the District has been issued (the "report year"). The annual report shall comply with the requirements of § 32-1-207(3)(c), C.R.S., as amended. The annual report shall also include the following items: 1. Description of proposed plan to construct public improvements in the next year; 2. List of construction contracts executed that year, with the names and a principal contact person for each contractor; 3. The name and contact information for each Director, the District Manager /chief administrator, and the District's attorney; 4. The date, place and time of regular Board meetings; 5. Certification from the District Board that the District is in compliance with all provisions of the Service Plan; 6. Copies of any agreements with the Developer in the report year; 7. The total acreage of property within the District; and 8. A list of any outstanding debt and debt payment schedules.

Pursuant to § 1-13.5-501(1.7), C.R.S., the District shall provide public notice of a call for nominations for the election. Unless otherwise waived in writing by the Town Manager, from and after the time that the District has any residential End Users within the District, the District shall include the call for nominations as a prominent part of a newsletter, annual report, billing insert, billing statement, letter, voter information card or other notice of election, or other informational mailing mailed to the eligible electors of the District, in the timeframe required by statute for providing the notice, in addition to complying with any other notice requirements of the Special District Act and the Colorado Local Government Election Code.

VIII. <u>DISSOLUTION</u>

Upon a determination of the Town Council that the purposes for which the District was created have been accomplished, the District agrees to file petitions in the District Court for dissolution, pursuant to the applicable State statutes. Dissolution shall not occur until the District has provided for the payment or discharge of all of its outstanding indebtedness and other financial obligations as required pursuant to State statutes.

IX. <u>INTERGOVERNMENTAL AGREEMENTS</u>

The Intergovernmental Agreement to be entered into between the Town and the District at the District's organizational meeting is attached as **Exhibit D**. The District shall submit the executed Intergovernmental Agreement to the Town within ten (10) days of the District's organizational meeting.

The District shall enter into one or more intergovernmental agreements from time to time to allocate its respective responsibilities for the provision of the Public Improvements. In addition to the requirements of V.D., above, the District shall submit a copy of any such intergovernmental agreement to the Town Manager within ten (10) business days of execution.

The District and the Developer shall also execute indemnification letters in the form attached hereto as **Exhibit H**. The Developer's indemnification letter shall be submitted to the Town as part of this Service Plan. The District shall approve and execute the indemnification letter at its first Board meeting after its organizational election, in the same form as the

indemnification letter set forth as **Exhibit H**, and shall deliver an executed original to the Town within ten (10) days of the District's organizational meeting.

X. <u>NON-COMPLIANCE WITH SERVICE PLAN</u>

In the event it is determined that the District has undertaken any act or omission which violates the Service Plan or constitutes a material departure from the Service Plan, the Town may impose any of the sanctions set forth in the Town Code and pursue any sanctions or remedies available under law, including but not limited to affirmative injunctive relief to require the District to act in accordance with the provisions of this Service Plan. To the extent permitted by law, the District hereby waive the provisions of C.R.S. § 32-1-207(3)(b) with respect to the Town and agree not to rely on such provisions as a bar to the enforcement by the Town of any provisions of this Service Plan.

XI. <u>MISCELLANEOUS</u>

- A. <u>Headings</u>. Paragraph headings and titles contained herein are intended for convenience and reference only and are not intended to define, limit or describe the scope or intent of any provision of this Service Plan.
- B. <u>Town Consent</u>. Unless otherwise provided herein or provided in an intergovernmental agreement with the Town, references in this Service Plan to Town consent or Town approval shall require the consent of Town Council.
- C. <u>Town Expenses</u>. The District shall pay any and all expenses, including but not limited to professional service fees and attorneys' fees, incurred by the Town in enforcing any provision of the Service Plan.
- D. <u>Disclosure Notice</u>. The District's disclosure document required pursuant to Section 32-1-104.8, C.R.S. shall be in substantial conformance with form of such notice set forth in **Exhibit G**. In addition to the statutory notice, the District will use reasonable efforts to assure that all End Users purchasing property within the District Boundaries and Inclusion Area Boundaries receive a written notice regarding existing District mill levies, the Maximum Debt Mill Levy, and a general description of the District's authority to impose and collect fees.

XII. <u>CONCLUSION</u>

It is submitted that this Service Plan for the District, as required by Section 32-1-203(2), C.R.S., establishes that:

- 1. There is sufficient existing and projected need for organized service in the area to be serviced by the District;
- 2. The existing service in the area to be served by the District is inadequate for present and projected needs;

- 3. The District is capable of providing economical and sufficient service to the area within its proposed boundaries;
- 4. The area to be included in the District does have, and will have, the financial ability to discharge the proposed indebtedness on a reasonable basis;
- 5. Adequate service is not, and will not be, available to the area through the Town or county or other existing municipal or quasi-municipal corporations, including existing special District, within a reasonable time and on a comparable basis;
- 6. The facility and service standards of the District is compatible with the facility and service standards of the Town within which the special district is to be located and each municipality which is an interested party under Section 32-1-204(1), C.R.S.;
- 7. The proposal is in substantial compliance with a comprehensive plan adopted pursuant to the Town Code;
- 8. The proposal is in compliance with any duly adopted Town, regional or State long-range water quality management plan for the area; and
 - 9. The creation of the District is in the best interests of the area proposed to be served.

EXHIBIT A-1

SERVICE PLAN FOR WELTY RIDGE METROPOLITAN DISTRICT NO. 1

Legal Description – Initial District Boundaries

A PART OF PLANNING AREA 4 ("PA-4") AS SHOWN IN THE WELTY RIDGE OUTLINE DEVELOPMENT PLAN AMENDMENT 1, RECORDED MARCH 10, 2022 AT RECEPTION NO. 4809242, WELD COUNTY, COLORADO, DESCRIBED AS THE SOUTH 208 FEET OF THE WEST 208 FEET OF SAID PA-4. SAID PARCEL CONTAINS 1 ACRE MORE OR LESS.

EXHIBIT A-2

SERVICE PLAN FOR WELTY RIDGE METROPOLITAN DISTRICT NO. 1

Legal Description – Inclusion Area Boundaries

THE SOUTH HALF OF PA-1 AND ALL OF PA-4, OUTLINE DEVELOPMENT PLAN AMENDMENT 1 – WELTY RIDGE, RECORDED MARCH 10, 2022 AT RECEPTION NUMBER 4809242, WELD COUNTY, COLORADO, SUCH PROPERTY CONTAINING APPROXIMATELY 52 ACRES.

EXHIBIT B

SERVICE PLAN FOR WELTY RIDGE METROPOLITAN DISTRICT NO. 1

Johnstown Vicinity Map

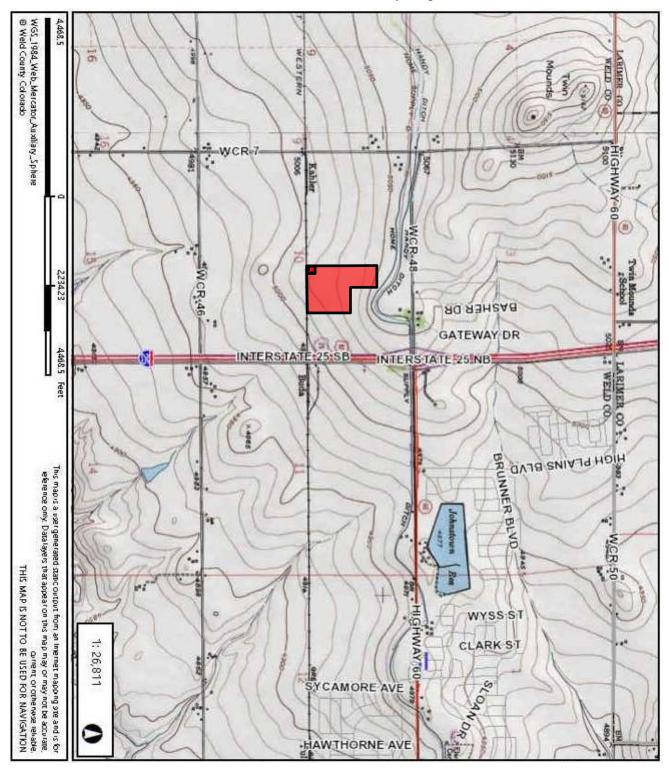


EXHIBIT C-1

SERVICE PLAN FOR WELTY RIDGE METROPOLITAN DISTRICT NO. 1

Initial District Boundary Map

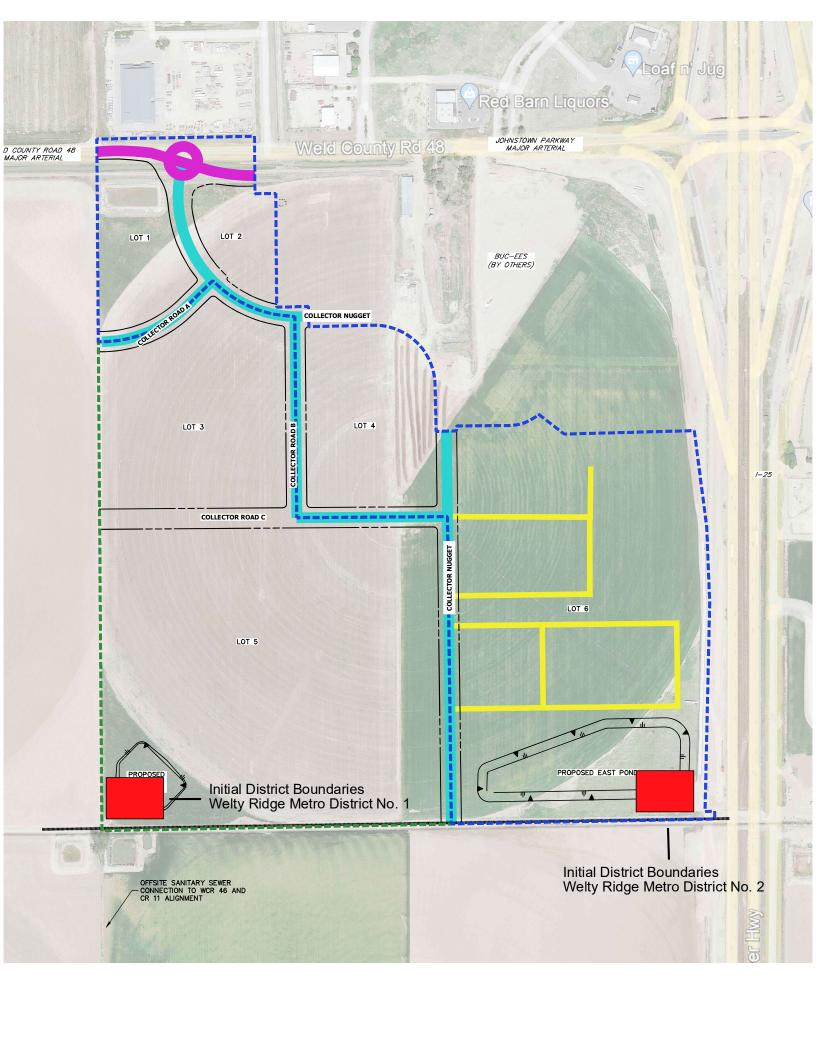


EXHIBIT C-2

SERVICE PLAN FOR WELTY RIDGE METROPOLITAN DISTRICT NO. 1
Inclusion Area Boundary Map

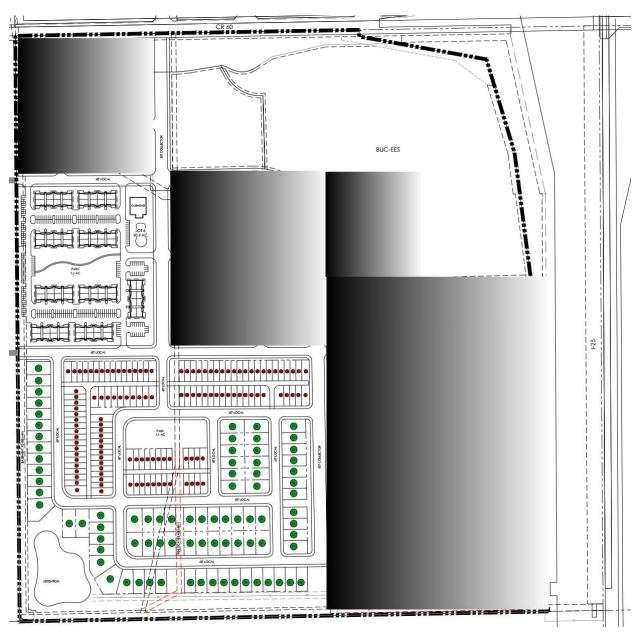


EXHIBIT C-3

SERVICE PLAN FOR WELTY RIDGE METROPOLITAN DISTRICT NO. 1

Proof of Ownership and Consent of Owner

Town Council of the Town of Johnstown 450 South Parish Avenue Johnstown, Colorado 80534

To Whom It May Concern:

The Deed Exhibit attached hereto, is a copy of the deed proving that Platte Land & Water, LLC, a Delaware limited liability company, is the one hundred percent (100%) fee owner of the property described therein (the "Property"). The Property constitutes the territory within the Inclusion Area Boundaries of Welty Ridge Metropolitan District No. 1 (the "District"), as described in the Service Plan for Welty Ridge Metropolitan District No. 1 (Amended and Restated Service Plan for High Plains Metropolitan District No. 3). The purpose of this letter is to advise the Town Council of the Town of Johnstown that Platte Land & Water, LLC consents to the continuing existence of the District and the inclusion of the Property into the District.

	PLATTE LAND & WATER, LLC, a Delaware limited liability company
	By: Timothy Walsh, Manager
STATE OF	
COUNTY OF	
, 2023 by Timothy Walsh, as	ed and sworn to before me this day of of Platte Land &
Water, LLC.	
[SEAL]	Notary Public
My commission expires	<u> </u>

DEED EXHIBIT

4433263 09/24/2018 01:53 PM Total Pages: 6 Rec Fee: \$38.00 Carly Koppes - Clerk and Recorder, Weld County, CO When recorded return to: Holland & Hart LLP 555 17th Street, Suite 3200 Denver, CO 80202 Attn: Christopher L. Thorne, Esq. SPECIAL WARRANTY DEED [Statutory Form - C.R.S. § 38-30-115] I-25 and 144 Partners, LTD, a Texas limited partnership ("Grantor"), whose street address is 5953 Dallas Parkway, Suite 200-A, Plano, TX 75093, for Ten and 00/100 Dollars (\$10.00) and other good and valuable consideration, the receipt and sufficiency of which are hereby acknowledged, hereby sells and conveys to Platte Land & Water, LLC, a Delaware limited liability company, whose street address is 1400 16th Street, Suite 320 Denver, CO 80202, the real property in the County of Weld and State of Colorado described on Exhibit A attached hereto and made a part hereof, with all its appurtenances, and warrants the title to the same against all persons claiming under Grantor, subject to the matters set forth on Exhibit B attached hereto and made a part hereof. The street address for the foregoing property is: 3766 County Road 48, Johnstown, CO 80534. Signed as of this 20th day of September 2018. [Signature page follows]

4433263 09/24/2018 01:53 PN Page 2 of 6 SIGNATURE PAGE TO SPECIAL WARRANTY DEED [Statutory Form - C.R.S. § 38-30-115] IN WITNESS WHEREOF, Grantor has executed this Special Warranty Deed as of the day and year first written above. GRANTOR: I-25 and 144 Partners LTD, a Texas limited partnership Prosperia Investment Partners, LLC, Its General Partner STATE OF YEAR COUNTY OF STEA The foregoing instrument was acknowledged before me this 2018, by Frank Babb, as Maraging Member of day of September, I-25 and Partners, LTD, a Texas limited partnership. Witness my hand and official seal. My commission expires: 2/22/2021 Notary Public GAIL J. PEYTON lotary Public, State of Texas Comm. Expires 02-22-2021 Notary ID 4639662

4433263 09/24/2018 01:53 PM Page 3 of 6 Exhibit A Legal Description The NE ¼ of Section 10, Township 4 North, Range 68 West of the 6th P.M., County of Weld, State of Colorado, Except that portion conveyed in Book 1570 at Page 620.

EXHIBIT D

SERVICE PLAN FOR WELTY RIDGE METROPOLITAN DISTRICT NO. 1 Intergovernmental Agreement between the District and Johnstown

INTERGOVERNMENTAL AGREEMENT BETWEEN

THE TOWN OF JOHNSTOWN, COLORADO AND WELTY RIDGE METROPOLITAN DISTRICT NO. 1

THIS IN	TERGOVERN	MENTAL AC	REFMENT	("∆ areement'	") is made a	nd ente	ered into
as of this da				` •	/		
municipal corp	oration of t	he State of	f Colorado	("Town"),	and WE	LTY	RIDGE
METROPOLITA	AN DISTRICT	NO. 1, a qua	si-municipal	corporation a	nd political	subdiv	vision of
the State of Colorado (the "District"). The Town and the District are collectively referred to as the							
"Parties."							
RECITALS							
WHERE as are more spe	AS, the Distric	_	-				-

WHEREAS, the Service Plan makes reference to the execution of an intergovernmental agreement between the Town and the District; and

("Service Plan"); and

WHEREAS, the Town and the District have determined it to be in the best interests of their respective taxpayers, residents and property owners to enter into this Intergovernmental Agreement ("Agreement").

NOW, THEREFORE, in consideration of the covenants and mutual agreements herein contained, and for other good and valuable consideration, the receipt and sufficiency of which are hereby acknowledged, the Parties hereto agree as follows:

COVENANTS AND AGREEMENTS

- 1. <u>Operations and Maintenance Limitation</u>. The District shall only operate and maintain those Public Improvements that are not accepted for ownership, operations and maintenance by the Town or other appropriate entity in a manner consistent with the Approved Development Plan and other rules and regulations of the Town and the Town Code.
- 2. <u>Trails and Amenities</u>. The District may own, operate and maintain trails and related amenities within the District. All parks and trails shall be open to the general public, including Town residents who do not reside in the District, free of charge. Any fee imposed by the District for access to recreation improvements owned by the District, other than parks and trails, shall not result in Town residents who reside outside the District paying a user fee that is greater than, or otherwise disproportionate to, amounts paid by residents of the District and shall

not result in the District's residents subsidizing the use by non-District's residents. The District shall be entitled to impose a reasonable administrative fee to cover additional expenses associated with use of District recreational improvements, other than parks and trails, by Town residents who do not reside in the District to ensure that such use is not subsidized by the District's residents.

- 3. Fire Protection, Ambulance and Emergency Services Limitation. The District shall not be authorized to plan for, design, acquire, construct, install, relocate, redevelop, finance, operate or maintain fire protection facilities or services, except pursuant to an amendment to this Agreement or a subsequent intergovernmental agreement with the Town. The authority to plan for, design, acquire, construct, install, relocate, redevelop or finance fire hydrants and related improvements installed as part of the water system shall not be limited by this provision. The District shall not be authorized to provide for ambulance or emergency medical services, except pursuant to an amendment to this Agreement or a subsequent intergovernmental agreement with the Town.
- 4. <u>Television Relay and Translation Limitation</u>. The District shall not be authorized to plan for, design, acquire, construct, install, relocate, redevelop, finance, operate or maintain television relay and translation facilities and services, other than for the installation of conduit as a part of a street construction project, except pursuant to an amendment to this Agreement or a subsequent intergovernmental agreement with the Town.
- 5. <u>Telecommunication Facilities</u>. The District agrees that no telecommunication facilities owned, operated or otherwise allowed by the District shall affect the ability of the Town to expand its public safety telecommunication facilities or impair the Town's existing telecommunication facilities.
- 6. <u>Solid Waste Collection Limitation</u>. The District shall not provide for collection and transportation of solid waste, other than waste generated by the activities of the District, unless such services are provided pursuant to an intergovernmental agreement with the Town.
- 7. <u>Transportation Limitation</u>. The District shall not provide transportation services unless such services are provided pursuant to an intergovernmental agreement with the Town; however, nothing in this subsection shall prohibit the District from providing streets and traffic and safety control services.
- 8. New Powers. If, after the Service Plan is approved, the Colorado General Assembly grants new or broader powers for metropolitan District, to the extent permitted by law, any or all such powers shall be deemed to be a part hereof and available to be exercised by the District only following written approval by the Town, subject to the Town's sole discretion
- 9. <u>Construction Standards Limitation</u>. The District shall ensure that the Public Improvements are designed and constructed in accordance with the standards and specifications of the Town and of other governmental entities having proper jurisdiction, unless otherwise approved by the Town or such other governmental entities. The District shall obtain the Town's approval of civil engineering plans and applicable permits for construction and installation of Public Improvements prior to performing such work.

- 10. Zoning and Land Use Requirements; Sales and Use Tax. The District shall be subject to all of the Town's zoning, subdivision, building code and other land use requirements. The District shall not exercise any exemption from Town sales or use tax, whether directly or indirectly.
- 11. <u>Growth Limitations</u>. The District agrees that the Town shall not be limited in implementing Town Council or voter approved growth limitations, even though such actions may reduce or delay development within the District and the realization of District's revenue.
- 12. <u>Conveyance</u>. The District agrees to convey to the Town, at no expense to the Town and upon written notification from the Town, any real property owned by the District that is necessary, in the Town's sole discretion, for any Town capital improvement projects for transportation, utilities or drainage. The District shall, at no expense to the Town and upon written notification from the Town, transfer to the Town all rights-of-way, fee interests and easements owned by the District that the Town determines are necessary for access to and operation and maintenance of the Public Improvements to be owned, operated and maintained by the Town, consistent with the Approved Development Plan.
- 13. <u>Privately Placed Debt Limitation</u>. Prior to the issuance of any Privately Placed Debt, including but not limited to any Developer Debt, the District shall obtain the certification of an External Financial Advisor approved by the Town, in form substantially as follows:

We are [I am] an External Financial Advisor within the meaning of the District's Service Plan.

We [I] certify that (1) the net effective interest rate (calculated as defined in Section 32-1-103(12), C.R.S.) to be borne by [insert the designation of the Debt] does not exceed a reasonable current [tax-exempt] [taxable] interest rate, using criteria deemed appropriate by us [me] and based upon our [my] analysis of comparable high yield securities; and (2) the structure of [insert designation of the Debt], including maturities and early redemption provisions, is reasonable considering the financial circumstances of the District.

The District shall submit written notice to the Town Manager of the name of the proposed External Financial Advisor which shall either be approved or objected to by the Town within twenty (20) days of the submittal of such written notice to the Town Manager. If the Town Manager does not object to such selection within the twenty (20) day period, the Town Manager's approval shall be deemed to have been given to the District retaining the External Financial Advisor named in the written notice.

Within ten (10) days subsequent to the issuance of Privately Placed Debt, the District shall provide the Town with copies of the relevant Debt documents, the External Financial Advisor Certification and the Bond Counsel Opinion addressed to the District and the Town regarding the issuance of the Debt.

14. <u>Inclusion Limitation</u>. The District may include all or a portion of the property with the Inclusion Area Boundaries only after approval by the Town of this Amended

and Restated Service Plan. The District shall not include within its boundaries any property outside the Inclusion Area Boundaries without the prior approval of Town Council. The District shall only include within its boundaries property that has been annexed to the Town and no portion of any of the District shall ever consist of property not within the Town's corporate boundaries.

- 15. <u>Overlap Limitation</u>. The boundaries of the District shall not overlap unless the aggregate Debt mill levies within the overlapping District will not at any time exceed the lesser of the Maximum Debt Mill Levy that applies to either of the overlapping District.
- agreement or an amendment to this Agreement, on or before the effective date of approval by the Town Council of this Amended and Restated Service Plan, the District shall not: (a) issue any Debt; (b) impose a mill levy for the payment of Debt by direct imposition or by transfer of funds from the operating fund to the Debt service funds; or (c) impose and collect any Development Fees, except pursuant to an amendment to this Agreement or a subsequent intergovernmental agreement with the Town.
- 17. <u>Maximum Debt Authorization</u>. The District shall not issue Debt in excess of Twenty Million, Five Hundred Sixty-Eight Thousand, Nine Hundred Dollars (\$20,568,900). Refunded Debt, wherein the initial debt issuance counted toward the Maximum Debt Authorization, and Debt in the form of an intergovernmental agreement between one or more of the District shall not count against the Maximum Debt Authorization set forth herein.
- Fees for administrative, operations and maintenance expenses related to services, programs or facilities furnished by the District. Any Recurring Fees for administrative, operations and maintenance expenses not specifically set forth in the Financial Plan, including a subsequent increase in such Recurring Fees, shall be subject to review and approval by the Town, either administratively or by formal action of Town Council, at the discretion of the Town Manager. If the Town does not respond to a request for the imposition of the Recurring Fee or an increase in such Recurring Fee within forty-five (45) days of receipt of a written request from the District, the Town shall be deemed to have approved the ability of the District to impose or increase the Recurring Fee as described in the request. Any Recurring Fees imposed or increased for operation and maintenance expenses without approval as set forth herein shall constitute a material departure from the Service Plan. The revenue from a Recurring Fee shall not be used to pay for Debt.
- 19. <u>Monies from Other Governmental Sources</u>. The District shall not apply for or accept Conservation Trust Funds, Great Outdoors Colorado Funds or other funds available from or through governmental or non-profit entities for which the Town is eligible to apply, except pursuant to an amendment to this Agreement or a subsequent intergovernmental agreement with the Town. This Section shall not apply to specific ownership taxes which shall be distributed to and a revenue source for the District without any limitation.
- 20. <u>Consolidation Limitation</u>. The District shall not file a request with any Court to consolidate with another Title 32 district without the prior approval of Town Council, unless such consolidation is with one of the other District.

- 21. <u>Public Improvement Fee Limitation</u>. The District shall not collect, receive, spend or pledge to any Debt or use to pay for operations and maintenance services, any fee, assessment, tax or charge which is collected by a retailer in the District on the sale of goods or services by such retailer and which is measured by the sales price of such goods or services, except pursuant to an amendment to this Agreement or a subsequent intergovernmental agreement with the Town.
- 22. <u>Bankruptcy Limitation</u>. It is expressly intended that all of the limitations contained in the Service Plan, including, but not limited to, those pertaining to the Maximum Debt Mill Levy and the Recurring Fees, that have been established under the authority of the Town to approve a Service Plan with conditions pursuant to Section 32-1-204.5, C.R.S.:
 - (a) Shall not be subject to set-aside for any reason or by any court of competent jurisdiction, absent an amendment to the Service Plan; and
 - (b) Are, together with all other requirements of Colorado law, included in the "political or governmental powers" reserved to the State under the U.S. Bankruptcy Code (11 U.S.C.) Section 903, and are also included in the "regulatory or electoral approval necessary under applicable nonbankruptcy law" as required for confirmation of a Chapter 9 Bankruptcy Plan under Bankruptcy Code Section 943(b)(6).

The filing of any bankruptcy petition by the District shall constitute, simultaneously with such filing, a material departure of the express terms of the Service Plan, and thus an express violation of the approval of the Service Plan.

- 23. <u>Water Rights/Resources Limitation</u>. The District shall not acquire, own, manage, adjudicate or develop water rights or resources, except pursuant to an amendment to this Agreement or a subsequent intergovernmental agreement with the Town.
- 24. <u>Eminent Domain Limitation</u>. Absent the prior written approval of the Town, the District shall not exercise its statutory power of eminent domain or dominant eminent domain for the purpose of condemning property outside of the Service Area. Additional approval from the Town shall not be required prior to the District's exercise of its statutory power of eminent domain or dominant eminent domain with respect to property within the Service Area, except that, absent approval of the Town, the District may not exercise its statutory power of eminent domain or dominant eminent domain with respect to property in the Inclusion Area Boundaries until such property is included in the District's boundaries. In no event shall the District exercise its statutory power of dominant eminent domain to condemn property owned by the Town.
- 25. <u>Covenant Enforcement and Design Review Services</u>. The District shall have the power, but not the obligation, to provide Covenant Enforcement and Design Review Services within the District in accordance with the Colorado Statutes as they are amended from time to time. The Town shall not bear any responsibility for Covenant Enforcement and Design Review Services within the boundaries of the District. The Town's architectural control, design review and other zoning, land use, development, design and other controls are separate

requirements that must be met in addition to any similar controls or services undertaken by the District.

- 26. <u>Special Improvement Districts</u>. The District shall not be entitled to create a special improvement district pursuant to Section 32-1-1101.7, C.R.S., except pursuant to an amendment to this Agreement or a subsequent intergovernmental agreement with the Town.
- 27. Reimbursement Agreement with Adjacent Landowners. If the District utilizes reimbursement agreements to obtain reimbursements from adjacent landowners for costs of improvements that benefit the third-party landowners, such agreements shall be in accordance with the Town Code and subject to prior written approval of the Town Council. Any and all resulting reimbursements received for such improvement shall be used to re-pay the cost of the Public Improvement that is the subject of the reimbursement agreement or shall be deposited in the District's debt service fund and used for the purpose of retiring Debt. The District shall maintain an accurate accounting of the funds received and disbursed pursuant to reimbursement agreements.
- 28. <u>Land Purchase Limitation</u>. Proceeds from the sale of Debt and other revenue of the District shall not be used to pay the Developer for the acquisition from the Developer of any real property, easements or other interests required to be dedicated for public use by annexation agreements, the Approved Development Plan, the Town Code or other development requirements, except pursuant to an amendment to this Agreement or a subsequent intergovernmental agreement with the Town. Examples of ineligible reimbursements include, but are not limited to: the acquisition of rights of way, easements, water rights, land for public drainage, parkland, or open space, unless separate consent is given by resolution of the Town Council or pursuant to an amendment to this Agreement or a subsequent intergovernmental agreement with the Town.
- 29. Developer Reimbursement of Public Improvement Related Costs. Prior to the reimbursement to the Developer for costs incurred in the organization of the District, or for funds expended on the District behalf related to the Public Improvements or for the acquisition of any part of the Public Improvements, the District shall receive: a) the report of an engineer retained by the District, independent of the Developer and licensed in Colorado, verifying that, in such engineer's professional opinion, the reimbursement for the costs of the Public Improvements that are the subject of the reimbursement or acquisition, including the construction costs and the soft costs, but excluding the accounting and legal fees, are, in such engineer's opinion, reasonable and are related to the provision of the Public Improvements or are related to the District's organization; and b) the report of an accountant retained by the District, independent of the Developer and licensed in Colorado, verifying that, in such accountant's professional opinion, the reimbursement for the accounting and legal fees that are the subject of the reimbursement or acquisition, are, in such accountants opinion, reasonable and related to the Public Improvements or the District's organization. Upon request, the District shall provide the reports to the Town.
- 30. <u>Developer Reimbursement of Administration, Operations and Maintenance</u> <u>Related Costs.</u> Prior to the reimbursement to the Developer for costs incurred or for funds expended on behalf of the District related to the administration of the District or the operation and maintenance of the Public Improvements, the District shall receive the report of an accountant

retained by the District, independent of the Developer and licensed in Colorado, verifying that, in such accountant's professional opinion, the reimbursement of the funds advanced for such administration, operations or maintenance costs, are, in such accountant's opinion, receivable and related to the administration, operations or maintenance of the District or the Public Improvements. Upon request, the District shall provide the report to the Town.

- 31. <u>Board Meetings and Website Limitations</u>. Once an End User owns property in the Service Area, the District's Board meeting(s) shall be conducted within the boundaries of the Town of Johnstown. The District shall establish and maintain a public website and the District's website shall include the name of the Project or a name that allows residents of the community and the District to readily locate the District online and shall also include an updated street map for those properties within the Service Area that have constructed streets that are open for public use. In addition, the District shall post a copy of each call for nominations, required pursuant to Section 1-13.5-501, C.R.S., on the District's website.
- 32. <u>Financial Review</u>. The Town shall be permitted to conduct periodic reviews of the financial powers of the District in the Service Plan in the manner and form provided in Section 32-1-101.5, C.R.S. As provided in the statute, the Town may conduct the first financial review in fifth calendar year after the calendar year in which a special district's ballot issue to incur general obligation indebtedness was approved by its electors. After such fifth calendar year and notwithstanding the provisions of the statute, the Town may conduct the financial review at any time, by providing sixty (60) days written notice to the District, except that the Town may not conduct a financial review within sixty (60) months of the completion of its most recent financial review. The Town's procedures for conducting a financial review under this Paragraph, and the remedies available to the Town as a result of such financial review, shall be identical to those provided for in Section 32-1-1101.5(2), C.R.S. The District shall be responsible for payment of the Town's consultant and legal and administrative costs associated with such review, and the Town may require a deposit of the estimated costs thereof.
- 33. <u>Service Plan Amendment Requirement</u>. Actions of the District which violate the limitations set forth in the Service Plan shall be deemed to be material modifications to the Service Plan and the Town shall be entitled to all remedies available under State and local law to enjoin such actions of the District, including the remedy of enjoining the issuance of additional authorized but unissued debt, until such material modification is remedied.

34. Maximum Debt Mill Levy.

The Maximum Debt Mill Levy shall be forty (40.000) mills subject to an Assessment Rate Adjustment, if applicable. For the portion of any aggregate Debt which is equal to or less than fifty percent (50%) of the District's assessed valuation, either on the date of issuance or at any time thereafter, the mill levy to be imposed to repay such portion of Debt shall not be subject to the Maximum Debt Mill Levy if a majority of the Board of the District is End Users, and such District Board authorizes such a Maximum Mill Levy "roll-off" through the issuance of Debt or refunding thereof, and, as a result, the mill levy may be such amount as is necessary to pay the Debt service on such Debt, without limitation of rate.

- 35. <u>Maximum Operations and Maintenance Mill Levy</u>. The maximum Operations and Maintenance Mill Levy shall be a mill levy the District is permitted to impose for payment of the District's administrative, operations and maintenance costs, which shall include, but not be limited to, the funding of operating reserves and sufficient ending fund balances to assure sufficient cash flow to fund expenses as they come due. The maximum Operations and Maintenance Mill Levy of the District shall be ten (10.000) mills and shall at all times not exceed the maximum mill levy necessary to pay those expenses. If a majority of the Board of Directors of a District is End Users, such Board may eliminate the maximum Operations and Maintenance Mill Levy upon written notice and approval of the Town, which shall not be unreasonably withheld.
- 36. <u>Subdistricts</u>. To the extent that a District is composed of or subsequently organized into one or more subdistricts as permitted under Section 32-1-1101, C.R.S., the term "District" as used herein shall be deemed to refer to each District and to each such subdistrict separately, so that each of the subdistricts shall be treated as a separate, independent district for purposes of the application of this definition.

37. Mill Levy Imposition Term.

- (a) Developer Debt shall expire and be forgiven twenty (20) years after the date of the initial imposition by the District of an ad valorem property tax to pay any Debt, except as otherwise provided in an amendment of this Agreement or subsequent intergovernmental agreement with the Town approved by resolution of the Town Council. Refunding Bonds shall not be subject to this Developer Debt Mill Levy Imposition Term so long as such Refunding Bonds are not owned by the Developer or by a party related, directly or indirectly, to the Developer. Developer Debt shall not have any call protection.
- (b) <u>Maximum Debt Mill Levy Imposition Term</u>: In addition to the Developer Debt Mill Levy Imposition Term, the District shall not impose a levy for repayment of any and all Debt (or use the proceeds of any mill levy for repayment of Debt) on any single property developed for residential uses after forty (40) years from the year of the initial imposition of such mill levy unless a majority of the Directors on the Board of the District imposing the mill levy are End Users and have voted in favor of a refunding of a part or all of the Debt for a term exceeding the Maximum Debt Mill Levy Imposition Term and such refunding will result in a net present value savings as set forth in Section 11-56-101, C.R.S., et seq.
- 38. <u>Dissolution</u>. Upon a determination of the Town Council that the purposes for which the District was created have been accomplished, the District agrees to file petitions in the District Court for dissolution, pursuant to the applicable State statutes. Dissolution shall not occur until the District has provided for the payment or discharge of all of its outstanding indebtedness and other financial obligations as required pursuant to State statutes.
- 39. <u>Notices</u>. All notices, demands, requests or other communications to be sent by one party to the other hereunder or required by law shall be in writing and shall be deemed to have been validly given or served by delivery of same in person to the address or by courier delivery, via United Parcel Service or other nationally recognized overnight air courier service, or by depositing same in the United States mail, postage prepaid, addressed as follows:

To the District: Welty Ridge Metropolitan District No. 1

c/o Law Office of Michael E. Davis, LLC

1151 Eagle Drive, Suite 366 Loveland, Colorado 80537 Attn: Michael Davis, *Esq.* Phone: (720) 324-3130

To the Town: Attn: Town Manager

Town of Johnstown

223 1st Street

Johnstown, CO 80615 Phone: (970) 454-3338

All notices, demands, requests or other communications shall be effective upon such personal delivery or one (1) business day after being deposited with United Parcel Service or other nationally recognized overnight air courier service or three (3) business days after deposit in the United States mail. By giving the other party hereto at least ten (10) days written notice thereof in accordance with the provisions hereof, each of the Parties shall have the right from time to time to change its address.

- 40. <u>Amendment</u>. This Agreement may be amended, modified, changed, or terminated in whole or in part only by a written agreement duly authorized and executed by the Parties hereto and without amendment to the Service Plan.
- 41. <u>Assignment</u>. Neither Party hereto shall assign any of its rights nor delegate any of its duties hereunder to any person or entity without having first obtained the prior written consent of the other Party, which consent will not be unreasonably withheld. Any purported assignment or delegation in violation of the provisions hereof shall be void and ineffectual.
- 42. <u>Default/Remedies</u>. Upon the occurrence of any event of breach or default by either Party, the non-defaulting party shall provide written notice to the other Party. The defaulting Party shall immediately proceed to cure or remedy such breach or default, and in any event, such breach or default shall be cured within fifteen (15) days after receipt of the notice. Following the cure period in the event of a breach or default of this Agreement by either Party, the non-defaulting Party shall be entitled to exercise all remedies available by law or in equity, specifically including suits for specific performance and/or monetary damages. In the event of any proceeding to enforce the terms, covenants or conditions hereof, the prevailing Party in such proceeding shall be entitled to obtain as part of its judgment or award its reasonable attorneys' fees, to the extent permitted by law.
- 43. <u>Governing Law and Venue</u>. This Agreement shall be governed and construed under the laws of the State of Colorado and venue shall be in Weld County.
- 44. <u>Inurement</u>. Each of the terms, covenants and conditions hereof shall be binding upon and inure to the benefit of the Parties hereto and their respective successors and assigns.

- 45. <u>Integration</u>. This Agreement constitutes the entire agreement between the Parties with respect to the matters addressed herein. All prior discussions and negotiations regarding the subject matter hereof are merged herein.
- 46. Parties Interested Herein. Nothing expressed or implied in this Agreement is intended or shall be construed to confer upon, or to give to, any person other than the District and the Town any right, remedy, or claim under or by reason of this Agreement or any covenants, terms, conditions, or provisions thereof, and all the covenants, terms, conditions, and provisions in this Agreement by and on behalf of the District and the Town shall be for the sole and exclusive benefit of the District and the Town.
- 47. <u>Severability</u>. If any covenant, term, condition, or provision under this Agreement shall, for any reason, be held to be invalid or unenforceable, the invalidity or unenforceability of such covenant, term, condition, or provision shall not affect any other provision contained herein, the intention being that such provisions are severable.
- 48. <u>Counterparts</u>. This Agreement may be executed in one or more counterparts, each of which shall constitute an original and all of which shall constitute one and the same document.
- 49. <u>No Liability of Town</u>. The Town has no obligation whatsoever to construct any improvements that the District is required to construct, or pay any debt or liability of the District, including any Bonds.
- 50. <u>Paragraph Headings</u>. Paragraph headings are inserted for convenience of reference only.
- 51. <u>Defined Terms</u>. Capitalized terms used herein and not otherwise defined shall have the meanings ascribed to them in the Service Plan.

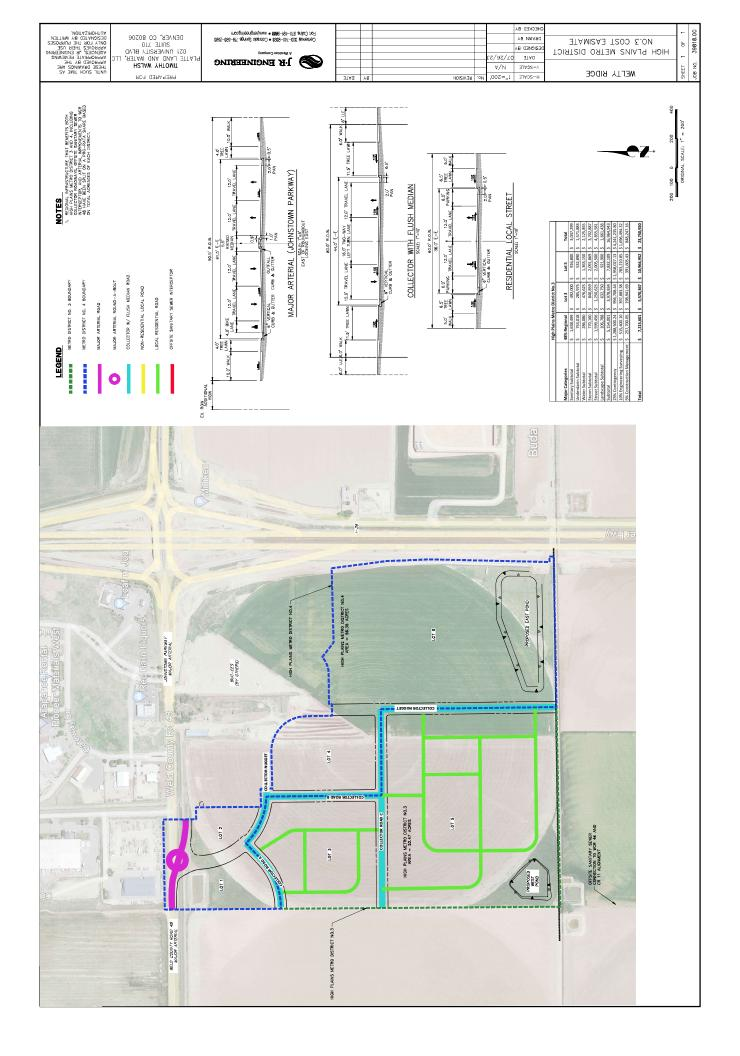
WELTY RIDGE METROPOLITAN DISTRICT NO. 1
By: President

TOWN OF JOHNSTOWN, COLORADO

	By:	
	_	, Mayor
Attest:		
By:, Town Clerk		
APPROVED AS TO FORM:		

EXHIBIT E

SERVICE PLAN FOR WELTY RIDGE METROPOLITAN DISTRICT NO. 1 Capital Plan



	Welty Ridge Metro District No.1	No.1		48% Regional		Lot 3		Lot 5		Total		
	Last Updated 7/27/2023	(2023				Lots		Lots		Estimated Total Lots		
Group	Activity	Unit Unit Cost	ost	Qty	Total	Qty	Total	Qty	Total	Qty		Total
Sanitary	Sanitary Sewar 8" W/ MH	€.	160 00	724	\$ 115,891	920 8	\$ 492 000	5 730	\$ 916.800	6256	4	1524 691
Sanitary	Sanitary Sewer 12" W/ MH	· 69	190.00	2,808	\$ 533,520					2,808		533,520
Sanitary	Sanitary Sewer 15" W/ MH	S €	230.00	2,410	\$ 554,208	,	,	•		2,410	\$ 6	554,208
Sanitary	Sanitary Sewer 16 W/ MH	A	300.00	1,450	434,880	•	·	•	^	1,450		434,880
Sanitary	Sanitary Subtotal	ST		48% Regional Sanitary Subtotal	\$ 1,638,499	Lot 3 Sanitary Subtotal	\$ 492,000	Lot 5 Sanitary Subtotal	\$ 916,800	Sanitary Subtotal	w	3,047,299
Underdrain	Underdrain 6" PVC W/ Cleanout		93.00	3.532	\$ 328.506	3.075	\$ 285.975	5.730	\$ 532.890	12.337	\$2	1.147.371
Underdrain		· 69	110.00	3,859	\$ 424,512		\$	'	\$	3,859		424,512
Underdrain	Underdarin Subtotal	rs	_	48% Regional Underdarin Subtotal	\$ 753,018	Lot 3 Underdarin Subtotal	\$ 285,975	Lot 5 Underdarin Subtotal	\$ 532,890	Underdarin Subtotal	s	1,571,883
						_		_				
Water	Water Main 8" PVC (W/ Appurtenance)	↔ €	130.00	912	\$ 118,560	3,075	\$ 399,750	5,730	\$ 744,900	2'6	17 \$	1,263,210
Water	riie nydiait Assembly (Tee, o Gv., Pipe, Itser) Water Main 10" PVC (W/ Appurtenance)	LF & T.	190.00	89.2					\$ 475,000	3,5		620,920
Water	Water Subtotal	rs	+	48% Regional Water Subtotal	\$ 286,080	Lot 3 Water Subtotal	\$ 476,625	Lot 5 Water Subtotal	\$ 1,363,150	Water Subtotal	s	2,125,855
Storm	18"RCP	\$ FL	100.00	1	\$ 7,680	461	\$ 46.125	098	\$ 85.950	1.398	89	139.755
Storm	24"RCP	· 69	125.00	1	. •	692	\$ 96,094	1,433	,		\$	275,156
Storm	30"RCP	₩	150.00	-		692	\$ 115,313	1,433			\$	330,188
Storm	36" RCP	↔ €	250.00	338	\$ 84,000	692	\$ 192,188	1,433	\$ 358,125	2	\$ 6	634,313
Storm	42" KCF	÷ •	350.00	24 8 8 8 8 8 8 8 8 8 8 8 8 8 8 8 8 8 8 8	5 147,840	•	, ,	•	л v	422	÷ ÷	747,840
Storm	60" RCP		550.00	264	\$ 145,200		· ·		· ·	284	. 4. 6. 6.	145.200
Storm	4' DIA Manholes	8	4,500.00	-	· s		\$ 92,250	38	\$ 171,900			264,150
Storm	5' DIA Manholes	₩.	00.000,9	·Ω	\$ 28,800	21	\$ 123,000	38	\$ 229,200		\$	381,000
Storm	6' DIA Manholes	69 €	12,000.00	m 1	\$ 34,560	' (- 277	' 6		•	ა ა	34,560
Stom	Type K Inter 15 Detention Ponds	LS \$ 525.0	14,300.00	۱ ۵	\$ 68,640 \$	7.	. \$ 1/890	73	\$ 327,756		04 C	572,280
		•										
Storm	Storm Subtotal	L.S		48% Regional Storm Subtotal	\$ 770,160	Lot 3 Storm Subtotal	\$ 840,859	Lot 5 Storm Subtotal	\$ 2,091,869	Storm Subtotal	v	3,702,887
Streets	Maior Arterial WCR 48	6 \$	00.006	304	\$ 273.456	,	٠	•	\$	304	8	273.456
Streets	Collector w/ Flush Median	€9	575.00	1,680	\$ 966,000	2775	\$ 445,625	•	- \$	2,455	\$ 29	1,411,625
Streets	Non-Residential Local	↔ •	350.00	-	·	' 6	\$				↔ €	1 1
Streets	Residential Local Roundabout Intersection	LF \$ 3 EA \$ 750.0	350.00	- 0.5	360,000	2,300	5 805,000	2,730	5 2,005,500	080'8	9 9	360,000
Streets	Street Subtotal	SI		48% Regional Street Subtotal	\$ 1,599,456	Lot 3 Street Subtotal	\$ 1,250,625	Lot 5 Street Subtotal	\$ 2,005,500	Street Subtotal	v	4,855,581
Landscape	Major Arterial	↔	75.00	304	\$ 22,788	,	٠.	•	,	304	\$	22,788
Landscape	Collector w/ Flush Median	€9	20.00	1,680						2,455		122,750
Landscape	Residential and Non- Resicential Local	es e	30.00		·	2,300	\$ 69,000	5,730	\$ 171,900	8,03	e •	240,900
Landscape	Monument Signs	EA \$ 375.0	375,000.00		, ,		375,000	' 2	\$ 750,000		e e	1.125.000
-	•											
Landscape	Landscape Subtotal	rs	1	48% Regional Landscape Subtotal		Lot 3 Landscape Subtotal		Lot 5 Landscape Subtotal		Landscape Subtotal	φ.	1,661,438
	Subtotal Development Costs				201		e)		\$ 7,832,109	Overall Subtota	al \$	16,964,943
	25% Contingency 10% Engineering and Surveying				\$ 1,288,500		\$ 994,708	-	\$ 1,958,027 \$ 783,211	25% Contingency 10% Engineering and Surveying	۰ × ۲ ×	1,696,494
	5% Construction Management										nt \$	848,247
	Total Per PA				\$ 7,215,601		\$ 5,570,367		\$ 10,964,952	Grand Total	al \$	23,750,920

EXHIBIT F SERVICE PLAN FOR WELTY RIDGE METROPOLITAN DISTRICT NO. 1 Financial Plan

Welty Ridge Metropolitan District No. 1 Weld County, Colorado

~~~

# General Obligation Bonds, Series 2024 General Obligation Refunding & Improvement Bonds, Series 2034

~~~

Service Plan

Bond Assumptions	Series 2024	Series 2034	Total
Closing Date	12/1/2024	12/1/2034	
First Call Date	12/1/2029	12/1/2044	
Final Maturity	12/1/2054	12/1/2064	
Discharge Date	12/2/2064	12/2/2064	
Sources of Funds			
Par Amount	9,230,000	16,735,000	
Funds on Hand	0,200,000	866,000	
	9,230,000		
Total	9,230,000	17,601,000	
Uses of Funds			
Project Fund	6,607,900	7,300,325	13,908,225
Refunding Escrow	0	8,945,000	
Capitalized Interest	1,384,500	0	
Reserve Fund	803,000	1,072,000	
Cost of Issuance	434,600	283,675	
Total	9,230,000	17,601,000	
Max Par Amount ¹			17,886,000
Debt Feetures			
Debt Features Projected Coverage at Mill Levy Cap	1.00x	1.00x	
Tax Status	Tax-Exempt	Tax-Exempt	
Interest Payment Type	Current	Current	
Rating		Investment Grade	
Coupon (Interest Rate)	5.000%	3.000%	
Annual Trustee Fee	\$4,000	\$4,000	
Biennial Reassessment			
Residential	6.00%	6.00%	
nesidential	6.00%	6.00%	
Tax Authority Assumptions			
Metropolitan District Revenue			
Residential Assessment Ratio			
Service Plan Base Year	2024		
Single Family 2024 Base Rate	6.77%		
Multi Family 2024 Base Rate	6.77%		
Debt Service Mills	0.1170		
Service Plan Mill Levy Cap	40.000		
Specific Ownership Tax	6.00%		
County Treasurer Fee	2.00%		
Operations			
Operations Mill Levy	10.000		
Iviiii Lovy	10.000		

^{1.} Max Par Amount is calculated by taking the Total Uses of Funds less the Refunding Escrow.

Welty Ridge Metropolitan District No. 1 Development Summary

SFA										
5		SFD		•	Total	MF		ı		Total
Statutory Actual \$400,000 Value (2023)		\$500,000	ı			\$250,000				
2024		,	'		'	1		,	1	'
	4	41	'		-82	•	•	•	'	1
	. 4	41	'		. %	•	,	•	1	1
	6.	600	'		1 82	220	,	•	'	220
	ì '	ì '	,		} '	i '	,	,	') '
		•	'			•	•	•	'	•
	ı	•	•		'	•			'	•
	ı		•						1	•
	1		'		•				'	•
	,		•		•				•	•
	1	•	•				1		•	•
	ı		1				•		'	•
	ı		•		•		•		•	•
	ı		1				•		1	•
	,		•		•	1		•	•	•
	ı	•	1				•		'	•
			•		•	1			•	•
	ı		1				•		1	•
	1		1				1		•	•
	,		'		•				'	•
	ı	•	•				•	•	•	
			'		•	1			•	•
	1		•		•	1		•	•	•
	,		•						•	•
	ı		•		,	1		•	'	•
	1							1		
		•	•			ı	•	•	•	•
			•						•	•
			•		•	1			•	•
	1		'						'	•
	,	•	,			1	•	•	'	•
	ı		•				•	•	•	
			'		•				'	•
	ı		•						•	•
	,		•						•	•
	ı		1				•		'	•
	1									
	ı	1	ı			•	1	•	1	1
	ı		•		'				'	•
	ı		1				1		•	•
	ı	•	•			•	•	•	1	•
	,		'		,				'	•
	,		•			•	•	•	'	•
Total Units	#	11			- 222	220				220
Total Statutory \$44.400.000		\$55.500.000	٠		000.000-66\$	\$55.000.000	1	1	•	\$55.000.000
										222(222(222

Welty Ridge Metropolitan District No. 1 Assessed Value

	Vacant and Improved Land	proved Land ¹		Resid	Residential - Single Family 2024	, 2024	
	Cumulative Statutory Actual Value	Assessed Value in Collection Year 2 Year Lag 29.00%	Residential Units Delivered	Biennial Reassessment 6.00%	Cumulative Statutory Actual Value	Assessment Rate	Assessed Value in Collection Year 2 Year Lag
2024 2025 2026	3,690,000 3,690,000 8.110.000	0 0 1.070.100	- 82 82	2.303.446	0 38,390,760 79.852.781	6.765% 6.765% 6.765%	0 0 0
2027	0000	1,070,100	258	6,486,256		6.765% 6.765% 6.765%	2,597,135 5,402,041
2029 2030	000	000		6,875,431	114,590,516 121,465,947 121,465,947	6.765% 6.765% 6.765%	7,313,253 7,752,048 7,752,048
2032	000	000		7,287,957	128,753,904	6.765% 6.765% 6.765%	8,217,171
2034	00	0 0		7,725,234	136,479,138	6.765%	8,710,202
2036	00	0 0	1 1	8,188,748	144,667,886 144,667,886	6.765% 6.765%	9,232,814 9,232,814
2038	00	0 0	1 1	8,680,073	153,347,959 153,347,959	6.765% 6.765%	9,786,782 9,786,782
2040 2041	00	0 0	1 1	9,200,878	162,548,837 162,548,837	6.765% 6.765%	10,373,989
2042	00	0 0	ı	9,752,930		6.765%	10,996,429
2044 2044	00	0 0	1 1	10,338,106	182,639,873	6.765%	11,656,215
2045 2046	0 0	00	1 1	- 10,958,392	182,639,873 193,598,265	6.765% 6.765%	11,656,215 12,355,587
2047 2048	00	0 0	1 1	- 11,615,896	193,598,265 205,214,161	6.765%	12,355,587 13,096,923
2049	00	00		19.319.850	205,214,161	6.765%	13,096,923
2051	00	00	ı	00,1	217,527,011	6.765%	13,882,738
2052 2053	0 0	0 0	1 1	13,051,621	230,578,632	6.765% 6.765%	14,715,702 14,715,702
2054	00	0 0		13,834,718	244,413,349 244,413,349	6.765%	15,598,644
2056	00	0 (1	14,664,801	259,078,150	6.765%	16,534,563
205/	00	0 0		- 15,544,689	274,622,839	6.765%	17,526,637
2059	00	00	ı	- 076 777 91	274,622,839	6.765%	17,526,637
2061	0	0		0.0,		6.765%	18,578,235
2062	00	00	1	17,466,013	308,566,222	6.765%	19,692,929
2064	0	0	ı	18,513,973	327,080,196	6.765%	20,874,505
Total			222	221,279,381			

1. Vacant land value calculated in year prior to construction as 10% build-out market value

Welty Ridge Metropolitan District No. 1 Assessed Value

Residential Units Blennial Cumulative Statutory Assessment Actual Value Collection	Pleasidential Units Blennial Cumulative Statutory Assessment Rate Collection Year Collecti			Resid	Residential - Multi Family 2024	2024		Total
6,000% 220 220 3,786,348 6,892,143 6,765% 4,254,340 76,160,011 6,765% 4,254,340 76,160,011 6,765% 4,596,601 76,160,011 6,765% 4,596,967 76,160,011 78,669,612 6,034,863 6,034,863 6,034,863 113,012,867 6,034,863 6,034,863 113,012,867 6,765% 6,765	6.00% 220 272.02 28.53.3.769 6.765% 0 6.765% 0 6.765% 0 6.765% 0 6.765% 0 6.765% 0 6.765% 0 6.765% 10,5795 10,6795 6.765% 10,6795 10,680.713 10,680.713 11,60.011 11,675,765 11,60.011 11,60.615,813 11,60		Residential Units Delivered	Biennial Reassessment	Cumulative Statutory Actual Value	Assessment Rate	Assessed Value in Collection Year	Assessed Value in Collection Year
220	220			6.00%			z Year Lag	2 Year Lag
220	220	2024	1	'	0	6.765%	0	0
220	220	2025	1	•	0	6.765%	0	0
2.20	220 3,572,026 6,765% 6,765% 10,576% 6,765% 10,576% 10,577 10,576% 10,577% 10,576% 10,576% 10,577% 10,577% 10,576% 10,576% 10,577% 10,577% 10,576% 10,576% 10,577% 10,577% 10,577% 10,576% 10,576% 10,577% 10,5	2026	' 6	•	0 001 01	6.765%	0	1,070,100
63,105,795 - 63,105,795 - 63,105,795 - 68,892,143 - 66,892,143 - 66,892,143 - 66,892,143 - 66,892,143 - 6,765% - 75,160,011 - 75,160,011 - 75,160,011 - 75,696,612 - 75,696,612 - 75,696,612 - 76,696,987 - 84,449,789 - 76,766,887 - 84,449,789 - 76,766,887 - 84,449,789 - 76,766,887 - 84,449,789 - 76,766,887 - 89,516,776 - 76,887,783 - 76,768,783 - 76,768,776 - 10,581,050 - 7,187,618 - 126,981,258 - 76,55% - 113,012,867 - 7,187,618 - 126,981,258 - 76,55% - 142,676,141 - 6,765% - 16,136,710 - 142,676,141 - 6,765% - 16,136,710 - 16,135,311 - 16,195,774 - 11,109,129,677 - 11,236,710 - 126,981,258 - 76,55% - 11,236,710 - 142,676,141 - 16,765,81 - 16,999,25,677 - 16,999,25,677 - 16,999,25,677 - 16,999,25,677 - 16,195,774 - 180,125,341 - 76,688	- 63,105,705 6,706 4,027,459 6,766% 4,027,459 6,882,143 6,766% 4,269,107 6,766% 4,269,107 6,766% 4,269,107 6,766% 4,269,107 6,766% 4,269,107 6,766% 4,269,107 6,766% 4,760,769 4,509,601 75,160,011 6,766% 4,766,769 4,760,770 6,766% 6,766% 4,760,770 6,766% 6,766% 6,766% 6,766% 6,766% 6,766% 6,766% 6,766% 6,766% 6,766% 6,766% 6,766% 6,766% 6,766% 6,766% 6,766% 6,766% 6,766% 6,766% 6,770 6,766% 6,770 6,766% 6,770 6,766% 6,770 6,766% 6,770 6,766% 6,766% 6,770 6,766% 6,770 6,766% 6,770 6,766% 6,770 6,766% 6,770 6,766% 6,770 6,766% 6,770 6,766% 6,770 6,766% 6,770 6,766% 6,770 6,766% 6,770 6,766% 6,770 6,766% 6,770 6,766% 6,770 6,766% 6,770 6,766% 6,766% 6,770 6,766%	2027	220	- 900 673 8	59,533,769	6.765%	0 0	3,667,235
- 3,786,348 66,892,143 6.765% - 4,013,529 70,905,671 6.765% - 4,254,340 75,160,011 6.765% - 4,509,601 79,669,612 6.765% - 4,780,177 84,449,789 6.765% - 5,066,987 89,516,776 6.765% - 5,371,007 94,887,783 6.765% - 6,036,987 100,581,050 6.765% - 6,396,955 113,012,867 6.765% - 6,396,955 113,012,867 6.765% - 7,187,618 126,981,228 6.765% - 119,793,640 6.765% - 126,981,228 6.765% - 126,981,228 6.765% - 126,981,228 6.765% - 126,981,238 6.765% - 126,981,238 6.765% - 126,981,238 6.765% - 126,981,238 6.765% - 126,981,238 6.765% - 126,981,238 6.765% - 126,981,238 6.765% - 126,981,238 6.765% - 126,981,238 6.765% - 126,981,238 6.765% - 126,981,238 6.765% - 126,981,238 6.765% - 126,981,238 6.765% - 126,981,238 6.765% - 126,981,238 6.765% - 160,310,912 6.765% - 160,310,912 6.765% - 160,310,912 6.765% - 160,310,912 6.765% - 160,310,912 6.765% - 160,310,912 6.765%	- 3,786,348 66,892,143 6,765% 4,269,107 - 66,892,143 6,765% 4,269,107 - 66,892,143 6,765% 4,525,253 - 4,254,340 75,160,011 6,765% 4,525,253 - 4,509,601 79,669,612 6,765% 5,084,575 - 70,905,671 6,765% 5,084,575 - 70,905,671 6,765% 5,084,575 - 70,805,671 6,765% 5,084,575 - 70,805,671 6,765% 5,084,575 - 70,805,777 84,449,789 6,765% 5,084,575 - 70,805,87 89,516,776 6,765% 5,713,028 - 7,371,007 94,887,783 6,765% 6,055,810 - 5,371,007 94,887,783 6,765% 6,419,159 - 6,034,863 10,0581,030 6,765% 6,419,159 - 100,581,030 6,765% 6,419,159 - 100,581,030 6,765% 6,419,159 - 100,581,030 6,765% 6,419,159 - 100,581,030 6,765% 8,104,040 - 10,195,72 119,783,640 6,765% 8,104,040 - 126,981,286 6,765% 8,104,040 - 126,981,286 6,765% 8,104,040 - 126,981,286 6,765% 8,104,040 - 126,981,286 6,765% 8,104,040 - 126,981,286 6,765% 8,104,040 - 126,981,286 6,765% 8,104,040 - 126,981,286 6,765% 8,104,040 - 126,981,286 6,765% 8,104,040 - 126,981,286 6,765% 8,104,040 - 126,981,286 6,765% 8,104,040 - 126,981,286 6,765% 8,104,040 - 126,981,286 6,765% 8,104,040 - 126,981,286 6,765% 10,231,163 - 101,195,77 180,125,341 6,765% 11,495,735	2029		- 10,010,0	63.105.795	6.765%	4.027.459	11.340.713
- 66,892,143 6.765% - 4,013,529 70,905,671 6.765% - 4,254,340 75,160,011 6.765% - 4,509,601 79,669,612 6.765% - 4,780,177 84,449,789 6.765% - 5,371,007 94,887,783 6.765% - 5,371,007 94,887,783 6.765% - 6,034,867 100,581,050 6.765% - 100,581,050 6.765% - 100,581,050 6.765% - 113,012,867 6.765% - 12,809,516,776 6.765% - 13,3012,867 6.765% - 14,449,789 6.765% - 100,581,050 6.765% - 100,615,913 6.765% - 113,012,867 6.765% - 113,012,867 6.765% - 12,981,258 6.765% - 14,600,133 6.765% - 14,600,133 6.765% - 14,600,133 6.765% - 14,600,133 6.765% - 14,600,133 6.765% - 14,600,133 6.765% - 14,600,133 6.765% - 14,600,133 6.765% - 16,310,912 6.765% - 10,195,774 180,125,341 6.765%	- 66,882,143 6,765% 4,289,107 - 70,905,677 6,765% 4,528,107 - 70,905,677 6,765% 4,528,253 - 70,905,677 6,765% 4,528,253 - 70,905,677 6,765% 4,528,253 - 70,905,677 6,766% 4,766,769 - 70,606,077 6,760,011 6,765% 5,084,575 - 70,606,987 89,516,776 6,765% 5,713,028 - 5,066,987 89,516,776 6,765% 5,713,028 - 5,066,987 89,516,776 6,765% 5,713,028 - 5,371,007 94,887,783 6,765% 6,055,810 - 6,034,863 100,681,050 6,765% 6,804,308 - 6,034,863 100,681,050 6,765% 6,804,308 - 100,681,050 6,765% 6,804,308 - 100,681,050 6,765% 6,804,308 - 100,681,050 6,765% 6,804,308 - 100,681,050 6,765% 8,104,040 - 7,187,618 126,981,286 6,765% 8,104,040 - 7,618,875 134,600,133 6,765% 8,500,282 - 134,600,133 6,765% 8,500,282 - 142,676,141 6,765% 9,105,699 - 142,676,141 6,765% 9,105,699 - 142,676,141 6,765% 10,241,163 - 10,195,774 180,125,341 6,765% 11,495,735	2030	1	3,786,348	66,892,143	6.765%	4,269,107	12,021,155
- 4,013,529 /0,905,671 6,765% - 4,254,340 75,160,011 6,765% - 4,509,601 79,669,612 6,765% - 75,160,011 6,765% - 76,669,61 79,669,612 6,765% - 79,669,612 6,765% - 79,669,612 6,765% - 89,516,776 6,765% - 5,371,007 94,887,783 6,765% - 5,371,007 94,887,783 6,765% - 6,034,863 106,615,913 6,765% - 100,581,050 6,765% - 100,581,050 6,765% - 100,581,050 6,765% - 100,581,050 6,765% - 100,581,050 6,765% - 100,581,050 6,765% - 100,581,050 6,765% - 100,581,050 6,765% - 100,581,050 6,765% - 100,581,050 6,765% - 100,581,050 6,765% - 100,581,050 6,765% - 100,581,050 6,765% - 100,581,050 6,765% - 113,012,867 6,765% - 126,981,258 6,765% - 126,981,258 6,765% - 126,981,258 6,765% - 126,981,258 6,765% - 126,981,258 6,765% - 126,981,258 6,765% - 126,982,567 6,765% - 10,195,774 180,125,341 6,765%	- 4,013,529 70,900,671 6.766% 4,525,253 4,526,340 75,160,011 6.766% 4,766,769 4,756,769 4,760,769 4,526,324 4,509,601 72,669,612 6.766% 4,766,769 4,766,769 4,760,710 6.766% 4,766,769 6,766% 4,760,769 6,766% 6,804,308 6,396,955 113,012,867 6,766% 6,804,308 6,396,955 113,012,867 6,766% 6,766% 6,804,308 6,369,955 113,012,867 6,766% 6,766% 6,766% 6,804,308 6,766% 6,766% 6,766% 6,804,308 6,766% 6,766% 6,804,308 6,766% 6,766% 6,804,308 6,766% 6,766% 6,804,308 6,766% 6,766% 6,766% 6,766% 6,804,308 6,766% 6,766% 6,766% 6,804,308 6,766%	2031	ı	1 00	66,892,143	6.765%	4,269,107	12,021,155
4,254,340 75,160,011 6,765% 4,509,601 75,160,011 6,765% 4,509,601 79,669,612 6,765% 5,066,987 89,516,776 6,765% 5,0371,007 94,887,783 6,765% 5,693,267 100,581,050 6,765% 6,034,863 106,615,913 6,765% 6,780,772 119,793,640 6,765% 6,780,772 119,793,640 6,765% 6,780,772 119,793,640 6,765% 6,780,772 119,793,640 6,765% 6,780,772 119,793,640 6,765% 6,780,772 119,793,640 6,765% 6,780,772 119,793,640 6,765% 6,780,772 119,793,640 6,765% 6,780,772 119,793,640 6,765% 6,780,772 119,793,640 6,765% 6,780,772 119,793,640 6,765% 6,780,772 119,793,640 6,765% 6,780,772 119,793,640 6,765% 6,780,772 119,793,640 6,765% 6,780,772 119,793,640 6,765% 6,780,772 119,793,640 6,765% 6,76	- 4,254,340	2032		4,013,529	70,905,671	6.765%	4,525,253	12,742,425
- 75,160,011 6.765% - 4,509,601 79,669,612 6.765% - 73,669,612 6.765% - 73,669,612 6.765% - 5,066,987 89,516,776 6.765% - 5,371,007 94,887,783 6.765% - 6,396,367 100,581,050 6.765% - 100,581,050 6.765% - 6,396,955 113,012,867 6.765% - 6,396,955 113,012,867 6.765% - 6,396,955 113,012,867 6.765% - 7,187,618 126,981,258 6.765% - 126,981,258 6.765% - 142,676,141 6.765% - 142,676,141 6.765% - 160,310,912 6.765% - 169,329,567 6.765% - 169,329,567 6.765% - 169,329,567 6.765% - 169,329,567 6.765% - 169,329,567 6.765% - 169,329,567 6.765% - 169,329,567 6.765%	- 4,509,601 75,160,011 6,765% 4,796,769 73,669,612 6,765% 5,084,575 73,669,612 6,765% 5,084,575 73,689,612 6,765% 5,084,575 73,689,612 6,765% 5,084,575 74,801,777 84,449,789 6,765% 5,389,649 74,801,777 84,449,789 6,765% 5,389,649 74,801,776 6,765% 5,713,028 74,887,783 6,765% 6,765% 6,055,810 75,832,67 100,581,050 6,765% 6,419,159 75 100,581,050 6,765% 6,419,159 75 100,581,050 6,765% 6,419,159 75 100,581,050 6,765% 6,419,159 75 113,012,867 6,765% 6,804,308 6,765% 113,012,867 6,765% 7,721,566 7,737,618 126,981,286 6,765% 8,104,040 7,618,875 113,012,867 6,765% 8,104,040 7,618,875 113,012,867 6,765% 8,104,040 7,618,875 113,012,867 6,765% 8,104,040 6,765% 8,104,040 7,618,875 113,012,867 6,765% 8,104,040 6,765% 8,104	2034	ı	4,254,340	75,160,011	6.765%	4,796,769	13,506,970
- 4,509,601 79,669,612 6.765% - 779,669,612 6.765% - 4,780,177 84,449,789 6.765% - 5,066,987 89,516,776 6.765% - 5,066,987 89,516,776 6.765% - 5,066,987 89,516,776 6.765% - 5,086,987 89,516,776 6.765% - 5,086,987 89,516,776 6.765% - 6,034,863 100,681,050 6.765% - 6,034,863 100,681,050 6.765% - 6,034,863 106,615,913 6.765% - 6,396,955 113,012,867 6.765% - 6,396,955 113,012,867 6.765% - 7,187,618 126,981,258 6.765% - 7,618,875 134,600,133 6.765% - 134,600,133 6.765% - 142,676,141 6.765% - 142,676,141 6.765% - 142,676,141 6.765% - 169,929,667 6.765% - 169,929,667 6.765% - 169,929,667 6.765%	- 4,509,601 79,669,612 6,765% 5,084,575 79,669,612 6,765% 5,084,575 79,669,612 6,765% 5,084,575 79,669,612 6,765% 5,084,575 79,699,617 84,449,789 6,765% 5,389,649 79,699,617 84,449,789 6,765% 5,389,649 79,699,616,776 6,765% 5,713,028 79,887,783 6,765% 5,713,028 79,887,783 6,765% 5,713,028 79,887,783 6,765% 6,055,810 79,887,783 6,765% 6,055,810 79,887,783 6,765% 6,419,159 79,887,783 6,765% 6,419,159 79,887,783 6,765% 6,419,159 79,887,783 6,765% 6,419,159 79,887,783 6,765% 6,419,159 79,887,783 6,765% 6,419,159 79,887,783 6,765% 6,419,159 79,887,783 6,765% 6,804,308 79,887,783 70,645,320 79,887,783 70,887,783 6,765% 70,445,320 79,887,783 70,887,783 6,765% 8,104,040 79,787,887 70,887,787 7187,618 126,981,288 6,765% 8,104,040 79,887,787 7187,618 126,981,288 6,765% 8,104,040 79,887,787 7187,618 126,981,288 6,765% 8,104,040 79,105,699 79,105,	2035	1		75,160,011	6.765%	4,796,769	13,506,970
- 73,666,612 6.765% - 4,780,177 84,449,789 6.765% - 5,066,987 89,516,776 6.765% - 5,371,007 94,887,783 6.765% - 5,371,007 94,887,783 6.765% - 5,371,007 94,887,783 6.765% - 6,034,863 106,615,913 6.765% - 100,581,050 6.765% - 103,96,955 113,012,867 6.765% - 6,396,955 113,012,867 6.765% - 113,012,867 6.765% - 113,012,867 6.765% - 113,012,867 6.765% - 113,012,867 6.765% - 114,738,440 6.765% - 126,981,258 6.765% - 126,981,258 6.765% - 126,981,258 6.765% - 126,981,258 6.765% - 126,981,258 6.765% - 126,981,258 6.765% - 126,981,258 6.765% - 126,981,258 6.765% - 126,981,258 6.765% - 126,981,258,710 6.765% - 160,310,912 6.765% - 160,310,912 6.765% - 160,310,912 6.765% - 160,310,912 6.765% - 160,310,912 6.765% - 160,929,667 6.765%	- 79,669,612 6,765% 5,084,575 - 4,780,177 84,449,789 6,765% 5,380,649 - 5,066,987 89,516,776 6,765% 5,713,028 - 5,066,987 89,516,776 6,765% 5,713,028 - 5,371,007 94,887,783 6,765% 6,055,810 - 5,693,267 100,581,050 6,765% 6,419,159 - 100,581,050 6,765% 6,419,159 - 100,581,050 6,765% 6,419,159 - 100,581,050 6,765% 6,419,159 - 100,581,050 6,765% 6,804,308 - 100,581,050 6,765% 6,804,308 - 100,581,050 6,765% 6,804,308 - 100,581,050 6,765% 6,804,308 - 100,581,050 6,765% 6,804,308 - 100,581,050 6,765% 6,804,308 - 100,581,050 6,765% 6,804,308 - 113,012,867 6,765% 7,212,566 - 113,012,867 6,765% 8,104,040 - 119,793,640 6,765% 8,104,040 - 119,793,640 6,765% 8,590,282 - 126,981,258 6,765% 8,590,282 - 144,600,133 6,765% 8,590,282 - 142,676,141 6,765% 9,652,041 - 151,236,710 6,765% 10,231,163 - 10,195,774 180,125,341 6,765% 11,495,735	2036	1	4,509,601	79,669,612	6.765%	5,084,575	14,317,388
- 4,780,177 84,449,789 6.765% - 5,066,987 89,516,776 6.765% - 5,371,007 94,887,783 6.765% - 5,371,007 94,887,783 6.765% - 6,034,863 106,615,913 6.765% - 6,034,863 106,615,913 6.765% - 6,396,955 113,012,867 6.765% - 113,012,867 6.765% - 113,012,867 6.765% - 113,012,867 6.765% - 113,012,867 6.765% - 113,012,867 6.765% - 113,012,867 6.765% - 114,738,640 6.765% - 126,981,258 6.765% - 126,981,258 6.765% - 126,981,258 6.765% - 126,981,258 6.765% - 126,981,258 6.765% - 126,981,268 6.765% - 126,981,268 6.765% - 126,981,268 6.765% - 126,981,267 6.765% - 160,310,912 6.765% - 160,310,912 6.765% - 160,310,912 6.765% - 160,310,912 6.765% - 160,329,667 6.765%	- 4,780,177	2037	•	' !	79,669,612	6.765%	5,084,575	14,317,388
5,066,987 89,516,776 6,765% - 5,371,007 94,887,783 6,765% - 5,371,007 94,887,783 6,765% - 5,371,007 94,887,783 6,765% - 100,581,050 6,765% - 100,581,050 6,765% - 100,581,050 6,765% - 100,581,050 6,765% - 113,012,867 6,765% - 113,012,867 6,765% - 113,012,867 6,765% - 113,012,867 6,765% - 113,012,867 6,765% - 113,012,867 6,765% - 113,012,867 6,765% - 113,012,867 6,765% - 126,981,258 6,765% - 126,981,258 6,765% - 126,981,258 6,765% - 126,981,258 6,765% - 126,981,258 15,765% - 126,981,258 6,765% - 126,981,258 15,765% - 16,310,912 6,765% - 16,310,912 6,765% - 160,310,912 6,765% - 160,310,912 6,765% - 160,929,667 6,765% - 160,929,667 6,765%	5,066,987 89,516,776 6,765% 5,713,028 - 5,066,987 89,516,776 6,765% 5,713,028 - 94,887,783 6,765% 6,055,810 - 94,887,783 6,765% 6,055,810 - 94,887,783 6,765% 6,055,810 - 100,581,050 6,765% 6,419,159 - 100,581,050 6,765% 6,419,159 - 100,581,050 6,765% 6,419,159 - 100,581,050 6,765% 6,419,159 - 100,581,050 6,765% 6,419,159 - 100,581,050 6,765% 6,804,308 - 100,581,050 6,765% 6,804,308 - 113,012,867 6,765% 7,7212,666 - 113,012,867 6,765% 7,7212,666 - 113,012,867 6,765% 7,745,320 - 113,012,867 6,765% 7,745,320 - 113,012,867 6,765% 7,745,320 - 114,793,640 6,765% 7,745,320 - 115,793,640 6,765% 8,590,282 - 116,981,286 6,765% 8,590,282 - 116,981,286 6,765% 8,590,282 - 1174,000,133 6,765% 8,590,282 - 1174,000,133 6,765% 9,105,699 - 1174,286,710 6,765% 9,652,041 - 117,286,710 6,765% 10,281,163 - 116,310,912 6,765% 10,281,163 - 116,929,567 6,765% 11,495,735	2038		4,780,177	84,449,789	6.765%	5,389,649	15,176,432
- 6,371,007 94,887,783 6.765% - 5,371,007 94,887,783 6.765% - 6,034,863 100,581,050 6.765% - 100,581,050 6.765% - 100,581,050 6.765% - 100,581,050 6.765% - 100,581,050 6.765% - 100,581,050 6.765% - 100,581,050 6.765% - 113,012,867 6.765% - 113,012,867 6.765% - 113,012,867 6.765% - 113,012,867 6.765% - 113,012,867 6.765% - 114,738,440 6.765% - 126,981,258 6.765% - 126,981,258 6.765% - 126,981,258 6.765% - 126,981,258 6.765% - 126,981,258 6.765% - 126,981,258 6.765% - 126,981,258 6.765% - 126,981,258 6.765% - 126,981,258 6.765% - 163,310,912 6.765% - 160,310,912 6.765% - 160,310,912 6.765% - 160,929,667 6.765% - 160,929,567 6.765%	- 89,516,776 6.765% 5,713,028 - 94,887,783 6.765% 6,055,810 - 94,887,783 6.765% 6,055,810 - 94,887,783 6.765% 6,055,810 - 100,581,050 6.765% 6,419,159 - 100,581,050 6.765% 6,419,159 - 100,581,050 6.765% 6,419,159 - 100,195,774 100,581,050 6.765% 6,804,308 - 106,615,913 6.765% 6,804,308 - 113,012,867 6.765% 7,212,566 - 113,012,867 6.765% 7,645,320 - 119,793,640 6.765% 7,645,320 - 119,793,640 6.765% 8,104,040 - 7,187,618 126,981,258 6.765% 8,104,040 - 7,618,875 126,981,258 6.765% 8,590,282 - 134,600,133 6.765% 9,105,699 - 142,676,141 6.765% 9,105,699 - 142,676,141 6.765% 9,105,699 - 142,676,141 6.765% 9,105,699 - 142,676,141 6.765% 9,105,699 - 142,676,141 6.765% 9,105,699 - 142,676,141 6.765% 9,105,311,63 - 160,310,912 6.765% 10,231,163 - 160,310,912 6.765% 11,495,735 - 160,329,567 6.765% 11,495,735	2040	1	5.066.987	89.516.776	6.765%	5,713,028	16.087,018
- 5,371,007 94,887,783 6.765% - 94,887,783 6.765% - 100,581,050 6.765% - 100,581,050 6.765% - 100,581,050 6.765% - 100,581,050 6.765% - 100,581,050 6.765% - 100,581,050 6.765% - 113,012,867 6.765% - 113,012,867 6.765% - 113,012,867 6.765% - 113,012,867 6.765% - 113,012,867 6.765% - 113,012,867 6.765% - 114,738,440 6.765% - 7,187,618 126,981,258 6.765% - 126,981,258 6.765% - 126,981,258 6.765% - 126,981,258 6.765% - 126,981,258 6.765% - 126,981,258 6.765% - 126,981,258 6.765% - 126,981,258 6.765% - 160,310,912 6.765% - 160,310,912 6.765% - 160,310,912 6.765% - 160,310,912 6.765% - 160,929,667 6.765% - 160,929,567 6.765%	- 5,371,007 94,887,783 6,765% 6,055,810 - 94,887,783 6,765% 6,055,810 - 94,887,783 6,765% 6,055,810 - 100,581,050 6,765% 6,419,159 - 100,581,050 6,765% 6,419,159 - 106,615,913 6,765% 6,419,159 - 106,615,913 6,765% 6,804,308 - 106,615,913 6,765% 6,804,308 - 113,012,867 6,765% 7,212,566 - 113,012,867 6,765% 7,212,566 - 113,012,867 6,765% 7,645,320 - 113,012,867 6,765% 8,104,040 - 126,981,258 6,765% 8,104,040 - 126,981,258 6,765% 8,104,040 - 126,981,258 6,765% 8,104,040 - 126,981,258 6,765% 8,104,040 - 126,981,258 6,765% 8,104,040 - 126,981,258 6,765% 8,590,282 - 134,600,133 6,765% 8,590,282 - 142,676,141 6,765% 9,105,699 - 142,676,141 6,765% 9,105,699 - 161,236,710 6,765% 10,231,163 - 9,618,655 199,22,567 6,765% 11,495,735 - 169,929,567 6,765% 11,495,735	2041	1		89,516,776	6.765%	5,713,028	16,087,018
- 94,887,783 6,765% - 5,693,267 100,581,050 6,765% - 100,581,050 6,765% - 6,034,863 106,615,913 6,765% - 6,396,955 113,012,867 6,765% - 6,396,955 113,012,867 6,765% - 113,012,867 6,765% - 113,012,867 6,765% - 113,012,867 6,765% - 113,012,867 6,765% - 114,738,440 6,765% - 7,618,875 113,600,133 6,765% - 126,981,258 6,765% - 126,981,258 6,765% - 126,981,258 6,765% - 126,981,258 6,765% - 126,981,258 6,765% - 126,981,258 6,765% - 126,981,258 6,765% - 126,981,258 6,765% - 160,310,912 6,765% - 160,310,912 6,765% - 160,929,667 6,765% - 160,929,67 6,765% - 160,929,67 6,765%	- 5,693,267 100,81,050 6,765% 6,055,810 - 100,81,050 6,765% 6,0419,159 - 100,81,050 6,765% 6,419,159 - 100,91,050 6,765% 6,419,159 - 100,91,050 6,765% 6,419,159 - 100,91,05,774 180,12,867 6,765% 6,804,308 - 113,012,867 6,765% 7,212,566 - 113,012,867 6,765% 7,212,566 - 113,012,867 6,765% 7,212,566 - 113,012,867 6,765% 7,212,566 - 113,012,867 6,765% 7,645,320 - 119,793,640 6,765% 7,645,320 - 119,793,640 6,765% 8,104,040 - 126,981,258 6,765% 8,590,282 - 134,600,133 6,765% 8,590,282 - 142,676,141 6,765% 9,105,699 - 142,676,141 6,765% 9,105,699 - 151,236,710 6,765% 10,231,163 - 10,310,912 6,765% 10,845,033 - 10,195,774 180,125,341 6,765% 11,495,735	2042	•	5,371,007	94,887,783	6.765%	6,055,810	17,052,239
- 5,693,267 100,581,050 6,765% - 100,581,050 6,765% - 100,581,050 6,765% - 100,581,050 6,765% - 103,012,867 6,765% - 113,012,867 6,765% - 113,012,867 6,765% - 113,012,867 6,765% - 113,012,867 6,765% - 113,012,867 6,765% - 113,012,867 6,765% - 113,012,867 6,765% - 113,012,867 6,765% - 113,012,867 6,765% - 114,7618 126,981,258 6,765% - 126,981,258 6,765% - 126,981,258 6,765% - 134,600,133 6,765% - 134,600,133 6,765% - 142,676,141 6,765% - 163,310,912 6,765% - 163,310,912 6,765% - 160,310,912 6,765% - 160,929,667 6,765% - 160,929,667 6,765%	- 5,693,267 100,581,050 6,765% 6,419,159 - 100,581,050 6,765% 6,419,159 - 100,581,050 6,765% 6,419,159 - 100,581,050 6,765% 6,419,159 - 100,581,050 6,765% 6,804,308 - 100,511,2,867 6,765% 7,212,566 - 113,012,867 6,765% 7,212,566 - 113,012,867 6,765% 7,212,566 - 113,012,867 6,765% 7,212,566 - 113,012,867 6,765% 7,645,320 - 119,793,640 6,765% 8,104,040 - 126,981,258 6,765% 8,104,040 - 126,981,258 6,765% 8,104,040 - 126,981,258 6,765% 8,104,040 - 126,981,258 6,765% 8,104,040 - 126,981,258 6,765% 8,590,282 - 134,600,133 6,765% 8,590,282 - 142,676,141 6,765% 9,105,699 - 161,236,710 6,765% 9,652,041 - 160,310,912 6,765% 10,845,033 - 160,310,912 6,765% 10,845,033 - 160,195,774 180,125,341 6,765% 11,495,735	2043	1	•	94,887,783	6.765%	6,055,810	17,052,239
- 6,034,863 100,581,100 6.765% - 6,396,955 113,012,867 6.765% - 6,396,955 113,012,867 6.765% - 6,780,772 119,793,640 6.765% - 7,187,618 126,981,258 6.765% - 7,187,618 126,981,258 6.765% - 134,600,133 6.765% - 134,600,133 6.765% - 134,600,133 6.765% - 142,676,141 6.765% - 151,236,710 6.765% - 151,236,710 6.765% - 163,310,912 6.765% - 160,310,912 6.765% - 160,310,912 6.765% - 160,929,667 6.765% - 160,929,67 6.765%	- 6,034,863 106,615,913 6,765% 6,804,308 6,804,308 6,396,955 113,012,867 6,765% 6,804,308 6,396,955 113,012,867 6,765% 7,212,566 6,780,772 119,793,640 6,765% 7,212,566 7,485,320 6,765% 7,187,618 126,981,258 6,765% 8,104,040 7,618,875 134,600,133 6,765% 8,590,282 8,760,008 142,676,141 6,765% 9,105,699 8,500,588 10,742,03 110,231,163 6,765% 10,345,033 6,765% 9,105,699 8,104,040 6,765% 9,105,699 8,500,588 113,236,710 6,765% 9,105,699 9,105,699 6,765% 9,105,699 9,105,699 6,765% 10,345,033 6,765% 10,345,033 6,765% 11,495,735 6,765% 11,495,735 6,765% 11,495,735 6,765% 11,495,735	2044	1	5,693,267	100,581,050	6.765%	6,419,159	18,075,373
6,396,955 113,012,867 6,765% 6,396,955 113,012,867 6,765% 6,780,772 119,793,640 6,765% 113,012,867 6,765% 113,012,867 6,765% 114,019,793,640 6,765% 115,793,640 6,765% 116,793,640 6,765% 117,187,618 126,981,258 6,765% 117,187,618 142,601,133 6,765% 117,187,601,133 6,765% 117,008 142,676,141 6,765% 117,286,710 6,765% 117,286,710 6,765% 117,286,710 6,765% 117,286,710 6,765% 117,286,710 6,765% 117,286,710 6,765% 118,929,67 6,765% 119,793,67 169,929,67 6,765% 110,195,774 180,125,341 6,765%	- 0,034,030 100,015,913 0.783% 0,044,308	2045	1	, 000 0	100,581,050	6.765%	6,419,159	18,075,373
- 6,396,955 113,012,867 6.765% - 6,780,772 119,793,640 6.765% - 1,13,012,867 6.765% - 1,13,012,867 6.765% - 1,19,793,640 6.765% - 1,18,75 124,600,133 6.765% - 7,618,875 134,600,133 6.765% - 126,981,258 6.765% - 142,676,141 6.765% - 142,676,141 6.765% - 142,676,141 6.765% - 151,236,710 6.765% - 151,236,710 6.765% - 160,310,912 6.765% - 160,310,912 6.765% - 160,329,67 6.765% - 160,929,67 6.765% - 160,929,67 6.765%	- 6,396,955 113,012,867 6,765% 7,212,566 - 113,012,867 6,765% 7,212,566 - 113,012,867 6,765% 7,645,320 - 119,793,640 6,765% 7,645,320 - 119,793,640 6,765% 7,645,320 - 119,793,640 6,765% 8,104,040 - 126,981,258 6,765% 8,104,040 - 126,981,258 6,765% 8,104,040 - 126,981,258 6,765% 8,104,040 - 126,981,258 6,765% 8,104,040 - 126,981,258 6,765% 8,104,040 - 126,981,258 6,765% 8,104,040 - 126,981,258 6,765% 8,104,040 - 126,981,258 151,236,710 6,765% 9,652,041 - 151,236,710 6,765% 9,652,041 - 160,310,912 6,765% 10,231,163 - 160,310,912 6,765% 10,845,033 - 169,929,567 6,765% 11,495,735	2040	•	6,034,863	100,013,913	0.705%	6,804,308	19, 109,880
6,780,772 113,012,867 6,765% - 6,780,772 119,793,640 6,765% - 7,187,618 126,981,258 6,765% - 7,618,875 134,600,133 6,765% - 8,076,008 142,676,141 6,765% - 8,506,568 15,1286,710 6,765% - 151,236,710 6,765% - 9,074,203 160,310,912 6,765% - 10,195,774 180,125,341 6,765%	- 113,012,867 6,765% 7,212,566 6,765% 7,645,320	2047		6.396.955	113.012.867	6.765%	6,804,308	19,159,895
- 6,780,772 119,793,640 6.765% - 119,793,640 6.765% - 7,187,618 126,981,258 6.765% - 126,981,258 6.765% - 7,618,875 134,600,133 6.765% - 8,076,008 142,676,141 6.765% - 142,676,141 6.765% - 15,236,710 6.765% - 151,236,710 6.765% - 151,236,710 6.765% - 160,310,912 6.765% - 160,310,912 6.765% - 160,329,67 6.765% - 160,912,5341 6.765%	- 6,780,772 119,793,640 6,765% 7,645,320 - 119,793,640 6,765% 7,645,320 - 119,793,640 6,765% 7,645,320 - 119,793,640 6,765% 7,645,320 - 126,981,258 6,765% 8,104,040 - 126,981,258 6,765% 8,104,040 - 126,981,258 6,765% 8,104,040 - 124,600,133 6,765% 8,590,282 - 124,600,133 6,765% 9,105,699 - 124,600,133 6,765% 9,105,699 - 124,600,133 6,765% 9,105,699 - 121,236,710 6,765% 9,652,041 - 120,21,163 - 160,310,912 6,765% 10,231,163 - 160,310,912 6,765% 10,231,163 - 160,310,912 6,765% 10,845,033 - 169,929,567 6,765% 11,495,735	2049	1		113,012,867	6.765%	7,212,566	20,309,489
- 7,187,618 126,991,258 6,765% - 7,187,618 126,991,258 6,765% - 126,991,258 6,765% - 7,618,875 134,600,133 6,765% - 134,600,133 6,765% - 142,676,141 6,765% - 142,676,141 6,765% - 142,676,141 6,765% - 151,236,710 6,765% - 9,074,203 160,310,912 6,765% - 10,195,774 180,125,341 6,765%	- 7,187,618 126,981,258 6.765% 7,645,320 - 7,187,618 126,981,258 6.765% 8,104,040 - 156,981,258 6.765% 8,104,040 - 156,981,258 6.765% 8,104,040 - 134,600,133 6.765% 8,590,282 - 8,076,008 142,676,141 6.765% 9,105,699 - 142,676,141 6.765% 9,105,699 - 142,676,141 6.765% 9,105,699 - 142,676,141 6.765% 9,652,041 - 142,236,710 6.765% 9,652,041 - 151,236,710 6.765% 9,652,041 - 160,310,912 6.765% 10,231,163 - 160,310,912 6.765% 10,845,033 - 169,929,567 6.765% 11,495,735	2050	•	6,780,772	119,793,640	6.765%	7,645,320	21,528,058
- 7,187,618 126,981,258 6.765% - 126,981,258 6.765% - 7,618,875 134,600,133 6.765% - 134,600,133 6.765% - 134,600,133 6.765% - 142,676,141 6.765% - 142,676,141 6.765% - 9,074,203 160,310,912 6.765% - 9,618,655 169,929,567 6.765% - 10,195,774 180,125,341 6.765%	- 7,187,618 126,981,258 6,765% 8,104,040 - 126,981,258 6,765% 8,104,040 - 126,981,258 6,765% 8,104,040 - 126,981,258 6,765% 8,104,040 - 134,600,133 6,765% 8,500,282 - 134,600,133 6,765% 9,105,699 - 142,676,141 6,765% 9,105,699 - 142,676,141 6,765% 9,105,699 - 142,676,141 6,765% 9,652,041 - 151,236,710 6,765% 9,652,041 - 151,236,710 6,765% 10,231,163 - 160,310,912 6,765% 10,231,163 - 160,310,912 6,765% 10,231,163 - 160,310,912 6,765% 10,845,033 - 10,195,774 180,125,341 6,765% 11,495,735	2051	•	•	119,793,640	6.765%	7,645,320	21,528,058
- 7,618,875 134,600,133 6.765% - 7,618,875 134,600,133 6.765% - 134,600,133 6.765% - 134,600,133 6.765% - 142,676,141 6.765% - 142,676,141 6.765% - 151,236,710 6.765% - 9,074,203 160,310,912 6.765% - 160,310,912 6.765% - 9,618,655 169,929,67 6.765% - 10,195,774 180,125,341 6.765%	- 126,947,258 6,765% 8,104,040 - 7,618,875 134,600,133 6,765% 8,590,282 - 8,076,008 142,676,141 6,765% 9,105,699 - 142,676,141 6,765% 9,105,699 - 142,676,141 6,765% 9,105,699 - 142,676,141 6,765% 9,105,699 - 142,676,141 6,765% 9,652,041 - 151,236,710 6,765% 9,652,041 - 151,236,710 6,765% 10,231,163 - 160,310,912 6,765% 10,231,163 - 160,310,912 6,765% 10,231,163 - 169,929,567 6,765% 11,495,735	2052	•	7,187,618	126,981,258	6.765%	8,104,040	22,819,742
- 7,018,075 134,000,133 0.765% - 134,600,133 6.765% - 142,676,141 6.765% - 142,676,141 6.765% - 142,236,710 6.766% - 151,236,710 6.766% - 9,074,203 160,310,912 6.765% - 9,618,655 169,929,567 6.765% - 10,195,774 180,125,341 6.765%	- 7,010,673 134,600,133 0,703% 8,590,282 - 134,600,133 6,765% 8,590,282 - 134,600,133 6,765% 8,590,282 - 142,676,141 6,765% 9,105,699 - 142,676,141 6,765% 9,105,699 - 142,676,141 6,765% 9,652,041 - 151,236,710 6,765% 9,652,041 - 151,236,710 6,765% 10,231,163 - 160,310,912 6,765% 10,231,163 - 160,310,912 6,765% 10,231,163 - 160,310,912 6,765% 10,231,163 - 169,929,567 6,765% 11,495,735 - 10,195,774 180,125,341 6,765% 11,495,735	2053	1	, 750 040	126,981,258	6.765%	8,104,040	22,819,742
8,076,008 142,676,141 6.765% - 142,676,141 6.765% - 142,676,141 6.765% - 151,236,710 6.765% - 151,236,710 6.765% - 9,074,203 160,310,912 6.765% - 9,618,655 169,292,67 6.765% - 10,195,774 180,125,341 6.765%	- 8,076,008 142,676,141 6.766% 9,105,699 - 142,676,141 6.765% 9,105,699 - 142,676,141 6.765% 9,105,699 - 142,676,141 6.765% 9,105,699 - 151,236,710 6.765% 9,652,041 - 151,236,710 6.765% 9,652,041 - 151,236,710 6.765% 10,231,163 - 160,310,912 6.765% 10,231,163 - 160,310,912 6.765% 10,231,163 - 169,929,567 6.765% 10,845,033 - 169,929,567 6.765% 11,495,735	2054		6/0,010,/	134,600,133	6.765%	8 590 282	24,186,927
- 142,676,141 6.765% - 8,560,568 151,236,710 6.765% - 151,236,710 6.765% - 9,074,203 160,310,912 6.765% - 160,310,912 6.765% - 9,618,655 169,292,667 6.765% - 10,195,774 180,125,341 6.765%	- 142,676,141 6.765% 9,105,699 - 8,560,568 151,236,710 6.765% 9,652,041 - 151,236,710 6.765% 9,652,041 - 151,236,710 6.765% 9,652,041 - 151,236,710 6.765% 10,231,163 - 160,310,912 6.765% 10,231,163 - 160,310,912 6.765% 10,231,163 - 169,929,567 6.765% 10,845,033 - 10,195,774 180,125,341 6.765% 11,495,735	2056	1	8,076,008	142,676,141	6.765%	9,105,699	25,640,262
- 8,560,568 151,236,710 6.765% - 151,236,710 6.765% - 9,074,203 160,310,912 6.765% - 160,310,912 6.765% - 9,618,655 169,929,567 6.765% - 10,195,774 180,125,341 6.765%	- 8,560,568 151,236,710 6.765% 9,652,041 - 151,236,710 6.765% 9,652,041 - 9,074,203 160,310,912 6.765% 10,231,163 - 160,310,912 6.765% 10,231,163 - 160,310,912 6.765% 10,231,163 - 160,929,567 6.765% 10,845,033 - 169,929,567 6.765% 11,495,735 - 120,591,572	2057	•		142,676,141	6.765%	9,105,699	25,640,262
- 151,236,710 6.765% - 9,074,203 160,310,912 6.765% - 160,310,912 6.765% - 9,618,655 169,929,567 6.755% - 10,195,774 180,125,341 6.765%	- 151,236,710 6.765% 9,652,041 - 9,074,203 160,310,912 6.765% 10,231,163 - 160,310,912 6.765% 10,231,163 - 160,310,912 6.765% 10,231,163 - 169,929,567 6.765% 10,845,033 - 169,929,567 6.765% 11,495,735 - 10,195,774 180,125,341 6.765% 11,495,735	2058	1	8,560,568	151,236,710	6.765%	9,652,041	27,178,678
- 9,074,203 16,310,912 6.765% - 160,310,912 6.765% - 9,618,655 169,929,567 6.765% - 10,195,774 180,125,341 6.765%	- 9,074,203 160,310,912 6,765% 10,231,163 - 160,310,912 6,765% 10,231,163 - 160,310,912 6,765% 10,231,163 - 169,929,567 6,765% 10,845,033 - 10,195,774 180,125,341 6,765% 11,495,735 220 120,591,572	2059	•	•	151,236,710	6.765%	9,652,041	27,178,678
- 160,310,912 6.765% - 9,618,655 169,929,567 6.765% - 169,929,567 6.765% - 10,195,774 180,125,341 6.765%	- 160,310,912 6,765% 10,231,163 - 9,618,655 169,929,567 6,765% 10,845,033 - 169,929,567 6,765% 10,845,033 - 10,195,774 180,125,341 6,765% 11,495,735 220 120,591,572	2060	1	9,074,203	160,310,912	6.765%	10,231,163	28,809,399
- 9,618,655 183,829,567 6.765% - 169,929,567 6.765% - 10,195,774 180,125,341 6.765%	9,618,655 169,829,567 6,765% 10,845,033 - 169,929,567 6,765% 10,195,774 180,125,341 6,765% 11,495,735 220 120,591,572	2061	•	1 1	160,310,912	6.765%	10,231,163	28,809,399
- 10,195,774 180,125,341 6.765% - 10,195,774 180,125,341	- 10,195,774 180,125,341 6,765% 11,495,735	2062	1	9,618,655	169,929,567	6.765%	10,845,033	30,537,962
0,001.0 1+0,021.001 +11,01.01	220 120,591,572	2002	•	10 195 777	180,929,067	6.765%	11,045,055	30,337,302
	. 520	4004	1	10,180,7	100,120,041	0.00.00	7,760,700	32,010,240
520		Total	220	120,591,572				

1. Vacant

Welty Ridge Metropolitan District No. 1 Revenue

000000000	3333733700	000000000000000000000000000000000000000	<i>୵</i> ୵୵୵ଌଌଌଌୢଌ୵୵ଌୄଌ୰୰																				
				0 (852) (2,919) (6,172) (9,569) (10,143) (10,143) (10,143) (10,752) (11,397) (11,397)	0 (852) (2,919) (6,172) (9,569) (10,143) (10,143) (10,752) (10,752) (11,397) (11,397) (12,080)	0 (852) (2,919) (6,172) (9,569) (10,143) (10,752) (10,752) (11,397) (11,397) (12,080) (12,080)	0 (852) (2,919) (6,172) (9,027) (9,569) (10,143) (10,752) (10,752) (11,397) (11,397) (12,080) (12,080) (12,080) (12,805) (13,574)	0 (852) (2,919) (6,172) (9,569) (10,143) (10,143) (10,752) (10,752) (11,397) (12,080) (12,080) (12,080) (12,080) (13,574) (13,805) (13,574)	0 (852) (2,919) (6,172) (9,569) (10,143) (10,143) (10,752) (10,752) (10,752) (11,397) (11,397) (12,080) (12,080) (12,080) (12,080) (12,080) (13,574) (14,388) (14,388)	(852) (2,919) (6,172) (9,569) (9,569) (10,143) (10,143) (10,143) (10,752) (10,752) (10,752) (10,752) (10,752) (10,752) (10,752) (10,752) (11,397) (12,080) (12,080) (12,080) (12,080) (12,080) (12,080) (12,080) (13,574) (13,574) (14,388) (15,551)	0 (2,919) (2,172) (9,172) (9,172) (9,569) (10,143) (10,752) (10,752) (10,752) (10,752) (10,752) (10,752) (10,752) (10,752) (10,397) (12,805) (12,805) (12,805) (13,574) (14,388) (14,388) (14,388) (15,551) (15,551) (15,551)	(852) (2,919) (6,172) (9,027) (9,569) (10,143) (10,143) (10,143) (10,752) (10,752) (10,752) (10,752) (10,752) (11,397) (12,805) (12,805) (12,805) (12,805) (12,805) (12,805) (12,805) (12,805) (12,805) (12,805) (12,805) (12,805) (12,805) (12,805) (12,805) (12,805) (13,574) (14,388) (14,388) (16,166) (16,166)	0 (2,919) (2,919) (6,172) (9,569) (10,143) (10,143) (10,143) (10,752) (10,752) (10,752) (11,397) (12,080) (12,805) (12,805) (12,805) (13,574) (13,574) (14,388) (14,388) (15,251) (16,166) (16,136) (17,136)	(852) (2,919) (6,172) (9,027) (9,569) (10,143) (10,752) (10,752) (10,752) (11,397) (12,080) (12,080) (12,080) (13,574) (14,388) (14,388) (14,388) (16,166) (17,136) (17,136) (17,136) (17,136) (17,136)	0 (2,919) (6,172) (9,027) (9,569) (10,143) (10,752) (10,752) (10,752) (10,752) (11,397) (12,805) (12,805) (13,574) (13,574) (14,388) (14,388) (14,388) (15,251) (16,166) (17,136) (17,136) (17,136) (17,136) (17,136) (18,165) (18,165)	(2,019) (2,019) (6,172) (9,569) (9,569) (10,143) (10,143) (10,752) (10,752) (10,752) (11,397) (12,805) (12,805) (12,805) (12,805) (12,805) (12,805) (12,805) (12,805) (12,805) (12,805) (12,805) (12,805) (12,554) (16,166) (16,166) (16,166) (16,166) (16,166) (16,166) (16,166) (16,166) (17,136) (17,136) (18,165) (19,254) (19,254)	0 (2,919) (6,172) (9,569) (9,569) (10,143) (10,143) (10,752) (10,752) (10,752) (10,752) (11,397) (12,805) (12,805) (12,805) (12,805) (12,805) (12,805) (12,805) (12,805) (12,805) (12,805) (12,805) (12,805) (12,805) (12,805) (12,551) (16,166) (16,166) (16,166) (16,166) (16,166) (16,166) (16,166) (16,166) (16,166) (16,136) (16,166) (16,1	0 (2,919) (2,119) (6,172) (9,569) (9,569) (10,143) (10,143) (10,143) (10,143) (11,397) (12,080) (12,080) (12,51) (15,251) (15,251) (16,166) (16,166) (16,166) (17,136) (17,136) (18,165) (18,165) (19,254) (19,254) (20,410) (20,410) (21,634)	0 (2,919) (6,172) (9,569) (9,569) (10,143) (10,143) (10,752) (10,752) (10,752) (10,752) (10,752) (10,752) (10,752) (12,805) (12,805) (12,805) (12,805) (13,574) (13,574) (14,388) (15,251) (16,166) (16,166) (16,166) (16,166) (17,136) (17,136) (17,136) (18,165) (18,165) (19,254) (19,254) (19,254) (19,254) (19,254) (19,254) (19,254) (19,254) (19,254) (19,254) (19,254) (19,254) (19,264) (19,264) (19,264)	(2,919) (2,919) (6,172) (9,569) (9,569) (10,143) (10,752) (10,752) (10,752) (10,752) (10,752) (10,752) (10,752) (10,752) (11,397) (12,805) (12,805) (12,805) (13,574) (13,574) (14,388) (15,251) (16,166) (16,166) (17,136) (17,136) (18,165) (18,165) (18,165) (18,165) (18,165) (18,165) (18,165) (18,165) (18,165) (18,165) (18,165) (18,163)	(2,919) (2,919) (6,172) (9,569) (9,569) (10,143) (10,143) (10,143) (10,752) (10,752) (10,752) (10,752) (11,397) (12,080) (12,080) (12,805) (13,574) (13,574) (14,388) (15,251) (16,166) (16,166) (17,136) (17,136) (17,136) (17,136) (18,165) (18,165) (18,165) (18,165) (18,165) (18,165) (18,165) (18,165) (18,165) (18,163)	(2,019) (2,019) (6,172) (9,569) (10,143) (10,143) (10,143) (10,143) (10,143) (10,143) (10,143) (10,143) (10,143) (11,397) (12,805) (12,805) (12,805) (12,805) (13,574) (13,574) (14,388) (14,388) (16,166) (16,166) (16,166) (16,166) (17,136	(852) (2,919) (6,172) (9,027) (9,569) (10,143) (10,143) (10,752) (10,752) (10,752) (10,752) (11,397) (12,805) (12,805) (12,805) (13,574) (14,388) (14,388) (14,388) (14,388) (16,166) (16,166) (16,166) (17,136) (16,166) (17,136) (16,1634) (19,254) (19,254) (20,410) (20,410) (22,932) (22,932) (25,767)
- 0000	- 44466	- 444666	- 4446666	- 4446666666	- ~ ~ ~ ~ ~ ~ ~ ~ ~ ~ ~ ~ ~ ~ ~ ~ ~ ~ ~	- ~ ~ ~ ~ ~ ~ ~ ~ ~ ~ ~ ~ ~ ~ ~ ~ ~ ~ ~	- u a a a a a a a a a a a a a a	- U U U W W W W W W W W W A 4 4	- 0000000000000004444	- u u u u u u u u u u u u u u 4 4 4 4 4	- u u u u u u u u u u u u u u u u u u u	- uuuu oo oo oo oo oo oo a a a a a a a a	- u u u u u u u u u u u u u u u u u u u	- u u u u u u u u u u u u u u u u u u u									8,757 18,757 18,516 28,707 28,707 30,429 30,429 30,429 32,255 34,190 36,241 36,241 36,241 36,241 40,721 40,721 40,721 40,721 40,721 40,721 40,721 40,721 40,721 40,721 40,721 40,721 61,229 64,903 66,797 72,925 77,763
																							$egin{array}{c} & & & & & & & & & & & & & & & & & & &$
																							$rac{1}{8}$ $rac{1}{2}$ $ra$
																							<u>// // // // // // // // // // // // // </u>
																							28,707 30,429 30,429 32,255 32,255 32,255 34,190 36,241 36,241 36,241 36,241 36,241 36,241 36,241 36,241 36,241 46,721 46,499 48,499 48,499 51,409 51,409 51,409 51,409 61,229 64,903 64,903 64,903 64,903 64,903 64,903 66,797 72,925 77,300
																							28,707 30,429 30,429 32,255 32,255 34,190 34,190 36,241 36,241 36,241 36,241 40,721 40,721 40,721 40,721 40,721 41,409 51,409 51,409 51,409 51,763 61,229 61,229 64,903 64,903 64,903 64,903 64,903 64,903 64,903 64,903 64,903 64,903 64,903 64,903 64,903
	30,429	30,429 30,429 32,255 32,555	30,429 30,255 32,255 34,190	30,429 30,2429 32,255 32,255 34,190 36,241	30,429 30,429 32,255 32,255 34,190 34,190 36,241 36,241	30,429 30,429 32,255 34,190 34,190 36,241 36,241 36,241	30,429 30,429 32,255 34,190 34,190 36,241 36,241 38,416 40,721	30,429 30,429 32,255 34,190 34,190 36,241 36,241 38,416 40,721 40,721	30,429 30,429 32,255 34,190 34,190 36,241 36,241 36,241 40,721 40,721 43,164	30,429 30,429 32,255 34,190 34,190 36,241 36,241 36,241 40,721 40,721 43,164 43,164 43,164	30,429 30,429 32,255 34,190 34,190 36,241 36,241 38,416 40,721 40,721 45,754 45,754 48,499	30,429 30,429 32,255 34,190 36,241 36,241 36,241 40,721 40,721 43,164 45,754 48,499 48,499 48,499	30,429 30,429 32,255 34,190 34,190 36,241 36,241 36,241 40,721 40,721 43,164 45,754 48,499 51,409	30,429 30,429 32,255 34,190 36,241 36,241 40,721 40,721 43,164 43,164 45,754 48,499 51,409 51,409	30,429 30,429 32,255 34,190 34,190 36,241 36,241 40,721 40,721 45,724 45,734 48,499 51,409 54,494 54,494 57,763	30,429 30,429 32,255 34,190 36,241 36,241 40,721 40,721 45,754 48,499 51,409 51,409 51,763	30,429 30,429 32,255 34,190 36,241 36,241 40,721 40,721 45,754 48,499 51,409 51,409 61,229 61,229	30,429 32,255 32,255 34,190 36,241 36,241 40,721 40,721 40,721 48,499 51,409 51,409 61,229 61,229 64,903	30,429 32,255 32,255 34,190 36,241 36,241 40,721 40,721 40,721 48,499 51,409 51,409 61,229 64,903	30,429 30,429 32,255 34,190 36,241 36,241 40,721 40,721 40,721 48,499 51,409 51,409 61,229 61,229 64,903	30,429 30,429 32,255 32,255 34,190 36,241 36,241 40,721 40,721 40,721 40,721 40,721 51,409 51,409 61,229 61,229 64,903 68,797 68,797	30,429 30,429 32,255 34,190 36,241 36,241 40,721 40,721 40,721 48,499 51,409 51,409 61,229 61,229 64,903 68,797 68,797	

Welty Ridge Metropolitan District No. 1 Debt Service

	Series 2024	Series 2034	Total						
			סומו						
Revenue Available for Debt Service	e Dated: 12/1/2024	Dated: 12/1/2034		Annual Surplus	Funds on Hand Used as a Source	Cumulative Balance ¹	Released Revenue	Debt Service Coverage	Senior Debt to Assessed Value
	Par: \$9,230,000 Proj: \$6,607,900	Par. \$16,735,000 Proj: \$7,300,325 Escr. \$8,945,000				\$0			
			0	0	0	0	0	n/a	n/a
	0		0	0	0	0	0	n/a	863%
40,294			0	40,294	0	40,294	0	n/a	252%
147,794			0	147,794	0	188,088	0	n/a	119%
316,951			461,500	(144,549)	0	43,539	0	%69	81%
465,415			461,500	3,915	0	47,454	0	101%	%22
493,580			491,500		0	49,533	0	100%	%22
493,580	000000		490,000	3,580	0	53,113	0	101%	72%
523,434			518,500	4,934	0	58,047	0	101%	71%
523,434	520,500		520,500	2,934	0	60,982	0	101%	%19
555,081		0	552,250	2,831	63,000	0	812	101%	%99
555,081		552,050	552,050	3,031		0	3,031	101%	117%
588,625		585,550	585,550	3,075		0	3,075	101%	116%
588,625		588,000	588,000	, 625		0	, 625	100%	109%
624,183	3	620,300	620,300	3,883		0	3,883	101%	108%
624,183	3	621,550	621,550	2,633		0	2,633	100%	101%
661,874	4	657,650	657,650	4,224		0	4,224	101%	100%
661,874	#	657,550	657,550	4,324		0	4,324	101%	83%
701,826	3	697,300	697,300	4,526		0	4,526	101%	92%
701,826	3	700,700	700,700	1,126		0	1,126	100%	%98
744,176	3	743,800	743,800	376		0	376	100%	84%
744,176	3	740,400	740,400	3,776		0	3,776	101%	78%
789,066	9	786,850	786,850	2,216		0	2,216	100%	%92
789,066	9	786,650	786,650	2,416		0	2,416	100%	%02
836,650		836,150	836,150	200		0	200	100%	%89
836,650		833,850	833,850	2,800		0	2,800	100%	92%
887,089	6	886,250	886,250	839		0	839	100%	%09
887,089	6	886,700	886,700	389		0	386	100%	54%
940,555	2	936,700	936,700	3,855		0	3,855	100%	25%
940,555	2	939,750	939,750	802		0	802	100%	46%
997,228	8	992,200	992,200			0	5,028	101%	44%
997,228	8	992,550	992,550			0	4,678	100%	36%
1,057,302		1,052,300	1,052,300	2,002		0	2005	100%	36%
1,057,302	2	1,054,650	1,054,650	2,652		0	2,652	100%	31%
1,120,980		1,116,250	1,116,250	4,730		0	4,730	100%	28%
1,120,980		1,120,300	1,120,300	089		0	089	100%	23%
1,188,479	6	1,188,450	1,188,450	29		0	29	100%	20%
1,188,479	6	1,183,750	1,183,750	4,729		0	4,729	100%	15%
1,260,027		1,258,300	1,258,300	1,727		0	1,727	100%	11%
1,260,027	_	1,259,700	1,259,700	327		0	327	100%	%2
1,335,869	6	1,333,050	1,333,050	2,819		0	2,819	100%	%0
30,246,633	3,495,750	26.609.250	30.105.000	141.633	63.000		78,633		

Welty Ridge Metropolitan District No. 1 Revenue

	Total	Operat	Operations Mill Levy Revenue	venue	Expense	Total
	Assessed Value in Collection Year	O&M Mill Levy 10.000 Cap 10.000 Target	O&M Mill Levy Collections 99.50%	Specific Ownership Taxes 6.00%	County Treasurer Fee 2.00%	Revenue Available for Operations
2024	0 0	00000	00	0 0	0 0	0
2023	1 070 100	10.000	10 701	089	(914)	11 126
2027	3,667,235	10.000	36,672	2,189	(733)	38,128
2028	7,753,941	10.000	77,539	4,629	(1,551)	80,618
2029	11,340,713	10.000	113,407	6,770	(2,268)	117,909
2030	12,021,155	10.000	120,212	7,177	(2,404)	124,984
2031	12,021,155	10.000	120,212	7,177	(2,404)	124,984
2033	12.742.425	10.000	127.424	7.607	(2,548)	132.483
2034	13,506,970	10.000	135,070	8,064	(2,701)	140,432
2035	13,506,970	10.000	135,070	8,064	(2,701)	140,432
2036	14,317,388	10.000	143,174	8,547	(2,863)	148,858
2037	14,317,388	10.000	143,174	8,547	(2,863)	148,858
2038	15,176,432	10.000	151,764	9,060	(3,035)	157,789
2040	16,087,018	10.000	160,870	9,604	(3,217)	167,257
2041	16,087,018	10.000	160,870	9,604	(3,217)	167,257
2042	17,052,239	10.000	170,522	10,180	(3,410)	
2043	17,052,239	10.000	170,522	10,180	(3,410)	` `
2044	18,075,373	10.000	180,754	10,/91	(3,615)	187,930
2046	19,0,0,0,0	10.000	191,599	11,438	(3,832)	•
2047	19,159,895	10.000	191,599	11,438	(3,832)	199,205
2048	20,309,489	10.000	203,095	12,125	(4,062)	211,158
2049	20,309,489	10.000	203,095	12,125	(4,062)	211,158
2050	21,528,058	10.000	215,281	12,852	(4,306)	223,827
2021	21,328,038	00001	701 866	12,832	(4,306)	223,821
2053	22,819,742	10.000	228,197	13,623	(4,564)	237,257
2054	24,188,927	10.000	241,889	14,441	(4,838)	251,492
2055	24,188,927	10.000	241,889	14,441	(4,838)	251,492
2056	25,640,262	10.000	256,403	15,307	(5,128)	266,582
2057	25,640,262	10.000	256,403	15,307	(5,128)	266,582
2028	27,179,678	0000	271,787	16,226	(5,436)	767,311
2060	28.809.399	10.000	288.094	17.199	(5,436)	292,537
2061	28.809,399	10.000	288.094	17,199	(5,762)	299.531
2062	30,537,962	10.000	305,380	18,231	(6,108)	317,503
2063	30,537,962	10.000	305,380	18,231	(6,108)	317,503
2064	32,370,240	10.000	323,702	19,325	(6,474)	336,553
Total			7,345,051	438,500	(146,901)	7,636,649

SOURCES AND USES OF FUNDS

Welty Ridge Metropolitan District No. 1 Weld County, Colorado

~~~

# **GENERAL OBLIGATION BONDS, SERIES 2024**

Dated Date 12/01/2024 Delivery Date 12/01/2024

| Sources:                  |              |
|---------------------------|--------------|
| Bond Proceeds:            |              |
| Par Amount                | 9,230,000.00 |
|                           | 9,230,000.00 |
| Uses:                     |              |
| Project Fund Deposits:    |              |
| Project Fund              | 6,607,900.00 |
| Other Fund Deposits:      |              |
| Capitalized Interest Fund | 1,384,500.00 |
| Debt Service Reserve Fund | 803,000.00   |
|                           | 2,187,500.00 |
| Cost of Issuance:         |              |
| Other Cost of Issuance    | 250,000.00   |
| Delivery Date Expenses:   |              |
| Underwriter's Discount    | 184,600.00   |
|                           | 9,230,000.00 |

# **BOND SUMMARY STATISTICS**

# Welty Ridge Metropolitan District No. 1 Weld County, Colorado

~~~

Dated Date Delivery Date Last Maturity	12/01/2024 12/01/2024 12/01/2054
Arbitrage Yield True Interest Cost (TIC) Net Interest Cost (NIC) All-In TIC Average Coupon	5.000000% 5.151783% 5.086197% 5.364629% 5.000000%
Average Life (years) Duration of Issue (years)	23.203 13.592
Par Amount Bond Proceeds Total Interest Net Interest Total Debt Service Maximum Annual Debt Service Average Annual Debt Service	9,230,000.00 9,230,000.00 10,708,000.00 10,892,600.00 19,938,000.00 992,250.00 664,600.00
Underwriter's Fees (per \$1000) Average Takedown Other Fee	20.000000
Total Underwriter's Discount	20.000000
Bid Price	98.000000

Bond Component	Par Value	Price	Average Coupon	Average Life
Term Bond Due 2054	9,230,000.00	100.000	5.000%	23.203
	9,230,000.00			23.203
	TIC		All-In TIC	Arbitrage Yield
Par Value + Accrued Interest + Premium (Discount)	9,230,000.00	9,230,0	00.00	9,230,000.00
- Underwriter's Discount- Cost of Issuance Expense- Other Amounts	(184,600.00)	• •	600.00) 000.00)	
Target Value	9,045,400.00	8,795,4	100.00	9,230,000.00
Target Date Yield	12/01/2024 5.151783%		/2024 629%	12/01/2024 5.000000%

BOND PRICING

Welty Ridge Metropolitan District No. 1 Weld County, Colorado

~~~

| Bond Component                              | Maturity<br>Date         | Amount             | Rate                                | Yield            | Price              |
|---------------------------------------------|--------------------------|--------------------|-------------------------------------|------------------|--------------------|
| Term Bond Due 2054:                         |                          |                    |                                     |                  |                    |
| Tomi Bona Bao 200 i.                        | 12/01/2025               |                    | 5.000%                              | 5.000%           | 100.000            |
|                                             | 12/01/2026               |                    | 5.000%                              | 5.000%           | 100.000            |
|                                             | 12/01/2027               |                    | 5.000%                              | 5.000%           | 100.000            |
|                                             | 12/01/2028               |                    | 5.000%                              | 5.000%           | 100.000            |
|                                             | 12/01/2029               |                    | 5.000%                              | 5.000%           | 100.000            |
|                                             | 12/01/2030               | 30,000             | 5.000%                              | 5.000%           | 100.000            |
|                                             | 12/01/2031               | 30,000             | 5.000%                              | 5.000%           | 100.000            |
|                                             | 12/01/2032               | 60,000             | 5.000%                              | 5.000%           | 100.000            |
|                                             | 12/01/2033               | 65,000             | 5.000%                              | 5.000%           | 100.000            |
|                                             | 12/01/2034               | 100,000            | 5.000%                              | 5.000%           | 100.000            |
|                                             | 12/01/2035               | 105,000            | 5.000%                              | 5.000%           | 100.000            |
|                                             | 12/01/2036               | 145,000            | 5.000%                              | 5.000%           | 100.000            |
|                                             | 12/01/2037               | 150,000            | 5.000%                              | 5.000%           | 100.000            |
|                                             | 12/01/2038               | 195,000            | 5.000%                              | 5.000%           | 100.000            |
|                                             | 12/01/2039               | 205,000            | 5.000%                              | 5.000%           | 100.000            |
|                                             | 12/01/2040               | 250,000            | 5.000%                              | 5.000%           | 100.000            |
|                                             | 12/01/2041               | 265,000            | 5.000%                              | 5.000%           | 100.000            |
|                                             | 12/01/2042               | 320,000            | 5.000%                              | 5.000%<br>5.000% | 100.000            |
|                                             | 12/01/2043<br>12/01/2044 | 335,000<br>395,000 | 5.000%<br>5.000%                    | 5.000%           | 100.000<br>100.000 |
|                                             | 12/01/2044               | 410,000            | 5.000%                              | 5.000%           | 100.000            |
|                                             | 12/01/2045               | 480,000            | 5.000%                              | 5.000%           | 100.000            |
|                                             | 12/01/2047               | 500,000            | 5.000%                              | 5.000%           | 100.000            |
|                                             | 12/01/2048               | 575,000            | 5.000%                              | 5.000%           | 100.000            |
|                                             | 12/01/2049               | 605,000            | 5.000%                              | 5.000%           | 100.000            |
|                                             | 12/01/2050               | 685,000            | 5.000%                              | 5.000%           | 100.000            |
|                                             | 12/01/2051               | 720,000            | 5.000%                              | 5.000%           | 100.000            |
|                                             | 12/01/2052               | 810,000            | 5.000%                              | 5.000%           | 100.000            |
|                                             | 12/01/2053               | 850,000            | 5.000%                              | 5.000%           | 100.000            |
|                                             | 12/01/2054               | 945,000            | 5.000%                              | 5.000%           | 100.000            |
|                                             |                          | 9,230,000          |                                     |                  |                    |
| Dated Date<br>Delivery Date<br>First Coupon |                          | 1.                 | 2/01/2024<br>2/01/2024<br>6/01/2025 |                  |                    |
| Par Amount                                  |                          | 9,2                | 30,000.00                           |                  |                    |
| Original Issue Discount                     |                          |                    |                                     |                  |                    |
| Production                                  |                          |                    | 30,000.00                           | 100.0000         |                    |
| Underwriter's Discount                      |                          | (1                 | (184,600.00)                        |                  | 000%)              |
| Purchase Price<br>Accrued Interest          |                          | 9,0                | 9,045,400.00                        |                  | 000%               |
| Net Proceeds                                | 9,0                      | 9,045,400.00       |                                     |                  |                    |

# **NET DEBT SERVICE**

# Welty Ridge Metropolitan District No. 1 Weld County, Colorado

~~~

Period Ending	Principal	Coupon	Interest	Total Debt Service	Capitalized Interest Fund	Net Debt Service
12/01/2025			461,500	461,500	461,500	_
12/01/2026			461,500	461,500	461,500	
12/01/2027			461,500	461,500	461,500	
12/01/2028			461,500	461,500		461,500
12/01/2029			461,500	461,500		461,500
12/01/2030	30,000	5.000%	461,500	491,500		491,500
12/01/2031	30,000	5.000%	460,000	490,000		490,000
12/01/2032	60,000	5.000%	458,500	518,500		518,500
12/01/2033	65,000	5.000%	455,500	520,500		520,500
12/01/2034	100,000	5.000%	452,250	552,250		552,250
12/01/2035	105,000	5.000%	447,250	552,250		552,250
12/01/2036	145,000	5.000%	442,000	587,000		587,000
12/01/2037	150,000	5.000%	434,750	584,750		584,750
12/01/2038	195,000	5.000%	427,250	622,250		622,250
12/01/2039	205,000	5.000%	417,500	622,500		622,500
12/01/2040	250,000	5.000%	407,250	657,250		657,250
12/01/2041	265,000	5.000%	394,750	659,750		659,750
12/01/2042	320,000	5.000%	381,500	701,500		701,500
12/01/2043	335,000	5.000%	365,500	700,500		700,500
12/01/2044	395,000	5.000%	348,750	743,750		743,750
12/01/2045	410,000	5.000%	329,000	739,000		739,000
12/01/2046	480,000	5.000%	308,500	788,500		788,500
12/01/2047	500,000	5.000%	284,500	784,500		784,500
12/01/2048	575,000	5.000%	259,500	834,500		834,500
12/01/2049	605,000	5.000%	230,750	835,750		835,750
12/01/2050	685,000	5.000%	200,500	885,500		885,500
12/01/2051	720,000	5.000%	166,250	886,250		886,250
12/01/2052	810,000	5.000%	130,250	940,250		940,250
12/01/2053	850,000	5.000%	89,750	939,750		939,750
12/01/2054	945,000	5.000%	47,250	992,250		992,250
	9,230,000		10,708,000	19,938,000	1,384,500	18,553,500

BOND DEBT SERVICE

Welty Ridge Metropolitan District No. 1 Weld County, Colorado

~~~

|                          |           |         |                    |                    | Annual          |
|--------------------------|-----------|---------|--------------------|--------------------|-----------------|
| Period<br>Ending         | Principal | Coupon  | Interest           | Debt<br>Service    | Debt<br>Service |
| 06/01/2025               |           |         | 230,750            | 230,750            |                 |
| 12/01/2025               |           |         | 230,750            | 230,750            | 461,500         |
| 06/01/2026               |           |         | 230,750            | 230,750            | 401,500         |
| 12/01/2026               |           |         | 230,750            | 230,750            | 461,500         |
| 06/01/2027               |           |         | 230,750            | 230,750            | 101,000         |
| 12/01/2027               |           |         | 230,750            | 230,750            | 461,500         |
| 06/01/2028               |           |         | 230,750            | 230,750            | .0.,000         |
| 12/01/2028               |           |         | 230,750            | 230,750            | 461,500         |
| 06/01/2029               |           |         | 230,750            | 230,750            | ,               |
| 12/01/2029               |           |         | 230,750            | 230,750            | 461,500         |
| 06/01/2030               |           |         | 230,750            | 230,750            |                 |
| 12/01/2030               | 30,000    | 5.000%  | 230,750            | 260,750            | 491,500         |
| 06/01/2031               |           |         | 230,000            | 230,000            |                 |
| 12/01/2031               | 30,000    | 5.000%  | 230,000            | 260,000            | 490,000         |
| 06/01/2032               |           |         | 229,250            | 229,250            |                 |
| 12/01/2032               | 60,000    | 5.000%  | 229,250            | 289,250            | 518,500         |
| 06/01/2033               |           |         | 227,750            | 227,750            |                 |
| 12/01/2033               | 65,000    | 5.000%  | 227,750            | 292,750            | 520,500         |
| 06/01/2034               |           |         | 226,125            | 226,125            |                 |
| 12/01/2034               | 100,000   | 5.000%  | 226,125            | 326,125            | 552,250         |
| 06/01/2035               |           |         | 223,625            | 223,625            |                 |
| 12/01/2035               | 105,000   | 5.000%  | 223,625            | 328,625            | 552,250         |
| 06/01/2036               |           |         | 221,000            | 221,000            |                 |
| 12/01/2036               | 145,000   | 5.000%  | 221,000            | 366,000            | 587,000         |
| 06/01/2037               |           |         | 217,375            | 217,375            |                 |
| 12/01/2037               | 150,000   | 5.000%  | 217,375            | 367,375            | 584,750         |
| 06/01/2038               | 405.000   | = 0000/ | 213,625            | 213,625            |                 |
| 12/01/2038               | 195,000   | 5.000%  | 213,625            | 408,625            | 622,250         |
| 06/01/2039               | 005 000   | F 0000/ | 208,750            | 208,750            | 000 500         |
| 12/01/2039               | 205,000   | 5.000%  | 208,750            | 413,750            | 622,500         |
| 06/01/2040               | 050.000   | E 0000/ | 203,625            | 203,625            | 657.050         |
| 12/01/2040               | 250,000   | 5.000%  | 203,625            | 453,625            | 657,250         |
| 06/01/2041               | 005.000   | E 0000/ | 197,375            | 197,375            | CEO 750         |
| 12/01/2041<br>06/01/2042 | 265,000   | 5.000%  | 197,375<br>190,750 | 462,375<br>190,750 | 659,750         |
| 12/01/2042               | 320,000   | 5.000%  | 190,750            | 510,750            | 701,500         |
| 06/01/2043               | 320,000   | 3.00070 | 182,750            | 182,750            | 701,300         |
| 12/01/2043               | 335,000   | 5.000%  | 182,750            | 517,750            | 700,500         |
| 06/01/2044               | 000,000   | 0.00070 | 174,375            | 174,375            | 700,000         |
| 12/01/2044               | 395,000   | 5.000%  | 174,375            | 569,375            | 743,750         |
| 06/01/2045               | 000,000   | 0.00070 | 164,500            | 164,500            | 7 10,700        |
| 12/01/2045               | 410,000   | 5.000%  | 164,500            | 574,500            | 739,000         |
| 06/01/2046               | ,         |         | 154,250            | 154,250            | ,               |
| 12/01/2046               | 480,000   | 5.000%  | 154,250            | 634,250            | 788,500         |
| 06/01/2047               |           |         | 142,250            | 142,250            |                 |
| 12/01/2047               | 500,000   | 5.000%  | 142,250            | 642,250            | 784,500         |
| 06/01/2048               |           |         | 129,750            | 129,750            |                 |
| 12/01/2048               | 575,000   | 5.000%  | 129,750            | 704,750            | 834,500         |
| 06/01/2049               |           |         | 115,375            | 115,375            |                 |
| 12/01/2049               | 605,000   | 5.000%  | 115,375            | 720,375            | 835,750         |
| 06/01/2050               |           |         | 100,250            | 100,250            |                 |
| 12/01/2050               | 685,000   | 5.000%  | 100,250            | 785,250            | 885,500         |
| 06/01/2051               |           |         | 83,125             | 83,125             |                 |
| 12/01/2051               | 720,000   | 5.000%  | 83,125             | 803,125            | 886,250         |
| 06/01/2052               | 040.00-   | = 00001 | 65,125             | 65,125             | 0.40.0==        |
| 12/01/2052               | 810,000   | 5.000%  | 65,125             | 875,125            | 940,250         |
| 06/01/2053               | 050.000   | F 6000/ | 44,875             | 44,875             | 000 75-         |
| 12/01/2053               | 850,000   | 5.000%  | 44,875             | 894,875            | 939,750         |
| 06/01/2054               | 045 000   | E 0000/ | 23,625             | 23,625             | 000 050         |
| 12/01/2054               | 945,000   | 5.000%  | 23,625             | 968,625            | 992,250         |
|                          | 9,230,000 |         | 10,708,000         | 19,938,000         | 19,938,000      |
|                          | 5,200,000 |         | 10,700,000         | 10,000,000         | 13,330,000      |
|                          |           |         |                    |                    |                 |

# **CALL PROVISIONS**

Welty Ridge Metropolitan District No. 1
Weld County, Colorado

~~~

GENERAL OBLIGATION BONDS, SERIES 2024

Call Table: CALL

Call Date C	Call Price
12/01/2029	103.00
12/01/2030	102.00
12/01/2031	101.00
12/01/2032	100.00

BOND SOLUTION

Welty Ridge Metropolitan District No. 1 Weld County, Colorado

~~~

| Period<br>Ending | Proposed<br>Principal | Proposed<br>Debt Service | Debt Service<br>Adjustments | Total Adj<br>Debt Service | Revenue<br>Constraints | Unused<br>Revenues | Debt Service<br>Coverage |
|------------------|-----------------------|--------------------------|-----------------------------|---------------------------|------------------------|--------------------|--------------------------|
| 12/01/2025       |                       | 461,500                  | (461,500)                   |                           |                        |                    |                          |
| 12/01/2026       |                       | 461,500                  | (461,500)                   |                           | 40,294                 | 40,294             |                          |
| 12/01/2027       |                       | 461,500                  | (461,500)                   |                           | 147,794                | 147,794            |                          |
| 12/01/2028       |                       | 461,500                  | (101,000)                   | 461,500                   | 316,951                | (144,549)          | 68.68%                   |
| 12/01/2029       |                       | 461,500                  |                             | 461,500                   | 465,415                | 3,915              | 100.85%                  |
| 12/01/2030       | 30,000                | 491,500                  |                             | 491,500                   | 493,580                | 2,080              | 100.42%                  |
| 12/01/2031       | 30,000                | 490,000                  |                             | 490,000                   | 493,580                | 3,580              | 100.73%                  |
| 12/01/2032       | 60,000                | 518,500                  |                             | 518,500                   | 523,434                | 4,934              | 100.95%                  |
| 12/01/2033       | 65,000                | 520,500                  |                             | 520,500                   | 523,434                | 2,934              | 100.56%                  |
| 12/01/2034       | 100,000               | 552,250                  |                             | 552,250                   | 555,081                | 2,831              | 100.51%                  |
| 12/01/2035       | 105,000               | 552,250                  |                             | 552,250                   | 555,081                | 2,831              | 100.51%                  |
| 12/01/2036       | 145,000               | 587,000                  |                             | 587,000                   | 588,625                | 1,625              | 100.28%                  |
| 12/01/2037       | 150,000               | 584,750                  |                             | 584,750                   | 588,625                | 3,875              | 100.66%                  |
| 12/01/2038       | 195,000               | 622,250                  |                             | 622,250                   | 624,183                | 1,933              | 100.31%                  |
| 12/01/2039       | 205,000               | 622,500                  |                             | 622,500                   | 624,183                | 1,683              | 100.27%                  |
| 12/01/2040       | 250,000               | 657,250                  |                             | 657,250                   | 661,874                | 4,624              | 100.70%                  |
| 12/01/2041       | 265,000               | 659,750                  |                             | 659,750                   | 661,874                | 2,124              | 100.32%                  |
| 12/01/2042       | 320,000               | 701,500                  |                             | 701,500                   | 701,826                | 326                | 100.05%                  |
| 12/01/2043       | 335,000               | 700,500                  |                             | 700,500                   | 701,826                | 1,326              | 100.19%                  |
| 12/01/2044       | 395,000               | 743,750                  |                             | 743,750                   | 744,176                | 426                | 100.06%                  |
| 12/01/2045       | 410,000               | 739,000                  |                             | 739,000                   | 744,176                | 5,176              | 100.70%                  |
| 12/01/2046       | 480,000               | 788,500                  |                             | 788,500                   | 789,066                | 566                | 100.07%                  |
| 12/01/2047       | 500,000               | 784,500                  |                             | 784,500                   | 789,066                | 4,566              | 100.58%                  |
| 12/01/2048       | 575,000               | 834,500                  |                             | 834,500                   | 836,650                | 2,150              | 100.26%                  |
| 12/01/2049       | 605,000               | 835,750                  |                             | 835,750                   | 836,650                | 900                | 100.11%                  |
| 12/01/2050       | 685,000               | 885,500                  |                             | 885,500                   | 887,089                | 1,589              | 100.18%                  |
| 12/01/2051       | 720,000               | 886,250                  |                             | 886,250                   | 887,089                | 839                | 100.09%                  |
| 12/01/2052       | 810,000               | 940,250                  |                             | 940,250                   | 940,555                | 305                | 100.03%                  |
| 12/01/2053       | 850,000               | 939,750                  |                             | 939,750                   | 940,555                | 805                | 100.09%                  |
| 12/01/2054       | 945,000               | 992,250                  |                             | 992,250                   | 997,228                | 4,978              | 100.50%                  |
|                  | 9,230,000             | 19,938,000               | (1,384,500)                 | 18,553,500                | 18,659,961             | 106,461            |                          |

### **SOURCES AND USES OF FUNDS**

# Welty Ridge Metropolitan District No. 1 Weld County, Colorado

~~~

GENERAL OBLIGATION REFUNDING AND IMPROVEMENT BONDS, SERIES 2034

Dated Date 12/01/2034 Delivery Date 12/01/2034

Sources:	
Bond Proceeds: Par Amount	16,735,000.00
Other Sources of Funds: Series 2024 Reserve Fund Series 2024 Surplus Fund	803,000.00 63,000.00 866,000.00
	17,601,000.00
Uses:	
Project Fund Deposits: Project Fund	7,300,325.00
Refunding Escrow Deposits: Cash Deposit	8,945,000.00
Other Fund Deposits: Debt Service Reserve Fund	1,072,000.00
Cost of Issuance: Other Cost of Issuance	200,000.00
Delivery Date Expenses: Underwriter's Discount	83,675.00
	17,601,000.00

BOND SUMMARY STATISTICS

Welty Ridge Metropolitan District No. 1 Weld County, Colorado

~~~

| Dated Date<br>Delivery Date<br>Last Maturity                                                                                    | 12/01/2034<br>12/01/2034<br>12/01/2064                                                                          |
|---------------------------------------------------------------------------------------------------------------------------------|-----------------------------------------------------------------------------------------------------------------|
| Arbitrage Yield<br>True Interest Cost (TIC)<br>Net Interest Cost (NIC)<br>All-In TIC<br>Average Coupon                          | 3.000000%<br>3.032382%<br>3.022933%<br>3.110682%<br>3.000000%                                                   |
| Average Life (years)<br>Duration of Issue (years)                                                                               | 21.803<br>15.700                                                                                                |
| Par Amount Bond Proceeds Total Interest Net Interest Total Debt Service Maximum Annual Debt Service Average Annual Debt Service | 16,735,000.00<br>16,735,000.00<br>10,946,250.00<br>11,029,925.00<br>27,681,250.00<br>2,405,050.00<br>922,708.33 |
| Underwriter's Fees (per \$1000)<br>Average Takedown<br>Other Fee                                                                | 5.000000                                                                                                        |
| Total Underwriter's Discount                                                                                                    | 5.000000                                                                                                        |
| Bid Price                                                                                                                       | 99.500000                                                                                                       |

| Bond Component                                                            | Par<br>Value            | Price    | Average<br>Coupon  | Average<br>Life         |
|---------------------------------------------------------------------------|-------------------------|----------|--------------------|-------------------------|
| Term Bond due 2064                                                        | 16,735,000.00           | 100.000  | 3.000%             | 21.803                  |
|                                                                           | 16,735,000.00           |          |                    | 21.803                  |
|                                                                           | TIC                     |          | All-In<br>TIC      | Arbitrage<br>Yield      |
| Par Value<br>+ Accrued Interest<br>+ Premium (Discount)                   | 16,735,000.00           | 16,735,0 | 000.00             | 16,735,000.00           |
| - Underwriter's Discount<br>- Cost of Issuance Expense<br>- Other Amounts | (83,675.00)             | •        | 375.00)<br>000.00) |                         |
| Target Value                                                              | 16,651,325.00           | 16,451,3 | 325.00             | 16,735,000.00           |
| Target Date<br>Yield                                                      | 12/01/2034<br>3.032382% | ,        | /2034<br>682%      | 12/01/2034<br>3.000000% |

# **BOND PRICING**

# Welty Ridge Metropolitan District No. 1 Weld County, Colorado

~~~

Bond Component	Maturity Date	Amount	Rate	Yield	Price
Term Bond due 2064:					
	12/01/2035	50,000	3.000%	3.000%	100.000
	12/01/2036	85,000	3.000%	3.000%	100.000
	12/01/2037	90,000	3.000%	3.000%	100.000
	12/01/2038	125,000	3.000%	3.000%	100.000
	12/01/2039	130,000	3.000%	3.000%	100.000
	12/01/2040	170,000	3.000%	3.000%	100.000
	12/01/2041	175,000	3.000%	3.000%	100.000
	12/01/2042	220,000	3.000%	3.000%	100.000
	12/01/2043	230,000	3.000%	3.000%	100.000
	12/01/2044	280,000	3.000%	3.000%	100.000
	12/01/2045	285,000	3.000%	3.000%	100.000
	12/01/2046	340,000	3.000%	3.000%	100.000
	12/01/2047	350,000	3.000%	3.000%	100.000
	12/01/2048	410,000	3.000%	3.000%	100.000
	12/01/2049	420,000	3.000%	3.000%	100.000
	12/01/2050	485,000	3.000%	3.000%	100.000
	12/01/2051	500,000	3.000%	3.000%	100.000
	12/01/2052	565,000	3.000%	3.000%	100.000
	12/01/2053	585,000	3.000%	3.000%	100.000
	12/01/2054	655,000	3.000%	3.000%	100.000
	12/01/2055	675,000	3.000%	3.000%	100.000
	12/01/2056	755,000	3.000%	3.000%	100.000
	12/01/2057	780,000	3.000%	3.000%	100.000
	12/01/2058	865,000	3.000%	3.000%	100.000
	12/01/2059	895,000	3.000%	3.000%	100.000
	12/01/2060	990,000	3.000%	3.000%	100.000
	12/01/2061	1,015,000	3.000%	3.000%	100.000
	12/01/2062	1,120,000	3.000%	3.000%	100.000
	12/01/2063	1,155,000	3.000%	3.000%	100.000
	12/01/2064	2,335,000	3.000%	3.000%	100.000
		16,735,000			
Dated Date		12	2/01/2034		
Delivery Date			12/01/2034		
First Coupon		06	06/01/2035		
Par Amount Original Issue Discount		16,73	16,735,000.00		
Production		16.7	35 000 00	100.0000	00%
Underwriter's Discount			16,735,000.00 (83,675.00)		00%)
Purchase Price Accrued Interest		16,68	16,651,325.00		00%
Accrued Intere	est				

NET DEBT SERVICE

Welty Ridge Metropolitan District No. 1 Weld County, Colorado

~~~

| Period<br>Ending | Principal  | Coupon | Interest   | Total<br>Debt Service | Debt Service<br>Reserve Fund | Net<br>Debt Service |
|------------------|------------|--------|------------|-----------------------|------------------------------|---------------------|
| 12/01/2035       | 50,000     | 3.000% | 502,050    | 552,050               |                              | 552,050             |
| 12/01/2036       | 85,000     | 3.000% | 500,550    | 585,550               |                              | 585,550             |
| 12/01/2037       | 90,000     | 3.000% | 498,000    | 588,000               |                              | 588,000             |
| 12/01/2038       | 125,000    | 3.000% | 495,300    | 620,300               |                              | 620,300             |
| 12/01/2039       | 130,000    | 3.000% | 491,550    | 621,550               |                              | 621,550             |
| 12/01/2040       | 170,000    | 3.000% | 487,650    | 657,650               |                              | 657,650             |
| 12/01/2041       | 175,000    | 3.000% | 482,550    | 657,550               |                              | 657,550             |
| 12/01/2042       | 220,000    | 3.000% | 477,300    | 697,300               |                              | 697,300             |
| 12/01/2043       | 230,000    | 3.000% | 470,700    | 700,700               |                              | 700,700             |
| 12/01/2044       | 280,000    | 3.000% | 463,800    | 743,800               |                              | 743,800             |
| 12/01/2045       | 285,000    | 3.000% | 455,400    | 740,400               |                              | 740,400             |
| 12/01/2046       | 340,000    | 3.000% | 446,850    | 786,850               |                              | 786,850             |
| 12/01/2047       | 350,000    | 3.000% | 436,650    | 786,650               |                              | 786,650             |
| 12/01/2048       | 410,000    | 3.000% | 426,150    | 836,150               |                              | 836,150             |
| 12/01/2049       | 420,000    | 3.000% | 413,850    | 833,850               |                              | 833,850             |
| 12/01/2050       | 485,000    | 3.000% | 401,250    | 886,250               |                              | 886,250             |
| 12/01/2051       | 500,000    | 3.000% | 386,700    | 886,700               |                              | 886,700             |
| 12/01/2052       | 565,000    | 3.000% | 371,700    | 936,700               |                              | 936,700             |
| 12/01/2053       | 585,000    | 3.000% | 354,750    | 939,750               |                              | 939,750             |
| 12/01/2054       | 655,000    | 3.000% | 337,200    | 992,200               |                              | 992,200             |
| 12/01/2055       | 675,000    | 3.000% | 317,550    | 992,550               |                              | 992,550             |
| 12/01/2056       | 755,000    | 3.000% | 297,300    | 1,052,300             |                              | 1,052,300           |
| 12/01/2057       | 780,000    | 3.000% | 274,650    | 1,054,650             |                              | 1,054,650           |
| 12/01/2058       | 865,000    | 3.000% | 251,250    | 1,116,250             |                              | 1,116,250           |
| 12/01/2059       | 895,000    | 3.000% | 225,300    | 1,120,300             |                              | 1,120,300           |
| 12/01/2060       | 990,000    | 3.000% | 198,450    | 1,188,450             |                              | 1,188,450           |
| 12/01/2061       | 1,015,000  | 3.000% | 168,750    | 1,183,750             |                              | 1,183,750           |
| 12/01/2062       | 1,120,000  | 3.000% | 138,300    | 1,258,300             |                              | 1,258,300           |
| 12/01/2063       | 1,155,000  | 3.000% | 104,700    | 1,259,700             |                              | 1,259,700           |
| 12/01/2064       | 2,335,000  | 3.000% | 70,050     | 2,405,050             | 1,072,000                    | 1,333,050           |
|                  | 16,735,000 |        | 10,946,250 | 27,681,250            | 1,072,000                    | 26,609,250          |

# **BOND DEBT SERVICE**

# Welty Ridge Metropolitan District No. 1 Weld County, Colorado

~~~

Period				Debt	Annual Debt
Ending	Principal	Coupon	Interest	Service	Service
06/01/2035			251,025	251,025	
12/01/2035	50,000	3.000%	251,025	301,025	552,050
06/01/2036			250,275	250,275	
12/01/2036	85,000	3.000%	250,275	335,275	585,550
06/01/2037		/	249,000	249,000	
12/01/2037	90,000	3.000%	249,000	339,000	588,000
06/01/2038	105.000	2.0000/	247,650	247,650	600 000
12/01/2038	125,000	3.000%	247,650	372,650	620,300
06/01/2039 12/01/2039	130,000	3.000%	245,775 245,775	245,775 375,775	621,550
06/01/2040	130,000	3.00070	243,825	243,825	021,000
12/01/2040	170,000	3.000%	243,825	413,825	657,650
06/01/2041	170,000	0.00070	241,275	241,275	007,000
12/01/2041	175,000	3.000%	241,275	416,275	657,550
06/01/2042	-,		238,650	238,650	,,,,,,
12/01/2042	220,000	3.000%	238,650	458,650	697,300
06/01/2043			235,350	235,350	
12/01/2043	230,000	3.000%	235,350	465,350	700,700
06/01/2044			231,900	231,900	
12/01/2044	280,000	3.000%	231,900	511,900	743,800
06/01/2045			227,700	227,700	
12/01/2045	285,000	3.000%	227,700	512,700	740,400
06/01/2046	0.40.000	0.0000/	223,425	223,425	700.050
12/01/2046	340,000	3.000%	223,425	563,425	786,850
06/01/2047	250,000	2.0000/	218,325	218,325	706 650
12/01/2047	350,000	3.000%	218,325	568,325	786,650
06/01/2048 12/01/2048	410,000	3.000%	213,075 213,075	213,075 623,075	836,150
06/01/2049	410,000	3.00070	206,925	206,925	030,130
12/01/2049	420,000	3.000%	206,925	626,925	833,850
06/01/2050	.20,000	0.00070	200,625	200,625	000,000
12/01/2050	485,000	3.000%	200,625	685,625	886,250
06/01/2051			193,350	193,350	
12/01/2051	500,000	3.000%	193,350	693,350	886,700
06/01/2052			185,850	185,850	
12/01/2052	565,000	3.000%	185,850	750,850	936,700
06/01/2053			177,375	177,375	
12/01/2053	585,000	3.000%	177,375	762,375	939,750
06/01/2054	055.000	0.0000/	168,600	168,600	000 000
12/01/2054	655,000	3.000%	168,600	823,600	992,200
06/01/2055	675,000	2.000%	158,775	158,775	000 550
12/01/2055 06/01/2056	675,000	3.000%	158,775	833,775	992,550
12/01/2056	755,000	3.000%	148,650 148,650	148,650 903,650	1,052,300
06/01/2057	, 00,000	0.00070	137,325	137,325	1,002,000
12/01/2057	780,000	3.000%	137,325	917,325	1,054,650
06/01/2058	. 20,000	2.300,0	125,625	125,625	.,,
12/01/2058	865,000	3.000%	125,625	990,625	1,116,250
06/01/2059	,		112,650	112,650	
12/01/2059	895,000	3.000%	112,650	1,007,650	1,120,300
06/01/2060			99,225	99,225	
12/01/2060	990,000	3.000%	99,225	1,089,225	1,188,450
06/01/2061			84,375	84,375	
12/01/2061	1,015,000	3.000%	84,375	1,099,375	1,183,750
06/01/2062	1 100 000	2.0000/	69,150	69,150	1 050 000
12/01/2062	1,120,000	3.000%	69,150	1,189,150	1,258,300
06/01/2063 12/01/2063	1,155,000	3.000%	52,350 52,350	52,350 1,207,350	1,259,700
06/01/2064	1,100,000	5.00070	35,025	35,025	1,239,100
12/01/2064	2,335,000	3.000%	35,025	2,370,025	2,405,050
	2,000,000	0.00070	50,020	2,010,020	
	16,735,000		10,946,250	27,681,250	27,681,250

SUMMARY OF BONDS REFUNDED

Welty Ridge Metropolitan District No. 1 Weld County, Colorado

~~~

| Bond              | Maturity<br>Date | Interest<br>Rate | Par<br>Amount | Call<br>Date | Call<br>Price |
|-------------------|------------------|------------------|---------------|--------------|---------------|
|                   | Dale             | nate             | Amount        | Date         |               |
| Series 2024, 2024 | , TERM54:        |                  |               |              |               |
|                   | 12/01/2035       | 5.000%           | 105,000       | 12/01/2034   | 100.000       |
|                   | 12/01/2036       | 5.000%           | 145,000       | 12/01/2034   | 100.000       |
|                   | 12/01/2037       | 5.000%           | 150,000       | 12/01/2034   | 100.000       |
|                   | 12/01/2038       | 5.000%           | 195,000       | 12/01/2034   | 100.000       |
|                   | 12/01/2039       | 5.000%           | 205,000       | 12/01/2034   | 100.000       |
|                   | 12/01/2040       | 5.000%           | 250,000       | 12/01/2034   | 100.000       |
|                   | 12/01/2041       | 5.000%           | 265,000       | 12/01/2034   | 100.000       |
|                   | 12/01/2042       | 5.000%           | 320,000       | 12/01/2034   | 100.000       |
|                   | 12/01/2043       | 5.000%           | 335,000       | 12/01/2034   | 100.000       |
|                   | 12/01/2044       | 5.000%           | 395,000       | 12/01/2034   | 100.000       |
|                   | 12/01/2045       | 5.000%           | 410,000       | 12/01/2034   | 100.000       |
|                   | 12/01/2046       | 5.000%           | 480,000       | 12/01/2034   | 100.000       |
|                   | 12/01/2047       | 5.000%           | 500,000       | 12/01/2034   | 100.000       |
|                   | 12/01/2048       | 5.000%           | 575,000       | 12/01/2034   | 100.000       |
|                   | 12/01/2049       | 5.000%           | 605,000       | 12/01/2034   | 100.000       |
|                   | 12/01/2050       | 5.000%           | 685,000       | 12/01/2034   | 100.000       |
|                   | 12/01/2051       | 5.000%           | 720,000       | 12/01/2034   | 100.000       |
|                   | 12/01/2052       | 5.000%           | 810,000       | 12/01/2034   | 100.000       |
|                   | 12/01/2053       | 5.000%           | 850,000       | 12/01/2034   | 100.000       |
|                   | 12/01/2054       | 5.000%           | 945,000       | 12/01/2034   | 100.000       |
|                   |                  |                  | 8,945,000     |              |               |

### **ESCROW REQUIREMENTS**

Welty Ridge Metropolitan District No. 1
Weld County, Colorado

~~~

GENERAL OBLIGATION REFUNDING AND IMPROVEMENT BONDS, SERIES 2034

Dated Date 12/01/2034 Delivery Date 12/01/2034

Period Ending	Principal Redeemed	Total
12/01/2034	8,945,000	8,945,000.00
	8,945,000	8,945,000.00

PRIOR BOND DEBT SERVICE

Welty Ridge Metropolitan District No. 1
Weld County, Colorado

~~~

| Period<br>Ending | Principal | Coupon | Interest  | Debt<br>Service |
|------------------|-----------|--------|-----------|-----------------|
| 12/01/2035       | 105,000   | 5.000% | 447,250   | 552,250         |
| 12/01/2036       | 145,000   | 5.000% | 442,000   | 587,000         |
| 12/01/2037       | 150,000   | 5.000% | 434,750   | 584,750         |
| 12/01/2038       | 195,000   | 5.000% | 427,250   | 622,250         |
| 12/01/2039       | 205,000   | 5.000% | 417,500   | 622,500         |
| 12/01/2040       | 250,000   | 5.000% | 407,250   | 657,250         |
| 12/01/2041       | 265,000   | 5.000% | 394,750   | 659,750         |
| 12/01/2042       | 320,000   | 5.000% | 381,500   | 701,500         |
| 12/01/2043       | 335,000   | 5.000% | 365,500   | 700,500         |
| 12/01/2044       | 395,000   | 5.000% | 348,750   | 743,750         |
| 12/01/2045       | 410,000   | 5.000% | 329,000   | 739,000         |
| 12/01/2046       | 480,000   | 5.000% | 308,500   | 788,500         |
| 12/01/2047       | 500,000   | 5.000% | 284,500   | 784,500         |
| 12/01/2048       | 575,000   | 5.000% | 259,500   | 834,500         |
| 12/01/2049       | 605,000   | 5.000% | 230,750   | 835,750         |
| 12/01/2050       | 685,000   | 5.000% | 200,500   | 885,500         |
| 12/01/2051       | 720,000   | 5.000% | 166,250   | 886,250         |
| 12/01/2052       | 810,000   | 5.000% | 130,250   | 940,250         |
| 12/01/2053       | 850,000   | 5.000% | 89,750    | 939,750         |
| 12/01/2054       | 945,000   | 5.000% | 47,250    | 992,250         |
|                  | 8,945,000 |        | 6,112,750 | 15,057,750      |

# **CALL PROVISIONS**

# Welty Ridge Metropolitan District No. 1 Weld County, Colorado

~~~

GENERAL OBLIGATION REFUNDING AND IMPROVEMENT BONDS, SERIES 2034

Call Table: CALL

Call Date	Call Price
12/01/2044	100.00

BOND SOLUTION

Welty Ridge Metropolitan District No. 1 Weld County, Colorado

~~~

| Period<br>Ending | Proposed<br>Principal | Proposed<br>Debt Service | Debt Service<br>Adjustments | Total Adj<br>Debt Service | Revenue<br>Constraints | Unused<br>Revenues | Debt Service<br>Coverage |
|------------------|-----------------------|--------------------------|-----------------------------|---------------------------|------------------------|--------------------|--------------------------|
| 12/01/2035       | 50,000                | 552,050                  |                             | 552,050                   | 555,081                | 3,031              | 100.55%                  |
| 12/01/2036       | 85,000                | 585,550                  |                             | 585,550                   | 588,625                | 3,075              | 100.53%                  |
| 12/01/2037       | 90,000                | 588,000                  |                             | 588,000                   | 588,625                | 625                | 100.00%                  |
| 12/01/2038       | 125,000               | 620,300                  |                             | 620,300                   | 624,183                | 3,883              | 100.63%                  |
| 12/01/2039       | 130,000               | 621,550                  |                             | 621,550                   | 624,183                | 2,633              | 100.42%                  |
| 12/01/2040       | 170,000               | 657,650                  |                             | 657,650                   | 661,874                | 4,224              | 100.64%                  |
| 12/01/2041       | 175,000               | 657,550                  |                             | 657,550                   | 661,874                | 4,324              | 100.66%                  |
| 12/01/2042       | 220,000               | 697,300                  |                             | 697,300                   | 701,826                | 4,526              | 100.65%                  |
| 12/01/2043       | 230,000               | 700,700                  |                             | 700,700                   | 701,826                | 1,126              | 100.16%                  |
| 12/01/2044       | 280,000               | 743,800                  |                             | 743,800                   | 744,176                | 376                | 100.05%                  |
| 12/01/2045       | 285,000               | 740,400                  |                             | 740,400                   | 744,176                | 3,776              | 100.51%                  |
| 12/01/2046       | 340,000               | 786,850                  |                             | 786,850                   | 789,066                | 2,216              | 100.28%                  |
| 12/01/2047       | 350,000               | 786,650                  |                             | 786,650                   | 789,066                | 2,416              | 100.31%                  |
| 12/01/2048       | 410,000               | 836,150                  |                             | 836,150                   | 836,650                | 500                | 100.06%                  |
| 12/01/2049       | 420,000               | 833,850                  |                             | 833,850                   | 836,650                | 2,800              | 100.34%                  |
| 12/01/2050       | 485,000               | 886,250                  |                             | 886,250                   | 887,089                | 839                | 100.09%                  |
| 12/01/2051       | 500,000               | 886,700                  |                             | 886,700                   | 887,089                | 389                | 100.04%                  |
| 12/01/2052       | 565,000               | 936,700                  |                             | 936,700                   | 940,555                | 3,855              | 100.41%                  |
| 12/01/2053       | 585,000               | 939,750                  |                             | 939,750                   | 940,555                | 805                | 100.09%                  |
| 12/01/2054       | 655,000               | 992,200                  |                             | 992,200                   | 997,228                | 5,028              | 100.51%                  |
| 12/01/2055       | 675,000               | 992,550                  |                             | 992,550                   | 997,228                | 4,678              | 100.47%                  |
| 12/01/2056       | 755,000               | 1,052,300                |                             | 1,052,300                 | 1,057,302              | 5,002              | 100.48%                  |
| 12/01/2057       | 780,000               | 1,054,650                |                             | 1,054,650                 | 1,057,302              | 2,652              | 100.25%                  |
| 12/01/2058       | 865,000               | 1,116,250                |                             | 1,116,250                 | 1,120,980              | 4,730              | 100.42%                  |
| 12/01/2059       | 895,000               | 1,120,300                |                             | 1,120,300                 | 1,120,980              | 680                | 100.06%                  |
| 12/01/2060       | 990,000               | 1,188,450                |                             | 1,188,450                 | 1,188,479              | 29                 | 100.00%                  |
| 12/01/2061       | 1,015,000             | 1,183,750                |                             | 1,183,750                 | 1,188,479              | 4,729              | 100.40%                  |
| 12/01/2062       | 1,120,000             | 1,258,300                |                             | 1,258,300                 | 1,260,027              | 1,727              | 100.14%                  |
| 12/01/2063       | 1,155,000             | 1,259,700                |                             | 1,259,700                 | 1,260,027              | 327                | 100.03%                  |
| 12/01/2064       | 2,335,000             | 2,405,050                | (1,072,000)                 | 1,333,050                 | 1,335,869              | 2,819              | 100.21%                  |
|                  | 16,735,000            | 27,681,250               | (1,072,000)                 | 26,609,250                | 26,687,071             | 77,821             |                          |

# EXHIBIT G SERVICE PLAN FOR WELTY RIDGE METROPOLITAN DISTRICT NO. 1

# Disclosure Notice

# SPECIAL DISTRICT PUBLIC DISCLOSURE Pursuant to § 32-1-104.8 C.R.S.

| Name of the District:                 | Welty Ridge Metropolitan District No. 1 ("District")                                                                                                                                                                                                                                                                                                                                                                                                                                                                                                                                                                                                                                                                                                                                          |
|---------------------------------------|-----------------------------------------------------------------------------------------------------------------------------------------------------------------------------------------------------------------------------------------------------------------------------------------------------------------------------------------------------------------------------------------------------------------------------------------------------------------------------------------------------------------------------------------------------------------------------------------------------------------------------------------------------------------------------------------------------------------------------------------------------------------------------------------------|
| Contact Information for the District: | c/o Law Office of Michael E. Davis, LLC 1151 Eagle Drive, Suite 366 Loveland, Colorado 80537 Attn: Michael Davis, Esq. Phone: (720) 324-3130                                                                                                                                                                                                                                                                                                                                                                                                                                                                                                                                                                                                                                                  |
| Powers of the District:               | All powers authorized in § 32-1-1004, C.R.S., including, but not limited to, mosquito control, parks or recreational facilities or programs, traffic and safety controls, sanitation services, street improvements, and water services, subject to the limitations contained in the District's Service Plan regarding the exercise of such powers.                                                                                                                                                                                                                                                                                                                                                                                                                                            |
|                                       | The District's Service Plan specifically limits the District authority to exercise the following powers without an intergovernmental agreement with the Town of Johnstown: fire protection, ambulance and emergency services, television relay and translator facilities, telecommunication, solid waste collection, and transportation services.                                                                                                                                                                                                                                                                                                                                                                                                                                             |
| Service Plan:                         | The District's Service Plan, which may be amended from time to time, includes a description of the District's powers and authority. A copy of the District's Service Plan is available from the District and from the Division of Local Government.                                                                                                                                                                                                                                                                                                                                                                                                                                                                                                                                           |
| Financial Powers of the District:     | The District is authorized by Title 32 of the Colorado Revised Statutes to use a number of methods to raise revenues for capital needs and general operations costs. These methods, subject to the limitations imposed by Section 20 of Article X of the Colorado Constitution, include issuing debt, levying taxes, and imposing fees and charges. Information concerning directors, management, meetings, elections and current taxes are provided annually in the Notice to Electors described § 32-1-809(1), C.R.S., which may be found at the District's office, on the District's web site, on file at the Division of Local Government in the Department of Local Affairs, or on file at the office of the clerk and recorder of Weld County in which the special district is located. |
| District Boundaries:                  | A map of the District's boundaries is attached hereto as <u>Exhibit A</u> . Please note that the District's boundaries may change from time to time. Please contact the District for the latest information.                                                                                                                                                                                                                                                                                                                                                                                                                                                                                                                                                                                  |

| District Taxes and Fees: | The District has authority to impose property taxes for the construction, operation, and maintenance of the improvements identified in the Service Plan. The District has the authority to issue debt and, in order to pay debt and for operations and maintenance costs, the District may impose a Debt Mill Levy and an Operations and Maintenance Mill Levy, and collect property taxes on properties within the District. The District may also establish a one-time Development Fee that may be imposed on a per-unit basis for residential property or a per-square foot basis for non-residential property, and may impose other fees and charges. The Service Plan establishes a maximum Debt Mill Levy and a maximum Operations and Maintenance Mill Levy. The District has the authority to exceed these mill levy caps as provided in the Service Plan. The District's taxes are in |
|--------------------------|------------------------------------------------------------------------------------------------------------------------------------------------------------------------------------------------------------------------------------------------------------------------------------------------------------------------------------------------------------------------------------------------------------------------------------------------------------------------------------------------------------------------------------------------------------------------------------------------------------------------------------------------------------------------------------------------------------------------------------------------------------------------------------------------------------------------------------------------------------------------------------------------|
|                          | Mill Levy and an Operations and Maintenance Mill Levy, and collect property taxes on properties within the District. The District may also establish a one-time Development Fee that may be imposed on a per-unit basis for residential property or a per-square foot basis for non-residential                                                                                                                                                                                                                                                                                                                                                                                                                                                                                                                                                                                                |
|                          |                                                                                                                                                                                                                                                                                                                                                                                                                                                                                                                                                                                                                                                                                                                                                                                                                                                                                                |
|                          | Maintenance Mill Levy. The District has the authority to exceed these mill                                                                                                                                                                                                                                                                                                                                                                                                                                                                                                                                                                                                                                                                                                                                                                                                                     |
|                          | levy caps as provided in the Service Plan. The District's taxes are in addition to other property taxes imposed and collected by other                                                                                                                                                                                                                                                                                                                                                                                                                                                                                                                                                                                                                                                                                                                                                         |

year may be higher or lower.

governments such as the Town of Johnstown, Weld County and other jurisdictions. Below are samples of potential property taxes of the District, based on assumed mill levies. Actual mill levies and property taxes in any

# WELTY RIDGE METROPOLITAN DISTRICT NO. 1 PROPERTY TAX ILLUSTRATION

The following is a sample calculation of the property taxes that will be <u>imposed by and paid solely to the District</u>. This calculation <u>does not include</u> the property taxes that will be due and owing to other public taxing entities, such as to the Town of Johnstown, the Weld County Reorganized School District RE-5J or the Thompson School District R2-J and the Thompson Rivers Parks and Recreation District.

Sample Calculation of Property Tax for a Residential Property based on the Residential Mill Levy Cap:

# **Assumptions:**

Market value of residence is \$400,000 Mill levy cap is 50 mills (=0.050) \*

### **Calculation:**

\$400,000 x .0715 = \$28,600 (Assessed Valuation) \$28,600 x .050 = **\$1,430 per year in taxes owed solely to the District** 

[ADD EXHIBIT A – THE DISTRICT'S BOUNDARIES]

<sup>\*</sup> Per the Service Plan, the District is entitled to adjust the mill levy cap under certain circumstances, without a corresponding increase in the amount of taxes due and owing. For example, if the assessed valuation ratio for residential property is reduced below 0.0715, the District is entitled to increase the mill levy to recover the same amount of taxes that would have been paid based on the assessed valuation ratio on the date of approval of the Service Plan.

### **EXHIBIT H**

### SERVICE PLAN FOR WELTY RIDGE METROPOLITAN DISTRICT NO. 1

Indemnification Letters
Part I - Developer Indemnity Letter

{date – on or after date of Service Plan approval}

Town of Johnstown 223 1<sup>st</sup> Street Johnstown, CO 80615

**RE:** Welty Ridge Metropolitan District No. 1

To the Town Council:

This Indemnification Letter (the "Letter") is delivered by the undersigned (the "Developer") in connection with the review by the Town of Johnstown (the "Town") of the Service Plan, including all amendments heretofore or hereafter made thereto (the "Service Plan") for Welty Ridge Metropolitan District No. 1 (the "District"). Developer, for and on behalf of itself and its transferees, successors and assigns, represents, warrants, covenants and agrees to and for the benefit of the Town as follows:

- 1. Developer hereby waives and releases any present or future claims it might have against the Town or the Town's elected or appointed officers, employees, agents, contractors or insurers (the "Released Persons") in any manner related to or connected with the adoption of a Resolution of Approval regarding the Town's approval of the District's Service Plan or any action or omission with respect thereto. Developer further hereby agrees to indemnify and hold harmless the Released Persons from and against any and all liabilities costs and expenses (including reasonable attorneys' fees and expenses and court costs) resulting from any and all claims, demands, suits, actions or other proceedings of whatsoever kind or nature made or brought by any property owner or other person or third party which directly or indirectly or purportedly arise out of or are in any manner related to or connected with any of the following: (a) the Service Plan or any document or instrument contained or referred to therein; or (b) the formation of the District; or (c) any actions or omissions of the Developer or the District, or its agents, in connection with the District, including, without limitation, any actions or omissions of the Developer or District, or their agents, in relation to any bonds or other financial obligations of the District or any offering documents or other disclosures made in connection therewith.
  - 2. This Letter has been duly authorized and executed on behalf of Developer.

| very truly yours, |  |
|-------------------|--|
| DEVELOPER         |  |
| By:               |  |
| Title:            |  |
|                   |  |

### Part II - District Indemnity Letter

{date – date of organizational meeting}

Town of Johnstown 223 1<sup>st</sup> Street Johnstown, CO 80615

# **RE:** Welty Ridge Metropolitan District No. 1

To the Town Council:

This Indemnification Letter (the "Letter") is delivered by Welty Ridge Metropolitan District No. 1 (the "District") in order to comply with the Service Plan, including all amendments heretofore or hereafter made thereto (the "Service Plan") for the District. The District, for and on behalf of themselves and its transferees, successors and assigns, covenant and agree to and for the benefit of the Town as follows:

- The District hereby waives and releases any present or future claims they might have against the Town or the Town's elected or appointed officers, employees, agents, contractors or insurers (the "Released Persons") in any manner related to or connected with the adoption of a Resolution of Approval of the Town of the District's Service Plan or any action or omission with respect thereto. To the fullest extent permitted by law, the District hereby agrees to indemnify and hold harmless the Released Persons from and against any and all liabilities costs and expenses (including reasonable attorneys' fees and expenses and court costs) resulting from any and all claims, demands, suits, actions or other proceedings of whatsoever kind or nature made or brought by any property owner or other person which directly or indirectly or purportedly arise out of or are in any manner related to or connected with any of the following: (a) the Service Plan or any document or instrument contained or referred to therein; or (b) the formation of the District; or (c) any actions or omissions of Platte Land & Water, LLC (the "Developer"), or its agents, in connection with the formation and organization of the District, including, without limitation, any actions or omissions of the District or Developer, or their agents, in relation to any bonds or other financial obligations of the District or any offering documents or other disclosures made in connection therewith, including any claims disputing the validity of the Service Plan and said Resolution of Approval of the Town.
- 2. It is understood and agreed that neither the District nor the Town waive or intend to waive the monetary limits or any other rights, immunities and protections provided by the Colorado Governmental Immunity Act, § 24-10-101, et seq., C.R.S., as from time to time amended, or any other defenses, immunities, or limitations of liability otherwise available to the Town, the District, its officers, or its employees by law.
  - 3. This Letter has been duly authorized and executed on behalf of the District.

Very truly yours,

# WELTY RIDGE METROPOLITAN DISTRICT NO. 1

|           | By:       |  |
|-----------|-----------|--|
|           | President |  |
| Attest:   |           |  |
|           |           |  |
| Secretary |           |  |