Friday, December 22, 2023

Abby Martinez LJA Engineering, Inc 3600 West Sam Houston Parkway Suite 600 Houston, TX 77042 Email: <u>amartinez@lja.com</u>

Re: Caldwell Lakes Section 3 Preliminary Plat Letter of Recommendation to Approve COIC Project No. 3348 Adico, LLC Project No. 16007-2-342

Dear Ms. Martinez:

On behalf of the City of Iowa Colony, Adico, LLC has reviewed the second submittal for Caldwell Lakes Section 3 Preliminary Plat received on or about December 21, 2023. The review of the plat is based on the City of Iowa Colony Subdivision Ordinance dated August 2002, and as amended.

ADICO

ISULTING ENGINE

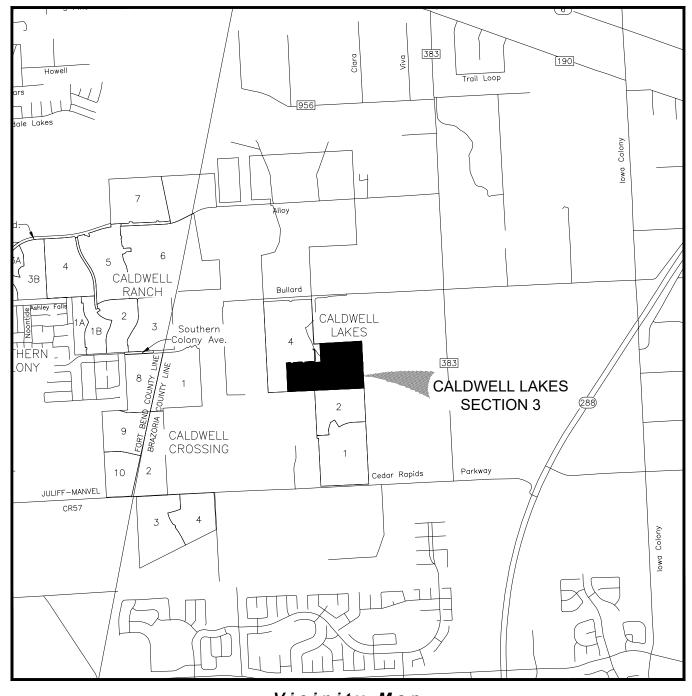
Based on our review, we have no objections to the plat as resubmitted on December 21, 2023. Please provide Kayleen Rosser, City Secretary, ten (10) folded prints of the plat by no later than December 27, 2023, for consideration at the January 2, 2023, Planning and Zoning meeting.

Should you have any questions, please do not hesitate to call our office.

Sincerely, Adico, LLC

TBPE Firm No. 16423

Cc: Kayleen Rosser, COIC Robert Hemminger, COIC



Vicinity Map 1 inch = 1/2 mile

LINE TABLE					
LINE	BEARING DISTANCE				
L1	N 87°04'31" E	99.87'			
L2	N 86°49'17" E	60.00'			
L3	N 86°49'17" E	60.00'			
L4	N 87°22'47" E	60.00'			
L5	S 02°37'13" E	2.49'			
L6	N 87°22'47" E	120.00'			
L7	N 42°22'47" E	1.57'			
L8	N 64°27'28"W	30.75'			
L9	N 02°37'13" W	93.27'			
L10	N 02°51'05" W	86.41'			
L11	N 86°48'25" E	43.64'			
L12	S 47°54'24" E	1.29'			
L13	S 41°58'40" W	5.00'			
L14	S 47°54'24" E	1.29'			
L15	S 47°37'13" E	14.14'			
L16	N 42°22'47" E	14.14'			
L17	S 47°37'13" E	14.14'			
L18	N 42°22'47" E	14.14'			
L19	S 62°01'24" E	20.00'			
L20	N 55°09'07" E	20.00'			

CURVE TABLE					
URVE	RADIUS	DELTA	ARC	CHORD BEARING	CHORD
C1	25.00'	90°18'16"	39.40'	S 47°46'21" E	35.45'
C2	25.00'	89°41'44"	39.14'	N 42°13'39" E	35.26'
C3	25.00'	90°18'16"	39.40'	S 47°46'21" E	35.45'
C4	25.00'	89°41'44"	39.14'	N 42°13'39" E	35.26'
C5	25.00'	90°18'16"	39.40'	S 47°46'21" E	35.45'
C6	55.00'	90°00'00"	86.39'	S 47°37'13" E	77.78'
C7	55.00'	90°00'00"	86.39'	N 42°22'47" E	77.78'
C8	55.00'	89°25'38"	85.84'	S 42°05'36" W	77.39'
C9	100.00'	89°39'30"	156.48'	N 41°58'40" E	141.00'
C10	55.00'	90°20'30"	86.72'	N 48°01'20" W	78.01'
C11	55.00'	89°25'38"	85.84'	S 42°05'36" W	77.39'

	RESERVE TABLE			
RESERVE	ACREAGE	SQ.FT.	TYPE	
A	0.026	1,139	RESTRICTED TO LANDSCAPE / OPEN SPACE / UTILITIES	
В	0.055	2,380	RESTRICTED TO LANDSCAPE / OPEN SPACE / UTILITIES	
С	0.055	2,380	RESTRICTED TO LANDSCAPE / OPEN SPACE / UTILITIES	
D	0.764	33,274	RESTRICTED TO LANDSCAPE / OPEN SPACE / UTILITIES	
E	0.853	37,173	RESTRICTED TO LIFT STATION / ACCESS	
F	5.826	253,783	RESTRICTED TO LANDSCAPE / OPEN SPACE / UTILITIES / DETENTION	
G	0.084	3,666	RESTRICTED TO LANDSCAPE / OPEN SPACE / UTILITIES	
Н	0.084	3,666	RESTRICTED TO LANDSCAPE / OPEN SPACE / UTILITIES	
I	0.174	7,600	RESTRICTED TO LANDSCAPE / OPEN SPACE / UTILITIES / DRAINAGE	
J	0.565	24,596	RESTRICTED TO LANDSCAPE / OPEN SPACE / UTILITIES / PARK	
К	0.050	2,180	RESTRICTED TO LANDSCAPE / OPEN SPACE / UTILITIES	
L	0.050	2,180	RESTRICTED TO LANDSCAPE / OPEN SPACE / UTILITIES	
М	0.025	1,092	RESTRICTED TO LANDSCAPE / OPEN SPACE / UTILITIES	
N	0.042	1,837	RESTRICTED TO LANDSCAPE / OPEN SPACE / UTILITIES	
0	0.025	1,092	RESTRICTED TO LANDSCAPE / OPEN SPACE / UTILITIES	
Р	0.050	2,180	RESTRICTED TO LANDSCAPE / OPEN SPACE / UTILITIES	
Q	5.023	218,785	RESTRICTED TO LANDSCAPE / OPEN SPACE / UTILITIES / DETENTION	
TOTAL	13.751	598,999		

DISCLAIMER AND LIMITED WARRANTY

THIS PRELIMINARY SUBDIVISION PLAT HAS BEEN PREPARED IN ACCORDANCE WITH THE PROVISIONS OF THE CITY OF IOWA COLONY ORDINANCES

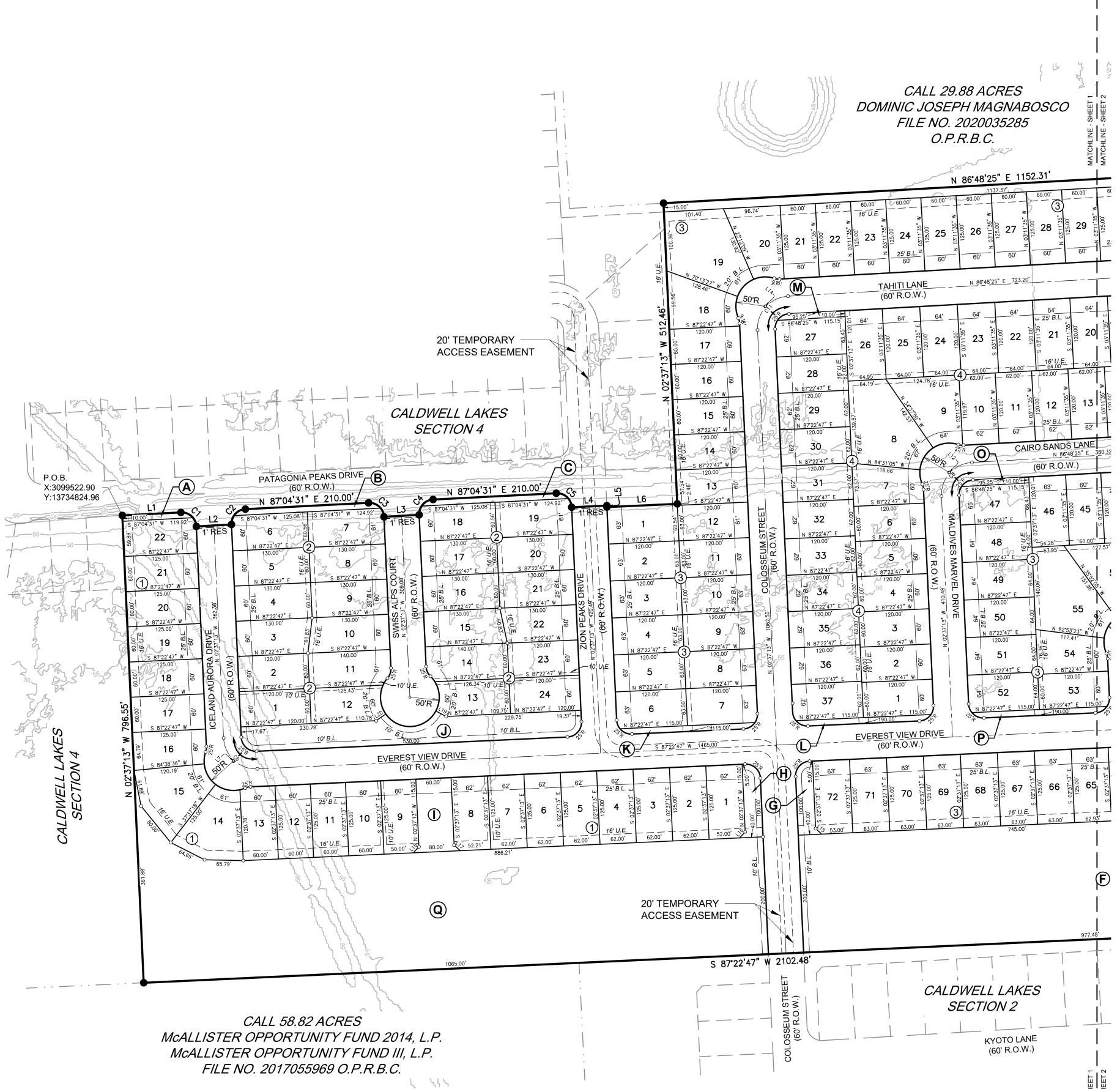
IN LIEU OF ALL OTHER WARRANTIES, EXPRESS OR IMPLIED, AND NEITHER LJA ENGINEERING, INC., NOR ANY OF ITS OFFICERS, OR DIRECTORS, OR

EMPLOYEES MAKE ANY OTHER WARRANTIES OR REPRESENTATIONS, EXPRESS OR IMPLIED CONCERNING THE DESIGN, LOCATION, QUALITY,

ARE CONCEPTUAL AND BASED SOLELY ON THE LOCATION OF THE PROPOSED DRY UTILITY EASEMENTS LOCATED IN THE LOTS.

GOVERNING LAND PLATTING IN EFFECT AT THE TIME THIS PLAT WAS PREPARED ALONG WITH ANY VARIANCE OR VARIANCES TO THE PROVISIONS OF THE AFOREMENTIONED ORDINANCE WHICH ARE SUBSEQUENTLY GRANTED BY THE IOWA COLONY PLANNING COMMISSION. THIS PLAT WAS PREPARED FOR THE LIMITED PURPOSE OF GUIDANCE IN THE PREPARATION OF ACTUAL ENGINEERING AND DEVELOPMENT PLANS. THIS LIMITED WARRANTY IS MADE

CHARACTER OF ACTUAL CONSTRUCTION, SAFETY OR SUITABILITY TO THE PURPOSES INTENDED, OR ANY UTILITIES OR OTHER FACILITIES IN, ON, OVER, OR UNDER THE PREMISES INDICATED IN THE PRELIMINARY SUBDIVISION PLAT. ANY DRY UTILITIES SHOWN ON THIS PLAT (POWER, GAS, TELEPHONE, CABLE, ETC.) HAVE NOT BEEN DESIGNED, REVIEWED NOR APPROVED BY ANY DRY UTILITY PROVIDER. ANY DRY UTILITY ONE-LINES SHOWN ON THIS PLAT



- 1. THE COORDINATES SHOWN HEREON ARE TEXAS SOUTH CENTRAL ZONE NO. 4204 STATE PLANE GRID COORDINATES (NAD 83) AND MAY BE BROUGHT TO SURFACE BY APPLYING THE FOLLOWING SCALE FACTOR 0.99986724707.
- 2. ACCORDING TO THE FEDERAL EMERGENCY MANAGEMENT AGENCY FLOOD INSURANCE RATE MAP, BRAZORIA COUNTY, TEXAS, COMMUNITY PANEL NO. 48039C0105K DECEMBER 30, 2020 THE PROPERTY DOES NOT LIE WITHIN A FLOOD ZONE.
- 2.1. THIS FLOOD STATEMENT DOES NOT IMPLY THAT THE PROPERTY OR STRUCTURES THEREON WILL BE FREE FROM FLOODING OR FLOOD DAMAGE. ON RARE OCCASIONS FLOODS CAN AND WILL OCCUR AND FLOOD HEIGHTS MAY BE INCREASED BY MAN-MADE OR NATURAL CAUSES. THE LOCATION OF THE FLOOD ZONE WAS DETERMINED BY SCALING FROM SAID FEMA MAP. THE ACTUAL LOCATION, AS DETERMINED BY ELEVATION CONTOURS, MAY DIFFER.
- 3. T.B.M. INDICATES TEMPORARY BENCHMARK: TBM-171: 5/8 INCH IRON ROD SET. 4. ELEVATION = 59.26'. NAVD 88. GEOID 18.
- 5. THE PROPERTY SUBDIVIDED IN THE FOREGOING PLAT LIES IN BRAZORIA COUNTY AND THE CITY OF IOWA COLONY, BRAZORIA COUNTY MUD 87, AND BRAZORIA DRAINAGE DISTRICT NO. 5. 6. PROPERTY WITHIN THE BOUNDARIES OF THIS PLAT AND ADJACENT TO ANY DRAINAGE EASEMENT, DITCH, GULLY, CREEK, OR NATURAL DRAINAGE WAY SHALL HEREBY BE
- RESTRICTED TO KEEP SUCH DRAINAGE WAYS AND EASEMENTS CLEAR OF FENCES BUILDINGS, PLANTINGS, AND OTHER OBSTRUCTIONS. 7. CONTOUR LINES SHOWN HEREON ARE BASED ON THE NGS BENCHMARK E 306 BEING NOTED HEREON.
- 8. THIS DOCUMENT SHALL NOT BE RECORDED FOR ANY PURPOSE AND SHALL NOT BE USED OR VIEWED OR RELIED UPON AS A FINAL SURVEY DOCUMENT. 9. THE APPROVAL OF THE PRELIMINARY PLAT SHALL EXPIRE TWELVE (12) MONTHS AFTER CITY COUNCIL APPROVAL UNLESS THE FINAL PLAT HAS BEEN SUBMITTED FOR FINAL
- APPROVAL DURING THAT TIME. AN EXTENSION OF TIME MAY BE GIVEN AT THE DISCRETION OF THE CITY COUNCIL FOR A SINGLE EXTENSION PERIOD OF SIX (6) MONTHS. 10. DRAINAGE PLANS TO BE PROVIDED PRIOR TO FINAL PLAT SUBMITTAL.
- 11. ONE FOOT RESERVE DEDICATED TO THE PUBLIC IN FEE AS A BUFFER SEPARATION BETWEEN THE SIDE OR ENDS OF STREETS WHERE SUCH STREETS ABUT ADJACENT PROPERTY, THE CONDITION OF SUCH DEDICATION BEING THAT WHEN THE ADJACENT IS SUBDIVIDED RO RE-SUBDIVIDED IN A RECORD PLAT THE ONE FOOR RESERVE SHALL HEREUPON BECOME VESTED IN THE PUBLIC FOR STREET RIGHT-OF-WAY PURPOSES AND THE FEE TITLE THERE SHALL REVERT TO AND REVEST IN THE DEDICATOR, HIS HEIRS, ASSIGNS, OR SUCCESSORS
- 12. OWNERS DO HEREBY CERTIFY THAT THEY ARE OWNERS OF ALL PROPERTY IMMEDIATELY ADJACENT TO THE BOUNDARIES OF THE ABOVE AND FOREGOING SUBDIVISION OF (NAME AND SECTION) WHERE BUILDING SETBACK LINES OR PUBLIC UTILITY EASEMENTS ARE TO BE ESTABLISHED OUTSIDE THE BOUNDARIES OF THE ABOVE AND FOREGOING SUBDIVISION AND DO HEREBY MAKE AND ESTABLISH ALL BUILDING SETBACK LINES AND DEDICATE TO THE USE OF THE PUBLIC, ALL PUBLIC UTILITY EASEMENTS SHOWN IN SAID ADJACENT ACREAGE.
- 13. ALL STREETS SHALL BE CONSTRUCTED IN ACCORDANCE WITH THE CITY'S DESIGN CRITERIA. 14. ALL WATER AND WASTEWATER FACILITIES SHALL CONFORM TO THE CITY'S DESIGN CRITERIA.
- 15. THIS PLAT IS IN ACCORDANCE WITH THE DEVELOPMENT AGREEMENT APPROVED BY CITY COUNCIL ON MAY 23, 2022 BETWEEN CITY OF IOWA COLONY; 258 COLONY
- INVESTMENTS, LTD.; 608 COLONY INVESTMENTS, LTD.; AND D.R. HORTON. 16. A TEMPORARY FIRE ACCESS EASEMENT WILL BE REQUIRED IF CALDWELL LAKES SECTION 4 IS NOT ACCEPTED AT THE SAME TIME AS SECTION 3.

LEGEND

## RES. INDICATES RESERVE

- B.L. INDICATES BUILDING LINE
- U.E. INDICATES UTILITY EASEMENT
- O.P.B.R.C. INDICATES OFFICIAL PUBLIC RECORDS OF BRAZORIA COUNTY
- R.O.W. INDICATES RIGHT-OF-WAY
- DOC NO. INDICATES DOCUMENT NUMBER
- INDICATES STREETNAME CHANGE

A PRELIMINARY PLAT OF CALDWELL LAKES SECTION 3

±51.3 ACRES 155 LOTS (60' x 120' TYP.) AND **17 RESTRICTED RESERVES IN 4 BLOCKS** 

OUT OF THE WILLIAM PETTUS SURVEY, A-714 CITY OF IOWA COLONY, BRAZORIA COUNTY, TEXAS

OWNER: D.R. HORTON 6744 HORTON VISTA DR. RICHMOND, TX 77407 281-566-2100 PLANNER:



## ENGINEER:

LJA Engineering, Inc. 1904 W. Grand Parkway North Suite 100 Katy, Texas 77449

Phone 713.953.5200 Fax 713.953.5026 FRN-F-1386

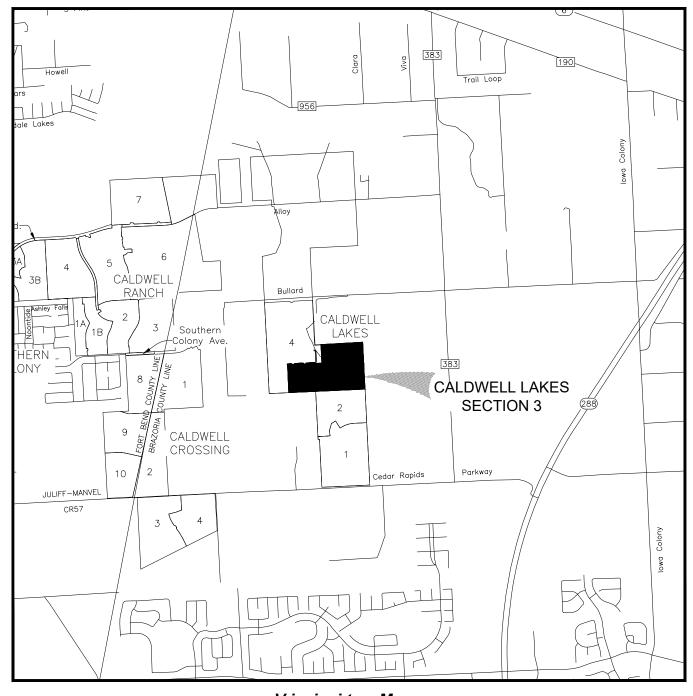
## SURVEYOR:

LJA Surveying, Inc. 3600 W Sam Houston Pwky S Suite 600 Fax 713.953.5026 Houston, Texas 77042 T.B.P.L.S. Firm No. 10194382



LJA# 1931-33001

12.21.2023



Vicinity Map 1 inch = 1/2 mile

LINE TABLE					
LINE	BEARING	DISTANCE			
L1	N 87°04'31" E	99.87'			
L2	N 86°49'17" E	60.00'			
L3	N 86°49'17" E	60.00'			
L4	N 87°22'47" E	60.00'			
L5	S 02°37'13" E	2.49'			
L6	N 87°22'47" E	120.00'			
L7	N 42°22'47" E	1.57'			
L8	N 64°27'28"W	30.75'			
L9	N 02°37'13" W	93.27'			
L10	N 02°51'05" W	86.41'			
L11	N 86°48'25" E	43.64'			
L12	S 47°54'24" E	1.29'			
L13	S 41°58'40" W	5.00'			
L14	S 47°54'24" E	1.29'			
L15	S 47°37'13" E	14.14'			
L16	N 42°22'47" E	14.14'			
L17	S 47°37'13" E	14.14'			
L18	N 42°22'47" E	14.14'			
L19	S 62°01'24" E	20.00'			
L20	N 55°09'07" E	20.00'			

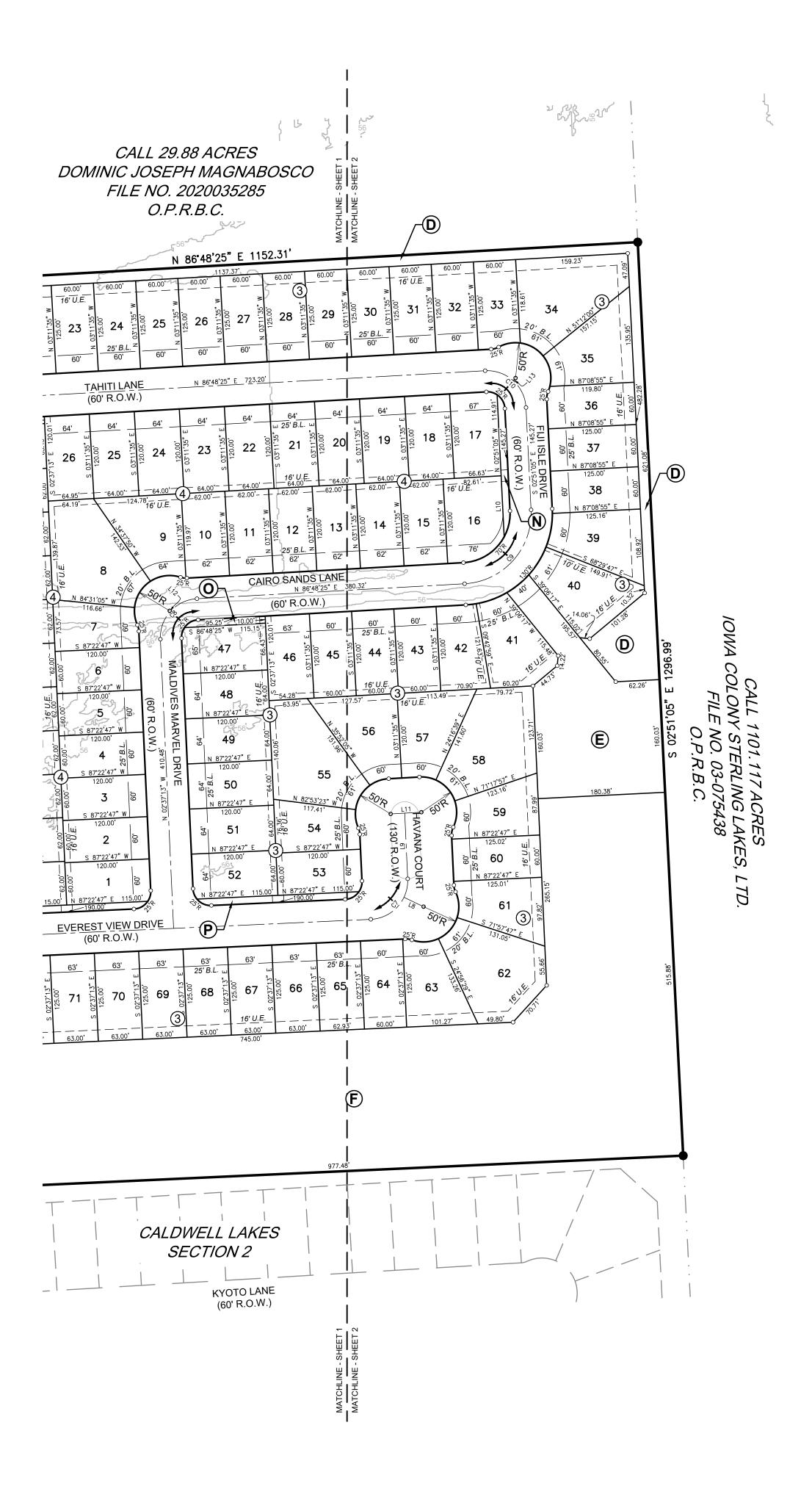
CURVE TABLE						
URVE	RADIUS	DELTA	ARC	CHORD BEARING	CHORD	
C1	25.00'	90°18'16"	39.40'	S 47°46'21" E	35.45'	
C2	25.00'	89°41'44"	39.14'	N 42°13'39" E	35.26'	
C3	25.00'	90°18'16"	39.40'	S 47°46'21" E	35.45'	
C4	25.00'	89°41'44"	39.14'	N 42°13'39" E	35.26'	
C5	25.00'	90°18'16"	39.40'	S 47°46'21" E	35.45'	
C6	55.00'	90°00'00"	86.39'	S 47°37'13" E	77.78'	
C7	55.00'	90°00'00"	86.39'	N 42°22'47" E	77.78'	
C8	55.00'	89 <b>°</b> 25'38"	85.84'	S 42°05'36" W	77.39'	
C9	100.00'	89°39'30"	156.48'	N 41°58'40" E	141.00'	
C10	55.00'	90°20'30"	86.72'	N 48°01'20" W	78.01'	
C11	55.00'	89°25'38"	85.84'	S 42°05'36" W	77.39'	

	RESERVE TABLE				
RESERVE	ACREAGE	SQ.FT.	TYPE		
А	0.026	1,139	RESTRICTED TO LANDSCAPE / OPEN SPACE / UTILITIES		
В	0.055	2,380	RESTRICTED TO LANDSCAPE / OPEN SPACE / UTILITIES		
С	0.055	2,380	RESTRICTED TO LANDSCAPE / OPEN SPACE / UTILITIES		
D	0.764	33,274	RESTRICTED TO LANDSCAPE / OPEN SPACE / UTILITIES		
E	0.853	37,173	RESTRICTED TO LIFT STATION / ACCESS		
F	5.826	253,783	RESTRICTED TO LANDSCAPE / OPEN SPACE / UTILITIES / DETENTION		
G	0.084	3,666	RESTRICTED TO LANDSCAPE / OPEN SPACE / UTILITIES		
Н	0.084	3,666	RESTRICTED TO LANDSCAPE / OPEN SPACE / UTILITIES		
I	0.174	7,600	RESTRICTED TO LANDSCAPE / OPEN SPACE / UTILITIES / DRAINAGE		
J	0.565	24,596	RESTRICTED TO LANDSCAPE / OPEN SPACE / UTILITIES / PARK		
К	0.050	2,180	RESTRICTED TO LANDSCAPE / OPEN SPACE / UTILITIES		
L	0.050	2,180	RESTRICTED TO LANDSCAPE / OPEN SPACE / UTILITIES		
М	0.025	1,092	RESTRICTED TO LANDSCAPE / OPEN SPACE / UTILITIES		
Ν	0.042	1,837	RESTRICTED TO LANDSCAPE / OPEN SPACE / UTILITIES		
0	0.025	1,092	RESTRICTED TO LANDSCAPE / OPEN SPACE / UTILITIES		
Р	0.050	2,180	RESTRICTED TO LANDSCAPE / OPEN SPACE / UTILITIES		
Q	5.023	218,785	RESTRICTED TO LANDSCAPE / OPEN SPACE / UTILITIES / DETENTION		
TOTAL	13.751	598,999			

THIS PRELIMINARY SUBDIVISION PLAT HAS BEEN PREPARED IN ACCORDANCE WITH THE PROVISIONS OF THE CITY OF IOWA COLONY ORDINANCES GOVERNING LAND PLATTING IN EFFECT AT THE TIME THIS PLAT WAS PREPARED ALONG WITH ANY VARIANCE OR VARIANCES TO THE PROVISIONS OF THE AFOREMENTIONED ORDINANCE WHICH ARE SUBSEQUENTLY GRANTED BY THE IOWA COLONY PLANNING COMMISSION. THIS PLAT WAS PREPARED FOR THE LIMITED PURPOSE OF GUIDANCE IN THE PREPARATION OF ACTUAL ENGINEERING AND DEVELOPMENT PLANS. THIS LIMITED WARRANTY IS MADE IN LIEU OF ALL OTHER WARRANTIES, EXPRESS OR IMPLIED, AND NEITHER LJA ENGINEERING, INC., NOR ANY OF ITS OFFICERS, OR DIRECTORS, OR EMPLOYEES MAKE ANY OTHER WARRANTIES OR REPRESENTATIONS, EXPRESS OR IMPLIED CONCERNING THE DESIGN, LOCATION, QUALITY, CHARACTER OF ACTUAL CONSTRUCTION, SAFETY OR SUITABILITY TO THE PURPOSES INTENDED, OR ANY UTILITIES OR OTHER FACILITIES IN, ON, OVER, OR UNDER THE PREMISES INDICATED IN THE PRELIMINARY SUBDIVISION PLAT. ANY DRY UTILITIES SHOWN ON THIS PLAT (POWER, GAS, TELEPHONE, CABLE, ETC.) HAVE NOT BEEN DESIGNED, REVIEWED NOR APPROVED BY ANY DRY UTILITY PROVIDER. ANY DRY UTILITY ONE-LINES SHOWN ON THIS PLAT

DISCLAIMER AND LIMITED WARRANTY

ARE CONCEPTUAL AND BASED SOLELY ON THE LOCATION OF THE PROPOSED DRY UTILITY EASEMENTS LOCATED IN THE LOTS.



GENERAL NOTES:

1. THE COORDINATES SHOWN HEREON ARE TEXAS SOUTH CENTRAL ZONE NO. 4204 STATE PLANE GRID COORDINATES (NAD 83) AND MAY BE BROUGHT TO SURFACE BY APPLYING THE FOLLOWING SCALE FACTOR 0.99986724707.

- 2. ACCORDING TO THE FEDERAL EMERGENCY MANAGEMENT AGENCY FLOOD INSURANCE RATE MAP, BRAZORIA COUNTY, TEXAS, COMMUNITY PANEL NO. 48039C0105K DECEMBER 30, 2020 THE PROPERTY DOES NOT LIE WITHIN A FLOOD ZONE.
- 2.1. THIS FLOOD STATEMENT DOES NOT IMPLY THAT THE PROPERTY OR STRUCTURES THEREON WILL BE FREE FROM FLOODING OR FLOOD DAMAGE. ON RARE OCCASIONS FLOODS CAN AND WILL OCCUR AND FLOOD HEIGHTS MAY BE INCREASED BY MAN-MADE OR NATURAL CAUSES. THE LOCATION OF THE FLOOD ZONE WAS DETERMINED BY SCALING FROM SAID FEMA MAP. THE ACTUAL LOCATION, AS DETERMINED BY ELEVATION CONTOURS, MAY DIFFER.
- 3. T.B.M. INDICATES TEMPORARY BENCHMARK: TBM-171: 5/8 INCH IRON ROD SET.
- 4. ELEVATION = 59.26', NAVD 88, GEOID 18.
- 5. THE PROPERTY SUBDIVIDED IN THE FOREGOING PLAT LIES IN BRAZORIA COUNTY AND THE CITY OF IOWA COLONY, BRAZORIA COUNTY MUD 87, AND BRAZORIA DRAINAGE DISTRICT NO. 5. 6. PROPERTY WITHIN THE BOUNDARIES OF THIS PLAT AND ADJACENT TO ANY DRAINAGE EASEMENT, DITCH, GULLY, CREEK, OR NATURAL DRAINAGE WAY SHALL HEREBY BE
- RESTRICTED TO KEEP SUCH DRAINAGE WAYS AND EASEMENTS CLEAR OF FENCES BUILDINGS, PLANTINGS, AND OTHER OBSTRUCTIONS. 7. CONTOUR LINES SHOWN HEREON ARE BASED ON THE NGS BENCHMARK E 306 BEING NOTED HEREON.
- 8. THIS DOCUMENT SHALL NOT BE RECORDED FOR ANY PURPOSE AND SHALL NOT BE USED OR VIEWED OR RELIED UPON AS A FINAL SURVEY DOCUMENT.
- 9. THE APPROVAL OF THE PRELIMINARY PLAT SHALL EXPIRE TWELVE (12) MONTHS AFTER CITY COUNCIL APPROVAL UNLESS THE FINAL PLAT HAS BEEN SUBMITTED FOR FINAL APPROVAL DURING THAT TIME. AN EXTENSION OF TIME MAY BE GIVEN AT THE DISCRETION OF THE CITY COUNCIL FOR A SINGLE EXTENSION PERIOD OF SIX (6) MONTHS.
- 10. DRAINAGE PLANS TO BE PROVIDED PRIOR TO FINAL PLAT SUBMITTAL. 11. ONE FOOT RESERVE DEDICATED TO THE PUBLIC IN FEE AS A BUFFER SEPARATION BETWEEN THE SIDE OR ENDS OF STREETS WHERE SUCH STREETS ABUT ADJACENT PROPERTY. THE CONDITION OF SUCH DEDICATION BEING THAT WHEN THE ADJACENT IS SUBDIVIDED RO RE-SUBDIVIDED IN A RECORD PLAT THE ONE FOOR RESERVE SHALL HEREUPON BECOME VESTED IN THE PUBLIC FOR STREET RIGHT-OF-WAY PURPOSES AND THE FEE TITLE THERE SHALL REVERT TO AND REVEST IN THE DEDICATOR, HIS HEIRS,
- ASSIGNS, OR SUCCESSORS. 12. OWNERS DO HEREBY CERTIFY THAT THEY ARE OWNERS OF ALL PROPERTY IMMEDIATELY ADJACENT TO THE BOUNDARIES OF THE ABOVE AND FOREGOING SUBDIVSION OF (NAME AND SECTION) WHERE BUILDING SETBACK LINES OR PUBLIC UTILITY EASEMENTS ARE TO BE ESTABLISHED OUTSIDE THE BOUNDARIES OF THE ABOVE AND FOREGOING SUBDIVISION AND DO HEREBY MAKE AND ESTABLISH ALL BUILDING SETBACK LINES AND DEDICATE TO THE USE OF THE PUBLIC, ALL PUBLIC UTILITY EASEMENTS SHOWN IN SAID ADJACENT ACREAGE.
- 13. ALL STREETS SHALL BE CONSTRUCTED IN ACCORDANCE WITH THE CITY'S DESIGN CRITERIA.
- 14. ALL WATER AND WASTEWATER FACILITIES SHALL CONFORM TO THE CITY'S DESIGN CRITERIA. 15. THIS PLAT IS IN ACCORDANCE WITH THE DEVELOPMENT AGREEMENT APPROVED BY CITY COUNCIL ON MAY 23, 2022 BETWEEN CITY OF IOWA COLONY; 258 COLONY
- INVESTMENTS, LTD.; 608 COLONY INVESTMENTS, LTD.; AND D.R. HORTON.
- 16. A TEMPORARY FIRE ACCESS EASEMENT WILL BE REQUIRED IF CALDWELL LAKES SECTION 4 IS NOT ACCEPTED AT THE SAME TIME AS SECTION 3.

LEGEND

## RES. INDICATES RESERVE

- B.L. INDICATES BUILDING LINE
- U.E. INDICATES UTILITY EASEMENT

O.P.B.R.C. INDICATES OFFICIAL PUBLIC RECORDS OF BRAZORIA COUNTY

R.O.W. INDICATES RIGHT-OF-WAY

- DOC NO. INDICATES DOCUMENT NUMBER
- INDICATES STREETNAME CHANGE

A PRELIMINARY PLAT OF CALDWELL LAKES SECTION 3

±51.3 ACRES 155 LOTS (60' x 120' TYP.) AND **17 RESTRICTED RESERVES IN 4 BLOCKS** 

OUT OF THE WILLIAM PETTUS SURVEY, A-714 CITY OF IOWA COLONY, BRAZORIA COUNTY, TEXAS

OWNER: D.R. HORTON 6744 HORTON VISTA DR. RICHMOND, TX 77407 281-566-2100 PLANNER:



ENGINEER:

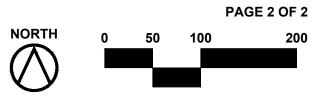
LJA Engineering, Inc. 1904 W. Grand Parkway North Suite 100 Katy, Texas 77449

Phone 713.953.5200 Fax 713.953.5026

FRN-F-1386

SURVEYOR:

LJA Surveying, Inc. 3600 W Sam Houston Pwky S Suite 600 Fax 713.953.5026 Houston, Texas 77042 T.B.P.L.S. Firm No. 10194382



LJA# 1931-33001

12.21.2023