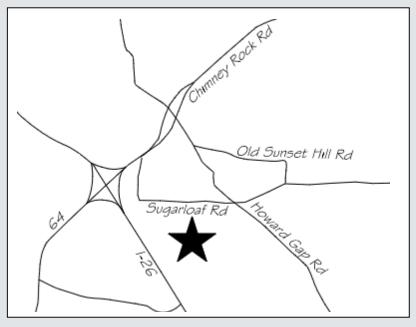
REZONING: CONDITIONAL REZONING - AAA STORAGE (P22-37-CZD) CITY OF HENDERSONVILLE - COMMUNITY DEVELOPMENT STAFF REPORT

PROJECT SUMMARY	2
EXISTING ZONING & LAND USE	7
SITE IMAGES	4
SITE IMAGES	5
SITE IMAGES	6
SITE IMAGES	7
FUTURE LAND USE	8
REZONING ANALYSIS - COMPREHENSIVE PLAN CONSISTENCY (ARTICLE 11-4)	ç
REZONING ANALYSIS – GENERAL REZONING STANDARDS (ARTICLE 11-4)	(
DRAFT COMPREHENSIVE PLAN CONSISTENCY AND REZONING REASONABLENESS STATEMENT I	I
STAFF SITE PLAN REVIEW – SUMMARY COMMENTS	-



- Project Name & Case #:
 - AAA Storage
 - o P22-37-CZD
- Applicant & Property Owner:
 - Dennis J. Dorn CD-MAT LLC. At NC LL Company [Applicant]
 - Thomas and Sherry Thompson [Owner]
- Property Address:
 - o 750, 762, and 780 Sugarloaf Rd
- Project Acreage:
 - o 2.25 Acres
- Parcel Identification (PIN):
 - 0 9579-75-6816
- Current Parcel Zoning:
 - o R-15 Medium Density Residential
- Future Land Use Designation:
 - Business Center
- Requested Zoning:
 - Planned Commercial Development Conditional Zoning District (PCD)
- Requested Uses:
 - Mini-warehouses
- Neighborhood Compatibility Meeting:
 - o May 4, 2022



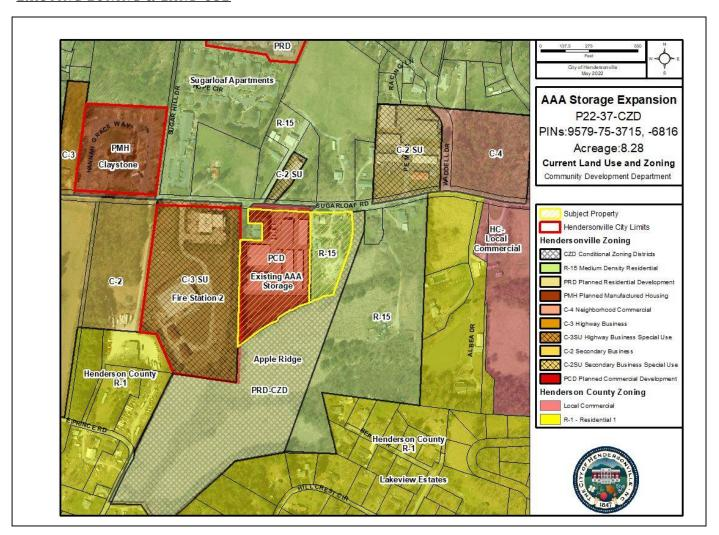
SITE VICINITY MAP

The City of Hendersonville is in receipt of an application for a Conditional Zoning District from Dennis J. Dorn — CD-MAT LLC. At NC LL Company [Applicant] and Thomas and Sherry Thompson [Owners]. The applicants are requesting to rezone the subject property, PIN 9579-75-6816 located at 762 Suglarloaf Road, from R-15, Medium Density Residential to PCD, Planned Commercial Development Conditional Zoning District for the expansion of the existing AAA Storage facility.

The proposal includes the addition of 5 buildings totaling 49,692 Sq Ft. This is in addition to the existing 7 buildings and approximate 67,570 Sq Ft of mini-storage on the adjacent site.

The proposal would include a recombining of the subject property with the adjacent lot to create a single parcel. The proposed mini-storage would be on a 2.48 acre parcel. Once combined, the site will be a total of 8.28 acres.

No other uses are proposed to be permitted by the rezoning.



City of Hendersonville Current Zoning & Land Use Map

The subject property is surrounded by a variety of zoning classifications and uses. The uses range from single family residential to mini warehouses and public facilities.

Parcels to the east/southeast are zoned PRD, R-15 and Henderson County R-1. This area is comprised of the recently approved Apple Ridge single-family/multifamily development and Lake View Estates neighborhood - consists of mostly single-family residences with some two-family residences mixed in.

Parcels to the west primarily contain commercial uses and zoning classifications. This area contains City of Hendersonville Fire Station # 2, existing AAA ministorage, vacant land, and The Cascades Mountain Resort.

Parcels to the north are zoned commercial and residential. This area contains high density residential uses such as the Claystone Manufactured Housing Development and the Sugar Loaf and Sugar Hill apartments.



View looking west along Sugarloaf Rd. Existing AAA Storage facility pictured to left.



View facing east on Sugarloaf along frontage of proposed facility expansion.



View facing west along frontage of proposed facility




View facing towards interior of site from driveway of one of structures to be removed



View of interior of the site where structures will be removed



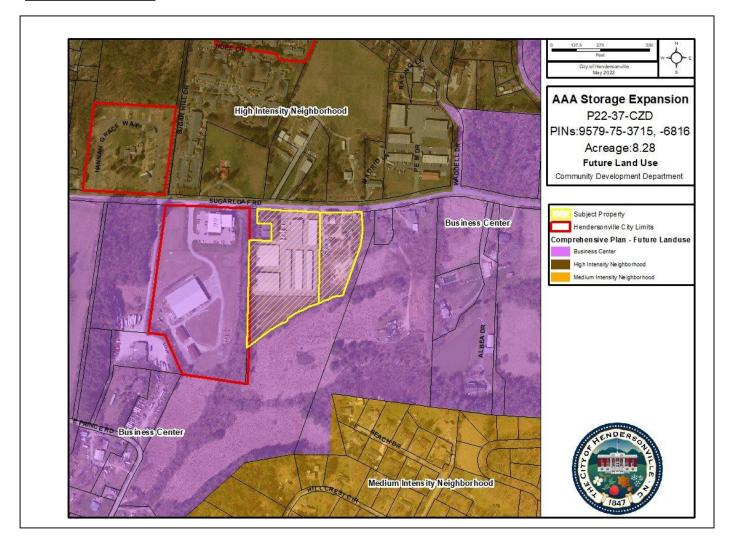
View of interior of site



View of interior of the site where structures will be removed



View of existing self-storage structures which border the proposed expansion area. Existing tree buffer likely to be impacted by proposed project



City of Hendersonville Future Land Use Map

The site is designated as Business Center due to its proximity to I-26. Business Center is designated for parcels that:

- Front along I-26
- Areas in proximity to Blue Ridge Community College
- Existing, older industrial properties.

Parcels to the south are designated as Medium Intensity Neighborhood. This classification represents the Lake View Estates neighborhood that encompasses the majority of this area. Parcels to the north are designated as High Intensity Neighborhood. This area has a mix of uses including commercial, multi-family housing and a manufactured housing development. Parcels to the northwest are designated as Regional Activity Center. This designation reflects the commercial node around the I-26 interchange with US 64/Chimney Rock Road.

The petition is found to be **consistent** with the City of Hendersonville 2030 Comprehensive Plan based on the information from the staff analysis and the public hearing, and because:

The subject property is located in an area designated as a 'development opportunity' and 'priority growth area' according to the City's 2030 Comprehensive Plan.

We [find/do not find] this petition to be reasonable and in the public interest based on the information from the staff analysis and the public hearing, and because:

DRAFT [Rationale for Approval]

- The development of mini-warehouses will be an extension of an existing use.
- The mini-warehouses will be in close proximity to recently-approved affordable, multi-family housing.
- The petition provides access from a minor thoroughfare as required in the PCD zoning district

DRAFT [Rational for Denial]

• Business Center does not recommend mini-warehouses or self-storage (supportive neighborhood retail and services) along minor thoroughfares. (LU-13.3)

PROPOSED REQUEST DETAILS

- Site Plan Summary:
 - The site plan accompanying this petition contains the following provisions:
 - 5 mini-warehouse buildings totaling 49,692 Sq Ft
 - Building I & 2 I2,000 Sq Ft
 - \circ Building 3 6,600 Sq Ft
 - Building 4 8,800 Sq Ft
 - o Building 5 10,292 Sq Ft
 - Driveways, Parking and Sidewalks totaling 27, 414 Sq Ft
 - Common Open Space totaling 11,026 Sq Ft
- Proposed Uses:
 - Mini-warehouses
- Developer Conditions:
 - o Developer Proposed Concessions:
 - N/A
 - o <u>Developer Proposed Conditions:</u>
 - A 10' Setback is proposed (along the eastern property boundary) as there is an approved Right-of-Way on the adjacent property (Apple Ridge) that has not been platted yet. Once platted, the proposed setbacks will conform with zoning code standards.

OUTSTANDING ISSUES & PROPOSED CONDITIONS

COMMUNITY DEVELOPMENT

Site Plan Comments:

The site plan accompanying this petition meets the standards established by the Zoning Ordinance for Planned Commercial Development (5-15) with the following exceptions:

 A number technical corrections were provided to the applicant. Each of these were resolved.

Proposed City-Initiated Conditions:

None

CITY ENGINEER

Site Plan Comments:

- Please show post-construction stormwater management facilities and erosion control basins for proposed work. [resolved]
- Are stream and wetland to be filled/piped? Is US Army COE permitting underway? [resolved]
- Show blueline stream with stream buffers [resolved]

Proposed City-Initiated Conditions:

o None

WATER / SEWER

Site Plan Comments:

None

Proposed City-Initiated Conditions:

None

FIRE MARSHAL

Site Plan Comments:

- Not within Fire District
- Add gate off proposed road for Apple Ridge

Proposed City-Initiated Conditions:

None

STORMWATER ADMINISTRATOR

Site Plan Comments:

None

Proposed City-Initiated Conditions:

o None

FLOODPLAIN ADMINISTRATOR

Site Plan Comments:

 Differentiate on the plan work that is proposed as part of this project from work 'by others'. [resolved]

Proposed City-Initiated Conditions:

None

PUBLIC WORKS

Site Plan Comments:

o None

Proposed City-Initiated Conditions:

None

NCDOT

Site Plan Comments:

o Driveway permit and sidewalk encroach will be required at Final Site Plan

Proposed City-Initiated Conditions:

None

TRANSPORTATION CONSULTANT

Site Plan Comments:

o The proposed use did not trigger a TIA

Proposed Condition:

None

TREE BOARD

Site Plan Comments & Recommended Conditions:

See attached Tree Board Summary