Homepage: https://spanishpeakscountry.com/

• These buttons all click through to the homepage, should they click through to different pages?



Be Legendary: https://spanishpeakscountry.com/be-legendary/

• Where I highlighted the colon, I don't think there should be a space before that, it should go right after "Leave No Trace:" . And then there is a double space before "is more"

The ethos of Being Legendary embodies a profound commitment to environmental stewardship. As an outdoor enthusiast, Be Legendary and follow the guiding principles of Leave No Trace : minimize impact and preserve nature's pristine beauty. Leave No Trace is more than a philosophy; it's a call to action that resonates through alpine meadows, rugged trails, and pristine waters, urging all who venture here to tread lightly and ensure the delicate balance of the state's natural wonders endures for generations to come.

0

Principal=school leader / Principle=a fundamental statement



7 Care for Colorado Principals

Follow these principles to help preserve Colorado's pristine beauty.

LEARN MORE

• Double space after "Leave No Trace" and need a comma before "and remain conscious"

Leave No Trace principles in Colorado are more than just guidelines; they are a commitment to preserving the pristine beauty of the state's awe-inspiring wilderness. Be Legendary as you trek through Spanish Peaks Country, and remain conscious of your footprint as you enjoy the gifts of the outdoors.


0

Community Page: https://spanishpeakscountry.com/communities/

- No changes, pending article review
- Geology & Mountains: https://spanishpeakscountry.com/mountains-geology/
 - No changes, pending article review

History: https://spanishpeakscountry.com/history/

• This article doesn't mention the Sand Dunes, is that sub header correct?



Art: <u>https://spanishpeakscountry.com/art/</u>

• Right here, I think this needs to say "...serves as both a muse and a backdrop..." and then we also need a comma before "but" (highlighted below)


The art scene of Spanish Peaks Country is a dynamic collection of creativity woven into the region's picturesque landscapes. Local galleries and studios offer an array of artistic expressions, reflecting the area's cultural diversity. Residents and visitors engage through art walks, workshops, and events, fostering a sense of shared appreciation. Nature's grandeur serves as both muse and backdrop, inspiring artists to capture its essence. Spanish Peaks Country's art scene not only enriches the community, but also celebrates the profound connection between creativity and the stunning wilderness that envelops it.

Attractions: https://spanishpeakscountry.com/attractions/

• This link is broken

0

0



Audio Tours: https://spanishpeakscountry.com/audio-tours/

No changes

Murals: https://spanishpeakscountry.com/murals/

• No changes

Museums: https://spanishpeakscountry.com/museums/

• No changes

Music & Theatre: https://spanishpeakscountry.com/music-theater/

• This part of the sentence doesn't make sense, we would need to say something like "Across a wide range of genres, talented musicians perform everywhere from local restaurants, lounges, theatres, to multiple annual music festivals, and more. "

The music and theater scenes in Spanish Peaks Country play a vital role in enriching the lives of locals and visitors. Set against the hypnotic splendor of the Spanish Peaks, it's no surprise to find an abundance of artistic expression within these timeless forms of performing arts. Across a wide range of genres, talented musicians perform everywhere from local restaurants, lounges, theaters, and more to multiple annual music festivals. Equally vibrant, the theater scene thrives in numerous performance venues, including the iconic Fox Theater and the Francisco Center for the Performing Arts.



This link is broken

0



• Change "is found" to "are found"

Some of the highest forms of music and theatrical expression is found in regions that offer surreal beauty on the level of Spanish Peaks Country. Spellbinding grandeur is found in every direction, lending local artists abundant inspiration. Likewise, touring theater and musical acts flock to the area to soak in the beauty and perform within a landscape where the line between life and art is nearly non-existent.

0

Scenic Points: https://spanishpeakscountry.com/scenic-points/

No Changes

Full Day Trip: <u>https://spanishpeakscountry.com/full-day-itineraries/</u>

No Changes

Half Day Trip: https://spanishpeakscountry.com/half-day-itineraries/

• No Changes

Kids & Family: https://spanishpeakscountry.com/kids-families/

• I don't think this link is going to the right page, can we double check it?



Multi Day Trip: https://spanishpeakscountry.com/multi-day-itineraries/

• These links are broken

0

Muraling Throughout Mystic San Luis Valley Delve into the Mystic San Luis Valley's diverse history while you tour the area's greatest murals and hop on some of the most scenic routes in southern Colorado. 0 Road Trip Through Southern Colorado This southern Colorado, kid-friendly adventure will provide the perfect staycation. 0

• These words should be swapped "perfect days"



0

Scenic Drives: https://spanishpeakscountry.com/scenic-drives/

• No Changes

Camping: https://spanishpeakscountry.com/scenic-drives/

- This link is broken
 - 0

0

0




Fishing: https://spanishpeakscountry.com/fishing/

• The header should say "Oso" not "Ono"



• Is there a website we can direct people to for this one? All we have is the map, so just want to check



Golfing: https://spanishpeakscountry.com/golfing/

• No Changes

0

Gravel Biking: https://spanishpeakscountry.com/gravel-biking/

• ", this guide has the perfect route."

Immerse yourself in the rugged beauty of Spanish Peaks Country with the all-new Spanish Peaks Gravel Guide—a comprehensive companion for gravel biking enthusiasts seeking the ultimate off-road experience. Uncover hidden gems, conquer challenging terrain, and embark on unforgettable journeys across loops ranging from 25 miles to over 100 miles! Whether you're a gravel biking novice or a seasoned pro, the guide has the perfect route. Get back to some place new and embark on your next gravel biking adventure with the Spanish Peaks Gravel Guide.

0

Hiking: https://spanishpeakscountry.com/hiking/

• This link goes to the wrong trail: <u>https://lavetatrails.org/trails/spanish-peaks-</u> wilderness-area/salazar-trail-1390a/



Hunting: https://spanishpeakscountry.com/hunting/

• No Changes

0

Mt. Biking: https://spanishpeakscountry.com/mt-biking/

No Changes

Off-Roading: https://spanishpeakscountry.com/off-roading/

• This link is broken



Cordova Pass

Cordova Pass is a mostly graded road on the south side of Spanish Peaks. It passes through a tunnel made in a volcanic dike called Apishapa Arch. The best time to ride Cordova Pass is June through October.

LEARN MORE

Stargazing: https://spanishpeakscountry.com/stargazing/

• No Changes

Events Calendar: https://spanishpeakscountry.com/spc-events/

• No Changes

Submit Your Event: https://spanishpeakscountry.com/submit-spc-event/

• No Changes

Dining: https://spanishpeakscountry.com/business-directory/categories/dining

No Changes

Lodging: https://spanishpeakscountry.com/business-directory/categories/lodging

• No Changes

Shopping: https://spanishpeakscountry.com/business-directory/categories/shopping

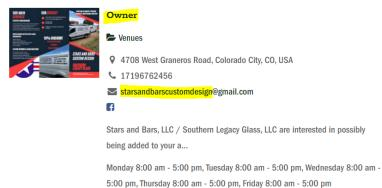
• No Changes

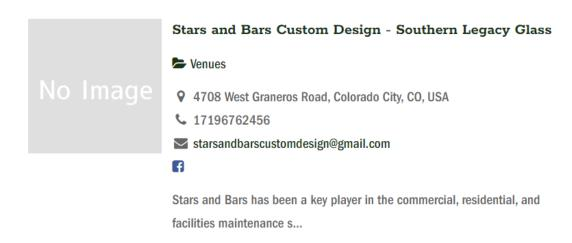
Play: https://spanishpeakscountry.com/business-directory/categories/play/

No Changes

Venues: <u>https://spanishpeakscountry.com/business-directory/categories/venues/</u>

• Should this say the company name instead of Owner? Also, they are on this page twice





Monday 8:00 am - 5:00 pm

• Heat needs to be capitalized

United heat Exchangers
> Venues
P.B. No 4412, C - 5 Private Industrial Estate SIDCO Post Coimbatore -
641021 Tamil Nadu, South India India
% 04222670982
💌 enquiry@heatexchanger.co.in
Intersection of the second sec

Galleries: https://spanishpeakscountry.com/business-directory/categories/galleries

• No Changes

0

0

Museums: https://spanishpeakscountry.com/business-directory/categories/museums

No Changes

Submit Listing: https://spanishpeakscountry.com/add-business-directory-listing/

No Changes

PAGE ARTICLES

- <u>https://spanishpeakscountry.com/la-veta/</u>
 - This word needs to be plural

La Veta may be small and laid-back, but it's also the art hub of the Spanish Peaks Region. Galleries featuring local, national, and international artists dot La Veta's quaint Main Street. Visitor and locals

- o are also encouraged to explore the class offerings at the La Veta School
- <u>https://spanishpeakscountry.com/stonewall/</u>

- Need to remove these two periods for consistency
 - Attractions Near Stonewall
 - Bosque del Oso State Wildlife Area
 - Great Dikes of the Spanish Peaks.
 - Monument Lake.
 - North Lake
 - Sangre de Cristo Mountains

0

- <u>https://spanishpeakscountry.com/blanca-peak/</u>
 - This link takes people back to the homepage, can we link it to the trail instead?

Many hikers who ascend Blanca Peak begin at the Lily Lake trailhead.

0

0

- <u>https://spanishpeakscountry.com/sangre-de-cristo-mountains/</u>
 - Need to add the word "the" before "Raton" and before "the Wet Mountains" we need "while" (..., the Raton basin sits on the southeast side, while the Wet Mountains..)

The mountains were pushed up about 27 million years ago as one big chunk of rock. The San Luis Valley runs along the west side of the mountains, Raton basin sits on the southeast side, the Wet Mountains and the Front Range are to the northeast, and the Rio Grande Rift Zone runs down the middle.

- https://spanishpeakscountry.com/volcanic-plugs-buttes-and-cones-in-spanishpeaks-country/
 - Should these be clickable? (same question on this page: <u>https://spanishpeakscountry.com/where-to-see-fall-colors-in-spanish-peaks-country/</u>)

Goemmer Butte

Goemmer Butte is in the valley between the West Spanish Peak and the Sangre de Cristos.

Gardner Butte

Gardner Butte is in the valley between the Mt. Mestas-Silver Mountain-Sheep Mountains group and Greenhorn Mountain.

Huerfano Butte

To be different, Huerfano Butte is on the edge of the high plains, southeast of the foot of Greenhorn Mountain, just below the south shore of the Huerfano River.

Badito Cone

 \cap

0

Badito Cone is actually a conical high point on a dike formation pointed directly uphill at the tops of Greenhorn Mountain. In the old days, travelers on the Taos (or Trapper's) Trail looked for Badito Cone as a

<u>https://spanishpeakscountry.com/historical-character-of-spanish-peaks-country/</u>

o "was an attorney"

JUDGE SPRUCE M. BAIRD

A friend of Sam Houston's, Judge Spruce M. Baird dealt in both land and cattle and was attorney and agent for the Vigil-St. Vrain Land Grant. For whatever reason, Judge Baird wore his bright red flannel underwear on the outside over his clothing.

• "worked as a trapper"

JAMES P. BECKWOURTH

Born in 1800, James P. Beckwourth was the son of a slave mother and a Virginia plantation owner. His father gave him a classical education.

In 1824, he headed west. For 40 years, he worked as trapper, guide, adventurer, and war leader of the Crows, finally dying among them in the lodge of Iron Bull in 1866.

<u>https://spanishpeakscountry.com/legendary-trails-of-southern-colorado/</u>

Sangre not Sange

In 1853, Capt. John Gunnison headed up the Huerfano River to Badito and then over the Sange de Cristo Pass. The route was easy, even crossing

- Cochetopa Pass was uneventful.
- <u>https://spanishpeakscountry.com/libre/</u>
 - o "and is distinguished"

Libre is one of the oldest art communes in the country and distinguished by its variety of architectural innovations. One of the only rules at Libre is

- <u>https://spanishpeakscountry.com/the-trujillo-homesteads/</u>
 - Remove the comma before 1901

0

0

- Meanwhile, Teofilo stuck to sheep and unfortunately became a target for the animosity of nearby Anglo cattle ranchers. In January, 1901, while he
- o was away from home attending a trial about an earlier incident, cattle
- https://spanishpeakscountry.com/spanish-peaks-countrys-state-trust-lands-andwildlife-areas/
 - Remove these quotation marks, there isn't an end set and they don't belong
 "Directions: From Walsenburg go south on I-25 to exit 42, Rouse Road. Turn west and then immediately south. The road will turn west again and
- <u>https://spanishpeakscountry.com/wahatoya-lakes-state-wildlife-area/</u>
 - I think this is one word

The main trail at this 203-acre state wildlife area meanders through

o fields, woods, and into a deep arroyo on the south side. There is a by-pass