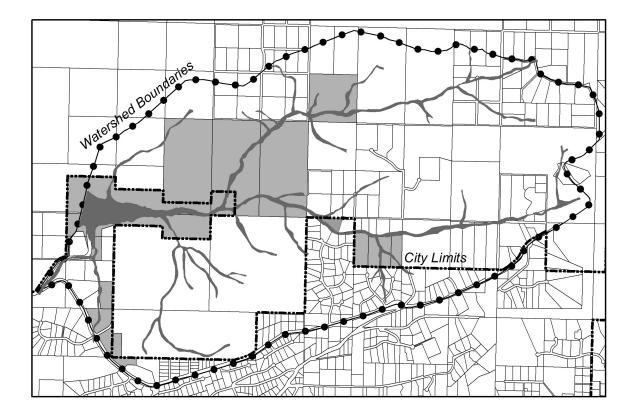
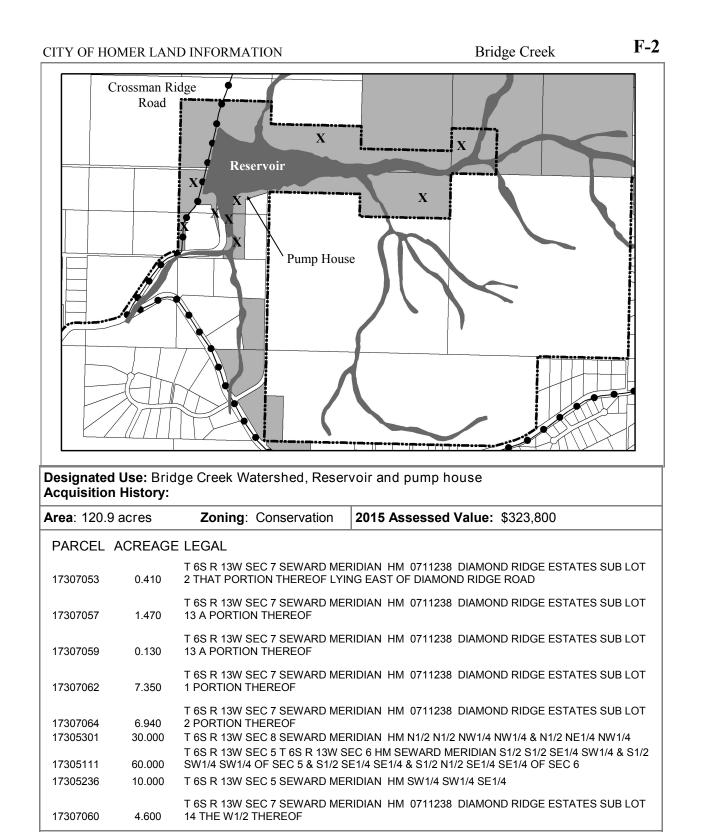
## City Lands within the Bridge Creek Watershed Protection District

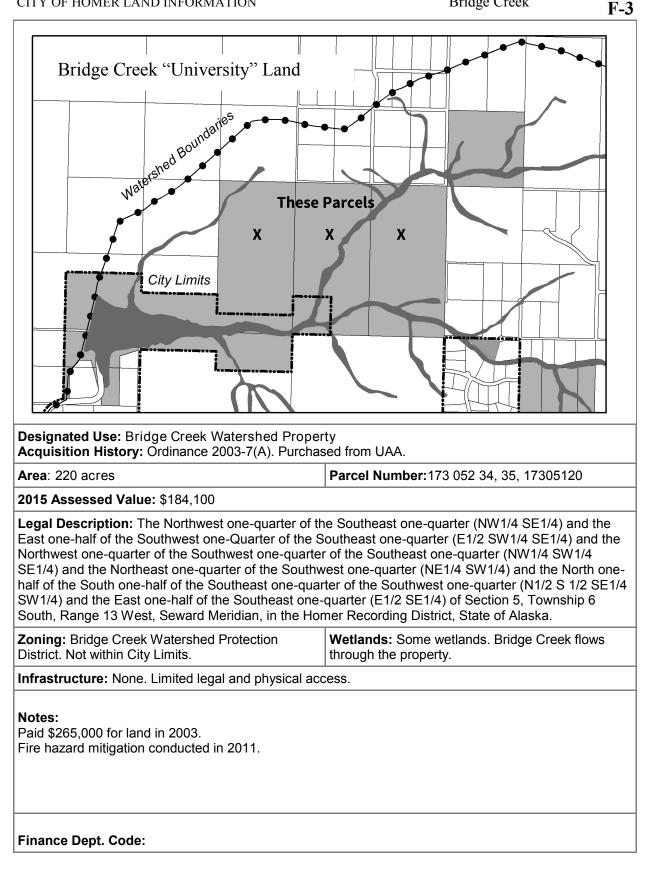
These properties lie within the Bridge Creek Watershed Protection District. Not all the lands within the district are in Homer City limits. The city owns 22 lots totaling 438.46 acres with an assessed value in 2016 of \$5,067,300. Lands include conservation purchases from the University of Alaska, Bureau of Indian Affairs, Kenai Peninsula Borough tax foreclosure, private parties, and water system infrastructure such as the reservoir, pump house, and water treatment plant and tanks.



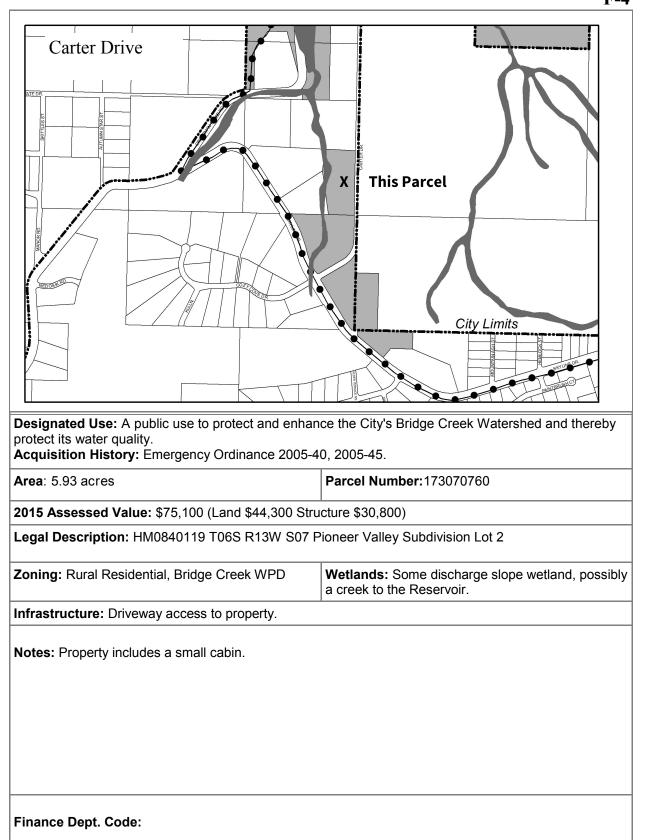
Section updated November 29, 2017



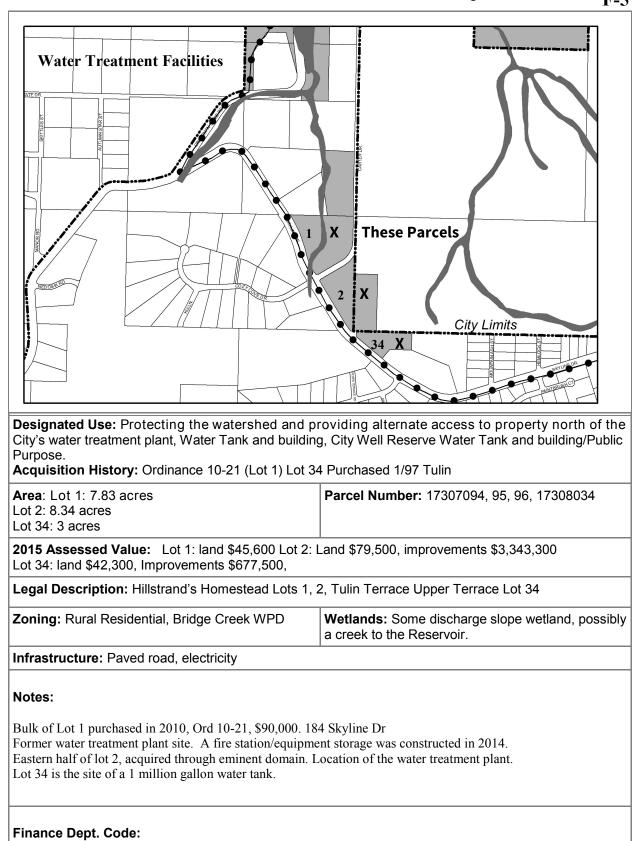
Finance Dept. Code:



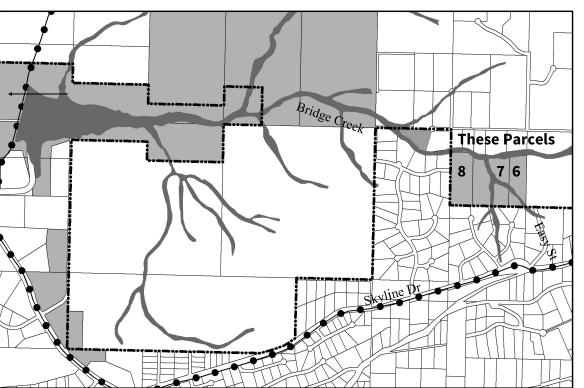
Bridge Creek **F-4** 







Bridge Creek



## **Designated Use:** Watershed Protection Purposes **Acquisition History:** Ordinance 2009-08(A)

**Area**: Lot 6: 6.91 acres, Lot 7: 13.38 acres Lot 8: 8.89 acres Total: 28.81 acres Parcel Numbers: 1736600 6, 7, 8

2015 Assessed Value: \$185,700 (all lots)

Legal Description: Lots 6,7 and 8, Roehl Parcels Record of Survey Amended

Zoning: Not in city limits.

**Wetlands:** about half the land is wetland. Bridge Creek is the northern boundary of these lots.

**Infrastructure:** Gravel access on Easy Street and Quinalt Ave. There is a gravel road with some sort of easement over lots 6 and 7.

## Notes:

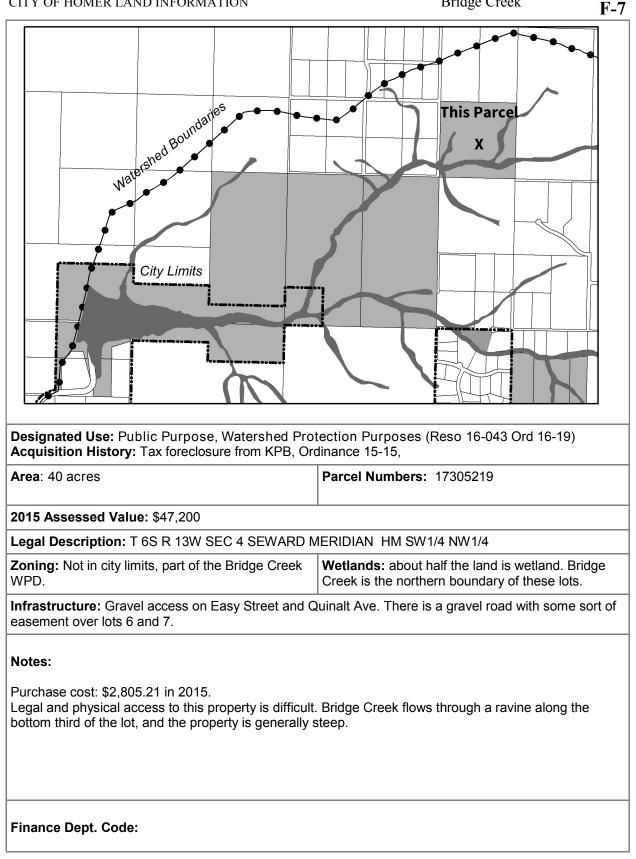
Lots purchased 2/25/09 Lot 6, \$58,735, recorded document 2009-000612-0 Lot 7, \$113,730, recorded document 2009-000613-0 Lot 8, \$75,565, recorded document 2009-000611-0 Total Cost: \$248,030

The northern lot line of these lots is bridge creek, and meanders as the creek meanders.

## Finance Dept. Code:

**F-6** 

Bridge Creek



Bridge Creek

