

# TOWN OF HIGHLAND BEACH AGENDA MEMORANDUM

**MEETING TYPE:** Town Commission Meeting

MEETING DATE March 15, 2022

**SUBMITTED BY:** Ingrid Allen, Town Planner, Building Department

**SUBJECT:** Introduction to a proposed amendment to the Town Code of Ordinances

regarding Accessory Marine Facilities.

## SUMMARY:

Former Vice-Mayor, Greg Babij, is sponsoring an amendment to the Accessory Marine Facilities regulations found in Section 30-68(g) and (h) of the Town Code. This proposed amendment is further detailed in Mr. Babij's attached draft report (Attachment No. 1). Staff has prepared the following table which compares each proposed change with any current Town Code regulation that may apply:

Proposed amendment	Current Town Code regulation			
Maximum height for accessory marine facilities at Base Flood Elevation (BFE) plus 7 feet.				
2. Exempt personal watercraft (PWC) lifts (as defined in Sec. 30-131) from the requirement that "in no case shall the lift be higher than the superstructure of the boat when lifted" or remove requirement	Boat Lift is defined as "the bottom of the keel of any boat shall not be hoisted greater than one foot above the minimum seawall elevation. In no case shall the lift be higher than the superstructure of the boat when lifted." (Sec. 30-131).			
from Town Code. Note that given the low profile of such PWCs, compliance is problematic unless a variance is sought by Applicant.	Personal Watercraft lift (PWL) includes a mechanical/electrical device for lifting jet skis, canoes, kayaks or other small watercraft out of the water. (Sec. 30-131).			

Proposed amendment	Current Town Code regulation
3. Maximum seawall cap width of 3 feet and maximum 8 foot width for seawall cap plus dock, as measured from the property line.	In waterways not regulated by the U.S. Army Corps of Engineers, docks and mooring structures shall not extend into any waterway more than five (5) feet. In waterways regulated by the U.S. Army Corps of Engineers, docks and mooring structures may extend to that distance allowed by said agency (Sec. 30-68(g)a. and b.). Note that USACE regulates Intracoastal Waterway, canals and lakes in Town.
4. Encroachment into water is 25 ft or 25% of waterway width (measured from the shortest distance adjacent to property line) whichever is less.	See No. 3 above.
5. 10 foot side setback for all zoning districts. For lots less than 100 feet in width, setback is 10% of width; however, setback cannot be less than 5 ft.	Single-family zoning districts: <b>25 foot</b> side setback. For lots with a width of 50 feet or more but less than 70 feet, <b>15 foot</b> side setback. For lots with less than fifty feet abutting the water, the planning board may grant a special exception for the installation of a seawall mounted davit type lifting device (but not a dock structure) after being satisfied as to the protection of neighboring property and no infringement of standard navigation practices. Multi-family Zoning districts are exempt from side setback <b>(Sec. 30-68(g)(6)d.)</b>
6. Require a ladder for every 50 feet of dock.	Town Code is silent on ladders.

Note that at the September 10, 2020 Planning Board meeting, staff provided, at the request of the Planning Board Chair, a discussion item that included other municipal piling height limits. Given the proposed amendment to the Town Code includes a maximum height for accessory marine facilities, the Commission may find the discussion memorandum helpful in the review and consideration of this introduction item (Attachment No. 2). Staff has also prepared a table that lists recent Town boat lift requests and their corresponding piling height and extension into the waterway (Attachment No. 3). The table also compares the applicable extension requirements for both the Cities of Pompano Beach and Boca Raton.

The proposed amendment was reviewed by Applied Technology & Management, Inc. (ATM), a coastal and marine engineering consultant who has a Professional Services Agreement with the Town. A report was provided by Dr. Michael G. Jenkins, ATM's Coastal Engineering Principal (Attachment No. 4). Dr. Jenkins indicates under item No. 1 of his report, that the Town's requirement that all accessory marine facilities receive Planning Board approval (Sec. 30-68(g)) is not a common requirement and that Board approval is typically reserved for sites with special and unique circumstances. Note that Section 30-46 of the Town Code currently requires public notice for Planning Board hearings. Although not included in Mr. Babij's

proposed amendment, the Town Commission should be mindful that if Commission consideration is given to reserving Planning Board approval only for those sites with special and unique circumstances, public notice provisions and public comment would only then apply to such special and unique sites. Those accessory marine facility requests that are not special and unique sites would be administratively approved by staff so long as they are consistent with Town Code regulations.

For reference purposes, attached are the current regulations applicable to accessory marine facilities found in Section 30-68 (g) and (h) of the Town Code (Attachment No. 5).

## **FISCAL IMPACT:**

N/A

#### ATTACHMENTS:

Attachment No. 1 – Draft report from Greg Babij

Attachment No. 2 - Planning Board discussion memorandum – September 10, 2020

Attachment No. 3 - Recent Town boat lift requests table

Attachment No. 4 - ATM report

Attachment No. 5 - Section 30-68 (g) and (h) Town Code of Ordinances

Ordinance Process flowchart

## **RECOMMENDATION:**

At the discretion of the Commission.

**DRAFT** Proposed Revisions to Marine Accessory Ordinances

#### Abstract:

The existing marine accessory ordinances lack some detail and it is recommended they are enhanced to provide clarity on topics that have been a source of ambiguity and contention. Items like maximum allowable height of marine accessories, ambiguity around jetski lifts vs. boat lifts, and the process of dealing with marine accessories in where there is a discontinuity in the waterway (i.e corner lots, end of canals) have all been points of contention between residents and the Building Department, due to lack of detail.

Additionally, this is an opportune time to consider revising certain other components of the current ordinances to address anticipated future conflicts or in some cases better conform with code used by surrounding towns.

While reviewing the recommended changes, it may be beneficial to envision the concept of a 3-dimensional box that sits on the rear property line of any waterfront lot. Marine accessories must completely fit within the box to be permissible. Otherwise, they would be required to go through the process of obtaining a variance.

#### **Summary of Recommendations**

## 1) Define a Maximum Allowable Height of Marine Accessories: Recommended Maximum Height: Base Flood Elevation plus 7 feet.

There have been multiple debates around what is an acceptable height of boat lifts. The current codes only state that a boat lift shall not be higher than the superstructure of the boat when lifted, but is silent on how high up in the air the combined boat lift and boat can be. This leaves open the potential for installing boatlifts on top of excessively high pilings, as long as the boat lift is fully retracted so the boat will be higher than the lift itself.

It is recommended that the "height" of the 3 dimensional box behind any waterfront property be Base Flood Elevation plus 7 feet. Referencing Base Flood Elevation allows the ordinance to be dynamic with sea level rise, as it is a reference datum that has been occasionally revised higher by the US Government in conjunction with the sea level. Pilings, and also the boat lift components must not be higher than this recommended maximum allowable height.

## 2) Amend existing language related to Jetski (Personal Watercraft) Lifts

The current codes are excessively onerous for jetski lifts, relative to boat lifts. As Section 30-131 is written, the bottom of the keel of any boat shall not be hoisted greater than one foot above the minimum seawall elevation, and in no case shall the lift be higher than the superstructure of the boat when lifted.

Because of the low vertical profile of a jetski (3 feet) relative to the vertical profile of a boat lift (7 feet), a boat lift can be installed to hold a boat, but the very same boat lift would not be permissible if it is used to instead lift a jetski.

It is recommended the current code be amended by either by removing the section that states *in no case shall the lift be higher than the superstructure of the boat when lifted,* or simply exempt jet skis (personal watercraft) from this code.

3) Define a maximum width of a seawall cap and also a maximum width of a dock out into the water. Recommended maximum new seawall cap width of 3 feet as measured from the property line Recommended maximum dock plus seawall cap width of 8 feet as measured from the property line

As properties are redeveloped and seawalls are replaced, there exists the potential for residents to look to "extend" their effective usable property out into the water by building a new seawall outside of the existing seawall. There is also the potential for properties to get extended by pouring excessively wide seawall caps on top of new seawalls and building excessively wide docks.

By limiting the maximum seawall cap width from the property line, and also the maximum distance the seawall cap plus dock can extend from the property line, the risk of one property owner effectively creating their own peninsula is minimized.

It is recommended that the waterside edge of any new seawall cap be limited to 3 feet from the property line, whether it is on top of a new wall, or is a cap raise on top of an existing wall.

Additionally, it is recommended that any new dock built is limited to a maximum distance of 8 feet out into the water as measured from the property line. This would allow for the outer edge of neighboring docks to all be limited to the same distance from the property line regardless of seawall cap size. For example, if a property has a 2 foot wide seawall cap, then that property would be allowed to have a 6 foot wide dock, and meet the maximum combined width of 8 feet. While if a neighboring property has a 3 foot wide seawall cap, they would be limited to a dock width of 5 feet.

Lastly it is recommended that language be added into the code to limit the installation of no more than 1 new seawall outside of the original property seawall that abuts the property line. This eliminates the risk that new seawalls are repeatedly installed on the waters edge side of existing seawalls, which would effectively create a man-made peninsula.

4) Define a Maximum Distance that Marine Accessories can Extend into the Water Recommended Maximum Distance: The lesser of 25 feet from the property line or 25% of the waterway width.

This recommendation can be thought of as the perpendicular edge of the 3 dimensional box, as measured from the property line straight out into the water.

The town codes [Sec. 30-68(g)(6)a and b] simply defer to the Army Core of Engineers for approval of distance into water. It is recommended that the maximum distance be limited to the lesser of 25 feet or

25% of the width of the canal or waterway. Additionally, this distance will be measured from the shortest distance between the two properties in question.

This maximum distance of 25 feet is not an arbitrary value. It was chosen to allow residents to mix and match combinations of seawall cap widths, dock widths and boat lift widths of reasonable size without having to obtain a variance.

The chart below shows the various widths of boatlifts ranging from small boats to very large boats. For illustration, a typical 40 ft powerboat may weigh 30,000 to 40,000 lbs., and that lift is 16 ft wide (center to center) which is 17 ft wide when measured to the outsides of all pilings.

This very standard lift size could be installed at any home that has also conformed to the recommended seawall cap and dock widths, and stay at the 25 ft maximum distance:

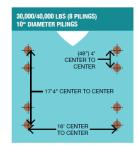
3 ft seawall cap + 5 foot dock + 17 foot boatlift = 25 ft.

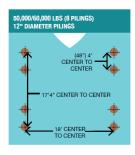
On the larger end of the spectrum, a 120,000 lb boatlift could hold about the largest size boat an owner would probably want to be able to lift behind a residential property. That boatlift is 22 ft wide center to center, which would be 23 feet wide to the outsides of the pilings. This "mega lift" could still fit in a back yard, but it would have to be right up against a seawall cap, as there is no room for a dock. Early seawall caps were 2 feet wide, and newer caps are 2.5 feet to 3 feet wide. Also note this lift could be installed at a property that has a 3 foot new cap, by notching out 1 foot where the inside pilings are installed. And again this is an extreme outlier example.

A much more typical boat lift for very large boats would be a 50,000 or 60,000 or even possibly an 80,000 lb. lift and the widths there easily stay within the maximum 25 foot threshold with a 3 foot wide seawall cap.

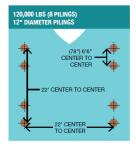
I am not sure Highland Beach has ever had a request to install an 80,000 or 120,000 lb. boatlift, as those are a very rare size.

**Piling Setting Dimensions for Yacht Lifts** 









5) Amend Side setbacks to utilize a smoothed definition instead of the complicated step function definition. Additionally apply the new definition to all property types.

The current town codes utilize a step function where the side setbacks jump at discrete intervals. For example, if a single family zoned property is 71 feet wide, the side setbacks are 25 feet on each side. Comparatively, if a single family zoned property is 69 feet wide, the side setbacks are 15 feet on each

side. Additionally, there exists a different set of side setbacks for single family zoning vs multi-family zoning. Multi-family zoning has a zero foot setback.

It is recommended that the side setbacks be a smoothed function and are less for smaller properties so as to enhance the ability to utilize the water frontage. It is also recommended that the same set of rules apply to all properties equally, regardless of zoning.

#### **Recommendations for Side setbacks:**

- -For properties with waterline length of 100 feet or more: 10 foot side setback on either side. This setback matches surrounding towns such as Boca Raton, Hillsboro Beach, and Ocean Ridge.
- -For properties with waterline length of less than 100 feet: the side setbacks are proposed to be 10% of property waterline length on either side, with a minimum setback of 5 feet, on either side.

Utilizing this framework, a 71 foot wide property would have side setbacks of 7.1 feet, and a 69 foot property would have side setbacks of 6.9 feet.

Lastly, it is recommended that the current code clarify that with measurements will be made based on the assumption that a lot line is extended beyond said property line on a line perpendicular to the seawall or bulkhead. This clarification will provide clarity when measurements are being made with properties that have lot lines that are not perpendicular to the seawall, such as pie shaped lots.

## 6) Require a Ladder for every 50 feet of dock.

This is simply a requirement in most surrounding towns and our code is silent.

7) Strengthen existing language on the approval process of marine accessories in areas where there is a discontinuity in the waterway by acknowledging that they are a "special case" and external expertise will be utilized.

The majority of conflicts are associated with areas where there is a discontinuity in the waterway such as an abrupt restriction in the waterway width, end of canals, or corner lots or lots that extend into a waterway. The current code is a bit nebulous around these more complicated properties, and in some cases boatlifts have previously been installed in locations where one property owner is inadvertently restricting or blocking an adjacent property owner of the ability to also install a boatlift.

This situation was discussed extensively with the Marine Consultant, and in his expert opinion, no code can be written to address every possible potential scenario within the town. His recommend course of action is to treat any property that has a small water frontage (perhaps less than 50 feet) or that has a discontinuity in the waterway as "a special case." In these special cases, the standard procedure will be to consult with a marine expert who will make recommendations to the planning board on locations and maximum permissible sizes of marine accessories, with the intention of making sure all surrounding property owners are not having their ability to also utilize the waterway restricted. The code already allows for outside experts for review of development approval requests via Sec. 30-12. The recommended code change is simply to clarify to all parties that a consultation with a marine consultant along with a consultant recommendation to the planning board will be part of the approval process in these special cases.

The planning board can then decide what will be permitted. If a resident disagrees with the planning board's approval, and feels that their access is being restricted as a result of a marine accessory installation, they can seek remedy through the court system.



## TOWN OF HIGHLAND BEACH AGENDA MEMORANDUM

**MEETING TYPE:** Virtual Planning Board Meeting

**MEETING DATE** 9/10/2020

**SUBMITTED BY:** Ingrid Allen, Town Planner, Building Department

**SUBJECT:** Discussion on piling height limits and Town Code deficiencies

pertaining to accessory marine facilities.

#### **BACKGROUND:**

On August 15, 2020, Planning Board Chairperson, David Axelrod, made the following two inquiries to Town staff:

- 1. Whether other local municipal codes provide height limits on pilings; and
- 2. Whether there are any other deficiencies in the Town Code as it pertains to accessory marine facilities.

Staff was directed by Town Manager, Marshall Labadie, to proceed with preliminary research on these inquiries.

#### SUMMARY:

## Height limits on pilings:

The Town of Highland Beach's Code of Ordinances does not provide height limits for boat lift pilings. Upon staff review of the municipal codes for Boca Raton, Delray Beach, Manalapan, North Palm Beach and Ocean Ridge, no provisions for lift piling height were found. The municipal codes of Sanibel and Cape Coral both provide height provisions for mooring pilings as provided in Table 1 below (Note that Cape Coral also provides a maximum elevation provision for "pilings"). Jupiter Island's municipal code states for pilings supporting a dock or used in conjunction therewith shall not be higher than eight feet above mean high water. Moreover, Jupiter Island provides hoisting and daviting provisions for boats as follows:

Section 3.07F.(b) No boat shall be hoisted or davited to such a height that the top of the main superstructure, but not including masts, antennas, outriggers or other attachments to said boat, shall be more than eight feet above mean high water, and no boat exceeding 31 feet in overall length shall be hoisted or davited from the water and supported by a dock, unless approved by the impact review committee using the standards set forth in article X, division II, section 2.04 (see Attachment No. 1)

The municipal code for Lighthouse Point contains provisions for the number of individual pilings which may be installed adjacent to any property as provided in Table 2 below.

TABLE 1

MUNICIPALITY	PILING HEIGHT PROVISION	NOTES	
Sanibel	Height of mooring pilings, maximum ten feet above mean high water (Sec. 126-886).	"Mooring Piling" is not defined in Sanibel's Municipal Code.	
Cape Coral	Mooring Pilings shall not be higher than eight feet above mean high water (Section 5.4.5.).	"Mooring Piling" is not defined in Cape Coral's Municipal Code.	
	The elevation of pilings shall not exceed 10 feet above the seawall cap or, if no seawall exists, 13 feet above mean water level (Section 5.4.2.).		
Jupiter Island	Pilings supporting a dock or used in conjunction therewith shall not be higher than eight feet above mean high water (Section 3.07C1.b.)		

TABLE 2

LIGHTHOUSE POINT: Section 42-380(d)(1) The number of individual pilings which may be installed adjacent to any property shall be as follows:

Properties With Eight (8) Foot Side Setbacks		Properties With Seven and One-Half (7½) Foot Side Setbacks		
Linear Feet of Frontage Along Water	Maximum # of Pilings Allowed	Linear Feet of Frontage Along Water	Maximum # of Pilings Allowed	
0—60	0	0—60	0	
Over 60—136	2	Over 60—135	2	
Over 136—176	3	Over 135—175	3	
Over 176 +	4	Over 175 +	4	

## Deficiencies:

Section 30-68 (g)(6)d.2. of the Town Code provides for a contradictory provision regarding the side yard setback requirement for accessory marine facilities in multifamily zoning districts. This section currently reads as follows:

Multifamily zoning districts: Five (5) feet, measured from the perimeter property lines. In multifamily residential zoning districts, marine facilities shall be exempt from side yard setback requirements for all interior lot lines.

Initially, the provision states that a five (5) foot setback is applicable; however, the second sentence exempts multifamily residential zoning districts from the side yard setback requirement. While this conflicting text could be addressed independently from the other accessory marine facility regulations, staff suggests that a marine consultant be retained to holistically assess the current Town Code regulations pertaining to accessory marine facilities and determine deficiencies. Marine consultant considerations could include whether provisions for lift piling height or hoisting of boats, along with corresponding definitions, should be incorporated into the Town Code.

## FISCAL IMPACT:

N/A

#### **ATTACHMENTS:**

Attachment No. 1 – Jupiter Island standards for impact review.

## **RECOMMENDATION:**

Board discussion.

Sec. 2.04. - Standards for impact review of hoisted boats in excess of 31 feet in length or in excess of eight feet in height above mean high water.

The decision-maker shall approve an application for a hoisted boat that exceeds the maximum length and/or height if the applicant demonstrates that:

- A. The proposed hoisted boat will not adversely affect the public interest; and
- B. The proposed hoisted boat is consistent with the surrounding neighborhood character; and
- C. The visibility of the proposed hoisted boat from public rights-of-way and adjacent properties is minimized in a manner that is consistent with the surrounding neighborhood character; and
- D. The landscape buffer along the side property lines minimizes the visibility of the proposed hoisted boat; and
- E. The proposed hoisted boat will not cause substantial injury to the value of any other property in the neighborhood where it is to be located; and
- F. The proposed hoisted boat will be compatible with adjoining properties and the intended purpose of the district in which it is to be located; and
- G. The proposed hoisted boat will not result in an obvious departure from the aesthetic character of the neighborhood; and
- H. The proposed hoisted boat is situated in a manner that does not materially obstruct the waterfront views from neighboring property; and
- I. The proposed hoisted boat will be associated with a dock which is conforming to all town regulations; and
- J. The proposed hoisted boat does not exceed 41 feet in length or contain more than two levels.

(Ord. No. 342, § 2, 9-17-13)

## **BOAT LIFTS REQUESTS**

ADDRESS	# OF PILINGS	HEIGHT OF PILING/TOP OF LIFT BEAM <sup>1</sup>	LIFT EXTENDS INTO WATERWAY (FROM PL)	POMPANO BCH REGULATIONS FOR EXTENDING INTO	BOCA RATON REGULATIONS FOR EXTENDING INTO	NOTES
				WATERWAY (FT) <sup>2</sup>	WATERWAY (FT) <sup>3</sup>	
2021						
4205 Intracoastal Dr APPROVED	8	5'/6'6"	25′	20 (Approx. 145 ft width of waterway)	20	
4408 Intracoastal Dr APPROVED	0	0/6′6″	18′	18.6 (Approx. 93 ft width of waterway)	20	
4206 Intracoastal Dr APPROVED	4	5'/6'6"	18.5′	20 (Approx. 100 ft width of waterway)	20	
1118 Bel Air Dr APPROVED	0	0/7'8"	16	20(Approx. 155 ft width of waterway)	20	
2020						
1006 Grand Ct DENIED	10	7'/8'6"	18'6"	20 (Approx. 150 ft width of waterway)	20	
4318 S Ocean Blvd  APPROVED	0	0/7′3″	20′	20 (Approx. 100 ft width of waterway)	20	
2019						
2727 S. Ocean Blvd (slip 5A and 5B) APPROVED	4	Not provided on plans	33'9" (SEE NOTES)	20 (Approx. 316 ft width across ICW)	20	Extension into waterway was measured from seawall. Note that property line is west of seawall, in the water.
4014 S. Ocean Blvd APPROVED	4	Not provided on plans	21'6" (SEE NOTES)	20 (Approx. 337 ft width across ICW to dock)	20	Extension into waterway was measured from dock. Note that property line is west of dock, in the water.

<sup>&</sup>lt;sup>1</sup>Measured from the dock.

**PL** – Property Line

**FT** – Feet

Note: Neither Pompano Beach nor Boca Raton code regulations provide for a maximum piling height.

<sup>&</sup>lt;sup>2</sup>Pompano Beach allows lift to extend to a distance **20%** of the width of the waterway or 20 feet, whichever is less.

<sup>&</sup>lt;sup>3</sup>Boca Raton allows lift to extend to a distance **25%** of the width of the waterway or 20 feet, whichever is less. For portions of a boat lift constructed beyond 20 percent of the width of the canal, only wood pilings may be utilized and no part of a boat lift structure shall extend beyond the face of the wood pilings nearest the canal center.



2/11/22

Ingrid Allen Town Planner Town of Highland Beach 3614 S. Ocean Boulevard Highland Beach, FL 33487

Re: Accessory Marine Facility Code Amendments Relative to Boat Lifts
Town of Highland Beach

Ms. Allen,

This correspondence is provided as additional discussion and opinion regarding changes to Town of Highland Beach code relative to 'Accessory Marine Structures' and specifically boat lifts as defined within sec. 30-68 of municipal code. Items are discussed relative to potential changes to specific requirements of the current code.

1. Requirement for Accessory Marine Facilities to receive Planning Board approval

The requirement that all accessory marine facilities receive planning board approval (ref. Sec. 30-68 Supplemental district regulations (g)(3)) is not a common requirement within coastal communities. Boat lifts are generally allowed with restrictions without planning board approval. Board approval is typically reserved for sites with special and unique circumstance (see item 6. below) or for variance requests from the standard provisions defined in code. The requirements for lift installation are generally defined by code in terms of limitations to the location (setback) and overall size of the structure. These limitations meet the intent to minimize impacts to adjacent properties, allow for safe navigation and minimize impacts to view.

2. Requirement of setbacks for all zoning districts

Requirements for minimum setbacks for all zoning districts are a standard practice and are a key provision to meet the intent to minimize impacts to adjacent properties, allow for safe navigation and minimize visual impacts. The zero-foot setback for multi-family zoning within the Town's current code is anomalous and does not provide a sufficient setback to meet the intent. Required minimum setbacks for boatlifts and docks vary considerably by jurisdiction. The nominal width of lots within a municipally are generally relevant to this provision. Areas with larger lots tend to have larger setback requirements, while areas with smaller lots have lesser setback requirements to allow for reasonable use.

## 3. Limits to waterway encroachment

Limitations to the distance structures can encroach into a waterway are a standard practice and meet the intent to allow for safe navigation and minimize impacts to adjacent properties and views. Encroachment maximum distances on the order of 25 feet (relative to the waterway edge) are fairly common, though additional restrictions for narrow waterways are also common practice. In general, a fifty-foot effective fairway width is a common design standard for residential canals.

## 4. Limitations to pile maximum height

Limitations to maximum pile height is not a common practice but does meet the intent to minimize impacts to view. This approach also addresses a related issue relative to overall vessel size. Limitations to pile height restrict the ability to lift vessels beyond a certain size which addressed both issues of view and waterway navigability. In terms of maximum height, it should be defined relative to a fixed vertical datum. Pile heights generally on the order of 12 feet (NAVD 88) (which equates to something on the order of 8 feet above dock height) meet the lifting requirements for most vessels.

#### 5. Limits to seawall cap and dock width

Limitations to Sewall cap and dock total width meets the intent to limit impacts to adjacent properties, waterway navigability and view. A total width of 8 feet (inclusive of the seawall cap and dock) is consistent with general practice.

6. Special and unique circumstances - Sewall discontinuities and corner lots

Regulation of boat lifts through minimum setbacks, size and height limitations are generally sufficient to meet the intent to minimize impacts to adjacent properties, allow for safe navigation and minimize impacts to view for waterways that are generally unform in dimension adjacent to the regulated property. The majority of conflicts are associated with areas where there is a discontinuity in the waterway such as an abrupt restriction in the waterway width, corner lots or lots that extend into a waterway. Application of uniform code provisions to address these areas are problematic as each circumstance is unique and requires consideration of the specific current and intended use and access to the waterway. These issues are further complicated by the range of boat types, sizes and performance characteristics which may be germane to both the use and potential for impact to adjacent properties. Such instances likely warrant further consideration by the Planning Board.

Sincerely,

Applied Technology & Management, Inc.

Michael G. Jenkins, Ph.D., P.E. Coastal Engineering Principal

Michael Digitally signed by Michael G Jenkins

STATE OF LORIO 1.0810 1.0

Printed copies of this document are not considered signed and sealed and the signature must be verified on any electronic copies.

Sec. 30-68. - Supplemental district regulations.

- (g) Accessory marine facilities:
  - (1) Accessory use. Accessory marine facilities, including docks, piers, launching facilities, boat basins, freestanding pilings and lifting and mooring devices, are permitted as accessory uses in all residential zoning districts. Accessory marine facilities shall be reviewed as special exceptions by the planning board which shall be the final authority on all applications unless the accessory marine facility is part of a site plan submittal or other application requiring town commission approval as provided for in section 30-36.
    - a. Accessory marine facilities shall not be used for commercial purposes.
    - b. Accessory marine facilities shall be used only by residents or their guests, and shall not be rented or leased to nonresidents or any other person other than owners or residents of the principal dwelling or dwellings. For the purpose of this section, the term guest shall mean a person or persons residing in a dwelling unit for a limited period of time, not to exceed a period of sixty (60) days within one calendar year, at the invitation of the owner or resident of the dwelling.
    - c. Accessory marine facilities shall not be a hazard to navigation.
  - (2) Boat basins. Boat basins are allowed in all zoning districts and reviewed by a special exception, subject to the additional standards listed below:
    - a. The edge of any improvements associated with a boat basin shall be located at least twenty-five (25) feet from side property lines.
    - b. The total length of improvements associated with a boat basin shall not exceed one-third (33.3%) of the length of the property line in which the basin is located.
    - c. Not more than twenty-five (25) percent of any boat moored in a boat basin may extend waterward of property line in which the basin is located.
    - d. The town, at the expense of the applicant, may utilize appropriate marine, engineering, construction, and related professionals to review all aspects of such application. Such professionals shall be utilized to ensure compliance with the requirements herein, to ensure a proposed basin will not be a hazard to navigation, and to ensure a proposed boat basin will not pose a potential hazard, via erosion or other action, to the stability of neighboring properties.
  - (3) Lifting devices. The installation of lifting devices or other means of securing boats (but not a boat dock) is allowed in all zoning districts. In addition to the requirements for a special exception, the planning board must also find that the lifting device will provide adequate protection of neighboring property and that there is no infringement of standard navigational practices.
  - (4) Boats and setbacks. When moored, any portion of a boat shall not extend beyond any property line, as extended waterward.
  - (5) *Enclosures.* Accessory marine facilities shall not be enclosed with walls, roofs, or any other structures or improvements.
  - (6) Installation. Accessory marine facilities shall comply with the installation standards listed below:
    - a. In waterways not regulated by the U.S. Army Corps of Engineers, docks and mooring structures shall not extend into any waterway more than five (5) feet.
    - b. In waterways regulated by the U.S. Army Corps of Engineers, docks and mooring structures may extend to that distance allowed by said agency.

- c. Measurement of the width or length of a dock, as applicable, shall be made from the property line.
- d. Marine facilities shall comply with the side yard setbacks listed below.
  - 1. Single-family zoning districts: Twenty-five (25) feet; provided, however, the side yard setback shall be fifteen (15) feet for any single-family lot with a lot width of fifty (50) feet or more but less than seventy (70) feet. For those lots with less than fifty (50) feet abutting the water, the planning board may grant a special exception for the installation of a seawall mounted davit type lifting device (but not a dock structure) after being satisfied as to the protection of neighboring property and no infringement of standard navigation practices.
  - 2. Multifamily zoning districts: Five (5) feet, measured from the perimeter property lines. In multifamily residential zoning districts, marine facilities shall be exempt from side yard setback requirements for all interior lot lines.
- (7) *Perpendicular docking.* Unless otherwise provided herein, boats shall not be moored or docked perpendicular to the property at which they are located.
  - a. A boat moored at the landward end of a canal constructed for boat docking purposes may be moored perpendicular to the property line, provided such mooring does not impede the navigation of adjacent property owners.
  - b. A boat moored in the Intracoastal Waterway may be moored perpendicular to the property line, subject to approval by the U.S. Army Corps of Engineers.
  - c. A request for perpendicular docking of a boat in a canal shall be considered as a special exception by the planning board. Applications for development order approval of perpendicular docking of boats shall be subject to all standards applicable to a special exception request, and the additional criteria contained herein:
    - 1. Location of docks, docked boats, and relation to side setbacks shall be established by the waterward extension of property lines.
    - 2. Perpendicular docking of boats shall not interfere with navigation of other boats within the affected canal, and will not be a hazard to navigation.
    - 3. Perpendicular docking of boats shall comply with all setbacks required for accessory marine facilities.
    - 4. Docks or accessory mooring facilities approved by the planning board for perpendicular docking of boats may exceed the maximum extension into a waterway allowed for accessory marine facilities.
    - 5. The building official or planning board may request evidence, prepared by a recognized marine expert, demonstrating the following:
      - Proposed perpendicular docking and related accessory marine facilities will not reasonably deny or otherwise limit the ability of abutting or adjacent property owners to construct accessory marine facilities;
      - ii. Proposed perpendicular docking and related accessory marine facilities will not reasonably deny or otherwise limit the normal ability of abutting or adjacent property owners to moor, maneuver, use or otherwise move a boat; and
      - iii. Proposed perpendicular docking and related accessory marine facilities will not deny reasonable visual access of abutting property owners to public waterways.

- (h) Dolphins, freestanding pilings, boat lifts, docks, and moorings:
- (1) *Installation.* In order to be installed, dolphins, freestanding pilings, boat lifts, docks, and moorings (collectively "mooring facilities") shall comply with all standards listed below:
  - a. The installation shall be subject to special exception approval by the planning board at an advertised public hearing.
  - b. The mooring facilities will be located in a canal or waterway at least eighty (80) feet in width.
  - c. The mooring facilities will not create a hazardous interference with navigation, endanger life or property, or deny the public reasonable visual access to public waterways.
  - d. Construction of all mooring facilities shall require a building permit.
- (2) Public notice. In addition to the requirements of section 30-46, written notice must be provided by first class mail to owners of property abutting the canal and located within five hundred (500) feet, as measured from both property lines along the canal bank, of the property in question.
- (3) *Documentation.* The building official or planning board may request evidence, prepared by a recognized marine expert, demonstrating the proposed mooring facilities will not be a hazard to navigation and will not deny reasonable visual access to public waterways.
- (4) Adjacent property. Installation of the mooring facilities shall not cause a hazardous interference with navigation, endanger life or property, or deny the adjacent property owners or public reasonable visual access to the public waterway.
- (5) *Navigation.* Installation of such mooring facilities shall not infringe upon standard navigational practices that are or may be used by abutting property owners.
- (6) Floating docks. Floating docks are permitted, subject to conformance with all zoning code requirements herein and compliance with all applicable building codes.

Sec. 30-131. - Definitions of terms.

Boat lifts means the bottom of the keel of any boat shall not be hoisted greater than one foot above the minimum seawall elevation. In no case shall the lift be higher than the superstructure of the boat when lifted.

Note that Section 30-131 has several accessory marine facility-related definitions including "dock, residential," "dolphin pilings," etc.