ORDINANCE NO. O-17-2024

AN ORDINANCE AMENDING THE ROOKERY PLANNED UNIT DEVELOPMENT TO ALLOW FOR DUPLEXES AS AN ADDTIONAL RESIDENTIAL PRODUCT TYPE; PROVIDING FOR CONFLICTS, SEVERABILITY, AND SETTING AN EFFECTIVE DATE.

WHEREAS, the City Council (the "Council") of the City of Green Cove Springs, Florida (the "City") approved a planned unit development known as the Rookery (formerly Ayrshire) under Ordinance No. O-06-2021 on August 17, 2021; and

WHEREAS, the City Council (the "Council") of the City of Green Cove Springs, Florida (the "City") approved an amendment to revise the geographical boundaries of the Rookery PUD under Ordinance No. O-09-2022 on May 3, 2022, which replaced Ordinance No. O-06-2021; and

WHEREAS, the City has received a request to amend Exhibit "C," Section C (Residential Development) and Section E (Site Development Criteria) of Ordinance No. O-09-2022 to add duplexes (2-unit residential dwelling) as a residential product type, to add development and locational criteria, and to revise the maximum percentage for each product type within the PUD; and

WHEREAS, the PUD approved for the Rookery in O-09-2022 will be replaced by this ordinance; and

WHEREAS, the City has the authority pursuant to its home rule and other statutory powers to rezone properties within the City; and

WHEREAS, a duly advertised public hearing was conducted on the proposed amendment on June 25, 2024 by the Planning and Zoning Board, sitting as the Local Planning Agency ("LPA") and the LPA reviewed and considered comments received during the public hearing concerning the application and made its recommendation for approval to the City Council; and

WHEREAS, the City Council considered the recommendations of the LPA at duly advertised quasi-judicial public hearings on August 6, 2024 and September 3, 2024 and provided for and received public participation; and

WHEREAS, the City Council has determined and found said application for the amendment to be consistent with the City of Green Cove Springs Comprehensive Plan and Land Development Regulations; and,

WHEREAS, for reasons set forth in this Ordinance that is hereby adopted and incorporated as findings of fact, that the Green Cove Springs City Council finds and declares that the enactment of this amendment is in the furtherance of the public health, safety, morals, order, comfort, convenience, appearance, prosperity, or general welfare.

NOW, THEREFORE, BE IT ENACTED BY THE CITY COUNCIL OF THE CITY OF GREEN COVE SPRINGS, FLORIDA, AS FOLLOWS:

SECTION 1. Recitals. The above recitals are true and correct and are hereby incorporated herein by reference.

SECTION 2. Rookery PUD Amended. The Rookery PUD, for the real property described in Exhibit "A" hereto, is hereby revised.

SECTION 4. That Exhibit "C" regarding the PUD for Rookery Development, is hereby revised and replaced.

SECTION 5. ORDINANCE TO BE CONSTRUED LIBERALLY. This ordinance shall be liberally construed in order to effectively carry out the purposes hereof which are deemed to be in the best interest of the public health, safety and welfare of the citizens and residents of Green Cove Springs, Florida.

SECTION 6. REPEALING CLAUSE. All ordinance or parts of ordinances in conflict herewith are, to the extent of the conflict, hereby repealed.

SECTION 7. SEVERABILITY. It is the declared intent of the City Council of the City of Green Cove Springs that, if any section, sentence, clause, phrase, or provision of this ordinance is for any reason held or declared to be unconstitutional, void, or inoperative by any court or agency of competent jurisdiction, such holding of invalidity or unconstitutionality shall not affect the remaining provisions of this ordinance, and the remainder of the ordinance after the exclusions of such part or parts shall be deemed to be valid.

SECTION 8. EFFECTIVE DATE. Upon its adoption by the City Council, this ordinance shall become effective immediately.

INTRODUCED AND APPROVED AS TO FORM ONLY ON THE FIRST READING BY THE CITY COUNCIL OF THE CITY OF GREEN COVE SPRINGS, FLORIDA, IN REGULAR SESSION THIS 6TH DAY OF AUGUST 2024.

CITY OF GREEN COVE SPRINGS, FLORIDA

Steven R. Kelley, Mayor

ATTEST:

Erin West, City Clerk

APPROVED AS TO FORM ONLY:

L. J. Arnold, III, City Attorney

PASSED ON SECOND AND FINAL READING BY THE CITY COUNCIL OF THE CITY OF GREEN COVE SPRINGS, FLORIDA, IN REGULAR SESSION THIS 3rd DAY OF SEPTEMBER 2024.

CITY OF GREEN COVE SPRINGS, FLORIDA

Steven R. Kelley, Mayor

ATTEST:

Erin West, City Clerk

APPROVED AS TO FORM ONLY:

L. J. Arnold, III, City Attorney

EXHIBIT A

Legal Description of PUD Property

A portion of Section 38 of the George I.F. Clarke Grant, Township 6 South, Range 26 East, Clay County, Florida, being a portion of those lands described and recorded in Official Records Book 1545, page 513 and a portion of Parcel "A" as described and recorded in Official Records Book 3316, page 1098, both of the Public Records of said county and being more particularly described as follows:

For a Point of Reference, commence at the intersection of the Southerly right of way line of Green Cove Avenue, a variable width right of way as presently established, with the Westerly right of way line of CSX Railroad, a 100 foot right of way as presently established; thence South 21°54'49" East, along said Westerly right of way line, 1424.74 feet to the Point of Beginning.

From said Point of Beginning, thence South 21°54'49" East, continuing along said Westerly right of way line, 1502.39 feet to the Northeast corner of those lands described and recorded in Official Records Book 3855, page 1391, of said Public Records; thence North 77°06'26" West, departing said Westerly right of way line and along the Northerly line of last said lands, 66.98 feet to the Northwesterly corner thereof; thence Southerly along the Westerly boundary line of last said lands the following 3 courses: Course 1, thence South 21°54'49" East, 3242.16 feet; Course 2, thence South 68°05'09" West, 1307.43 feet; Course 3, thence South 21°54'51" East, 1003.87 feet to a point lying on the Northerly line of that certain Access & Maintenance Easement described and recorded in Official Records Book 3855, page 1394, of said Public Records; thence Westerly along said Northerly line the following 26 courses: Course 1, thence South 37°01'31" West, departing said Westerly boundary line, 149.07 feet to the point of curvature of a curve concave Northwesterly having a radius of 955.00 feet; Course 2, thence Southwesterly along the arc of said curve, through a central angle of 16°37'06", an arc length of 276.99 feet to a point on said curve, said arc being subtended by a chord bearing and distance of South 45°20'05" West, 276.02 feet; Course 3, thence South 67°24'13" West, along a non-tangent line, 105.10 feet; Course 4, thence South 53°45'05" West, 12.16 feet; Course 5, thence South 13°14'26" West, 24.72 feet; Course 6, thence South 63°07'28" West, 859.11 feet; Course 7, thence North 26°52'32" West, 5.00 feet; Course 8, thence South 63°07'28" West, 382.73 feet; Course 9, thence North 26°52'32" West, 31.65 feet; Course 10, thence South 63°07'28" West, 74.60 feet; Course 11, thence South 26°52'32" East, 36.65 feet; Course 12, thence South 63°07'28" West, 102.14 feet to the point of curvature of a curve concave Northerly having a radius of 955.00 feet; Course 13, thence Westerly along the arc of said curve, through a central angle of 22°47'15", an arc length of 379.82 feet to the point of tangency of said curve, said arc being subtended by a chord bearing and distance of South 74°31'05" West, 377.32 feet; Course 14, thence South 85°54'43" West, 731.91 feet; Course 15, thence North 04°05'17" West, 5.00 feet to a point on a non-tangent curve concave Northerly having a radius of 250.00 feet; Course 16, thence Westerly along the arc of said curve, through a central angle of 05°44'03", an arc length of 25.02 feet to the point of tangency of said curve, said arc being subtended by a chord bearing and distance of South 88°46'45" West, 25.01 feet; Course 17, thence North 88°21'14" West, 61.78 feet; Course 18, thence North 19°49'14" West, 8.30 feet; Course 19, thence North 55°44'57" West, 30.16 feet; Course 20, thence South 67°18'10" West, 29.23 feet; Course 21, thence South 07°09'24" West, 17.00 feet; Course 22, thence North 88°21'14" West, 362.37 feet; Course 23, thence South 01°38'46" West, 5.00 feet; Course 24, thence North 88°21'14" West, 800.00 feet; Course 25, thence North 01°38'46" East, 10.00 feet; Course 26, thence North 88°21'14" West, 355.52 feet to a point lying on the Easterly right of way line of County Road 15A (South Oakridge Avenue), a 100 foot right of way as presently established; thence North 02°07'57" East, along said Easterly right of way line, 5150.65 feet to the Southwest corner of those lands described and recorded in Official Records Book 3863, page 203, of said Public Records; thence Easterly along the Southerly and Southeasterly lines of last said lands the following 9 courses: Course 1, thence South 88°31'42" East, departing said Easterly right of way line, 282.59 feet; Course 2, thence North 21°17'17" East, 161.55 feet; Course 3, thence South 68°42'43" East, 287.10 feet; Course 4, thence South 58°52'43" East, 32.90 feet; Course 5, thence South 37°48'54" East, 22.40 feet; Course 6, thence North 70°53'31" East, 15.20 feet; Course 7, thence North 34°14'49" East, 52.23 feet; Course 8, thence South 88°17'22" East, 94.17 feet; Course 9, thence North 31°43'31" East, 427.82 feet to the Easterly most corner

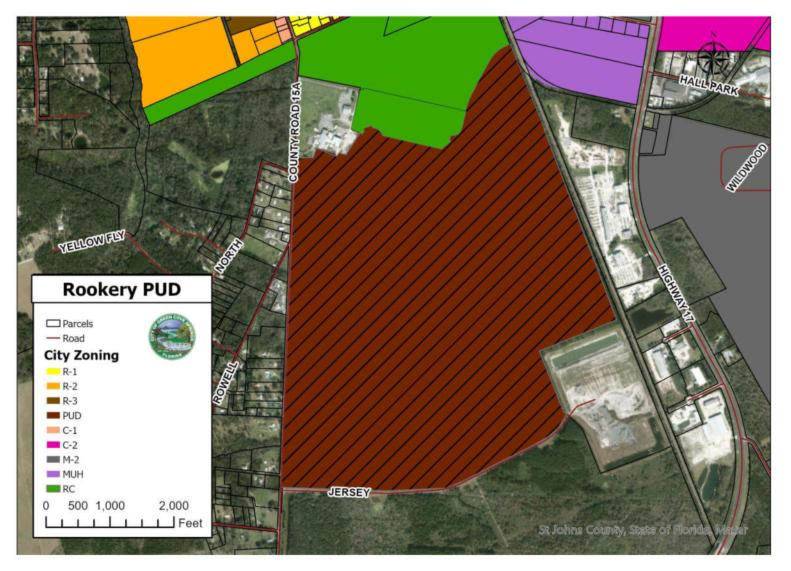
Ordinance No. O-17-2024 Page 5 of 5

thereof; thence South 58°16'29" East, departing said Southeasterly line, 30.00 feet to a point on a nontangent curve concave Southeasterly having a radius of 175.00 feet; thence Northeasterly along the arc of said curve, through a central angle of 16°53'45", an arc length of 51.61 feet to a point on said curve, said arc being subtended by a chord bearing and distance of North 40°10'24" East, 51.42 feet; thence North 41°22'44" West, along a non-tangent line, 29.96 feet to a point on a non-tangent curve concave Southerly having a radius of 198.38 feet; thence Easterly along the arc of said curve, through a central angle of 47°45'50", an arc length of 165.38 feet to a point on said curve, said arc being subtended by a chord bearing and distance of North 73°41'49" East, 160.63 feet; thence South 05°22'04" West, along a non-tangent line, 24.76 feet to a point on a non-tangent curve concave Southwesterly having a radius of 175.00 feet; thence Southeasterly along the arc of said curve, through a central angle of 67°09'24", an arc length of 205.12 feet to a point on said curve, said arc being subtended by a chord bearing and distance of South 51°03'13" East, 193.58 feet; thence South 77°07'44" East, along a non-tangent line, 945.04 feet; thence North 49°36'09" East, 172.16 feet; thence North 27°02'28" East, 20.00 feet; thence North 60°40'11" West, 35.15 feet; thence North 31°37'11" East, 86.00 feet to a point on a non-tangent curve concave Northwesterly having a radius of 120.00 feet; thence Northeasterly along the arc of said curve, through a central angle of 87°21'29", an arc length of 182.96 feet to a point of compound curvature, said arc being subtended by a chord bearing and distance of North 63°04'27" East, 165.75 feet; thence Northerly along the arc of a curve concave Westerly having a radius of 950.00 feet, through a central angle of 06°31'27", an arc length of 108.17 feet to the point of tangency of said curve, said arc being subtended by a chord bearing and distance of North 16°08'00" East, 108.12 feet; thence North 12°52'16" East, 174.12 feet to the point of curvature of a curve concave Easterly having a radius of 1250.00 feet; thence Northerly along the arc of said curve, through a central angle of 17°35'55", an arc length of 383.94 feet to a point on said curve, said arc being subtended by a chord bearing and distance of North 21°40'14" East, 382.43 feet; thence Northeasterly along the arc of a non-tangent curve concave Southeasterly having a radius of 1441.24 feet, through a central angle of 05°53'59", an arc length of 148.41 feet to the point of tangency of said curve, said arc being subtended by a chord bearing and distance of North 26°05'53" East, 148.34 feet; thence North 29°02'53" East, 373.29 feet to the point of curvature of a curve concave Southeasterly having a radius of 517.02 feet; thence Northeasterly along the arc of said curve, through a central angle of 39°09'19", an arc length of 353.33 feet to a point on said curve, said arc being subtended by a chord bearing and distance of North 48°37'32" East, 346.49 feet; thence North 68°05'11" East, along a non-tangent line, 70.00 feet to the Point of Beginning.

Ordinance No. O-09-2022 Page 7 of 8

Exhibit "B"

Map of PUD amendment for the Rookery, 016515-008-00



Ordinance No. O-17-2024 Page 8 of 8

EXHIBIT "C" PUD for Rookery Development

Rookery Planned Unit Development (formerly Ayrshire)

City of Green Cove Springs, Florida

July 31, 2024

Team Roster

Owners:

D.R. Horton, Inc. – Jacksonville, Rookery Investors LLC, ADJ Rookery LLC *John Gislason*

4220 Race Track Road St. Johns, Florida 32259 (904) 421-4612

Land Planning/Civil Engineering:

Dunn & Associates, Inc.

Vince Dunn, David Taylor 8647 Baypine Road, Suite 200 Jacksonville, Florida 32256 (904) 363-8916

Transportation:

Chindalur Traffic Solutions, Inc.

Rajesh Chindalur 8833 Perimeter Park Boulevard, Suite 103 Jacksonville, Florida 32216 (904) 619-3368

Legal:

Rogers Towers, P.A.

Ellen Avery-Smith, Esq. 100 Whetstone Place, Suite 200 St. Augustine, Florida 32086 (904) 825-1615

Exhibit List:

Exhibit "A" – Legal Description of the Property Exhibit "B" – Conceptual Development Plan Exhibit "C" – Collector Road Typical Section Exhibit "D" – Typical Landscape Plan

A. Development Summary

This application proposes to amend and restate the Planned Unit Development ("PUD") text for the Rookery PUD, approved by the Green Cove Springs City Council on August 17, 2021 as Ordinance No. 0-06-2021 and amended on May 3, 2022 as Ordinance No. O-09-2022. The proposed revisions include adding a new residential product type – duplexes; adding development standards for duplexes; and providing limits on the number and location of duplexes within the Rookery PUD.

The PUD includes approximately 560 acres (the "Property"). The Property is owned by D.R. Horton, Inc. – Jacksonville, Rookery Investors LLC and ADJ Rookery LLC (collectively, the "Owners"). A legal description of the Property is attached as <u>Exhibit "A</u>".

The Future Land Use Map ("FLUM") designation of the Property is Residential Low Density. The Rookery PUD is consistent with the Residential Low Density FLUM designation of the Property set forth in the City of Green Cove Springs Comprehensive Plan.

The Property is located east of County Road 15A, north and west of U.S. Highway 17 and south of the current corporate limits of Green Cove Springs. The City owns a vacant regional park site to the north of the Property. The rest of the Property is surrounded by industrial and residential lands, some of which are developed and others are vacant.

The Owners will provide roads, utilities, parks and other infrastructure to serve the Property. A majority of the on-site wetlands will be preserved and set aside to enhance the natural attributes of the site.

Unless specified otherwise in this PUD text and the PUD ordinance approving the same, the project will comply with applicable provisions of the City of Green Cove Springs Land Development Code (the "Code").

B. The Property

The Property includes approximately 560 acres. Wetlands will be delineated pursuant to requirements of the St. Johns River Water Management District ("District") and Florida Department of Environmental Protection ("FDEP"), and any proposed wetland impacts will be permitted by the District and Corps. A conceptual site plan for the Property is illustrated on the Conceptual Development Plan attached as **Exhibit "B"**.

C. Residential Development

The Property will include a maximum of 2,100 residential units, which will include single-family homes, duplexes and townhomes. No more than 30 percent of the residential units will be townhomes, and no more than 10 percent of the

residential units will be duplexes. Approximately 462 acres of the Property are developable.

The Property will also include parks and other recreational areas to serve the proposed residential development. Temporary construction offices and trailers, and essential services including roads, water, sewer, gas, telephone, stormwater management facilities, radio, television and electric and cellular communication towers will be permitted within residential portions of the project.

D. Non-residential Development

There will be no non-residential development within the Property except for uses ancillary to the residential development described in Section C hereof.

E. Site Development Criteria

1. Single-Family Residential:

- a. <u>Setbacks</u>: The minimum building setbacks are as follows:
 - 1. A minimum of 50 feet from the right-of-way of County Road 15A and 20 feet from the primary internal access road labeled Jersey Avenue on the Conceptual Development Plan.
 - 2. Lot setbacks are: Front Yard: 20 feet from face of garage, 15 feet from front facade of house; 10 feet on Corners (with no vehicular access from Corner front yard)

Rear Yard: 10 feet

Side Yard: 6.5 feet for 43-foot-wide lots; 5 feet for all other lots

- b. <u>Building height</u>: Buildings shall not exceed 35 feet in height.
- c. <u>Minimum lot size</u>: 4,300 square feet.
- d. <u>Minimum lot width</u>: 43 feet. No more than 50 percent of lots within the Project will be 43 feet wide. All other lots will be a minimum of 50 feet wide.
- e. <u>Minimum home size</u>: 1,200 square feet.
- f. <u>Maximum impervious surface ratio</u>: 40 percent for the Property (the entire PUD).
- g. <u>Maximum lot coverage by buildings</u>: 60 percent per Lot.
- h. <u>Density</u>: There are approximately 560 acres designated for residential use within the Property. The Residential Low Density Future Land Use designation of the Property allows a maximum density of four (4) units per acre. The proposed density of 3.75 units per acre is consistent with the requirements for the Residential Low Density Future Land Use category set forth in the Green Cove Springs Comprehensive Plan.

- i. <u>Parking</u>: Each residence will have two (2) parking spaces. Single-family homes will have enclosed garages that are a minimum of 200 square feet (10 feet by 20 feet). Recreational vehicles, boats and trailers shall not be parked in front yards, or in the minimum required side yards and shall be screened from view. The Owners shall record a homeowners' association ("HOA") declaration of restrictive covenants against title to the Property that limits parking to one side of the street.
- 2. Townhome Criteria
 - a. <u>Setbacks:</u> The minimum building setbacks are as follows:
 - 1. A minimum of 50 feet from the right-of-way of County Road 15A and 20 feet from the primary internal access road labeled Jersey Avenue on the Conceptual Development Plan.
 - 2. Lot setbacks are: Front Yard: 15 feet

Rear Yard: 10 feet

Side Yard: 10 feet from property lines, 0 feet for interior lots with common wall lines, minimum 20 feet of separation between buildings

- b. <u>Building height</u>: Townhome buildings shall not exceed 45 feet in height.
- c. <u>Minimum lot size</u>: 1,200 square feet
- d. Minimum lot width: 15 feet.

e. <u>Maximum impervious surface ratio</u>: 40 percent for the Property (the entire PUD).

- f. <u>Maximum lot coverage by buildings</u>: 75 percent per townhome parcel.
- g. <u>Density</u>. See Section E.1.a.7 for residential density calculation.
- h. <u>Parking</u>: Townhome units will have two (2) parking spaces per unit. The townhome area shall also include one (1) guest parking space for each four (4) dwelling units.
- 3. <u>Duplex Criteria</u>
 - a. <u>Setbacks</u>: The minimum building setbacks are as follows:
 - 1. A minimum of 50 feet from the right-of-way of County Road 15A and 20 feet from the primary internal access road labeled Jersey Avenue on the Conceptual Development Plan.
 - 2. Lot setbacks are: Front Yard: 20 feet from face of garage, 15 feet from front facade of house; 10 feet on Corners (with no vehicular access

from Corner front yard)

Rear Yard: 10 feet

Side Yard: 5 feet from property lines, 0 feet for interior lots with common wall lines, minimum 10 feet of separation between buildings

- b. <u>Building height</u>: Buildings shall not exceed 35 feet in height.
- c. <u>Minimum lot size</u>: 1,800 square feet.
- d. Minimum lot width: 21 feet.
- e. Minimum home size: 1,200 square feet.
- f. <u>Maximum impervious surface ratio</u>: 40 percent for the Property (the entire PUD).
- g. <u>Maximum lot coverage by buildings</u>: 60 percent per Lot.
- h. <u>Density</u>: There are approximately 561 acres designated for residential use within the Property. The Residential Low Density Future Land Use designation of the Property allows a maximum density of four (4) units per acre. The proposed density of 3.75 units per acre is consistent with the requirements for the Residential Low Density Future Land Use category set forth in the Green Cove Springs Comprehensive Plan.
- i. <u>Parking</u>: Each duplex unit will have two (2) parking spaces. Duplex units will have enclosed garages that are a minimum of 200 square feet (10 feet by 20 feet). Recreational vehicles, boats and trailers shall not be parked in front yards, or in the minimum required side yards and shall be screened from view.
- j. <u>Locational Criteria</u>: Duplex units cannot be located within the same development pod as single-family units. Duplex units and townhomes are permitted to be located within the same development pod. No single-family lot can be subdivided to allow for the development of two duplex units. City staff shall confirm that the Owner has complied with the criteria set forth in this Subsection E.3 during site plan review.

4. <u>Signage</u>. On-site signs shall be permitted within the Property. Project signage shall meet the applicable requirements of Code Sections 125-13 and 125-14 except as follows:

a. At each project entrance along County Road 15A, Jersey Avenue, and U.S. 17, the Owners shall be permitted either two (2) ground signs on each side of the entry road or one (1) two-sided ground sign on one side of the road. For example, if the ground sign is two-sided, it can be "rectangular" shaped with the sign display on each side or "V" shaped, where you can read the sign coming from either direction. The sign advertising display

can be maximum of 32 square feet for each side of the sign for a total of 64 square feet, if the sign is two-sided. The square foot measurement will be based on the letters only, if the sign display is letters mounted to a wall. If the sign is a mounted panel, the square foot measurement will be based on the size of the panel. These signs will not exceed 12 feet in height with an architectural embellishment (i.e., a tower or column) that can exceed the sign height of 12 feet. Each sign will also be allowed to have an additional architectural enhancement, such as a water feature element (i.e., a fountain). At the roundabout, that is internal to the development, a sign with an architectural embellishment, such as a fountain, that relates to the roundabout geometrically, will be allowed. Other signs that can be included are neighborhood signs, community wayfinding signs, and street themed signs that enhance the development. The general locations of these signs will be depicted on applicable construction plans. Project signs may be lighted or illuminated. The Owners may construct a fence, masonry wall or berm or install landscaping and/or vegetation (or provide a combination thereof) to compliment the entrance feature. Architectural embellishment, including but not limited to height, size and location, is subject to staff approval based on compatibility with the proposed development, roadway and surrounding properties related to each proposed sign.

- b. Construction and/or advertising signs shall be allowed as on-site temporary signs. Such signs must be removed within 30 days after the last unit is sold. The signs may be two (2) sided with each face limited to 16 square feet.
- c. Various locational, directional, model home and traffic control signs shall be allowed on site to direct traffic and for identification of sales offices, recreation areas, etc. Such signs will be a maximum of six (6) square feet in size.

G. Infrastructure

1. <u>Drainage</u>: A master stormwater management system shall be owned, constructed and maintained by a homeowners' association ("HOA") or a community development district ("CDD"). The stormwater management system will be constructed in accordance with the requirements of the City of Green Cove Springs and the St. Johns River Water Management District, including the construction of pond sides that slope gently into the ponds for safety purposes. The City shall have no responsibility for the ownership, operation or maintenance of stormwater ponds located within the Property, and the HOA or CDD will assume responsibility for all issues related to maintenance and operation of such ponds. The HOA or CDD shall have the right, but not the obligation, to install fences around some or all stormwater ponds within the Property; provided, however, that if pond slopes exceed 4:1, the HOA or CDD will be required to install fencing around applicable ponds. Final HOA or CDD documents will be submitted with the final plat application. The conceptual master stormwater plan for the entire PUD shall be approved prior to the City's approval of the first final plat.

- 2. Site Access: Vehicular access within the Property connects off-site to County Road 15A (aka South Oakridge Avenue) and U.S. Highway 17 in the locations depicted on the Conceptual Development Plan. The primary site access collector road will be constructed in accordance with the typical section attached as Exhibit "C". In the event the primary site access collector road is not connected to U.S. Highway 17, the Owners will provide an updated traffic study that removes the U.S. Highway 17 connection prior to the City's approval of a plat containing the 231st lot within the Property. Following completion of such traffic study, the City and the Owners will negotiate in good faith a transportation proportionate share agreement, pursuant to Section 163.3180(5)(h), Florida Statutes, to address roadway improvements needed to mitigate for project traffic impacts. Streets interior to the project shall be publicly dedicated. Traffic calming techniques, including but not limited to raised intersections, traffic circles and shared multi-modal spaces, will be encouraged. With respect to County Road 15A, subject to City approval, the Owners will construct or pay for the construction of certain traffic calming modes, which may include but not limited to speed humps and crosswalks, to allow safe passage of school children across the street to Charles E. Bennett Elementary School. Such traffic calming devices shall be installed on the City-maintained portion of County Road 15A south of State Road 16. Until the internal primary site access collector road to U.S. Highway 17 is completed, the Owners will also instruct its construction contractors and other tradespeople who drive commercial and other large vehicles to access the Project from the south, via U.S. Highway 17 and then north on County Road 15A. Following completion of the primary site access collector road, the Owners will instruct its construction contractors and other tradespeople wo drive commercial and other large vehicles to access the Project from U.S. 17 either via the primary site access collector road or heading north on County Road 15A.
- 3. <u>Pedestrian Circulation</u>: An eight (8)-foot multi-use path shall be provided along one side of the primary access collector road from U.S. 17 (if the PUD is connected to U.S. 17) to County Road 15A (including east of the railroad track). No sidewalk shall be provided on the other side of such collector road. Internal project pedestrian circulation will be provided via sidewalks on one side of internal streets. No sidewalks will be provided on the other side of internal streets. Sidewalks shall be five (5) feet in width and shall be provided on one side of residential streets. Sidewalks will connect to all project park sites. Any sidewalks constructed along County Road 15A shall be six (6) feet in width, to the extent there is rightof-way adequate for six (6)-foot sidewalks.

- 4. Parks, Open Space and Recreational Facilities: The project will provide a minimum of five (5) acres of parks for every 1,000 residents, per Comprehensive Plan Policy 6.3.4. The project will be presumed to have 2.65 residents per unit for the purposes of calculating park requirements under this PUD. Based on this calculation, the project will provide a minimum of 27.825 acres of parks. The Owners, their successors and assigns, will provide recreational facilities which may include an amenity center, swimming pool, playgrounds, tot lots, pickleball courts, dog parks, walking trials, multi-purpose trials and others to serve the community. The project will include an approximately ten (10)-acre passive park located adjacent to the large pond in the central portion of the Property that contains bird rookeries (the "Passive Park"). The Passive Park will be owned by a community development district and will be available for use by Rookery residents and members of the public. The Passive Park will contain walking trails and an observation tower overlooking the rookeries.
- 5. <u>Solid Waste Collection:</u> Solid waste collection will be provided by the City.
- 6. <u>Utilities:</u> All utilities within the Project shall be underground, to the extent feasible. As part of the subdivision approval of this project, Rookery will extend Green Cove Springs water and wastewater facilities to the initial phase of the development. Subsequent phases will be served by CCUA once its new water and wastewater plants are completed. The Owners will submit an underground electric layout for the project to the City for approval prior to final Construction Improvement Plan approval.
- 7. <u>Transportation Systems:</u> All transportation systems will comply with applicable provisions of City Code Chapter 113, Article II, Division 2, except for (a) the primary access collector road, for which the typical section is attached as <u>Exhibit "C"</u>; (b) roadways will be designed with a minimum 45-foot paved radius for cul-de-sacs, with a minimum 50 feet of right-of-way and with a ten (10)-foot utility easement; and (c) except as otherwise set forth in this PUD ordinance and its exhibits.

H. Buffering and Landscaping

1. <u>Perimeter Buffer</u>: A natural or landscaped buffer a minimum of 30 feet wide shall be located along the perimeters of the Property, except that the buffer along County Road 15A shall be 95 feet wide (will include existing electric and other utility easements and a minimum 20 feet of natural or landscaped area) and the buffer along the railroad line and adjacent to the property owned by Martin Marietta shall be 100 feet wide. The Owners will be permitted to construct sidewalks within the perimeter buffer, in the general locations depicted on the Conceptual Development Plan. Buffer areas will be owned and maintained by an HOA or CDD.

- 2. Landscaping. A typical landscape plan for the Property is attached hereto as Exhibit "D". Tree mitigation and landscaping will comply with applicable provisions of Code Chapter 113, Article VI. Street trees for all roadways, including the north side of Jersey Avenue, shall comply with applicable provisions of City Code Section 113-244. Parking lots that contain more than 10 parking spaces shall meet applicable landscape requirements of City Code Section 113-246. Parking areas with ten (10) or fewer spaces will be required to provide a minimum of one (1) canopy tree, as defined by City Code, a minimum of 2.5 inches diameter breast height ("dbh") at the time of planting, which will be planted in an area a minimum size of 200 square feet. Such tree shall be irrigated through the establishment period. The Owners will provide tree surveys for portions of the Property subject to development with the filing of construction plans for such areas. Such tree surveys shall show all existing trees 12 inches dbh or larger and shall detail which of such trees are proposed to be saved and removed. No tree surveys will be provided for areas of the Property that will remain undisturbed. A canopy tree of a minimum 2.5 inches dbh at the time of planting shall be planted on each single-family lot prior to the City's issuance of a certificate of occupancy. Such trees shall be irrigated through the establishment period.
- 3. <u>Upland Buffers</u>: An averaged 25-foot natural vegetative upland buffer shall be required and maintained between developed area and contiguous wetlands. The 25 feet shall be measured from the State jurisdictional wetland line.

I. Temporary Uses

Ten (10) percent of the homes within the PUD may be constructed as model homes with approved construction plans. The model homes may be built during construction of the infrastructure and may be used for sales, administration and construction offices. The City will not issue certificates of occupancy for model homes until related infrastructure construction has been completed; cleared for service and accepted by all permitting agencies, including the City. Parking for the model homes and sales offices will be located within the driveway or adjacent lot. Model homes will be required to meet applicable building code requirements for business occupancy. Development of the site and construction of the improvements will require temporary uses such as construction trailers, sales offices, temporary signage and temporary access. Temporary construction and sales trailers will be removed no later than 30 days following the issuance of a certificate of occupancy for the last home constructed on the Property. The Owners shall be permitted to erect temporary on-site construction and real estate signage on the Property.

J. Accessory Uses

Standard residential accessory uses will be allowed within the residential building areas of the site, including but not limited to decks, swimming pools, patios, air conditioning units, walkways and sidewalks.

Accessory uses such as private garages/mother-in-law suites and storage buildings; home occupations in compliance with applicable provisions of City Code Section 117-789; model homes; guardhouses; air conditioning units and related heating/cooling units; swimming pools and pool equipment; fences, walls or hedges; gazebos and other open-air structures; boardwalks, docks, and other similar uses shall be permitted within the Property. Accessory uses shall comply with the applicable development criteria set forth in Section E of this PUD text.

The following criteria will apply to mother-in-law suites:

- 1. The unit shall be accessory to and on the same property as a single-family dwelling unit.
- 2. The unit shall be developed in conjunction with or after development of the principal dwelling unit and the owner of the property must reside within either the principal or the accessory dwelling unit.
- 3. Not more than one (1) accessory dwelling unit per single-family residential lot is permitted.
- 4. No accessory dwelling unit shall be sold separately from the principal dwelling unit. The accessory dwelling unit and the principal dwelling unit shall be located on a single lot or parcel, or on a combination of lots or parcels.
- 5. The air-conditioned floor area of the accessory dwelling unit shall not exceed 50 percent of the air-conditioned floor area of the principal structure, The accessory dwelling unit shall be no less than 200 square feet of air-conditioned floor area.
- 6. The unit shall meet the site development criteria specified in Section E of this PUD text.
- 7. The unit shall be designed so that the exterior façade material is similar in appearance (material and color) of the existing principal structure.
- 8. A minimum of one (1), but not more than two (2) parking spaces shall be provided for the accessory dwelling unit, in addition to the spaces required for the principal dwelling unit.
- 9. Construction of the accessory dwelling unit, in combination with all structures on the property, shall not cause the maximum lot coverage of this PUD to be exceeded.

- 10. The accessory dwelling unit shall be serviced by centralized water and wastewater.
- 11. An accessory dwelling unit shall be treated as a townhome unit for impact fees.

K. Project Phasing

The project will be constructed in one (1), 20-year phase. Construction will be commenced by 2024 and shall be completed by December 31, 2044. For purposes of this PUD, "commencement" shall mean securing approved construction drawings. "Completion" shall be defined as the installation of horizontal infrastructure and City approval of as-builts.

L. Ownership Agreement

The Owners, on behalf of themselves and their successors and assigns, hereby agrees and stipulates to proceed with the proposed development in accordance with the PUD ordinance for this application as adopted by the Green Cove Springs City Council. The Owners also agrees to comply with all conditions and safeguards established by the City of Green Cove Springs with respect to this Planned Unit Development application.

Exhibit "A"

Legal Description of the Property

A portion of Section 38 of the George I.F. Clarke Grant, Township 6 South, Range 26 East, Clay County, Florida, being a portion of those lands described and recorded in Official Records Book 1545, page 513 and a portion of Parcel "A" as described and recorded in Official Records Book 3316, page 1098, both of the Public Records of said county and being more particularly described as follows:

For a Point of Reference, commence at the intersection of the Southerly right of way line of Green Cove Avenue, a variable width right of way as presently established, with the Westerly right of way line of CSX Railroad, a 100 foot right of way as presently established; thence South 21°54'49" East, along said Westerly right of way line, 1424.74 feet to the Point of Beginning.

From said Point of Beginning, thence South 21°54'49" East, continuing along said Westerly right of way line, 1502.39 feet to the Northeast corner of those lands described and recorded in Official Records Book 3855, page 1391, of said Public Records; thence North 77°06'26" West, departing said Westerly right of way line and along the Northerly line of last said lands, 66.98 feet to the Northwesterly corner thereof; thence Southerly along the Westerly boundary line of last said lands the following 3 courses: Course 1, thence South 21°54'49" East, 3242.16 feet; Course 2, thence South 68°05'09" West, 1307.43 feet; Course 3, thence South 21°54'51" East, 1003.87 feet to a point lying on the Northerly line of that certain Access & Maintenance Easement described and recorded in Official Records Book 3855, page 1394, of said Public Records; thence Westerly along said Northerly line the following 26 courses: Course 1, thence South 37°01'31" West, departing said Westerly boundary line, 149.07 feet to the point of curvature of a curve concave Northwesterly having a radius of 955.00 feet; Course 2, thence Southwesterly along the arc of said curve, through a central angle of 16°37'06", an arc length of 276.99 feet to a point on said curve, said arc being subtended by a chord bearing and distance of South 45°20'05" West, 276.02 feet; Course 3, thence South 67°24'13" West, along a non-tangent line, 105.10 feet; Course 4, thence South 53°45'05" West, 12.16 feet; Course 5, thence South 13°14'26" West, 24.72 feet; Course 6, thence South 63°07'28" West, 859.11 feet; Course 7, thence North 26°52'32" West, 5.00 feet; Course 8, thence South 63°07'28" West, 382.73 feet; Course 9, thence North 26°52'32" West, 31.65 feet; Course 10, thence South 63°07'28" West, 74.60 feet; Course 11, thence South 26°52'32" East, 36.65 feet; Course 12, thence South 63°07'28" West, 102.14 feet to the point of curvature of a curve concave Northerly having a radius of 955.00 feet; Course 13, thence Westerly along the arc of said curve, through a central angle of 22°47'15", an arc length of 379.82 feet to the point of tangency of said curve, said arc being subtended by a chord bearing and distance of South 74°31'05" West, 377.32 feet; Course 14, thence South 85°54'43" West, 731.91 feet; Course 15, thence North 04°05'17" West, 5.00 feet to a point on a non-tangent curve concave Northerly having a radius of 250.00 feet; Course 16, thence Westerly along the arc of said curve, through a central angle of 05°44'03", an arc length

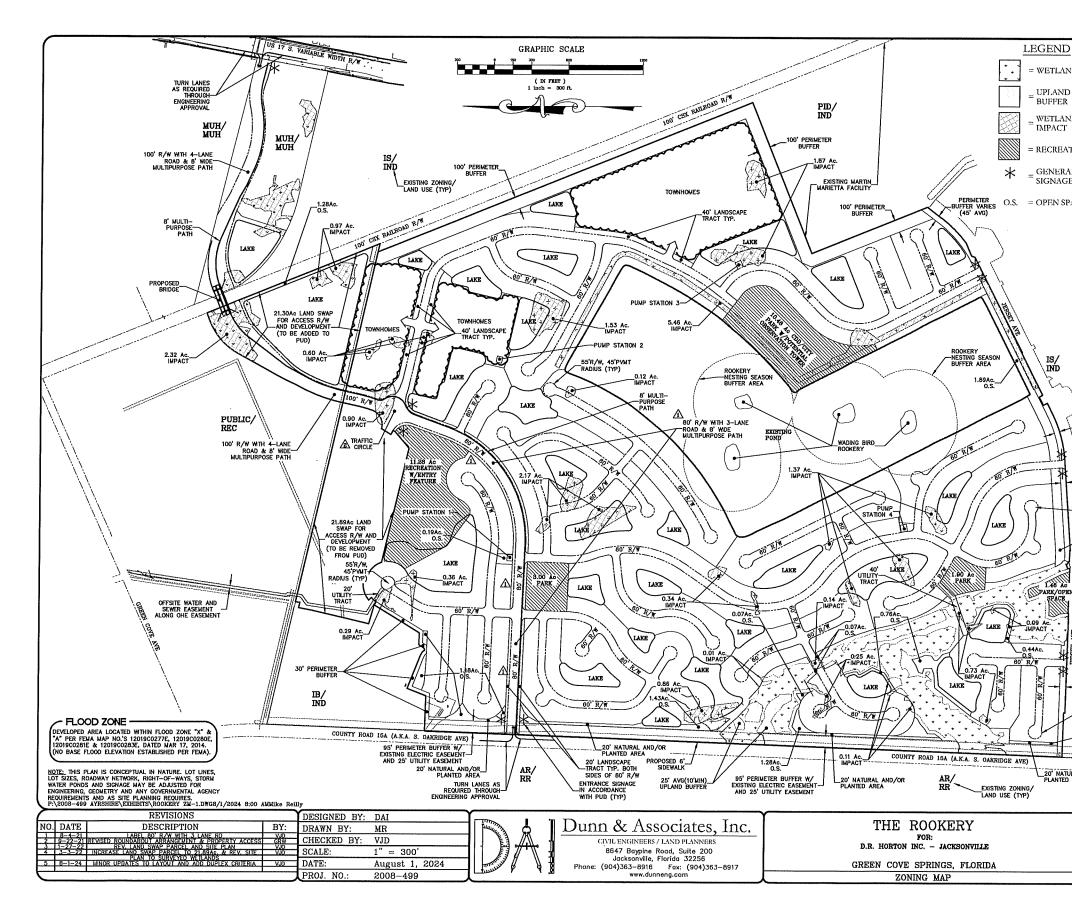
of 25.02 feet to the point of tangency of said curve, said arc being subtended by a chord bearing and distance of South 88°46'45" West, 25.01 feet; Course 17, thence North 88°21'14" West, 61.78 feet; Course 18, thence North 19°49'14" West, 8.30 feet; Course 19, thence North 55°44'57" West, 30.16 feet; Course 20, thence South 67°18'10" West, 29.23 feet; Course 21, thence South 07°09'24" West, 17.00 feet; Course 22, thence North 88°21'14" West, 362.37 feet; Course 23, thence South 01°38'46" West, 5.00 feet; Course 24, thence North 88°21'14" West, 800.00 feet; Course 25, thence North 01°38'46" East, 10.00 feet; Course 26, thence North 88°21'14" West, 355.52 feet to a point lying on the Easterly right of way line of County Road 15A (South Oakridge Avenue), a 100 foot right of way as presently established; thence North 02°07'57" East, along said Easterly right of way line, 5150.65 feet to the Southwest corner of those lands described and recorded in Official Records Book 3863, page 203, of said Public Records; thence Easterly along the Southerly and Southeasterly lines of last said lands the following 9 courses: Course 1, thence South 88°31'42" East, departing said Easterly right of way line, 282.59 feet; Course 2, thence North 21°17'17" East, 161.55 feet; Course 3, thence South 68°42'43" East, 287.10 feet; Course 4, thence South 58°52'43" East, 32.90 feet; Course 5, thence South 37°48'54" East, 22.40 feet; Course 6, thence North 70°53'31" East, 15.20 feet; Course 7, thence North 34°14'49" East, 52.23 feet; Course 8, thence South 88°17'22" East, 94.17 feet; Course 9, thence North 31°43'31" East, 427.82 feet to the Easterly most corner thereof; thence South 58°16'29" East, departing said Southeasterly line, 30.00 feet to a point on a non-tangent curve concave Southeasterly having a radius of 175.00 feet; thence Northeasterly along the arc of said curve, through a central angle of 16°53'45", an arc length of 51.61 feet to a point on said curve, said arc being subtended by a chord bearing and distance of North 40°10'24" East, 51.42 feet; thence North 41°22'44" West, along a non-tangent line, 29.96 feet to a point on a nontangent curve concave Southerly having a radius of 198.38 feet; thence Easterly along the arc of said curve, through a central angle of 47°45'50", an arc length of 165.38 feet to a point on said curve, said arc being subtended by a chord bearing and distance of North 73°41'49" East, 160.63 feet; thence South 05°22'04" West, along a non-tangent line, 24.76 feet to a point on a non-tangent curve concave Southwesterly having a radius of 175.00 feet; thence Southeasterly along the arc of said curve, through a central angle of 67°09'24", an arc length of 205.12 feet to a point on said curve, said arc being subtended by a chord bearing and distance of South 51°03'13" East, 193.58 feet; thence South 77°07'44" East, along a non-tangent line, 945.04 feet; thence North 49°36'09" East, 172.16 feet; thence North 27°02'28" East, 20.00 feet; thence North 60°40'11" West, 35.15 feet; thence North 31°37'11" East, 86.00 feet to a point on a non-tangent curve concave Northwesterly having a radius of 120.00 feet; thence Northeasterly along the arc of said curve, through a central angle of 87°21'29", an arc length of 182.96 feet to a point of compound curvature, said arc being subtended by a chord bearing and distance of North 63°04'27" East, 165.75 feet; thence Northerly along the arc of a curve concave Westerly having a radius of 950.00 feet, through a central angle of 06°31'27", an arc length of 108.17 feet to the point of tangency of said curve, said arc being subtended by a chord bearing and distance of North 16°08'00" East, 108.12 feet; thence North 12°52'16" East, 174.12 feet to the point of curvature of a curve concave Easterly having a radius of 1250.00 feet; thence Northerly along the arc of said curve, through a central angle of 17°35'55", an arc length of 383.94 feet to a point on said curve, said arc being subtended by a chord bearing and distance of North 21°40'14" East, 382.43 feet; thence

Northeasterly along the arc of a non-tangent curve concave Southeasterly having a radius of 1441.24 feet, through a central angle of 05°53'59", an arc length of 148.41 feet to the point of tangency of said curve, said arc being subtended by a chord bearing and distance of North 26°05'53" East, 148.34 feet; thence North 29°02'53" East, 373.29 feet to the point of curvature of a curve concave Southeasterly having a radius of 517.02 feet; thence Northeasterly along the arc of said curve, through a central angle of 39°09'19", an arc length of 353.33 feet to a point on said curve, said arc being subtended by a chord bearing and distance of North 48°37'32" East, 346.49 feet; thence North 68°05'11" East, along a non-tangent line, 70.00 feet to the Point of Beginning.

Containing 559.90 acres, more or less.

Exhibit "B"

Conceptual Development Plan



			_
2	1.	SITE SUMMARY)≊
۹DS	1.	D.R. HORTON, INCJACKSONVILLE 4220 RACE TRACK ROAD ST JOHNS, FL 32259	ROOKER
)		ROOKERY INVESTORS, LLC 12443 SAN JOSE BLVD, SUITE 504 JACKSONVILLE, FL 32223	THE F
۷D		ADJ ROOKERY, LLC 444 SEABREEZE BLVD., SUITE B05 DAYTONA BEACH, FL 32218	
TION	2.	DEVELOPER: D.R. HORTON, INCJACKSONVILLE 4220 RACE TRACK ROAD ST JOHNS, FL 32259	
AL ENTRY E LOCATION	3.	ENGINEER: DUIN & ASSOCIATES, INC. 8647 BAYPINE ROAD, SUITE 200 JACKSONVILLE, FL. 32256	
PACE		JACKSONVILLE, FL. 32256 PH: (904)363-8916 FA: (904)363-8917	
	4.	SURVEYOR: ETM SURVEYING & MAPPING, INC. 14775 OLD ST. AUGUSTINE RD, JACKSONVILLE, FL 32258 PH: (904) 642–8550	
	5.	EXISTING/PROPOSED ZONING: EXISTING PUD & REC PROPOSED PUD	
	6,	LOT_CRITERIA_SINGLE_FAMILY. MINIMUM LOT_SIZE = 43 ¹ ×100 ³ MINIMUM SUARE_FOOTAGE = 4.3005F MINIMUM LOT WIDTH = 43 ³ (FACADE_OF_HOME): = -15 ⁴ (FACADE_OF_HOME): = -15 ⁴ SIDE_SETBACK (43 ⁴ LOT5): = -6.5 ⁴ (MOER_LOT5): = -5 ⁴ REAR_SETBACK: = -10 ⁴ MAX_HEIGHT OF_STRUCTURES: = -35 ⁴	
	7.	LOT CRITERIA TOWNHOME: ININIUM LOT SIZES -1,200SF MINIUM LOT WIDTH -15' FRONT SETBACK: #15' SIDE SETBACK: 10' FROM PL O' INTERIOR	
PERIMETER BUFFER VARIES (45' AVG)		20'BUILDING SEPARATION REAR SETBACK: =10' MAX HEIGHT OF STRUCTURES: =45'	
PERIMETER	8.	LOT CRITERIA DUPLEX: MINIMUM HOME SIZE = 1,2005F MINIMUM LOT SIZE = 1,8005F =21' FRONT STBXCK (FACE OF GARAGE): =20' (FACADE OF HOUSE): =15' (SECOND FRONT): =10'	
VARIES (45' AVG) 55'R/W, 45'PVMT		SIDE SETBACK: 5' FROM PL O' INTERIOR 10'BUILDING SEPARATION REAR SETBACK: =10'	
RADIUS (TYP) 1.33Ac. 0.S.	9. 10	MAX HEIGHT OF STRUCTURES: =35' FOR CORNER LOTS THE MIN. LOT WIDTH SHALL BE INCREASED BY 5'. MIN. FRONTAGE OF EACH LOT SHALL BE 80% OF ITS REQUIRED LOT WIDTH PROVDED, HOWEVER THAT THE LOT FRONTAGE MAY BE REDUCED TO 25' ON CUL-DE-SACS AND CURVES.	
	11. 12. 13. 14. 15. 16.	WATER SUPPLY: -CCUA SEWER SERVICE: -CCUA ELCOTICAL SERVICE: -CCUA ELCOTICAL SERVICE: -CITY OF CREEN COVE STORM WATER SYSTEM: WET DETENTION PONDS BER PROTECTION: AS REQUIRED VA HYDRANTS SICHAGE: TYPE, LOCATION AND DIMENSIONS TO BE IN ACCORDANCE WITH PUD. SIDEWALKS: SHALL BE 5' WOE ON ONE SIDE OF ALL INTERNAL ROADWAYS AND AN 8' WULTI-PURPOSE PATH FROM SR 17 TO CR 15A.	
TERSEY		<u>SITE DATA</u> NL GROSS ACREAGE (POST SWAP) = 559.90 Ac.	TION
PERINETER BUFFER VARIES (45' AVG) 55'R/W, 45'PVMT RADUS (TYP) 0.35Ac. 0.5.	DENS MAXI WETL	MUM COVERAGE OF BLOS & STRUCTURES = 60% OF LOT 75%TH ANDS = 40.22 ±Ac. AND IMPACTS = 20.49 ±Ac. UNING UPLANDS = 540.17 ±Ac. EXIST POND = 86.59 ±Ac. LAKES = 59.56 ±Ac. PUBLIC R/W = 82.00 ±Ac. PERIMETER BUFFER = 27.08 ±Ac.	NOT RELEASED FOR CONSTRUCTION
URAL AND/OR AREA		PARK & RECREATION = 28.10 ±Ac. UPLAND BUFFR = 7.02 ±Ac. OPEN SPACE = 10.80 ±Ac. LANDSCAPE TRACT = 6.01 ±Ac. ▲AA	NOT RELEAS
γ		Sheet No. <u>1</u> of <u>1</u>)
		ZM-1	
VINCENT J. I DAVID M. TA GLEN R. WIE CERTIFICATE OF	UNN I TLOR I GER I AUTHO	NCROZER NO. 99452 NCROZER NO. 44164 NZATION NO. 37166 DWG. NO.	J

EXHIBIT "C"

Collector Road Typical Section

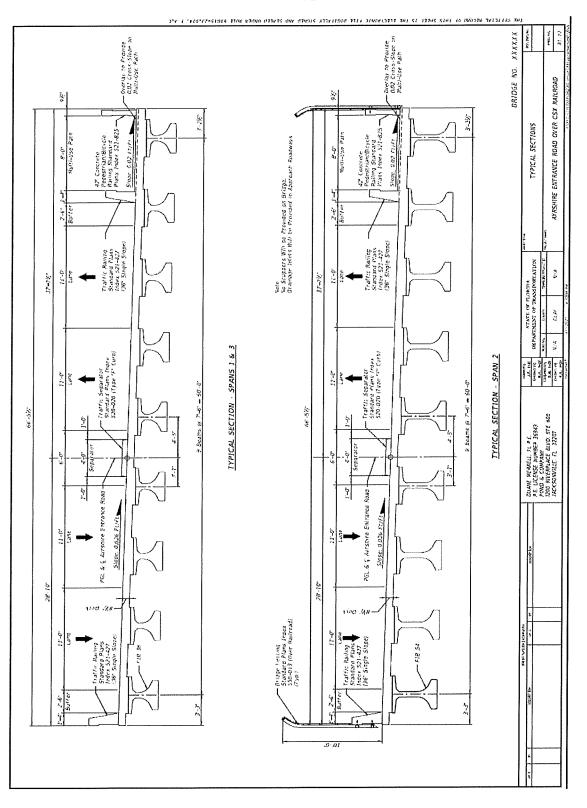


EXHIBIT "D"

Typical Landscape Plan

