

Department Report

MEETING DATE: April 15, 2024

FROM: Captain Tristram Moore, PBSO District 16

SUBJECT: PBSO District 16 Report - March 2024

CAD CALLS

| CAD CALLS | MONTHLY TOTALS |
|---|----------------|
| Business / Residence Checks | 1,809 |
| Traffic Stops | 809 |
| Calls for Service | 2,000 |
| All CAD Calls - Total | 4,618 |
| Total Calls for Service – FY 2024 (October 2023 – September 2024) | 25,588 |

Data Source: CADS/Premier 1
*Omit Miscellaneous Calls

Note: P1 is a dynamic system. Meaning that #'s can change from what was previously reported in the event there is a location or call type re-classification/modification.

SUMMARY

During the month, there were 4,618 generated calls within the District and 57% of these calls were self-initiated.

TRAFFIC ACTIVITY

| DISTRICT 16 PERSONNEL | | |
|-----------------------|----------------|--|
| Total Citations | Total Warnings | |
| 308 | 384 | |

Data Source: D16 Office Staff/Monthly Reports

| PBSO MOTORS UNIT | | |
|------------------|----------------|--|
| Total Citations | Total Warnings | |
| 591 | 247 | |

Data Source: PBSO Traffic Unit

COMMUNITY POLICING EVENTS

- 03/05/24: Food Distribution at Pickwick Mobil Home Park
- 03/11/24 & 3/12/24: Field Day Event at Diamond View Elementary School
- 03/15/24: Pine Ridge South IV Men's Club Crime Prevention Meeting
- 03/19/24: Planning Meeting with Benito in reference to Upcoming Summer Camps
- 03/21/24: Assisted the City of Greenacres Code Enforcement with a vagrant issue
- 03/28/24: Career Day at Diamond View Elementary School
- 03/30/24: Egg'stravaganza Event

STREET CRIMES UNIT

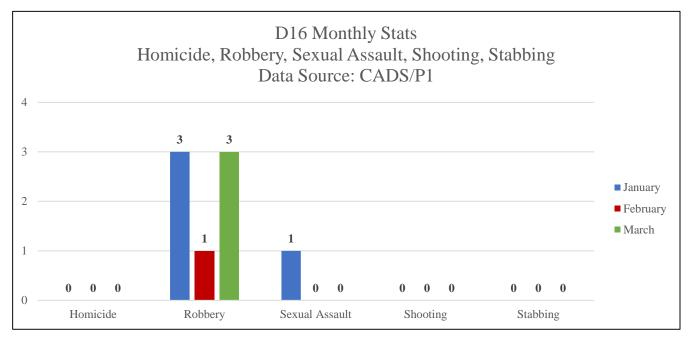
- The District 16 Street Crimes Unit conducted a traffic stop. Probable cause to search the vehicle was established and 1.5g oxycodone, and 57.4g marijuana were discovered.
 The driver was charged accordingly and the passenger was charged with resisting arrest.
- The District 16 Street Crimes Unit attempted a traffic stop where the driver was identified prior to the vehicle fleeing to an unknown location. Several days later the vehicle was located with a different tag attached to the vehicle and unassigned. The vehicle was stopped and the driver exited the vehicle. The driver was charged accordingly. The passenger was found to have multiple warrants out of Palm Beach County and was charged accordingly.
- The District 16 Street Crimes Unit had probable cause to arrest a suspect for retail theft from multiple retailers in three Districts. The suspect was located and was charged accordingly. Three cases in three Districts were cleared by this arrest.

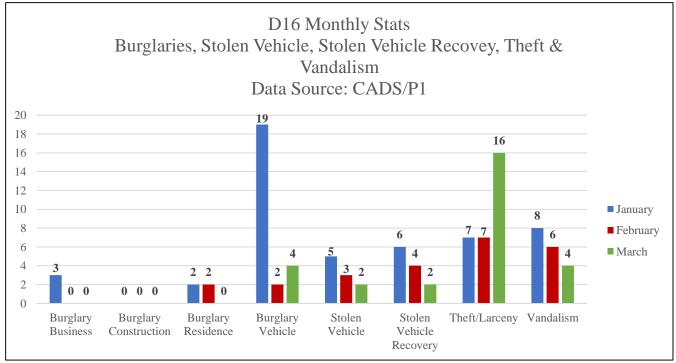
PROPERTY DETECTIVES

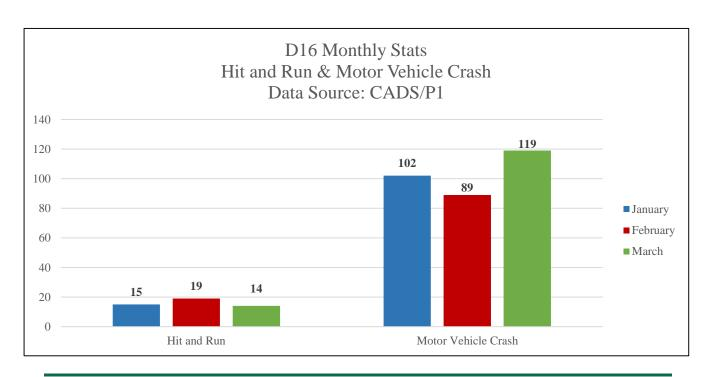
- A victim was leaving church and getting into their vehicle when a suspect attempted to abduct the victim. The suspect ripped the victim out of the vehicle and when the victim began to scream, the suspect covered the victims mouth. Nearby friends heard the victim scream and came to the victim's rescue, causing the suspect to flee. Detectives were able to identify the suspect, established probable cause, and this case was cleared by arrest.
- Several suspects were involved in a retail theft. The suspect vehicle was located, where
 they bailed from the vehicle, and into a nearby assisted living facility. Two out of the
 three suspects were apprehended and the Street Crimes Unit will be attempting to
 locate the third whose identity is known.
- Since February 2023, a victim's identity has been compromised and used to purchase a vehicle, rent an apartment, and open several different accounts. A suspect was developed and located driving the vehicle, utilizing the apartment, and in possession of the fraudulent NY driver's license utilized to open all these accounts. Case was cleared by arrest.

DATA ANALYSIS

The data included in this report is charted and graphed to illustrate and compare changes over a specific time period. These charts and graphs are utilized to assist in determining crime trends and to measure enforcement efforts. This data is utilized in conjunction with other analysis to develop directed patrol and various enforcement activities. The analysis included on these pages is presented as a brief highlight to explain the salient points of this report.







TOP ACCIDENT LOCATIONS FOR MARCH 2024 - CASE NUMBER INCIDENTS

| LOCATION | COUNT |
|------------------------------------|-------|
| S Jog Road / Lake Worth Road | 9 |
| 10th Avenue N / S Jog Road | 5 |
| Forest Hill Boulevard / S Jog Road | 5 |
| S Haverhill Road / Lake Worth Road | 4 |
| 10th Avenue N / S Haverhill Road | 4 |