#### LCRR Compliance Update: Lead Protection Program

Keri Fishlock

**Project Manager** 

Michaela Jackson

**WQ & Regulatory Compliance Manager** 

Water & Sewer Board Presentation May 17, 2023



#### Lead and Copper Rules Revisions (LCRR)

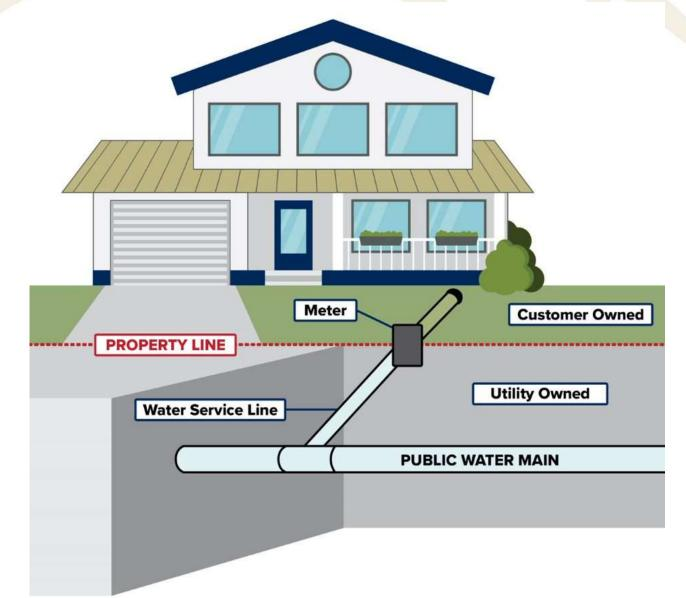
- EPA revisions to Lead and Copper Rule, effective October 16, 2024
  - Establishes a "Trigger Level" at 10 ppb for regulatory sampling results
  - Changes to site sampling collection procedure and site selection
  - School and childcare facility sampling requirements
  - Defines "galvanized downstream" as a lead source requiring replacement (galvanized service lines connected to current or historical lead)
  - Inventory of material of all service lines in distribution system (public and private)



#### **Background on Service Lines**

#### What is a service line?

- A service line is the pipe that provides drinking water from the water main to customers homes
- Two Maintenance Responsibilities:
  - <u>Public</u>: From the water main to the curb stop
  - Private: from the curb stop to the internal plumbing



#### Lead Protection Program

- Program Initiation:
  - Updated page on Greeley Water & Sewer Website
    - Email: LeadProtection@GreeleyGov.com
  - Developed Communications Plan:
    - Messaging
    - Graphics
    - Education/Outreach Materials
  - Coordination with schools and childcare facilities
  - Coordination and outreach with Private Systems
  - Project: Lead Service Line Inventory and Replacement




### Lead Service Line Inventory and Replacement Project

- Project to identify and replace lead service lines in Greeley's Distribution System
  - Potholing
  - Other verification methods
  - Replacing lead and galvanized downstream lines
  - Public-facing inventory for LCRR (October 2024)

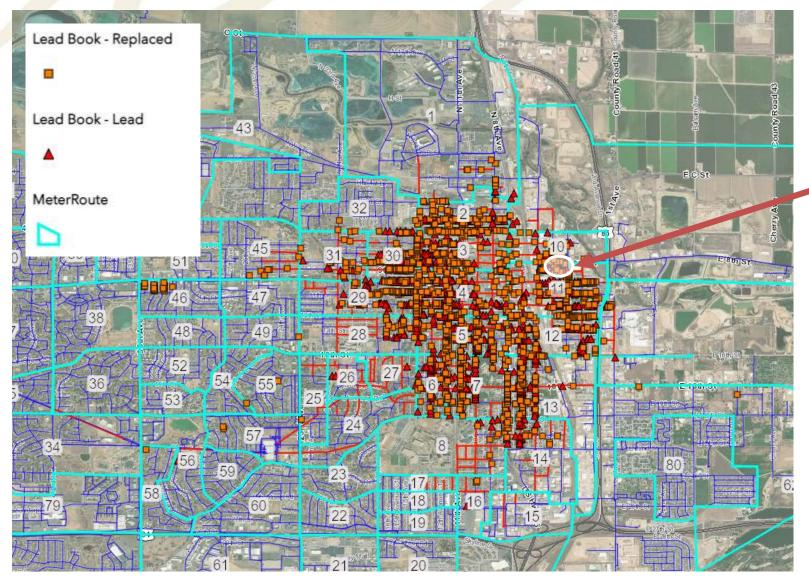


#### Background: Greeley Lead

- In 1980, Greeley adopted the International Plumbing Code banning the use of lead in water service lines.
- Greeley started removing *public* lead lines in 1990's found through:
  - Meter program
  - Cement mortar lining program
  - Leak detection
- Recorded in "Lead Book"



#### High Priority Locations: Lead Book



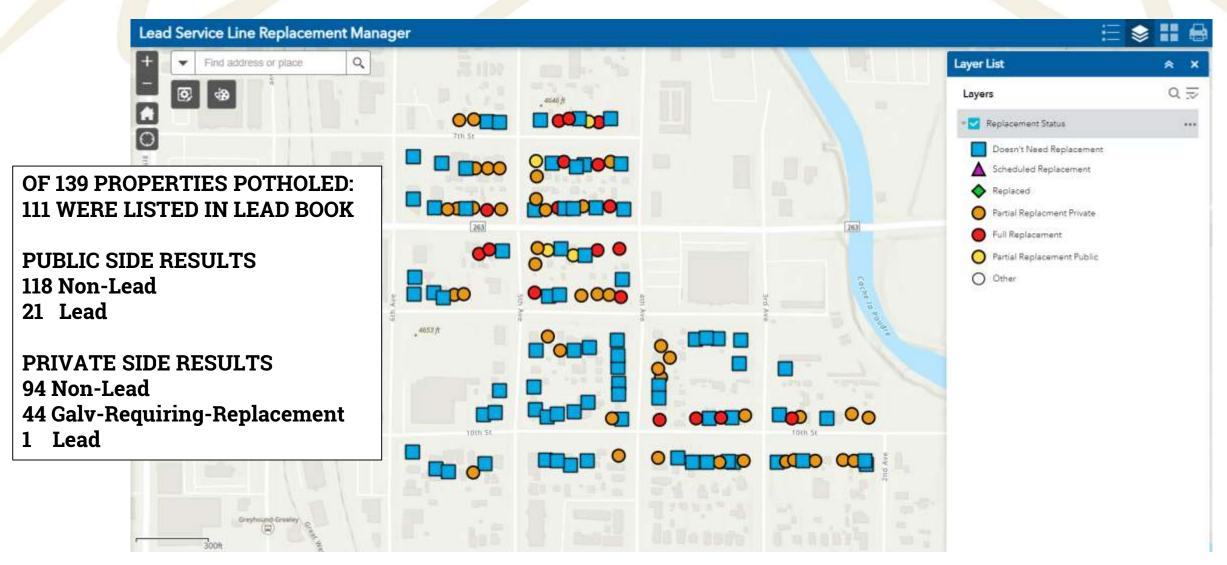
- 1,800 properties recorded
- 860 "lead"
- 975 "replaced"

Phase 01 Initial Potholing Area

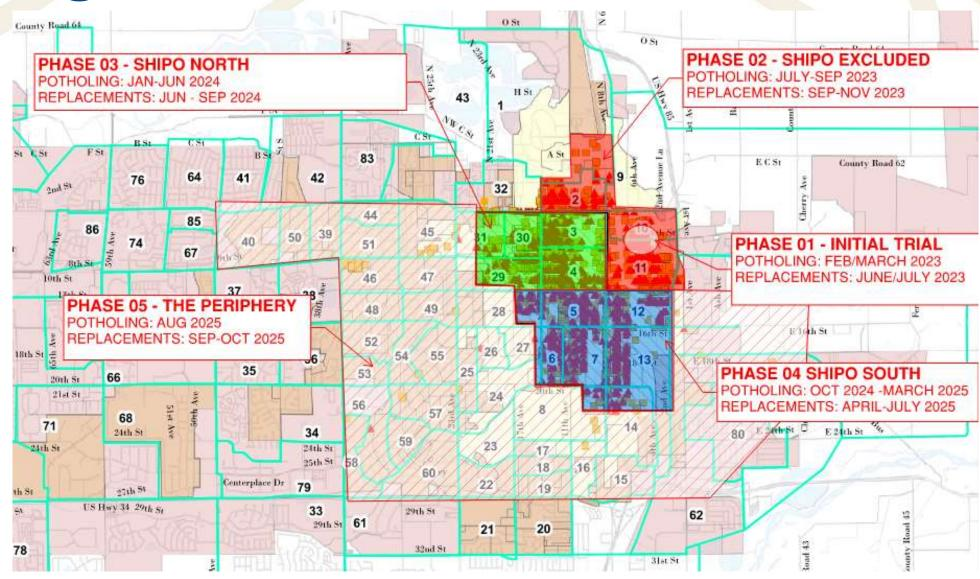
 To ensure possible risk of lead exposure is minimized, all Lead Book sites are being provided with a pitcher filter and replacement cartridges



#### Phase 01 Potholing: February-March 2023



#### Phasing Plan 2023-2025 (DRAFT)



### Annual Budget - Estimates

	ORIGINAL ESTIMATE	REVISED ESTIMATE
2023	\$2.0M	\$4.5M - \$5.5M
2024	\$2.0M	\$7.5 - \$8.5M
2025	\$2.0M	\$7.0 - \$9.0 <b>M</b>
2026	\$2.0M	-
2027	\$2.0M	-
TOTAL	\$10M	\$19M - \$23M

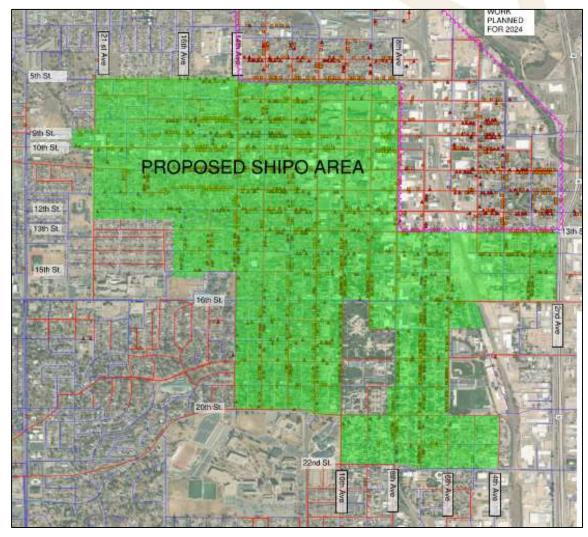
#### APPROXIMATE BREAKDOWN:

POTHOLING \$4.3M REPLACEMENTS \$15.8M OTHER COSTS \$1.6M

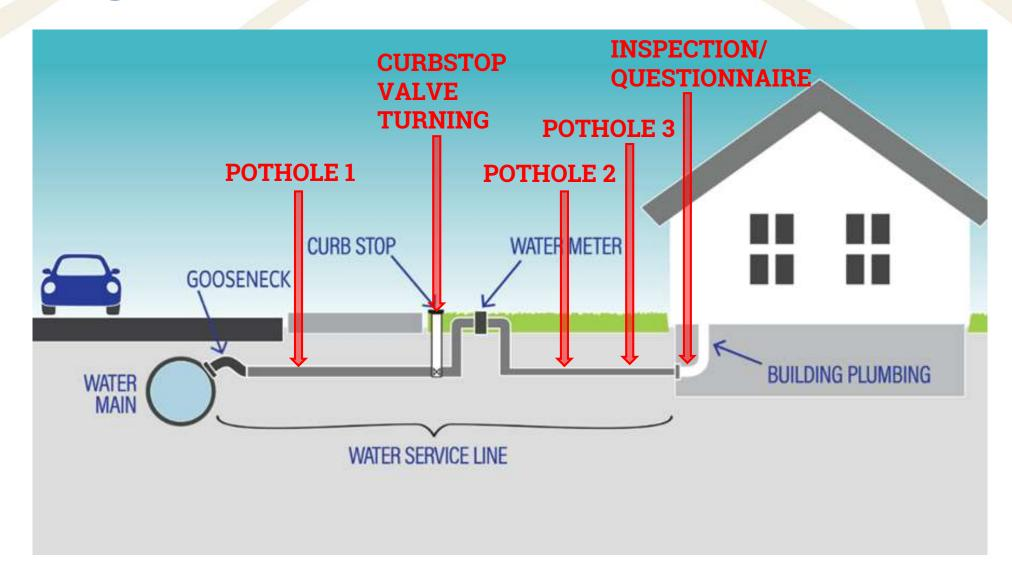


# State Revolving Fund – Grant Application

- Pursuing low interest loan and 50% loan forgiveness through State-administered Federal funds
- Eligibility requirements include:
  - Public Meeting: May 18th at 6:30 PM, City Center South Council Chambers
  - Analysis of construction project area by State Historical Preservation Office (SHPO)



#### Cost Savings: Other Verification Methods



#### Cost Savings: Other Verification Methods

- **Historical Records** 
  - Lead Book Entries
  - Build Date
  - **Tap Cards**
  - Archive Cards



Age of Greeley Homes Determines Potential for Lead Service Lines

\*This graphic refers to customer-owned service lines only

POSSIBILITY

UNLIKELY

- **Service Line Questionnaire** 
  - Private-side material

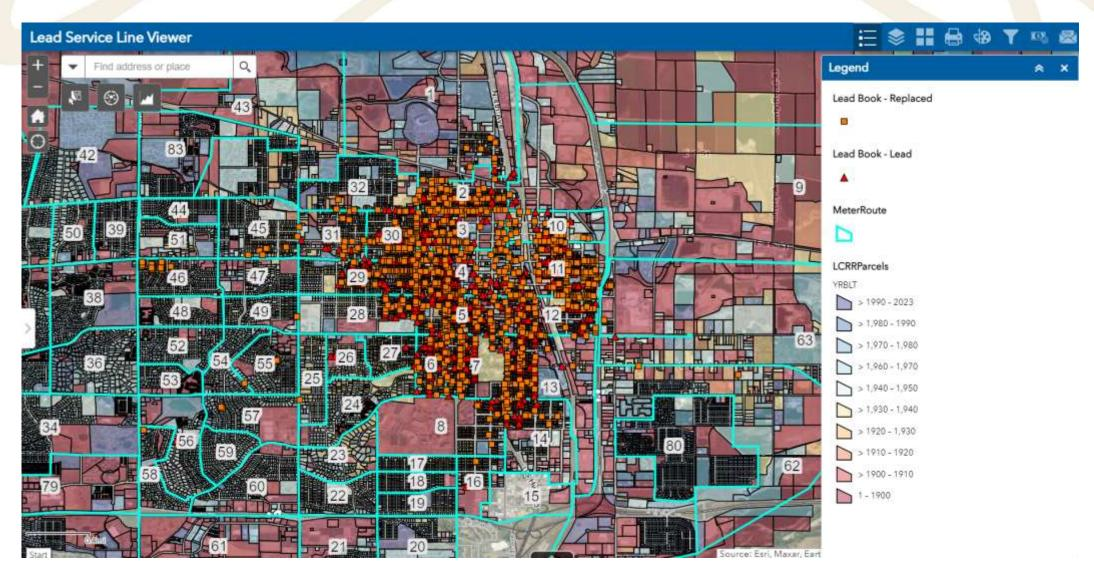








#### Data Integration & Statistical Analysis



#### Next Steps

- Pushing Service Line Questionnaire out to whole city (Pre-1981 Build Dates)
- Ongoing potholing and replacements supplemented with other verification methods
- Contract with 120Water on pitcher filter distribution and post-replacement sampling
- Pipe Loop Study and optimizing corrosion control at Water Treatment Plants
- Partnering with Asset Management to utilize Esri ArcGIS Solution for data management, tracking project progress, and developing public-facing map



## Questions?



