

ENGINEER'S REPORT

RESIDENTIAL LANDSCAPING AND LIGHTING DISTRICT NO. 1988-2

ANNUAL	ASSESSMENT	2024/2025
--------	-------------------	-----------

for

CITY OF GRASS VALLEY

NEVADA COUNTY, CALIFORNIA

Respectfully submitted, as directed by the City Council.

By: _____

Bjorn P. Jones, P.E. R.C.E. No. 75378

ENGINEER'S REPORT AFFIDAVIT

RESIDENTIAL LANDSCAPING AND LIGHTING DISTRICT NO. 1988-2

(Morgan Ranch, Ventana Sierra, Scotia Pines, Morgan Ranch West and Ridge Meadows)

sed Engineer's Report, together with Assessment and as filed with me on the day of,
City Clerk, City of Grass Valley Nevada County, California
sed Engineer's Report, together with Assessment and as approved and confirmed by the City Council of the City day of, 2024.
City Clerk, City of Grass Valley Nevada County, California
sed Engineer's Report, together with Assessment and as filed with the County Auditor of the County of Nevada, 2024.
City Clerk, City of Grass Valley Nevada County, California

OVERVIEW

Bjorn P. Jones, Engineer of Work for Residential Landscaping and Lighting District No. 1988-2 (Zone I - Morgan Ranch, Zone II - Ventana Sierra Tract 90-03 Annexation No. 1993-1, and Zone III - Scotia Pines Subdivision Annexation No. 30-A, Zone IV – Morgan Ranch West Annexation No. 2010-1, Zone V – Ridge Meadows Annexation 2016-1), City of Grass Valley, Nevada County, California makes this report, as directed by City Council, pursuant to Section 22585 of the Streets and Highways Code (Landscaping and Lighting Act of 1972).

The improvements which are the subject matter of this report are briefly described as follows:

Zone I - Morgan Ranch

The installation, maintenance and servicing of landscaping and associated improvements, as delineated on the plans prepared by Josephine McProud, Landscape Architect, on file with the City of Grass Valley, and modified by subsequent development, or changes instituted by the City of Grass Valley in the routine administration of the district. Maintenance, in general, means the furnishing of labor and materials for the ordinary upkeep and care of landscape areas including:

- 1. The repair, removal or replacement of any improvement.
- 2. Landscaping, including cultivation, weeding, mowing, pruning, tree removal, replanting, spraying, fertilizing, and treating for disease.
- 3. Irrigation, including the operation, adjustment and repair of the irrigation system.
- 4. The removal of trimmings, rubbish, debris and solid waste.

Servicing means the furnishing and payment of:

- 1. Electric power for any public street light facilities or for the operation of any improvements.
- 2. Water for the irrigation of any landscaping or the maintenance of any improvements.

Zone II - Ventana Sierra (Tract 90-03)

The installation, maintenance and servicing of landscaping and associated improvements, as delineated on the plans prepared by Josephine McProud, Landscape Architect, on file with the City of Grass Valley, and modified by subsequent development, or changes instituted by the City of Grass Valley in the routine administration of the district. Maintenance, in general, means the furnishing of labor and materials for the ordinary upkeep and care of landscape areas including:

- 1. The repair, removal or replacement of any improvement.
- 2. Landscaping, including cultivation, weeding, mowing, pruning, tree removal, replanting, spraying, fertilizing, and treating for disease.
- 3. Irrigation, including the operation, adjustment and repair of the irrigation system.
- 4. The removal of trimmings, rubbish, debris and solid waste.

Servicing means the furnishing and payment of:

- 1. Electric power for any public street light facilities or for the operation of any improvements.
- 2. Water for the irrigation of any landscaping or the maintenance of any improvements.

Zone III - Scotia Pines Subdivision

The installation, maintenance and servicing of landscaping and associated improvements of Parcels A, B, C as delineated on Final Map 91-01, on file with the Nevada County Recorder's Office. Maintenance, in general, means the furnishing of labor and materials for the ordinary upkeep and care of landscape areas including:

- 1. The repair, removal or replacement of any improvement.
- 2. Landscaping, including cultivation, weeding, mowing, pruning, tree removal, replanting, spraying, fertilizing, and treating for disease.
- 3. The removal of trimmings, rubbish, debris and solid waste.
- 4. Mosquito abatement.

Servicing means the furnishing and payment of:

- 1. Electric power for any public street light facilities or for the operation of any improvements.
- 2. Water for the irrigation of any landscaping or the maintenance of any improvements.

Zone IV – Morgan Ranch West

The installation, maintenance and servicing of public street light facilities including the furnishing and payment of electric power.

Zone V – Ridge Meadows

The installation, maintenance and servicing of landscaping and associated improvements, as delineated on the plans prepared by K. Clausen, Landscape Architect, on file with the City of Grass Valley, and modified by subsequent development, or changes instituted by the City of Grass Valley in the routine administration of the district. Maintenance, in general, means the furnishing of labor and materials for the ordinary upkeep and care of landscape areas including:

- 1. The repair, removal or replacement of any improvement.
- 2. Landscaping, including cultivation, weeding, mowing, pruning, tree removal, replanting, spraying, fertilizing, and treating for disease.
- 3. Irrigation, including the operation, adjustment and repair of the irrigation system.
- 4. The removal of trimmings, rubbish, debris and solid waste.

Servicing means the furnishing and payment of:

- 1. Electric power for any public street light facilities or for the operation of any improvements.
- 2. Water for the irrigation of any landscaping or the maintenance of any improvements.

This report consists of five (5) parts, as follows:

PARTE -

PART A -	Plans and specifications for the improvements that are filed with the City Clerk. Although separately bound, the plans and specifications are a part of this report and are included in it by reference only.
<u>PART B</u> -	An estimate of the cost of the improvements for Fiscal Year 2024/2025.
PART C -	An assessment of the estimated cost of the improvement and levy on each benefiting parcel of land within the district.
PART D -	The Method of Apportionment by which the undersigned has determined the amount proposed to be levied on each parcel.

is keyed to Part C by Assessor's Parcel Number.

A diagram showing all parcels of real property within this district. The diagram

PART A PLANS

Plans for the landscape, irrigation and street lighting for each zone have been prepared by a variety of landscape architects and engineers. These Plans have been filed separately with the City Engineer's office and are incorporated in this Report by reference only as the initial improvements were completed by separate contracts.

The following reference drawings are on file with the office of the City Engineer:

Zone I - Morgan Ranch, Landscape Plans (Dwg. No. 1560)

Zone II - Ventana Sierra, Landscape Plans (Dwg. No. 1689)

Zone III - Scotia Pines, Subdivision Map (Dwg. No. 1719)

Zone IV – Morgan Ranch West, Improvement Plans (Dwg. No. 2000)

Zone V – Ridge Meadows, Improvement and Landscape Plans (Dwg. No. 1453)

PART B COST ESTIMATE

The estimated cost for the maintenance of improvements described in this report for the fiscal year 2024/2025 includes the use of reserve funds to provide maintenance of the landscape areas and is as follows:

	ZONE 1 (Morgan Ranch)	ZONE 2 (Ventana Sierra)	ZONE 3 (Scotia Pines)	ZONE 4 (Morgan Ranch West)	ZONE 5 (Ridge Meadows)
COST INFORMATION					
Maintenance Costs	\$46,800	\$1,200	\$1,500	\$7,500	\$7,500
Water and Electricity Servicing	\$9,580	\$2,215	\$1,240	\$170	\$550
County Administrative Fee	\$230	\$111	\$191	\$230	\$230
City Administration Costs	\$337	\$140	\$250	\$200	\$290
Total Direct and Admin Costs	\$56,947	\$3,666	\$3,181	\$8,100	\$8,570
ASSESSMENT INFORMATION					
Direct Costs	\$56,947	\$3,666	\$3,181	\$8,100	\$8,570
Reserve Collections/ (Transfer)	(\$27,625)	\$0	\$1,450	(\$7,600)	(\$200)
Net Total Assessment	\$29,322	\$3,666	\$4,631	\$500	\$8,370
FUND BALANCE INFORMATION					
Projected Reserve After FY 2023/2024	\$56,834	\$1,038	\$728	\$8,078	\$8,536
Interest Earnings	\$114	\$5	\$3	\$30	\$35
Reserve Fund Adjustments	(\$27,625)	\$0	\$1,450	(\$7,600)	(\$200)
Projected Reserve at End of Year	\$29,323	\$1,043	\$2,181	\$508	\$8,371

ASSESSMENT ROLL

Zone 1 - Morgan Ranch Subdivision

FISCAL	TOTAL	MAX	TOTAL ASSESSMENT
YEAR	ASSESSMENT	ASSESSMENT	
	GOAL	Last Year Max + 3.2% CPI	
2024/2025	\$29,324.10	\$29,325.31	\$29,322.24

•			Tax		
			Area	1st	2nd
Dwelling Units	Levy	Assessor Parcel No.	Code	Installment	Installment
1	\$76.36	- 008-060-048	- 01056	- \$38.18	- \$38.18
1	\$76.36	008-060-049	01056	\$38.18	\$38.18
1	\$76.36	008-060-050	01056	\$38.18	\$38.18
1	\$76.36	008-060-051	01056	\$38.18	\$38.18
1	\$76.36	008-060-052	01056	\$38.18	\$38.18
1	\$76.36	008-060-053	01056	\$38.18	\$38.18
1	\$76.36	008-861-001	01061	\$38.18	\$38.18
1	\$76.36	008-861-002	01061	\$38.18	\$38.18
1	\$76.36	008-861-003	01061	\$38.18	\$38.18
1	\$76.36	008-861-004	01061	\$38.18	\$38.18
1	\$76.36	008-861-005	01061	\$38.18	\$38.18
1	\$76.36	008-861-006	01061	\$38.18	\$38.18
1	\$76.36	008-861-007	01061	\$38.18	\$38.18
1	\$76.36	008-861-008	01061	\$38.18	\$38.18
1	\$76.36	008-861-010	01061	\$38.18	\$38.18
1	\$76.36	008-861-011	01061	\$38.18	\$38.18
1	\$76.36	008-861-012	01061	\$38.18	\$38.18
1	\$76.36	008-861-013	01061	\$38.18	\$38.18
1	\$76.36	008-861-014	01061	\$38.18	\$38.18
1	\$76.36	008-861-015	01061	\$38.18	\$38.18
1	\$76.36	008-861-016	01061	\$38.18	\$38.18
1	\$76.36	008-861-017	01061	\$38.18	\$38.18
1	\$76.36	008-861-018	01061	\$38.18	\$38.18
1	\$76.36	008-861-020	01061	\$38.18	\$38.18
1	\$76.36	008-861-021	01061	\$38.18	\$38.18
1	\$76.36	008-861-022	01061	\$38.18	\$38.18
1	\$76.36	008-861-023	01061	\$38.18	\$38.18
1	\$76.36	008-861-024	01061	\$38.18	\$38.18
1	\$76.36	008-861-025	01061	\$38.18	\$38.18
1	\$76.36	008-861-026	01061	\$38.18	\$38.18
1	\$76.36	008-861-027	01061	\$38.18	\$38.18
1	\$76.36	008-861-028	01061	\$38.18	\$38.18
1	\$76.36	008-861-029	01061	\$38.18	\$38.18
1	\$76.36	008-861-030	01061	\$38.18	\$38.18
1	\$76.36	008-861-031	01061	\$38.18	\$38.18
1	\$76.36	008-861-032	01061	\$38.18	\$38.18
1	\$76.36	008-861-033	01061	\$38.18	\$38.18
1	\$76.36	008-861-034	01061	\$38.18	\$38.18
1	\$76.36	008-861-035	01056	\$38.18	\$38.18
1	\$76.36	008-861-036	01056	\$38.18	\$38.18

	Zone 1 - M	organ Ranch S	ubdivision		
1	\$76.36	008-861-037	01056	\$38.18	\$38.18
1	\$76.36	008-861-038	01056	\$38.18	\$38.18
1	\$76.36	008-861-039	01056	\$38.18	\$38.18
1	\$76.36	008-861-040	01056	\$38.18	\$38.18
1	\$76.36	008-880-001	01061	\$38.18	\$38.18
1	\$76.36	008-880-002	01061	\$38.18	\$38.18
1	\$76.36	008-880-003	01061	\$38.18	\$38.18
1	\$76.36	008-880-004	01061	\$38.18	\$38.18
1	\$76.36	008-880-005	01061	\$38.18	\$38.18
1	\$76.36	008-880-006	01061	\$38.18	\$38.18
1	\$76.36	008-880-007	01061	\$38.18	\$38.18
1	\$76.36	800-088-800	01061	\$38.18	\$38.18
1	\$76.36	008-880-009	01061	\$38.18	\$38.18
1	\$76.36	008-880-010	01061	\$38.18	\$38.18
1	\$76.36	008-880-011	01061	\$38.18	\$38.18
1	\$76.36	008-880-012	01061	\$38.18	\$38.18
1	\$76.36	008-880-013	01061	\$38.18	\$38.18
1	\$76.36	008-880-014	01061	\$38.18	\$38.18
1	\$76.36	008-880-015	01061	\$38.18	\$38.18
1	\$76.36	008-880-016	01061	\$38.18	\$38.18
1	\$76.36	008-880-017	01061	\$38.18	\$38.18
1	\$76.36	008-880-018	01061	\$38.18	\$38.18
1	\$76.36	008-880-019	01061	\$38.18	\$38.18
1	\$76.36	008-880-020	01061	\$38.18	\$38.18
1	\$76.36	008-880-021	01061	\$38.18	\$38.18
1	\$76.36	008-880-022	01061	\$38.18	\$38.18
1	\$76.36	008-880-023	01061	\$38.18	\$38.18
1	\$76.36	008-880-024	01061	\$38.18	\$38.18
1	\$76.36	008-880-025	01061	\$38.18	\$38.18
1	\$76.36	008-880-026	01061	\$38.18	\$38.18
1	\$76.36	008-880-027	01061	\$38.18	\$38.18
1	\$76.36	008-880-028	01061	\$38.18	\$38.18
1	\$76.36	008-880-029	01061	\$38.18	\$38.18
1	\$76.36	008-880-030	01061	\$38.18	\$38.18
1	\$76.36	008-880-031	01061	\$38.18	\$38.18
1	\$76.36	008-880-032	01061	\$38.18	\$38.18
1	\$76.36	008-880-033	01061	\$38.18	\$38.18
1	\$76.36	008-880-034	01061	\$38.18	\$38.18
1	\$76.36	008-880-035	01061	\$38.18	\$38.18
1	\$76.36	008-880-036	01061	\$38.18	\$38.18
1	\$76.36	008-880-037	01061	\$38.18	\$38.18
1	\$76.36	008-890-001	01061	\$38.18	\$38.18
1	\$76.36	008-890-002	01061	\$38.18	\$38.18
1	\$76.36	008-890-003	01061	\$38.18	\$38.18
1	\$76.36	008-890-004	01061	\$38.18	\$38.18
1	\$76.36	008-890-005	01061	\$38.18	\$38.18
1	\$76.36	008-890-006	01061	\$38.18	\$38.18
1	\$76.36	008-890-007	01061	\$38.18	\$38.18
1	\$76.36	008-890-008	01061	\$38.18	\$38.18
1	\$76.36	008-890-009	01061	\$38.18	\$38.18
	-			+ · -	

1 \$76.36 008-890-011 01061 \$38.18 \$38.18 1 \$76.36 008-890-012 01061 \$38.18 \$38.18 1 \$76.36 008-890-017 01061 \$38.18 \$38.18 1 \$76.36 008-890-019 01061 \$38.18 \$38.18 1 \$76.36 008-890-021 01061 \$38.18 \$38.18 1 \$76.36 008-890-022 01061 \$38.18 \$38.18 1 \$76.36 008-890-022 01061 \$38.18 \$38.18 1 \$76.36 008-890-022 01061 \$38.18 \$38.18 1 \$76.36 008-890-022 01061 \$38.18 \$38.18 1 \$76.36 008-890-025 01061 \$38.18 \$38.18 1 \$76.36 008-890-025 01061 \$38.18 \$38.18 1 \$76.36 008-890-027 01061 \$38.18 \$38.18 1 \$76.36 008-890-029 01061 </th <th></th> <th>Zone 1</th> <th>- Morgan Ranch</th> <th>Subdivision</th> <th></th> <th></th>		Zone 1	- Morgan Ranch	Subdivision		
1 \$76.36 008.890-017 01061 \$38.18 \$38.18 1 \$76.36 008.890-018 01061 \$38.18 \$38.18 1 \$76.36 008.890-019 01061 \$38.18 \$38.18 1 \$76.36 008.890-022 01061 \$38.18 \$38.18 1 \$76.36 008.890-022 01061 \$38.18 \$38.18 1 \$76.36 008.890-022 01061 \$38.18 \$38.18 1 \$76.36 008.890-022 01061 \$38.18 \$38.18 1 \$76.36 008.890-022 01061 \$38.18 \$38.18 1 \$76.36 008.890-026 01061 \$38.18 \$38.18 1 \$76.36 008.890-027 01061 \$38.18 \$38.18 1 \$76.36 008.890-029 01061 \$38.18 \$38.18 1 \$76.36 008.890-030 01061 \$38.18 \$38.18 1 \$76.36 008.890-031 01061 </th <th>1</th> <th>\$76.36</th> <th>008-890-010</th> <th>01061</th> <th>\$38.18</th> <th>\$38.18</th>	1	\$76.36	008-890-010	01061	\$38.18	\$38.18
1 \$76.36 008.890-018 01061 \$38.18 \$38.18 1 \$76.36 008.890-019 01061 \$38.18 \$38.18 1 \$76.36 008.890-021 01061 \$38.18 \$38.18 1 \$76.36 008.890-022 01061 \$38.18 \$38.18 1 \$76.36 008.890-022 01061 \$38.18 \$38.18 1 \$76.36 008.890-022 01061 \$38.18 \$38.18 1 \$76.36 008.890-025 01061 \$38.18 \$38.18 1 \$76.36 008.890-025 01061 \$38.18 \$38.18 1 \$76.36 008.890-027 01061 \$38.18 \$38.18 1 \$76.36 008.890-029 01061 \$38.18 \$38.18 1 \$76.36 008.890-029 01061 \$38.18 \$38.18 1 \$76.36 008.890-030 01061 \$38.18 \$38.18 1 \$76.36 008.890-031 01061 </th <th>1</th> <th>\$76.36</th> <th>008-890-011</th> <th>01061</th> <th>\$38.18</th> <th>\$38.18</th>	1	\$76.36	008-890-011	01061	\$38.18	\$38.18
1 \$76.36 008-890-018 01061 \$38.18 \$38.18 1 \$76.36 008-890-021 01061 \$38.18 \$38.18 1 \$76.36 008-890-022 01061 \$38.18 \$38.18 1 \$76.36 008-890-022 01061 \$38.18 \$38.18 1 \$76.36 008-890-024 01061 \$38.18 \$38.18 1 \$76.36 008-890-024 01061 \$38.18 \$38.18 1 \$76.36 008-890-025 01061 \$38.18 \$38.18 1 \$76.36 008-890-026 01061 \$38.18 \$38.18 1 \$76.36 008-890-027 01061 \$38.18 \$38.18 1 \$76.36 008-890-029 01061 \$38.18 \$38.18 1 \$76.36 008-890-030 01061 \$38.18 \$38.18 1 \$76.36 008-890-032 01061 \$38.18 \$38.18 1 \$76.36 008-890-032 01061 </th <th>1</th> <th>\$76.36</th> <th>008-890-012</th> <th>01061</th> <th>\$38.18</th> <th>\$38.18</th>	1	\$76.36	008-890-012	01061	\$38.18	\$38.18
1 \$76.36 008-890-019 01061 \$38.18 \$38.18 1 \$76.36 008-890-022 01061 \$38.18 \$38.18 1 \$76.36 008-890-022 01061 \$38.18 \$38.18 1 \$76.36 008-890-023 01061 \$38.18 \$38.18 1 \$76.36 008-890-025 01061 \$38.18 \$38.18 1 \$76.36 008-890-025 01061 \$38.18 \$38.18 1 \$76.36 008-890-025 01061 \$38.18 \$38.18 1 \$76.36 008-890-027 01061 \$38.18 \$38.18 1 \$76.36 008-890-029 01061 \$38.18 \$38.18 1 \$76.36 008-890-030 01061 \$38.18 \$38.18 1 \$76.36 008-890-030 01061 \$38.18 \$38.18 1 \$76.36 008-890-032 01061 \$38.18 \$38.18 1 \$76.36 008-890-033 01061 </th <th>1</th> <th>\$76.36</th> <th>008-890-017</th> <th>01061</th> <th>\$38.18</th> <th>\$38.18</th>	1	\$76.36	008-890-017	01061	\$38.18	\$38.18
1 \$76.36 008-890-021 01061 \$38.18 \$38.18 1 \$76.36 008-890-022 01061 \$38.18 \$38.18 1 \$76.36 008-890-023 01061 \$38.18 \$38.18 1 \$76.36 008-890-025 01061 \$38.18 \$38.18 1 \$76.36 008-890-026 01061 \$38.18 \$38.18 1 \$76.36 008-890-027 01061 \$38.18 \$38.18 1 \$76.36 008-890-028 01061 \$38.18 \$38.18 1 \$76.36 008-890-029 01061 \$38.18 \$38.18 1 \$76.36 008-890-029 01061 \$38.18 \$38.18 1 \$76.36 008-890-030 01061 \$38.18 \$38.18 1 \$76.36 008-890-031 01061 \$38.18 \$38.18 1 \$76.36 008-890-033 01061 \$38.18 \$38.18 1 \$76.36 008-890-037 01061 </th <th>1</th> <th>\$76.36</th> <th>008-890-018</th> <th>01061</th> <th>\$38.18</th> <th>\$38.18</th>	1	\$76.36	008-890-018	01061	\$38.18	\$38.18
1 \$76.36 008-890-022 01061 \$38.18 \$38.18 1 \$76.36 008-890-024 01061 \$38.18 \$38.18 1 \$76.36 008-890-025 01061 \$38.18 \$38.18 1 \$76.36 008-890-026 01061 \$38.18 \$38.18 1 \$76.36 008-890-027 01061 \$38.18 \$38.18 1 \$76.36 008-890-028 01061 \$38.18 \$38.18 1 \$76.36 008-890-029 01061 \$38.18 \$38.18 1 \$76.36 008-890-030 01061 \$38.18 \$38.18 1 \$76.36 008-890-031 01061 \$38.18 \$38.18 1 \$76.36 008-890-032 01061 \$38.18 \$38.18 1 \$76.36 008-890-033 01061 \$38.18 \$38.18 1 \$76.36 008-890-035 01061 \$38.18 \$38.18 1 \$76.36 008-890-037 01061 </th <th>1</th> <th>\$76.36</th> <th>008-890-019</th> <th>01061</th> <th>\$38.18</th> <th>\$38.18</th>	1	\$76.36	008-890-019	01061	\$38.18	\$38.18
1 \$76.36 008-890-023 01061 \$38.18 \$38.18 1 \$76.36 008-890-025 01061 \$38.18 \$38.18 1 \$76.36 008-890-026 01061 \$38.18 \$38.18 1 \$76.36 008-890-027 01061 \$38.18 \$38.18 1 \$76.36 008-890-028 01061 \$38.18 \$38.18 1 \$76.36 008-890-029 01061 \$38.18 \$38.18 1 \$76.36 008-890-029 01061 \$38.18 \$38.18 1 \$76.36 008-890-030 01061 \$38.18 \$38.18 1 \$76.36 008-890-031 01061 \$38.18 \$38.18 1 \$76.36 008-890-032 01061 \$38.18 \$38.18 1 \$76.36 008-890-033 01061 \$38.18 \$38.18 1 \$76.36 008-890-035 01061 \$38.18 \$38.18 1 \$76.36 008-890-037 01061 \$38.18 \$38.18 1 \$76.36 008-890-037 <td< th=""><th>1</th><th>\$76.36</th><th>008-890-021</th><th>01061</th><th>\$38.18</th><th>\$38.18</th></td<>	1	\$76.36	008-890-021	01061	\$38.18	\$38.18
1 \$76.36 008-890-024 01061 \$38.18 \$38.18 1 \$76.36 008-890-025 01061 \$38.18 \$38.18 1 \$76.36 008-890-026 01061 \$38.18 \$38.18 1 \$76.36 008-890-027 01061 \$38.18 \$38.18 1 \$76.36 008-890-029 01061 \$38.18 \$38.18 1 \$76.36 008-890-030 01061 \$38.18 \$38.18 1 \$76.36 008-890-031 01061 \$38.18 \$38.18 1 \$76.36 008-890-032 01061 \$38.18 \$38.18 1 \$76.36 008-890-032 01061 \$38.18 \$38.18 1 \$76.36 008-890-033 01061 \$38.18 \$38.18 1 \$76.36 008-890-035 01061 \$38.18 \$38.18 1 \$76.36 008-890-036 01061 \$38.18 \$38.18 1 \$76.36 008-890-037 01061 </th <th>1</th> <th>\$76.36</th> <th>008-890-022</th> <th>01061</th> <th>\$38.18</th> <th>\$38.18</th>	1	\$76.36	008-890-022	01061	\$38.18	\$38.18
1 \$76.36 008-890-025 01061 \$38.18 \$38.18 1 \$76.36 008-890-027 01061 \$38.18 \$38.18 1 \$76.36 008-890-027 01061 \$38.18 \$38.18 1 \$76.36 008-890-029 01061 \$38.18 \$38.18 1 \$76.36 008-890-029 01061 \$38.18 \$38.18 1 \$76.36 008-890-030 01061 \$38.18 \$38.18 1 \$76.36 008-890-031 01061 \$38.18 \$38.18 1 \$76.36 008-890-032 01061 \$38.18 \$38.18 1 \$76.36 008-890-033 01061 \$38.18 \$38.18 1 \$76.36 008-890-035 01061 \$38.18 \$38.18 1 \$76.36 008-890-037 01061 \$38.18 \$38.18 1 \$76.36 008-890-037 01061 \$38.18 \$38.18 1 \$76.36 008-920-010 01061 </th <th>1</th> <th>\$76.36</th> <th>008-890-023</th> <th>01061</th> <th>\$38.18</th> <th>\$38.18</th>	1	\$76.36	008-890-023	01061	\$38.18	\$38.18
1 \$76.36 008-890-026 01061 \$38.18 \$38.18 1 \$76.36 008-890-027 01061 \$38.18 \$38.18 1 \$76.36 008-890-028 01061 \$38.18 \$38.18 1 \$76.36 008-890-029 01061 \$38.18 \$38.18 1 \$76.36 008-890-030 01061 \$38.18 \$38.18 1 \$76.36 008-890-031 01061 \$38.18 \$38.18 1 \$76.36 008-890-032 01061 \$38.18 \$38.18 1 \$76.36 008-890-033 01061 \$38.18 \$38.18 1 \$76.36 008-890-035 01061 \$38.18 \$38.18 1 \$76.36 008-890-035 01061 \$38.18 \$38.18 1 \$76.36 008-890-037 01061 \$38.18 \$38.18 1 \$76.36 008-920-001 01061 \$38.18 \$38.18 1 \$76.36 008-920-008 01061 </th <th>1</th> <th>\$76.36</th> <th>008-890-024</th> <th>01061</th> <th>\$38.18</th> <th>\$38.18</th>	1	\$76.36	008-890-024	01061	\$38.18	\$38.18
1 \$76.36 008-890-027 01061 \$38.18 \$38.18 1 \$76.36 008-890-029 01061 \$38.18 \$38.18 1 \$76.36 008-890-030 01061 \$38.18 \$38.18 1 \$76.36 008-890-031 01061 \$38.18 \$38.18 1 \$76.36 008-890-032 01061 \$38.18 \$38.18 1 \$76.36 008-890-033 01061 \$38.18 \$38.18 1 \$76.36 008-890-034 01061 \$38.18 \$38.18 1 \$76.36 008-890-035 01061 \$38.18 \$38.18 1 \$76.36 008-890-037 01061 \$38.18 \$38.18 1 \$76.36 008-890-037 01061 \$38.18 \$38.18 1 \$76.36 008-920-001 01061 \$38.18 \$38.18 1 \$76.36 008-920-001 01061 \$38.18 \$38.18 1 \$76.36 008-920-001 01061 </th <th>1</th> <th>\$76.36</th> <th>008-890-025</th> <th>01061</th> <th>\$38.18</th> <th>\$38.18</th>	1	\$76.36	008-890-025	01061	\$38.18	\$38.18
1 \$76.36 008-890-028 01061 \$38.18 \$38.18 1 \$76.36 008-890-030 01061 \$38.18 \$38.18 1 \$76.36 008-890-030 01061 \$38.18 \$38.18 1 \$76.36 008-890-031 01061 \$38.18 \$38.18 1 \$76.36 008-890-032 01061 \$38.18 \$38.18 1 \$76.36 008-890-033 01061 \$38.18 \$38.18 1 \$76.36 008-890-035 01061 \$38.18 \$38.18 1 \$76.36 008-890-036 01061 \$38.18 \$38.18 1 \$76.36 008-890-037 01061 \$38.18 \$38.18 1 \$76.36 008-920-009 01061 \$38.18 \$38.18 1 \$76.36 008-920-009 01061 \$38.18 \$38.18 1 \$76.36 008-920-009 01061 \$38.18 \$38.18 1 \$76.36 008-920-009 01061 </th <th>1</th> <th>\$76.36</th> <th>008-890-026</th> <th>01061</th> <th>\$38.18</th> <th>\$38.18</th>	1	\$76.36	008-890-026	01061	\$38.18	\$38.18
1 \$76.36 008-890-029 01061 \$38.18 \$38.18 1 \$76.36 008-890-031 01061 \$38.18 \$38.18 1 \$76.36 008-890-032 01061 \$38.18 \$38.18 1 \$76.36 008-890-032 01061 \$38.18 \$38.18 1 \$76.36 008-890-033 01061 \$38.18 \$38.18 1 \$76.36 008-890-035 01061 \$38.18 \$38.18 1 \$76.36 008-890-036 01061 \$38.18 \$38.18 1 \$76.36 008-890-037 01061 \$38.18 \$38.18 1 \$76.36 008-920-001 01061 \$38.18 \$38.18 1 \$76.36 008-920-008 01061 \$38.18 \$38.18 1 \$76.36 008-920-009 01061 \$38.18 \$38.18 1 \$76.36 008-920-010 01061 \$38.18 \$38.18 1 \$76.36 008-920-010 01061 </th <th>1</th> <th>\$76.36</th> <th>008-890-027</th> <th>01061</th> <th>\$38.18</th> <th>\$38.18</th>	1	\$76.36	008-890-027	01061	\$38.18	\$38.18
1 \$76.36 008-890-030 01061 \$38.18 \$38.18 1 \$76.36 008-890-031 01061 \$38.18 \$38.18 1 \$76.36 008-890-032 01061 \$38.18 \$38.18 1 \$76.36 008-890-033 01061 \$38.18 \$38.18 1 \$76.36 008-890-035 01061 \$38.18 \$38.18 1 \$76.36 008-890-035 01061 \$38.18 \$38.18 1 \$76.36 008-890-037 01061 \$38.18 \$38.18 1 \$76.36 008-890-007 01061 \$38.18 \$38.18 1 \$76.36 008-920-001 01061 \$38.18 \$38.18 1 \$76.36 008-920-009 01061 \$38.18 \$38.18 1 \$76.36 008-920-010 01061 \$38.18 \$38.18 1 \$76.36 008-920-010 01061 \$38.18 \$38.18 1 \$76.36 008-920-011 01061 </th <th>1</th> <th>\$76.36</th> <th>008-890-028</th> <th>01061</th> <th>\$38.18</th> <th>\$38.18</th>	1	\$76.36	008-890-028	01061	\$38.18	\$38.18
1 \$76.36 008-890-031 01061 \$38.18 \$38.18 1 \$76.36 008-890-032 01061 \$38.18 \$38.18 1 \$76.36 008-890-033 01061 \$38.18 \$38.18 1 \$76.36 008-890-035 01061 \$38.18 \$38.18 1 \$76.36 008-890-036 01061 \$38.18 \$38.18 1 \$76.36 008-890-037 01061 \$38.18 \$38.18 1 \$76.36 008-920-001 01061 \$38.18 \$38.18 1 \$76.36 008-920-001 01061 \$38.18 \$38.18 1 \$76.36 008-920-009 01061 \$38.18 \$38.18 1 \$76.36 008-920-009 01061 \$38.18 \$38.18 1 \$76.36 008-920-010 01061 \$38.18 \$38.18 1 \$76.36 008-920-011 01061 \$38.18 \$38.18 1 \$76.36 008-920-014 01061 </th <th>1</th> <th>\$76.36</th> <th>008-890-029</th> <th>01061</th> <th>\$38.18</th> <th>\$38.18</th>	1	\$76.36	008-890-029	01061	\$38.18	\$38.18
1 \$76.36 008-890-032 01061 \$38.18 \$38.18 1 \$76.36 008-890-033 01061 \$38.18 \$38.18 1 \$76.36 008-890-034 01061 \$38.18 \$38.18 1 \$76.36 008-890-035 01061 \$38.18 \$38.18 1 \$76.36 008-890-037 01061 \$38.18 \$38.18 1 \$76.36 008-920-001 01061 \$38.18 \$38.18 1 \$76.36 008-920-008 01061 \$38.18 \$38.18 1 \$76.36 008-920-009 01061 \$38.18 \$38.18 1 \$76.36 008-920-009 01061 \$38.18 \$38.18 1 \$76.36 008-920-010 01061 \$38.18 \$38.18 1 \$76.36 008-920-011 01061 \$38.18 \$38.18 1 \$76.36 008-920-012 01061 \$38.18 \$38.18 1 \$76.36 008-920-013 01061 </th <th>1</th> <th>\$76.36</th> <th>008-890-030</th> <th>01061</th> <th>\$38.18</th> <th>\$38.18</th>	1	\$76.36	008-890-030	01061	\$38.18	\$38.18
1 \$76.36 008-890-033 01061 \$38.18 \$38.18 1 \$76.36 008-890-034 01061 \$38.18 \$38.18 1 \$76.36 008-890-035 01061 \$38.18 \$38.18 1 \$76.36 008-890-036 01061 \$38.18 \$38.18 1 \$76.36 008-890-037 01061 \$38.18 \$38.18 1 \$76.36 008-920-001 01061 \$38.18 \$38.18 1 \$76.36 008-920-009 01061 \$38.18 \$38.18 1 \$76.36 008-920-009 01061 \$38.18 \$38.18 1 \$76.36 008-920-010 01061 \$38.18 \$38.18 1 \$76.36 008-920-011 01061 \$38.18 \$38.18 1 \$76.36 008-920-012 01061 \$38.18 \$38.18 1 \$76.36 008-920-013 01061 \$38.18 \$38.18 1 \$76.36 008-920-014 01061 </th <th>1</th> <th>\$76.36</th> <th>008-890-031</th> <th>01061</th> <th>\$38.18</th> <th>\$38.18</th>	1	\$76.36	008-890-031	01061	\$38.18	\$38.18
1 \$76.36 008-890-034 01061 \$38.18 \$38.18 1 \$76.36 008-890-035 01061 \$38.18 \$38.18 1 \$76.36 008-890-036 01061 \$38.18 \$38.18 1 \$76.36 008-890-037 01061 \$38.18 \$38.18 1 \$76.36 008-920-001 01061 \$38.18 \$38.18 1 \$76.36 008-920-008 01061 \$38.18 \$38.18 1 \$76.36 008-920-009 01061 \$38.18 \$38.18 1 \$76.36 008-920-010 01061 \$38.18 \$38.18 1 \$76.36 008-920-011 01061 \$38.18 \$38.18 1 \$76.36 008-920-012 01061 \$38.18 \$38.18 1 \$76.36 008-920-012 01061 \$38.18 \$38.18 1 \$76.36 008-920-013 01061 \$38.18 \$38.18 1 \$76.36 008-920-014 01061 </th <th>1</th> <th>\$76.36</th> <th>008-890-032</th> <th>01061</th> <th>\$38.18</th> <th>\$38.18</th>	1	\$76.36	008-890-032	01061	\$38.18	\$38.18
1 \$76.36 008-890-035 01061 \$38.18 \$38.18 1 \$76.36 008-890-036 01061 \$38.18 \$38.18 1 \$76.36 008-890-037 01061 \$38.18 \$38.18 1 \$76.36 008-920-001 01061 \$38.18 \$38.18 1 \$76.36 008-920-009 01061 \$38.18 \$38.18 1 \$76.36 008-920-009 01061 \$38.18 \$38.18 1 \$76.36 008-920-010 01061 \$38.18 \$38.18 1 \$76.36 008-920-011 01061 \$38.18 \$38.18 1 \$76.36 008-920-012 01061 \$38.18 \$38.18 1 \$76.36 008-920-013 01061 \$38.18 \$38.18 1 \$76.36 008-920-014 01061 \$38.18 \$38.18 1 \$76.36 008-920-015 01061 \$38.18 \$38.18 1 \$76.36 008-920-017 01061 \$38.18 \$38.18 1 \$76.36 008-920-021 <td< th=""><th>1</th><th>\$76.36</th><th>008-890-033</th><th>01061</th><th>\$38.18</th><th>\$38.18</th></td<>	1	\$76.36	008-890-033	01061	\$38.18	\$38.18
1 \$76.36 008-890-036 01061 \$38.18 \$38.18 1 \$76.36 008-890-037 01061 \$38.18 \$38.18 1 \$76.36 008-920-001 01061 \$38.18 \$38.18 1 \$76.36 008-920-009 01061 \$38.18 \$38.18 1 \$76.36 008-920-009 01061 \$38.18 \$38.18 1 \$76.36 008-920-010 01061 \$38.18 \$38.18 1 \$76.36 008-920-011 01061 \$38.18 \$38.18 1 \$76.36 008-920-012 01061 \$38.18 \$38.18 1 \$76.36 008-920-013 01061 \$38.18 \$38.18 1 \$76.36 008-920-015 01061 \$38.18 \$38.18 1 \$76.36 008-920-015 01061 \$38.18 \$38.18 1 \$76.36 008-920-016 01061 \$38.18 \$38.18 1 \$76.36 008-920-017 01061 \$38.18 \$38.18 1 \$76.36 008-920-021 <td< th=""><th>1</th><th>\$76.36</th><th>008-890-034</th><th>01061</th><th>\$38.18</th><th>\$38.18</th></td<>	1	\$76.36	008-890-034	01061	\$38.18	\$38.18
1 \$76.36 008-890-037 01061 \$38.18 \$38.18 1 \$76.36 008-920-001 01061 \$38.18 \$38.18 1 \$76.36 008-920-009 01061 \$38.18 \$38.18 1 \$76.36 008-920-009 01061 \$38.18 \$38.18 1 \$76.36 008-920-010 01061 \$38.18 \$38.18 1 \$76.36 008-920-011 01061 \$38.18 \$38.18 1 \$76.36 008-920-012 01061 \$38.18 \$38.18 1 \$76.36 008-920-013 01061 \$38.18 \$38.18 1 \$76.36 008-920-014 01061 \$38.18 \$38.18 1 \$76.36 008-920-015 01061 \$38.18 \$38.18 1 \$76.36 008-920-017 01061 \$38.18 \$38.18 1 \$76.36 008-920-018 01061 \$38.18 \$38.18 1 \$76.36 008-920-021 01061 \$38.18 \$38.18 1 \$76.36 008-920-022 <td< th=""><th>1</th><th>\$76.36</th><th>008-890-035</th><th>01061</th><th>\$38.18</th><th>\$38.18</th></td<>	1	\$76.36	008-890-035	01061	\$38.18	\$38.18
1 \$76.36 008-920-001 01061 \$38.18 \$38.18 1 \$76.36 008-920-009 01061 \$38.18 \$38.18 1 \$76.36 008-920-009 01061 \$38.18 \$38.18 1 \$76.36 008-920-010 01061 \$38.18 \$38.18 1 \$76.36 008-920-011 01061 \$38.18 \$38.18 1 \$76.36 008-920-012 01061 \$38.18 \$38.18 1 \$76.36 008-920-013 01061 \$38.18 \$38.18 1 \$76.36 008-920-014 01061 \$38.18 \$38.18 1 \$76.36 008-920-015 01061 \$38.18 \$38.18 1 \$76.36 008-920-015 01061 \$38.18 \$38.18 1 \$76.36 008-920-015 01061 \$38.18 \$38.18 1 \$76.36 008-920-017 01061 \$38.18 \$38.18 1 \$76.36 008-920-020 01061 \$38.18 \$38.18 1 \$76.36 008-920-021 <td< th=""><th>1</th><th>\$76.36</th><th>008-890-036</th><th>01061</th><th>\$38.18</th><th>\$38.18</th></td<>	1	\$76.36	008-890-036	01061	\$38.18	\$38.18
1 \$76.36 008-920-008 01061 \$38.18 \$38.18 1 \$76.36 008-920-009 01061 \$38.18 \$38.18 1 \$76.36 008-920-010 01061 \$38.18 \$38.18 1 \$76.36 008-920-011 01061 \$38.18 \$38.18 1 \$76.36 008-920-012 01061 \$38.18 \$38.18 1 \$76.36 008-920-013 01061 \$38.18 \$38.18 1 \$76.36 008-920-014 01061 \$38.18 \$38.18 1 \$76.36 008-920-015 01061 \$38.18 \$38.18 1 \$76.36 008-920-015 01061 \$38.18 \$38.18 1 \$76.36 008-920-016 01061 \$38.18 \$38.18 1 \$76.36 008-920-017 01061 \$38.18 \$38.18 1 \$76.36 008-920-019 01061 \$38.18 \$38.18 1 \$76.36 008-920-020 01061 \$38.18 \$38.18 1 \$76.36 008-920-022 <td< th=""><th>1</th><th>\$76.36</th><th>008-890-037</th><th>01061</th><th>\$38.18</th><th>\$38.18</th></td<>	1	\$76.36	008-890-037	01061	\$38.18	\$38.18
1 \$76.36 008-920-009 01061 \$38.18 \$38.18 1 \$76.36 008-920-010 01061 \$38.18 \$38.18 1 \$76.36 008-920-011 01061 \$38.18 \$38.18 1 \$76.36 008-920-012 01061 \$38.18 \$38.18 1 \$76.36 008-920-013 01061 \$38.18 \$38.18 1 \$76.36 008-920-014 01061 \$38.18 \$38.18 1 \$76.36 008-920-015 01061 \$38.18 \$38.18 1 \$76.36 008-920-015 01061 \$38.18 \$38.18 1 \$76.36 008-920-016 01061 \$38.18 \$38.18 1 \$76.36 008-920-017 01061 \$38.18 \$38.18 1 \$76.36 008-920-018 01061 \$38.18 \$38.18 1 \$76.36 008-920-020 01061 \$38.18 \$38.18 1 \$76.36 008-920-021 01061 \$38.18 \$38.18 1 \$76.36 008-920-022 <td< th=""><th>1</th><th>\$76.36</th><th>008-920-001</th><th>01061</th><th>\$38.18</th><th>\$38.18</th></td<>	1	\$76.36	008-920-001	01061	\$38.18	\$38.18
1 \$76.36 008-920-010 01061 \$38.18 \$38.18 1 \$76.36 008-920-011 01061 \$38.18 \$38.18 1 \$76.36 008-920-012 01061 \$38.18 \$38.18 1 \$76.36 008-920-013 01061 \$38.18 \$38.18 1 \$76.36 008-920-014 01061 \$38.18 \$38.18 1 \$76.36 008-920-015 01061 \$38.18 \$38.18 1 \$76.36 008-920-015 01061 \$38.18 \$38.18 1 \$76.36 008-920-016 01061 \$38.18 \$38.18 1 \$76.36 008-920-017 01061 \$38.18 \$38.18 1 \$76.36 008-920-018 01061 \$38.18 \$38.18 1 \$76.36 008-920-020 01061 \$38.18 \$38.18 1 \$76.36 008-920-020 01061 \$38.18 \$38.18 1 \$76.36 008-920-021 01061 \$38.18 \$38.18 1 \$76.36 008-920-022 <td< th=""><th>1</th><th>\$76.36</th><th>008-920-008</th><th>01061</th><th>\$38.18</th><th>\$38.18</th></td<>	1	\$76.36	008-920-008	01061	\$38.18	\$38.18
1 \$76.36 008-920-011 01061 \$38.18 \$38.18 1 \$76.36 008-920-012 01061 \$38.18 \$38.18 1 \$76.36 008-920-013 01061 \$38.18 \$38.18 1 \$76.36 008-920-014 01061 \$38.18 \$38.18 1 \$76.36 008-920-015 01061 \$38.18 \$38.18 1 \$76.36 008-920-016 01061 \$38.18 \$38.18 1 \$76.36 008-920-017 01061 \$38.18 \$38.18 1 \$76.36 008-920-018 01061 \$38.18 \$38.18 1 \$76.36 008-920-019 01061 \$38.18 \$38.18 1 \$76.36 008-920-020 01061 \$38.18 \$38.18 1 \$76.36 008-920-021 01061 \$38.18 \$38.18 1 \$76.36 008-920-022 01061 \$38.18 \$38.18 1 \$76.36 008-920-023 01061 \$38.18 \$38.18 1 \$76.36 008-920-025 <td< th=""><th>1</th><th>\$76.36</th><th>008-920-009</th><th>01061</th><th>\$38.18</th><th>\$38.18</th></td<>	1	\$76.36	008-920-009	01061	\$38.18	\$38.18
1 \$76.36 008-920-012 01061 \$38.18 \$38.18 1 \$76.36 008-920-013 01061 \$38.18 \$38.18 1 \$76.36 008-920-014 01061 \$38.18 \$38.18 1 \$76.36 008-920-015 01061 \$38.18 \$38.18 1 \$76.36 008-920-016 01061 \$38.18 \$38.18 1 \$76.36 008-920-017 01061 \$38.18 \$38.18 1 \$76.36 008-920-018 01061 \$38.18 \$38.18 1 \$76.36 008-920-019 01061 \$38.18 \$38.18 1 \$76.36 008-920-020 01061 \$38.18 \$38.18 1 \$76.36 008-920-021 01061 \$38.18 \$38.18 1 \$76.36 008-920-022 01061 \$38.18 \$38.18 1 \$76.36 008-920-023 01061 \$38.18 \$38.18 1 \$76.36 008-920-025 01061 \$38.18 \$38.18 1 \$76.36 008-920-026 <td< th=""><th>1</th><th>\$76.36</th><th>008-920-010</th><th>01061</th><th>\$38.18</th><th>\$38.18</th></td<>	1	\$76.36	008-920-010	01061	\$38.18	\$38.18
1 \$76.36 008-920-013 01061 \$38.18 \$38.18 1 \$76.36 008-920-014 01061 \$38.18 \$38.18 1 \$76.36 008-920-015 01061 \$38.18 \$38.18 1 \$76.36 008-920-016 01061 \$38.18 \$38.18 1 \$76.36 008-920-017 01061 \$38.18 \$38.18 1 \$76.36 008-920-018 01061 \$38.18 \$38.18 1 \$76.36 008-920-019 01061 \$38.18 \$38.18 1 \$76.36 008-920-020 01061 \$38.18 \$38.18 1 \$76.36 008-920-020 01061 \$38.18 \$38.18 1 \$76.36 008-920-021 01061 \$38.18 \$38.18 1 \$76.36 008-920-022 01061 \$38.18 \$38.18 1 \$76.36 008-920-023 01061 \$38.18 \$38.18 1 \$76.36 008-920-025 01061 \$38.18 \$38.18 1 \$76.36 008-920-026 <td< th=""><th>1</th><th>\$76.36</th><th>008-920-011</th><th>01061</th><th>\$38.18</th><th>\$38.18</th></td<>	1	\$76.36	008-920-011	01061	\$38.18	\$38.18
1 \$76.36 008-920-014 01061 \$38.18 \$38.18 1 \$76.36 008-920-015 01061 \$38.18 \$38.18 1 \$76.36 008-920-016 01061 \$38.18 \$38.18 1 \$76.36 008-920-017 01061 \$38.18 \$38.18 1 \$76.36 008-920-018 01061 \$38.18 \$38.18 1 \$76.36 008-920-019 01061 \$38.18 \$38.18 1 \$76.36 008-920-020 01061 \$38.18 \$38.18 1 \$76.36 008-920-021 01061 \$38.18 \$38.18 1 \$76.36 008-920-022 01061 \$38.18 \$38.18 1 \$76.36 008-920-023 01061 \$38.18 \$38.18 1 \$76.36 008-920-024 01061 \$38.18 \$38.18 1 \$76.36 008-920-025 01061 \$38.18 \$38.18 1 \$76.36 008-920-027 01061 \$38.18 \$38.18 1 \$76.36 008-920-031 <td< th=""><th>1</th><th>\$76.36</th><th>008-920-012</th><th>01061</th><th>\$38.18</th><th>\$38.18</th></td<>	1	\$76.36	008-920-012	01061	\$38.18	\$38.18
1 \$76.36 008-920-015 01061 \$38.18 \$38.18 1 \$76.36 008-920-016 01061 \$38.18 \$38.18 1 \$76.36 008-920-017 01061 \$38.18 \$38.18 1 \$76.36 008-920-018 01061 \$38.18 \$38.18 1 \$76.36 008-920-019 01061 \$38.18 \$38.18 1 \$76.36 008-920-020 01061 \$38.18 \$38.18 1 \$76.36 008-920-021 01061 \$38.18 \$38.18 1 \$76.36 008-920-022 01061 \$38.18 \$38.18 1 \$76.36 008-920-023 01061 \$38.18 \$38.18 1 \$76.36 008-920-024 01061 \$38.18 \$38.18 1 \$76.36 008-920-025 01061 \$38.18 \$38.18 1 \$76.36 008-920-026 01061 \$38.18 \$38.18 1 \$76.36 008-920-027 01061 \$38.18 \$38.18 1 \$76.36 008-920-031 <td< th=""><th>1</th><th>\$76.36</th><th>008-920-013</th><th>01061</th><th>\$38.18</th><th>\$38.18</th></td<>	1	\$76.36	008-920-013	01061	\$38.18	\$38.18
1 \$76.36 008-920-016 01061 \$38.18 \$38.18 1 \$76.36 008-920-017 01061 \$38.18 \$38.18 1 \$76.36 008-920-018 01061 \$38.18 \$38.18 1 \$76.36 008-920-019 01061 \$38.18 \$38.18 1 \$76.36 008-920-020 01061 \$38.18 \$38.18 1 \$76.36 008-920-021 01061 \$38.18 \$38.18 1 \$76.36 008-920-022 01061 \$38.18 \$38.18 1 \$76.36 008-920-023 01061 \$38.18 \$38.18 1 \$76.36 008-920-024 01061 \$38.18 \$38.18 1 \$76.36 008-920-025 01061 \$38.18 \$38.18 1 \$76.36 008-920-026 01061 \$38.18 \$38.18 1 \$76.36 008-920-027 01061 \$38.18 \$38.18 1 \$76.36 008-920-028 01061 \$38.18 \$38.18 1 \$76.36 008-920-031 <td< th=""><th>1</th><th>\$76.36</th><th></th><th>01061</th><th>\$38.18</th><th>\$38.18</th></td<>	1	\$76.36		01061	\$38.18	\$38.18
1 \$76.36 008-920-017 01061 \$38.18 \$38.18 1 \$76.36 008-920-018 01061 \$38.18 \$38.18 1 \$76.36 008-920-019 01061 \$38.18 \$38.18 1 \$76.36 008-920-020 01061 \$38.18 \$38.18 1 \$76.36 008-920-021 01061 \$38.18 \$38.18 1 \$76.36 008-920-022 01061 \$38.18 \$38.18 1 \$76.36 008-920-023 01061 \$38.18 \$38.18 1 \$76.36 008-920-024 01061 \$38.18 \$38.18 1 \$76.36 008-920-025 01061 \$38.18 \$38.18 1 \$76.36 008-920-025 01061 \$38.18 \$38.18 1 \$76.36 008-920-027 01061 \$38.18 \$38.18 1 \$76.36 008-920-028 01061 \$38.18 \$38.18 1 \$76.36 008-920-031 01061 \$38.18 \$38.18 1 \$76.36 008-920-032 <td< th=""><th>1</th><th>\$76.36</th><th>008-920-015</th><th>01061</th><th>\$38.18</th><th>\$38.18</th></td<>	1	\$76.36	008-920-015	01061	\$38.18	\$38.18
1 \$76.36 008-920-018 01061 \$38.18 \$38.18 1 \$76.36 008-920-019 01061 \$38.18 \$38.18 1 \$76.36 008-920-020 01061 \$38.18 \$38.18 1 \$76.36 008-920-021 01061 \$38.18 \$38.18 1 \$76.36 008-920-022 01061 \$38.18 \$38.18 1 \$76.36 008-920-023 01061 \$38.18 \$38.18 1 \$76.36 008-920-024 01061 \$38.18 \$38.18 1 \$76.36 008-920-025 01061 \$38.18 \$38.18 1 \$76.36 008-920-025 01061 \$38.18 \$38.18 1 \$76.36 008-920-027 01061 \$38.18 \$38.18 1 \$76.36 008-920-028 01061 \$38.18 \$38.18 1 \$76.36 008-920-031 01061 \$38.18 \$38.18 1 \$76.36 008-920-032 01061 \$38.18 \$38.18 1 \$76.36 008-920-033 <td< th=""><th>1</th><th>\$76.36</th><th>008-920-016</th><th>01061</th><th>\$38.18</th><th>\$38.18</th></td<>	1	\$76.36	008-920-016	01061	\$38.18	\$38.18
1 \$76.36 008-920-019 01061 \$38.18 \$38.18 1 \$76.36 008-920-020 01061 \$38.18 \$38.18 1 \$76.36 008-920-021 01061 \$38.18 \$38.18 1 \$76.36 008-920-022 01061 \$38.18 \$38.18 1 \$76.36 008-920-023 01061 \$38.18 \$38.18 1 \$76.36 008-920-024 01061 \$38.18 \$38.18 1 \$76.36 008-920-025 01061 \$38.18 \$38.18 1 \$76.36 008-920-026 01061 \$38.18 \$38.18 1 \$76.36 008-920-027 01061 \$38.18 \$38.18 1 \$76.36 008-920-028 01061 \$38.18 \$38.18 1 \$76.36 008-920-031 01061 \$38.18 \$38.18 1 \$76.36 008-920-032 01061 \$38.18 \$38.18 1 \$76.36 008-920-033 01061 \$38.18 \$38.18 1 \$76.36 008-920-034 <td< th=""><th>1</th><th>\$76.36</th><th></th><th></th><th>\$38.18</th><th>\$38.18</th></td<>	1	\$76.36			\$38.18	\$38.18
1 \$76.36 008-920-020 01061 \$38.18 \$38.18 1 \$76.36 008-920-021 01061 \$38.18 \$38.18 1 \$76.36 008-920-022 01061 \$38.18 \$38.18 1 \$76.36 008-920-023 01061 \$38.18 \$38.18 1 \$76.36 008-920-024 01061 \$38.18 \$38.18 1 \$76.36 008-920-025 01061 \$38.18 \$38.18 1 \$76.36 008-920-026 01061 \$38.18 \$38.18 1 \$76.36 008-920-027 01061 \$38.18 \$38.18 1 \$76.36 008-920-028 01061 \$38.18 \$38.18 1 \$76.36 008-920-031 01061 \$38.18 \$38.18 1 \$76.36 008-920-032 01061 \$38.18 \$38.18 1 \$76.36 008-920-033 01061 \$38.18 \$38.18 1 \$76.36 008-920-033 01061 \$38.18 \$38.18 1 \$76.36 008-920-034 <td< th=""><th>1</th><th>\$76.36</th><th>008-920-018</th><th>01061</th><th>\$38.18</th><th></th></td<>	1	\$76.36	008-920-018	01061	\$38.18	
1 \$76.36 008-920-021 01061 \$38.18 \$38.18 1 \$76.36 008-920-022 01061 \$38.18 \$38.18 1 \$76.36 008-920-023 01061 \$38.18 \$38.18 1 \$76.36 008-920-024 01061 \$38.18 \$38.18 1 \$76.36 008-920-025 01061 \$38.18 \$38.18 1 \$76.36 008-920-026 01061 \$38.18 \$38.18 1 \$76.36 008-920-027 01061 \$38.18 \$38.18 1 \$76.36 008-920-028 01061 \$38.18 \$38.18 1 \$76.36 008-920-031 01061 \$38.18 \$38.18 1 \$76.36 008-920-032 01061 \$38.18 \$38.18 1 \$76.36 008-920-033 01061 \$38.18 \$38.18 1 \$76.36 008-920-034 01061 \$38.18 \$38.18 1 \$76.36 008-920-034 01061 \$38.18 \$38.18						
1 \$76.36 008-920-022 01061 \$38.18 \$38.18 1 \$76.36 008-920-023 01061 \$38.18 \$38.18 1 \$76.36 008-920-024 01061 \$38.18 \$38.18 1 \$76.36 008-920-025 01061 \$38.18 \$38.18 1 \$76.36 008-920-026 01061 \$38.18 \$38.18 1 \$76.36 008-920-027 01061 \$38.18 \$38.18 1 \$76.36 008-920-028 01061 \$38.18 \$38.18 1 \$76.36 008-920-031 01061 \$38.18 \$38.18 1 \$76.36 008-920-032 01061 \$38.18 \$38.18 1 \$76.36 008-920-033 01061 \$38.18 \$38.18 1 \$76.36 008-920-034 01061 \$38.18 \$38.18 1 \$76.36 008-920-034 01061 \$38.18 \$38.18	1					
1 \$76.36 008-920-023 01061 \$38.18 \$38.18 1 \$76.36 008-920-024 01061 \$38.18 \$38.18 1 \$76.36 008-920-025 01061 \$38.18 \$38.18 1 \$76.36 008-920-026 01061 \$38.18 \$38.18 1 \$76.36 008-920-027 01061 \$38.18 \$38.18 1 \$76.36 008-920-028 01061 \$38.18 \$38.18 1 \$76.36 008-920-031 01061 \$38.18 \$38.18 1 \$76.36 008-920-032 01061 \$38.18 \$38.18 1 \$76.36 008-920-033 01061 \$38.18 \$38.18 1 \$76.36 008-920-034 01061 \$38.18 \$38.18	1					
1 \$76.36 008-920-024 01061 \$38.18 \$38.18 1 \$76.36 008-920-025 01061 \$38.18 \$38.18 1 \$76.36 008-920-026 01061 \$38.18 \$38.18 1 \$76.36 008-920-027 01061 \$38.18 \$38.18 1 \$76.36 008-920-028 01061 \$38.18 \$38.18 1 \$76.36 008-920-031 01061 \$38.18 \$38.18 1 \$76.36 008-920-032 01061 \$38.18 \$38.18 1 \$76.36 008-920-033 01061 \$38.18 \$38.18 1 \$76.36 008-920-034 01061 \$38.18 \$38.18	1					
1 \$76.36 008-920-025 01061 \$38.18 \$38.18 1 \$76.36 008-920-026 01061 \$38.18 \$38.18 1 \$76.36 008-920-027 01061 \$38.18 \$38.18 1 \$76.36 008-920-028 01061 \$38.18 \$38.18 1 \$76.36 008-920-031 01061 \$38.18 \$38.18 1 \$76.36 008-920-032 01061 \$38.18 \$38.18 1 \$76.36 008-920-033 01061 \$38.18 \$38.18 1 \$76.36 008-920-034 01061 \$38.18 \$38.18	1				•	
1 \$76.36 008-920-026 01061 \$38.18 \$38.18 1 \$76.36 008-920-027 01061 \$38.18 \$38.18 1 \$76.36 008-920-028 01061 \$38.18 \$38.18 1 \$76.36 008-920-031 01061 \$38.18 \$38.18 1 \$76.36 008-920-032 01061 \$38.18 \$38.18 1 \$76.36 008-920-033 01061 \$38.18 \$38.18 1 \$76.36 008-920-034 01061 \$38.18 \$38.18						
1 \$76.36 008-920-027 01061 \$38.18 \$38.18 1 \$76.36 008-920-028 01061 \$38.18 \$38.18 1 \$76.36 008-920-031 01061 \$38.18 \$38.18 1 \$76.36 008-920-032 01061 \$38.18 \$38.18 1 \$76.36 008-920-033 01061 \$38.18 \$38.18 1 \$76.36 008-920-034 01061 \$38.18 \$38.18 1 \$76.36 008-920-034 01061 \$38.18 \$38.18						
1 \$76.36 008-920-028 01061 \$38.18 \$38.18 1 \$76.36 008-920-031 01061 \$38.18 \$38.18 1 \$76.36 008-920-032 01061 \$38.18 \$38.18 1 \$76.36 008-920-033 01061 \$38.18 \$38.18 1 \$76.36 008-920-034 01061 \$38.18 \$38.18					•	
1 \$76.36 008-920-031 01061 \$38.18 \$38.18 1 \$76.36 008-920-032 01061 \$38.18 \$38.18 1 \$76.36 008-920-033 01061 \$38.18 \$38.18 1 \$76.36 008-920-034 01061 \$38.18 \$38.18 3 \$76.36 008-920-034 01061 \$38.18 \$38.18						
1 \$76.36 008-920-032 01061 \$38.18 \$38.18 1 \$76.36 008-920-033 01061 \$38.18 \$38.18 1 \$76.36 008-920-034 01061 \$38.18 \$38.18 3 \$38.18 \$38.18 \$38.18		·			•	•
1 \$76.36 008-920-033 01061 \$38.18 \$38.18 1 \$76.36 008-920-034 01061 \$38.18 \$38.18						
1 \$76.36 008-920-034 01061 \$38.18 \$38.18						
·						
1 \$76.36 008-920-035 01061 \$38.18 \$38.18						
	1	\$76.36	008-920-035	01061	\$38.18	\$38.18

	Zone 1 - Mo	rgan Ranch Sub	division		
1	\$76.36	008-931-001	01061	\$38.18	\$38.18
1	\$76.36	008-931-002	01061	\$38.18	\$38.18
1	\$76.36	008-931-003	01061	\$38.18	\$38.18
1	\$76.36	008-931-004	01061	\$38.18	\$38.18
1	\$76.36	008-931-004	01061	\$38.18	\$38.18
1	\$76.36	008-931-006	01061	\$38.18	\$38.18
1	\$76.36	008-931-007	01061	\$38.18	\$38.18
1	\$76.36	008-931-007	01061	\$38.18	\$38.18
1	\$76.36	008-931-009	01061	\$38.18	\$38.18
1	\$76.36	008-931-009	01061	\$38.18	\$38.18
1	\$76.36	008-931-010	01061	\$38.18	\$38.18
1	\$76.36	008-931-011	01061	\$38.18	\$38.18
1	\$76.36	008-931-012	01061	\$38.18	\$38.18
1	\$76.36	008-931-013	01061	\$38.18	\$38.18
1	\$76.36	008-931-015	01061	\$38.18	\$38.18
1	\$76.36	008-931-016	01061	\$38.18	\$38.18
1	\$76.36	008-931-017	01061	\$38.18	\$38.18
1	\$76.36	008-931-017	01061	\$38.18	\$38.18
1	\$76.36	008-931-019	01061	\$38.18	\$38.18
1	\$76.36	008-931-019	01061	\$38.18	\$38.18
1	\$76.36	008-931-020	01061	\$38.18	\$38.18
1	\$76.36	008-931-021	01061	\$38.18	\$38.18
1	\$76.36	008-931-023	01061	\$38.18	\$38.18
1	\$76.36	008-931-024	01061	\$38.18	\$38.18
1	\$76.36	008-931-025	01061	\$38.18	\$38.18
1	\$76.36	008-931-025	01061	\$38.18	\$38.18
1	\$76.36	008-931-027	01061	\$38.18	\$38.18
1	\$76.36	008-931-027	01061	\$38.18	\$38.18
1	\$76.36	008-931-029	01061	\$38.18	\$38.18
1	\$76.36	008-931-029	01061	\$38.18	\$38.18
1	\$76.36	008-931-030	01061	\$38.18	\$38.18
1	\$76.36	008-931-031	01061	\$38.18	\$38.18
1	\$76.36	008-931-032	01061	\$38.18	\$38.18
1	\$76.36	008-931-034	01061	\$38.18	\$38.18
1	\$76.36	008-931-035	01061	\$38.18	\$38.18
1	\$76.36	008-931-036	01061	\$38.18	\$38.18
1	\$76.36	008-931-037	01061	\$38.18	\$38.18
1	\$76.36	008-931-038	01061	\$38.18	\$38.18
1	\$76.36	008-931-039	01061	\$38.18	\$38.18
1	\$76.36	008-931-040	01061	\$38.18	\$38.18
1	\$76.36	008-931-041	01061	\$38.18	\$38.18
1	\$76.36	008-931-042	01061	\$38.18	\$38.18
1	\$76.36	008-931-043	01061	\$38.18	\$38.18
1	\$76.36	008-931-044	01061	\$38.18	\$38.18
1	\$76.36	008-931-045	01061	\$38.18	\$38.18
1	\$76.36	008-931-046	01061	\$38.18	\$38.18
1	\$76.36	008-931-047	01061	\$38.18	\$38.18
1	\$76.36	008-931-048	01061	\$38.18	\$38.18
1	\$76.36	008-931-049	01061	\$38.18	\$38.18
1	\$76.36	008-931-050	01061	\$38.18	\$38.18
1	Ψ1 0.00	000 001 000	01001	ψου. το	ψυυ. 10

	Zone 1 - Moi	rgan Ranch	Subdivision		
1	\$76.36	008-931-051	01061	\$38.18	\$38.18
1	\$76.36	008-931-052	01061	\$38.18	\$38.18
1	\$76.36	008-931-053	01061	\$38.18	\$38.18
1	\$76.36	008-931-054	01061	\$38.18	\$38.18
1	\$76.36	008-931-055	01061	\$38.18	\$38.18
1	\$76.36	008-931-056	01061	\$38.18	\$38.18
1	\$76.36	008-931-057	01061	\$38.18	\$38.18
1	\$76.36	008-932-001	01061	\$38.18	\$38.18
1	\$76.36	008-932-002	01061	\$38.18	\$38.18
1	\$76.36	008-932-003	01061	\$38.18	\$38.18
1	\$76.36	008-932-004	01061	\$38.18	\$38.18
1	\$76.36	008-932-005	01061	\$38.18	\$38.18
1	\$76.36	008-932-006	01061	\$38.18	\$38.18
1	\$76.36	008-932-007	01061	\$38.18	\$38.18
1	\$76.36	008-932-008	01061	\$38.18	\$38.18
1	\$76.36	008-932-009	01061	\$38.18	\$38.18
1	\$76.36	008-932-010	01061	\$38.18	\$38.18
1	\$76.36	008-932-011	01061	\$38.18	\$38.18
1	\$76.36	008-932-012	01061	\$38.18	\$38.18
1	\$76.36	008-932-013	01061	\$38.18	\$38.18
1	\$76.36	008-932-014	01061	\$38.18	\$38.18
1	\$76.36	008-932-015	01061	\$38.18	\$38.18
1	\$76.36	008-932-016	01061	\$38.18	\$38.18
1	\$76.36	008-932-017	01061	\$38.18	\$38.18
1	\$76.36	008-932-018	01061	\$38.18	\$38.18
1	\$76.36	008-932-019	01061	\$38.18	\$38.18
1	\$76.36	008-932-020	01061	\$38.18	\$38.18
1	\$76.36	008-932-021	01061	\$38.18	\$38.18
1	\$76.36	008-932-022	01061	\$38.18	\$38.18
1	\$76.36	008-932-023	01061	\$38.18	\$38.18
1	\$76.36	008-932-024	01061	\$38.18	\$38.18
1	\$76.36	008-932-025	01061	\$38.18	\$38.18
1	\$76.36	008-932-026	01061	\$38.18	\$38.18
1	\$76.36	008-932-027	01061	\$38.18	\$38.18
1	\$76.36	008-932-028	01061	\$38.18	\$38.18
1	\$76.36	008-932-029	01061	\$38.18	\$38.18
1	\$76.36	008-932-030	01061	\$38.18	\$38.18
1	\$76.36	008-932-031	01061	\$38.18	\$38.18
1	\$76.36	008-932-032	01061	\$38.18	\$38.18
1	\$76.36	008-932-033	01061	\$38.18	\$38.18
1	\$76.36	008-932-034	01061	\$38.18	\$38.18
1	\$76.36	008-932-035	01061	\$38.18	\$38.18
1	\$76.36	008-932-036	01061	\$38.18	\$38.18
1	\$76.36	008-932-037	01061	\$38.18	\$38.18
1		008-932-037	01061		
1	\$76.36 \$76.36	008-950-003	01061	\$38.18 \$38.18	\$38.18 \$38.18
1	\$76.36 \$76.36	008-950-003	01061	\$38.18	\$38.18
1	\$76.36 \$76.36	008-950-004	01061	\$38.18	\$38.18
1	\$76.36 \$76.36	008-950-005	01061	\$38.18	
1		008-950-006		\$38.18	\$38.18 \$38.18
ı	\$76.36	000-930-007	01061	ψ30.10	φ30.16

	Zone 1 - Mo	organ Ranch	Subdivision		
1	\$76.36	008-950-008	01061	\$38.18	\$38.18
1	\$76.36	008-950-009	01061	\$38.18	\$38.18
1	\$76.36	008-950-010	01061	\$38.18	\$38.18
1	\$76.36	008-950-011	01061	\$38.18	\$38.18
1	\$76.36	008-950-012	01061	\$38.18	\$38.18
1	\$76.36	008-950-013	01061	\$38.18	\$38.18
1	\$76.36	008-950-014	01061	\$38.18	\$38.18
1	\$76.36	008-950-015	01061	\$38.18	\$38.18
1	\$76.36	008-950-016	01061	\$38.18	\$38.18
1	\$76.36	008-950-017	01061	\$38.18	\$38.18
1	\$76.36	008-950-018	01061	\$38.18	\$38.18
1	\$76.36	008-950-019	01061	\$38.18	\$38.18
1	\$76.36	008-950-020	01061	\$38.18	\$38.18
1	\$76.36	008-950-021	01061	\$38.18	\$38.18
1	\$76.36	008-950-022	01061	\$38.18	\$38.18
1	\$76.36	008-950-023	01061	\$38.18	\$38.18
1	\$76.36	008-950-024	01061	\$38.18	\$38.18
1	\$76.36	008-950-025	01061	\$38.18	\$38.18
1	\$76.36	008-950-026	01061	\$38.18	\$38.18
1	\$76.36	008-950-027	01061	\$38.18	\$38.18
1	\$76.36	008-950-028	01061	\$38.18	\$38.18
1	\$76.36	008-950-037	01061	\$38.18	\$38.18
1	\$76.36	008-950-038	01061	\$38.18	\$38.18
1	\$76.36	008-950-039	01061	\$38.18	\$38.18
1	\$76.36	008-950-040	01061	\$38.18	\$38.18
1	\$76.36	008-950-041	01061	\$38.18	\$38.18
1	\$76.36	008-950-042	01061	\$38.18	\$38.18
1	\$76.36	008-950-043	01061	\$38.18	\$38.18
1	\$76.36	008-950-044	01061	\$38.18	\$38.18
1	\$76.36	008-950-045	01061	\$38.18	\$38.18
1	\$76.36	008-950-046	01061	\$38.18	\$38.18
1	\$76.36	008-950-047	01061	\$38.18	\$38.18
1	\$76.36	008-950-048	01061	\$38.18	\$38.18
1	\$76.36	008-950-049	01061	\$38.18	\$38.18
1	\$76.36	008-950-050	01061	\$38.18	\$38.18
1	\$76.36	008-950-051	01061	\$38.18	\$38.18
1	\$76.36	008-950-055	01061	\$38.18	\$38.18
1	\$76.36	008-950-058	01061	\$38.18	\$38.18
1	\$76.36	008-950-060	01061	\$38.18	\$38.18
1	\$76.36	008-950-061	01056	\$38.18	\$38.18
1	\$76.36	008-950-062	01056	\$38.18	\$38.18
1	\$76.36	008-950-063	01056	\$38.18	\$38.18
1	\$76.36	008-950-064	01056	\$38.18	\$38.18
1	\$76.36	008-950-065	01061	\$38.18	\$38.18
1	\$76.36	008-950-066	01061	\$38.18	\$38.18
1	\$76.36	008-950-067	01061	\$38.18	\$38.18
1	\$76.36	008-950-068	01061	\$38.18	\$38.18
1	\$76.36	008-950-069	01061	\$38.18	\$38.18
1	\$76.36	008-950-070	01061	\$38.18	\$38.18
1	\$76.36	008-950-071	01061	\$38.18	\$38.18

	Zone 1 - Moi	rgan Ranch	Subdivision		
1	\$76.36	008-950-072	01061	\$38.18	\$38.18
1	\$76.36	008-950-073	01061	\$38.18	\$38.18
1	\$76.36	008-950-074	01056	\$38.18	\$38.18
1	\$76.36	008-950-075	01056	\$38.18	\$38.18
1	\$76.36	008-950-076	01061	\$38.18	\$38.18
1	\$76.36	008-960-003	01061	\$38.18	\$38.18
1	\$76.36	008-960-004	01061	\$38.18	\$38.18
1	\$76.36	008-960-005	01061	\$38.18	\$38.18
1	\$76.36	008-960-006	01061	\$38.18	\$38.18
1	\$76.36	008-960-007	01061	\$38.18	\$38.18
1	\$76.36	008-960-008	01061	\$38.18	\$38.18
1	\$76.36	008-960-010	01061	\$38.18	\$38.18
1	\$76.36	008-960-014	01061	\$38.18	\$38.18
1	\$76.36	008-960-015	01061	\$38.18	\$38.18
1	\$76.36	008-960-016	01061	\$38.18	\$38.18
1	\$76.36	008-960-017	01061	\$38.18	\$38.18
1	\$76.36	008-960-018	01061	\$38.18	\$38.18
1	\$76.36	008-960-019	01061	\$38.18	\$38.18
1	\$76.36	008-960-020	01061	\$38.18	\$38.18
1	\$76.36	008-960-021	01061	\$38.18	\$38.18
1	\$76.36	008-960-022	01061	\$38.18	\$38.18
1	\$76.36	008-960-023	01061	\$38.18	\$38.18
1	\$76.36	008-960-024	01061	\$38.18	\$38.18
1	\$76.36	008-960-028	01061	\$38.18	\$38.18
1	\$76.36	008-960-029	01061	\$38.18	\$38.18
1	\$76.36	008-960-030	01061	\$38.18	\$38.18
1	\$76.36	008-960-031	01061	\$38.18	\$38.18
1	\$76.36	008-960-032	01061	\$38.18	\$38.18
1	\$76.36	008-960-033	01061	\$38.18	\$38.18
1	\$76.36	008-960-034	01061	\$38.18	\$38.18
1	\$76.36	008-960-040	01061	\$38.18	\$38.18
1	\$76.36	008-960-041	01061	\$38.18	\$38.18
1	\$76.36	008-960-042	01061	\$38.18	\$38.18
1	\$76.36	008-960-043	01061	\$38.18	\$38.18
1	\$76.36	008-960-044	01061	\$38.18	\$38.18
1	\$76.36	008-970-002	01056	\$38.18	\$38.18
1	\$76.36	008-970-003	01056	\$38.18	\$38.18
1	\$76.36	008-970-004	01056	\$38.18	\$38.18
1	\$76.36	008-970-005	01056	\$38.18	\$38.18
1	\$76.36	008-970-006	01056	\$38.18	\$38.18
1	\$76.36	008-970-007	01056	\$38.18	\$38.18
1	\$76.36	008-970-008	01056	\$38.18	\$38.18
1	\$76.36	008-970-009	01056	\$38.18	\$38.18
1	\$76.36	008-970-010	01056	\$38.18	\$38.18
1	\$76.36	008-970-011	01056	\$38.18	\$38.18
1	\$76.36	008-970-012	01056	\$38.18	\$38.18
1	\$76.36	008-970-014	01056	\$38.18	\$38.18
1	\$76.36	008-970-015	01056	\$38.18	\$38.18
1	\$76.36	008-970-016	01056	\$38.18	\$38.18
1	\$76.36	008-970-017	01056	\$38.18	\$38.18

	Zone 1	- Morgan Ranch Sub	division		
1	\$76.36	008-970-018	01056	\$38.18	\$38.18
1	\$76.36	008-970-019	01056	\$38.18	\$38.18
1	\$76.36	008-970-020	01056	\$38.18	\$38.18
1	\$76.36	008-970-021	01056	\$38.18	\$38.18
1	\$76.36	008-970-022	01056	\$38.18	\$38.18
1	\$76.36	008-970-023	01056	\$38.18	\$38.18
1	\$76.36	008-970-024	01056	\$38.18	\$38.18
1	\$76.36	008-970-025	01056	\$38.18	\$38.18
1	\$76.36	008-970-026	01056	\$38.18	\$38.18
1	\$76.36	008-970-027	01056	\$38.18	\$38.18
1	\$76.36	008-970-028	01056	\$38.18	\$38.18
1	\$76.36	008-970-029	01056	\$38.18	\$38.18
1	\$76.36	008-970-030	01056	\$38.18	\$38.18
1	\$76.36	008-970-031	01056	\$38.18	\$38.18
1	\$76.36	008-970-032	01056	\$38.18	\$38.18
1	\$76.36	008-970-033	01056	\$38.18	\$38.18
1	\$76.36	008-970-034	01056	\$38.18	\$38.18
1	\$76.36	008-970-036	01061	\$38.18	\$38.18
1	\$76.36	008-970-037	01061	\$38.18	\$38.18
1	\$76.36	008-970-039	01061	\$38.18	\$38.18
1	\$76.36	008-970-040	01056	\$38.18	\$38.18
1	\$76.36	008-970-041	01056	\$38.18	\$38.18
1	\$76.36	008-970-042	01056	\$38.18	\$38.18
1	\$76.36	008-970-043	01056	\$38.18	\$38.18
1	\$76.36	008-970-044	01056	\$38.18	\$38.18
1	\$76.36	008-970-045	01056	\$38.18	\$38.18
1	\$76.36	008-970-046	01056	\$38.18	\$38.18
1	\$76.36	008-970-047	01056	\$38.18	\$38.18
1	\$76.36	008-970-048	01056	\$38.18	\$38.18
1	\$76.36	008-970-049	01056	\$38.18	\$38.18
1	\$76.36	008-970-050	01056	\$38.18	\$38.18
1	\$76.36	008-970-051	01056	\$38.18	\$38.18
1	\$76.36	008-970-052	01056	\$38.18	\$38.18
1	\$76.36	008-970-053	01056	\$38.18	\$38.18
1	\$76.36	008-970-054	01056	\$38.18	\$38.18
1	\$76.36	008-970-055	01056	\$38.18	\$38.18
1	\$76.36	008-970-056	01056	\$38.18	\$38.18
1	\$76.36	008-970-057	01056	\$38.18	\$38.18
1	\$76.36	008-970-058	01056	\$38.18	\$38.18
1	\$76.36	008-970-059	01056	\$38.18	\$38.18
1	\$76.36	008-970-060	01056	\$38.18	\$38.18
1	\$76.36	008-970-061	01056	\$38.18	\$38.18
1	\$76.36	008-970-062	01056	\$38.18	\$38.18
1	\$76.36	008-970-063	01056	\$38.18	\$38.18
384	\$29,322.24	Subtotal - Developed Land		\$14,661.12	\$14,661.12
	•	•		•	•

ASSESSMENT ROLL

Zone 2 - Ventana Sierra (Tract 90-03)

FISCAL	TOTAL	MAX	TOTAL
YEAR	ASSESSMENT	ASSESSMENT	ASSESSMENT
	GOAL	Last Year Max + 3.2% CPI	
2024/2025	\$3,665.88	\$3,665.88	\$3,665.86

Number of Dwelling			Tax Area	1st	2nd
Units	Levy	Assessor Parcel No.	Code	Installment	Installment
		-	-		-
1	192.94	004-630-002	01061	96.47	96.47
1	192.94	004-630-003	01061	96.47	96.47
1	192.94	004-630-004	01061	96.47	96.47
1	192.94	004-630-005	01061	96.47	96.47
1	192.94	004-630-006	01061	96.47	96.47
1	192.94	004-630-007	01061	96.47	96.47
1	192.94	004-630-008	01061	96.47	96.47
1	192.94	004-630-009	01061	96.47	96.47
1	192.94	004-630-010	01061	96.47	96.47
1	192.94	004-630-011	01061	96.47	96.47
1	192.94	004-630-012	01061	96.47	96.47
1	192.94	004-630-013	01061	96.47	96.47
1	192.94	004-630-014	01061	96.47	96.47
1	192.94	004-630-015	01061	96.47	96.47
1	192.94	004-630-016	01061	96.47	96.47
1	192.94	004-630-017	01061	96.47	96.47
1	192.94	004-630-020	01061	96.47	96.47
1	192.94	004-630-021	01061	96.47	96.47
1	192.94	004-630-023	01061	96.47	96.47
19	\$3,665.86			\$1,832.93	\$1,832.93

Zone 3 - Scotia Pines Subdivision

FISCAL	TOTAL	MAX	TOTAL
YEAR	ASSESSMENT	ASSESSMENT	ASSESSMENT
	GOAL	Last Year Max + 3.2% CPI	
2024/2025	\$4,631.20	\$4,631.62	\$4,631.00

Number of Dwelling			Tax Area	1st	2nd
Units	Levy	Assessor Parcel No.	Code	Installment	Installment
 1	84.20	029-330-001	01000	42.10	42.10
1	84.20	029-330-001	01000	42.10	42.10
1	84.20	029-330-002	01000	42.10	42.10
1	84.20	029-330-005	01000	42.10	42.10
1	84.20	029-330-006	01000	42.10	42.10
1	84.20	029-330-007	01000	42.10	42.10
1	84.20	029-330-008	01000	42.10	42.10
1	84.20	029-330-009	01000	42.10	42.10
1	84.20	029-330-010	01000	42.10	42.10
1	84.20	029-330-011	01000	42.10	42.10
1	84.20	029-330-012	01000	42.10	42.10
1	84.20	029-330-013	01000	42.10	42.10
1	84.20	029-330-014	01000	42.10	42.10
1	84.20	029-330-015	01000	42.10	42.10
1	84.20	029-330-016	01000	42.10	42.10
1	84.20	029-330-017	01000	42.10	42.10
1	84.20	029-330-018	01000	42.10	42.10
1	84.20	029-330-019	01000	42.10	42.10
1	84.20	029-330-020	01000	42.10	42.10
1	84.20	029-330-021	01000	42.10	42.10
1	84.20	029-330-022	01000	42.10	42.10
1	84.20	029-330-023	01000	42.10	42.10
1	84.20	029-330-024	01000	42.10	42.10
1	84.20	029-330-026	01000	42.10	42.10
1	84.20	029-330-027	01000	42.10	42.10
1	84.20	029-330-030	01000	42.10	42.10
1	84.20	029-330-031	01000	42.10	42.10
1	84.20	029-330-032	01000	42.10	42.10
1	84.20	029-330-033	01000	42.10	42.10
1	84.20	029-330-034	01000	42.10	42.10
1	84.20	029-330-035	01000	42.10	42.10
1	84.20	029-330-036	01000	42.10	42.10
1	84.20	029-330-037	01000	42.10	42.10
1	84.20	029-330-038	01000	42.10	42.10
1	84.20	029-330-039	01000	42.10	42.10
1	84.20	029-330-040	01000	42.10	42.10

		Zone	e 3 - Scotia Pines	Subdivision		
	1	84.20	029-330-041	01000	42.10	42.10
	1	84.20	029-330-042	01000	42.10	42.10
	1	84.20	029-330-043	01000	42.10	42.10
	1	84.20	029-330-044	01000	42.10	42.10
	1	84.20	029-330-047	01000	42.10	42.10
	1	84.20	029-330-048	01000	42.10	42.10
	1	84.20	029-330-049	01000	42.10	42.10
	1	84.20	029-330-050	01000	42.10	42.10
	1	84.20	029-330-051	01000	42.10	42.10
	1	84.20	029-330-052	01000	42.10	42.10
	1	84.20	029-330-053	01000	42.10	42.10
	1	84.20	029-330-054	01000	42.10	42.10
	1	84.20	029-330-055	01000	42.10	42.10
	1	84.20	029-330-056	01000	42.10	42.10
	1	84.20	029-330-061	01000	42.10	42.10
	1	84.20	029-330-062	01000	42.10	42.10
	1	84.20	029-330-064	01000	42.10	42.10
	1	84.20	029-330-065	01000	42.10	42.10
	1	84.20	029-330-066	01000	42.10	42.10
<u> </u>	55	\$4,631.00			\$2.315.50	\$2.315.50

ASSESSMENT ROLL

Zone 4 - Morgan Ranch West

FISCAL	TOTAL	MAX	TOTAL
YEAR	ASSESSMENT	ASSESSMENT	ASSESSMENT
	GOAL	Last Year Max + 3.2% CPI	
2024/2025	\$500.00	\$591.26	\$500.00

Number of Dwelling			Tax Area	1st	2nd
Units	Levy	Assessor Parcel No.	Code	Installment	Installment
1	20.00	004-660-002	- 01056	10.00	- 10.00
1	20.00	004-660-003	01056	10.00	10.00
1	20.00	004-660-004	01056	10.00	10.00
1	20.00	004-660-005	01056	10.00	10.00
1	20.00	004-660-006	01056	10.00	10.00
1	20.00	004-660-007	01056	10.00	10.00
1	20.00	004-660-008	01056	10.00	10.00
1	20.00	004-660-009	01056	10.00	10.00
1	20.00	004-660-010	01056	10.00	10.00
1	20.00	004-660-011	01056	10.00	10.00
1	20.00	004-660-012	01056	10.00	10.00
1	20.00	004-660-013	01056	10.00	10.00
1	20.00	004-660-014	01056	10.00	10.00
1	20.00	004-660-015	01056	10.00	10.00
1	20.00	004-660-016	01056	10.00	10.00
1	20.00	004-660-017	01056	10.00	10.00
1	20.00	004-660-018	01056	10.00	10.00
1	20.00	004-660-019	01056	10.00	10.00
1	20.00	004-660-020	01056	10.00	10.00
1	20.00	004-660-021	01056	10.00	10.00
1	20.00	004-660-022	01056	10.00	10.00
1	20.00	004-660-023	01056	10.00	10.00
1	20.00	004-660-024	01056	10.00	10.00
1	20.00	004-660-029	01056	10.00	10.00
1	20.00	004-660-027	01056	10.00	10.00
25	\$500.00			\$250.00	\$250.00

ASSESSMENT ROLL

Zone 5 - Ridge Meadows

FISCAL	TOTAL	MAX	TOTAL
YEAR	ASSESSMENT	ASSESSMENT	ASSESSMENT
	GOAL	Last Year Max + 3.2% CPI	
2024/2025	\$8,370.00	\$10,813.24	\$8,370.14

Number of Dwelling Units	Love	Accessor Dorsel No	Tax Area	1st Installment	2nd Installment
Units	Levy	Assessor Parcel No.	Code	mstailment	mstallment
1	226.22	008-980-001	01056	113.11	113.11
1	226.22		01056	113.11	113.11
1	226.22		01056	113.11	113.11
1	226.22	008-980-004	01056	113.11	113.11
1	226.22		01056	113.11	113.11
1	226.22		01056	113.11	113.11
1	226.22	008-980-007	01056	113.11	113.11
1	226.22	008-980-008	01056	113.11	113.11
1	226.22		01056	113.11	113.11
1	226.22	008-980-010	01056	113.11	113.11
1	226.22	008-980-011	01056	113.11	113.11
1	226.22	008-980-012	01056	113.11	113.11
1	226.22	008-980-013	01056	113.11	113.11
1	226.22	008-980-014	01056	113.11	113.11
1	226.22	008-980-015	01056	113.11	113.11
1	226.22	008-980-016	01056	113.11	113.11
1	226.22	008-980-017	01056	113.11	113.11
1	226.22	008-980-018	01056	113.11	113.11
1	226.22	008-980-019	01056	113.11	113.11
1	226.22	008-980-020	01056	113.11	113.11
1	226.22	008-980-021	01056	113.11	113.11
1	226.22	008-980-022	01056	113.11	113.11
1	226.22	008-980-023	01056	113.11	113.11
1	226.22	008-980-024	01056	113.11	113.11
1	226.22	008-980-025	01056	113.11	113.11
1	226.22	008-980-026	01056	113.11	113.11
1	226.22	008-980-027	01056	113.11	113.11
1	226.22	008-980-028	01056	113.11	113.11
1	226.22	008-980-029	01056	113.11	113.11
1	226.22	008-980-030	01056	113.11	113.11
1	226.22	008-980-031	01056	113.11	113.11
1	226.22	008-980-032	01056	113.11	113.11
1	226.22	008-980-033	01056	113.11	113.11
1	226.22	008-980-034	01056	113.11	113.11
1	226.22		01056	113.11	113.11
1	226.22	008-980-036	01056	113.11	113.11
1	226.22	008-980-037	01056	113.11	113.11
37	\$8,370.14			\$4,185.07	\$4,185.07

<u>PART D</u> METHOD OF APPORTIONING

In order to maintain sufficient funding for the Districts, assessments will be adjusted annually by the Consumer Price Indexes (CPI) Pacific Cities and U.S. City Average for February of the year of calculation All Items Indexes for the West. The corresponding CPI for February 2024 was 6.0%.

ZONE I - Morgan Ranch

The Morgan Ranch Subdivision was annexed into the 1988-2 Residential L&L District in 1996. Because the district was created before Proposition 218, the initial assessment per dwelling unit of \$87.00 has been adjusted annually based on actual increases in utility and maintenance costs and the balance of the operational reserve fund. Per the formation documents, it is the intent that each dwelling unit of the project shares equally in all expenses of Zone I.

The annual maximum assessments shall be adjusted annually, as set forth hereinafter, based upon the Consumer Price Indexes Pacific Cities and U.S. City Average as issued by the United States Department of Labor, Bureau of Labor Statistics. The Base Index to be used for subsequent annual adjustments ("Base Index") shall be the Index published annually in February ("Base Month"). The annual maximum assessment per lot, as defined in this report, shall be adjusted every year based upon the cumulative increase, if any, in the Index as it stands on the Base Month of each year over the Base Index. Any reduction or de-escalation in the Index from one year to the next will not result in a reduction of the annual costs. The annual costs will be levied consistent with the previous year. The assessment formula is:

Assessment Per Parcel = Round (Total Assessment / # of Parcels)

Based on the total build-out number of parcels as of 6/1/2024, and the total assessment needed for FY 2024/2025, the levy will be increased \$2.36 per dwelling unit to \$76.36 per dwelling unit in accordance with the Consumer Price Index.

The total assessment for 2023/2024 was \$28,416.00. Applying the inflation adjustment based on the cumulative increase to the initial assessment, the maximum allowable assessment for 2024/2025 is \$29,325.31. The actual total assessment will be \$29,322.24. Each parcel's assessment rate, as depicted in Part C was calculated by using the assessment per parcel formula shown above which evenly distributes the assessment over the number of parcels.

ZONE II - Ventana Sierra (Tract 90-03)

The Ventana Sierra Subdivision was annexed into the 1988-2 Residential L&L District in 1993. Because the district was created before Proposition 218, the initial assessment per dwelling unit of \$190.00 has been adjusted annually based on actual increases in utility and maintenance costs and the balance of the operational reserve fund. Per the formation documents, it is the intent that each dwelling unit of the project shares equally in all expenses of Zone II.

The annual maximum assessments shall be adjusted annually, as set forth hereinafter, based upon the Consumer Price Indexes Pacific Cities and U.S. City Average as issued by the United States Department of Labor, Bureau of Labor Statistics. The Base Index to be used for subsequent annual adjustments

("Base Index") shall be the Index published annually in February ("Base Month"). The annual maximum assessment per lot, as defined in this report, shall be adjusted every year based upon the cumulative increase, if any, in the Index as it stands on the Base Month of each year over the Base Index. Any reduction or de-escalation in the Index from one year to the next will not result in a reduction of the annual costs. The annual costs will be levied consistent with the previous year. The assessment formula is:

Assessment Per Parcel = Round (Total Assessment / # of Parcels)

Based on the total number of parcels in Ventana Sierra as of 6/1/2024 and the total assessment needed for FY 2024/2025, the levy will be increased \$14.52 per dwelling unit to \$192.94 per dwelling unit in accordance with the Consumer Price Index.

The total annual assessment for 2023/2024 was \$3,389.98. Applying the inflation adjustment based on the cumulative increase to the initial assessment, the maximum allowable assessment for 2024/2025 is \$3,552.21 The actual total assessment will be \$3,665.86. Each parcel's assessment rate, as depicted in Part C was calculated by using the assessment per parcel formula shown above which evenly distributes the assessment over the number of parcels.

ZONE III - Scotia Pines Subdivision

The Scotia Pines Subdivision was annexed into the 1988-2 Residential L&L District in 1996. Because the district was created before Proposition 218, the initial assessment per dwelling unit of \$66.27 has been adjusted annually based on actual increases in utility and maintenance costs and the balance of the operational reserve fund. Per the formation documents, it is the intent that each dwelling unit of the project shares equally in all expenses of Zone III.

The annual maximum assessments shall be adjusted annually, as set forth hereinafter, based upon the Consumer Price Indexes Pacific Cities and U.S. City Average as issued by the United States Department of Labor, Bureau of Labor Statistics. The Base Index to be used for subsequent annual adjustments ("Base Index") shall be the Index published annually in February ("Base Month"). The annual maximum assessment per lot, as defined in this report, shall be adjusted every year based upon the cumulative increase, if any, in the Index as it stands on the Base Month of each year over the Base Index. Any reduction or de-escalation in the Index from one year to the next will not result in a reduction of the annual costs. The annual costs will be levied consistent with the previous year. The assessment formula is:

Assessment Per Parcel = Round (Total Assessment / # of Parcels)

Based on the total build-out number of parcels as of 6/1/2024 and the total assessment needed for FY 2024/2025, the levy will be increased \$2.60 per dwelling unit to \$84.20 per dwelling unit in accordance with the CPI.

The total annual assessment for 2023/2024 was \$4,488.00. Applying the inflation adjustment based on the cumulative increase to the initial assessment, the maximum allowable assessment for 2024/2025 is \$4,631.62. The actual total assessment will be \$4,631.00. Each parcel's assessment rate, as depicted in Part C was calculated by using the assessment per parcel formula shown above which evenly distributes the assessment over the number of parcels.

ZONE IV - Morgan Ranch West

The Morgan Ranch West Subdivision was annexed into the 1988-2 Residential L&L District in 2010. Because the district was created before Proposition 218, the initial assessment per dwelling unit of \$51.08 has been adjusted annually based on actual increases in utility and maintenance costs and the balance of the operational reserve fund. Per the formation documents, it is the intent that each dwelling unit of the project shares equally in all expenses of Zone IV.

The street lights in Morgan Ranch West and the maintenance of those street lights are of entirely local and special benefit to the parcels in Morgan Ranch West, and no general benefits are provided by them. The street lighting services funded by the District constitute residential street lighting which provides safety lighting and sidewalk and parking illumination for the special benefit of assessed parcels.

The annual maximum assessments shall be adjusted annually, as set forth hereinafter, based upon the Consumer Price Indexes Pacific Cities and U.S. City Average as issued by the United States Department of Labor, Bureau of Labor Statistics. The Base Index to be used for subsequent annual adjustments ("Base Index") shall be the Index published annually in February ("Base Month"). The annual maximum assessment per lot, as defined in this report, shall be adjusted every year based upon the cumulative increase, if any, in the Index as it stands on the Base Month of each year over the Base Index. Any reduction or de-escalation in the Index from one year to the next will not result in a reduction of the annual costs. The annual costs will be levied consistent with the previous year. The assessment formula is:

Assessment Per Parcel = Round (Total Assessment / # of Parcels)

Based on the total build-out number of parcels as of 6/1/2024, and the total assessment needed for FY 2024/2025, the levy will remain unchanged at \$20.00 per dwelling unit.

The total annual assessment for 2023/2024 was \$500. Applying the inflation adjustment based on the cumulative increase to the initial assessment, the maximum allowable assessment for 2024/2025 is \$591.26. The actual total assessment will be \$500.00. Each parcel's assessment rate, as depicted in Part C was calculated by using the assessment per parcel formula shown above which evenly distributes the assessment over the number of parcels.

ZONE V – Ridge Meadows

The Ridge Meadows Subdivision was annexed into the 1988-2 Residential L&L District in 2016. Because the district was created before Proposition 218, the initial assessment per dwelling unit of \$239.72 has been adjusted annually based on actual increases in utility and maintenance costs and the balance of the operational reserve fund. Per the formation documents, it is the intent that each dwelling unit of the project shares equally in all expenses of Zone V.

The landscaping, irrigation and street lights in Ridge Meadows and the maintenance of the landscaping, irrigation and street lights are of entirely local and special benefit to the parcels in Ridge Meadows, and no general benefits are provided by them. The street lighting services funded by the District constitute residential street lighting which provides safety lighting and sidewalk and parking illumination for the special benefit of assessed parcels.

The annual maximum assessments shall be adjusted annually, as set forth hereinafter, based upon the Consumer Price Indexes Pacific Cities and U.S. City Average as issued by the United States Department of Labor, Bureau of Labor Statistics. The Base Index to be used for subsequent annual adjustments ("Base Index") shall be the Index published annually in February ("Base Month"). The annual maximum assessment per lot, as defined in this report, shall be adjusted every year based upon the cumulative increase, if any, in the Index as it stands on the Base Month of each year over the Base Index. Any reduction or de-escalation in the Index from one year to the next will not result in a reduction of the annual costs. The annual costs will be levied consistent with the previous year. The assessment formula is:

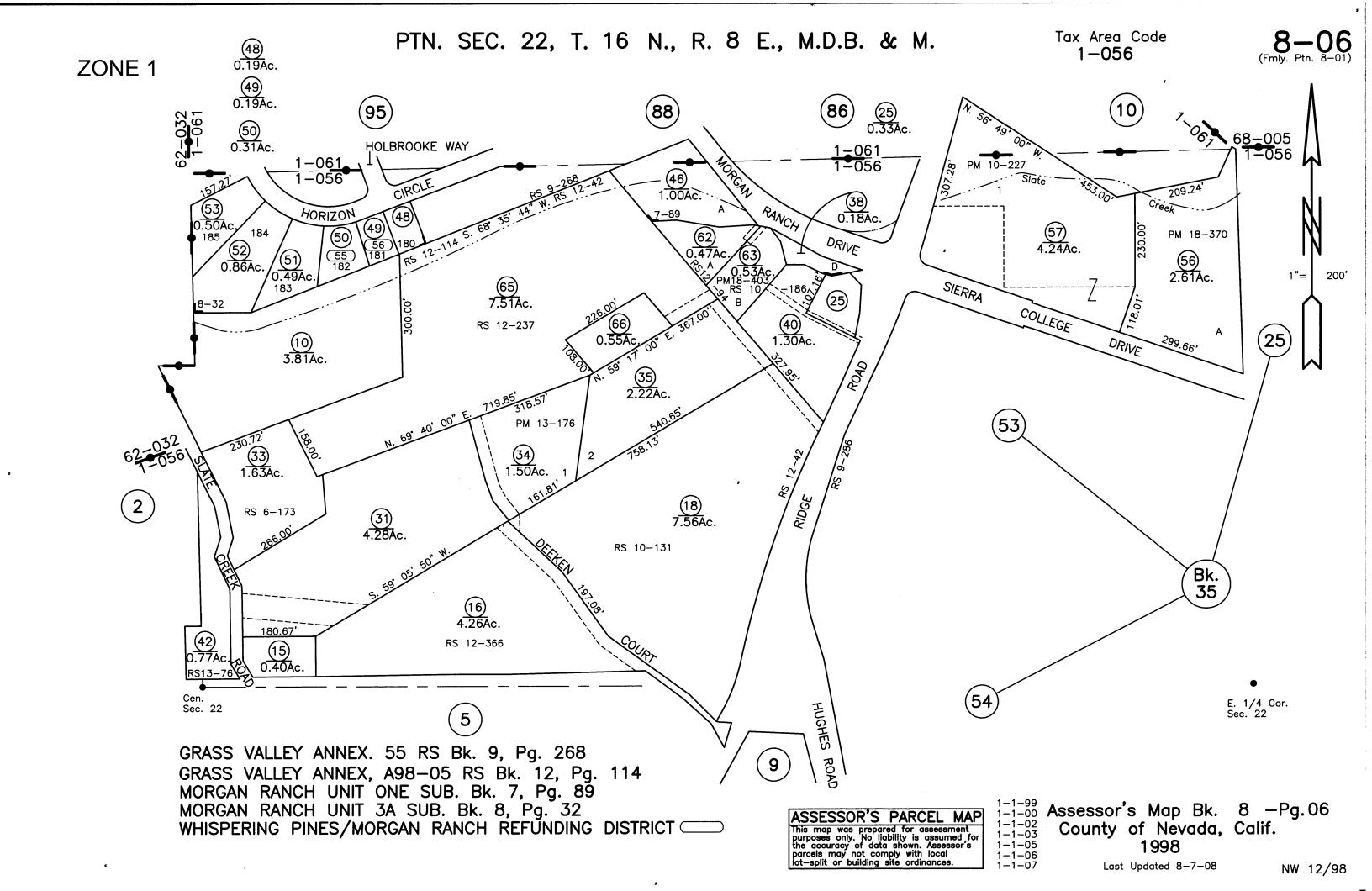
Assessment Per Parcel = Round (Total Assessment / # of Parcels)

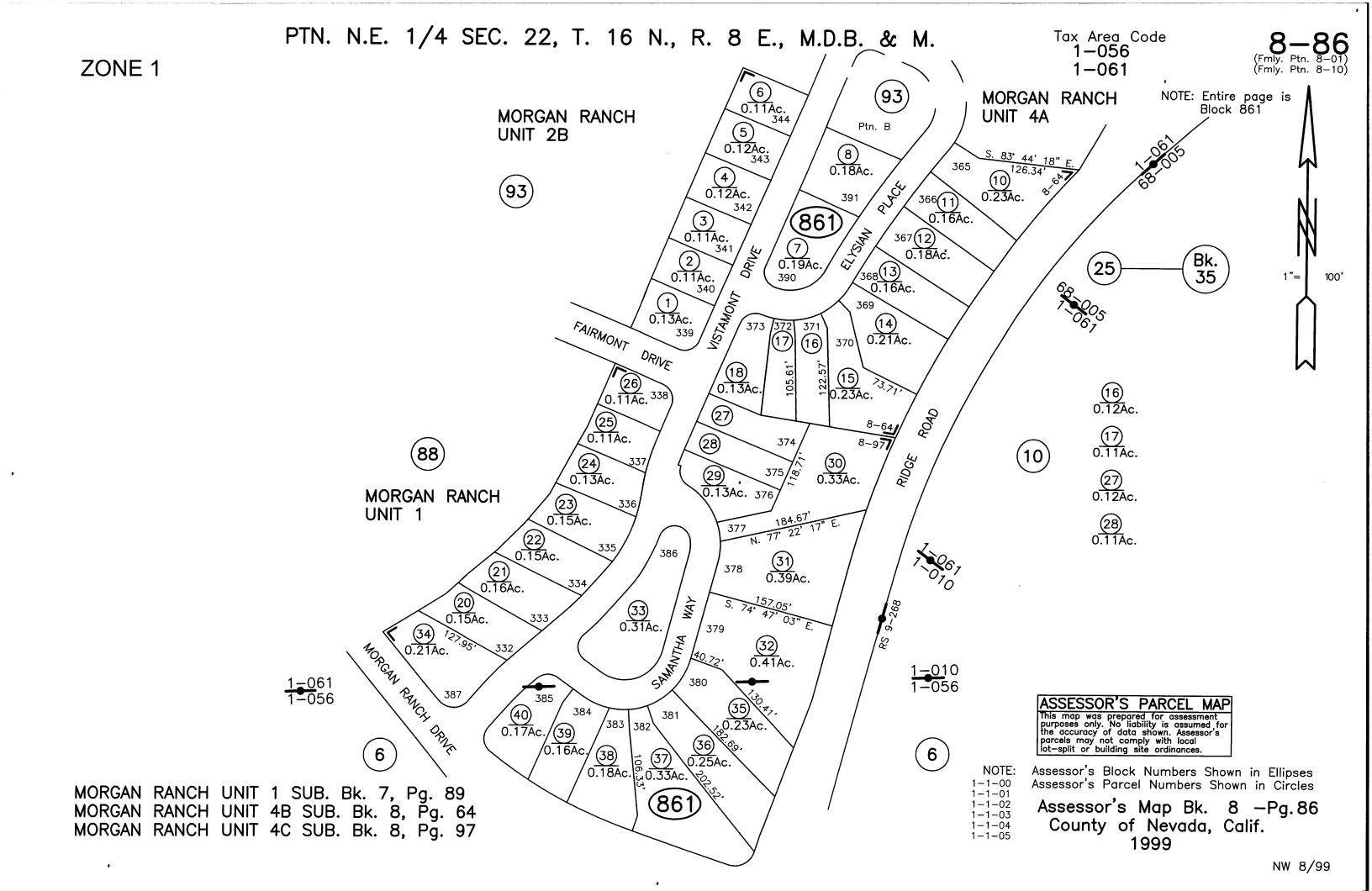
Based on the total build-out number of parcels as of 6/1/2024, and the total assessment needed for FY 2024/2025, the levy will be increased \$10.00 per dwelling unit to \$226.22 per dwelling unit in accordance with the CPI.

The total annual assessment for 2023/2024 was \$8,000.14. Applying the inflation adjustment based on the cumulative increase to the initial assessment, the maximum allowable assessment for 2024/2025 is \$10,813.24. The actual total assessment will be \$8,370.14. Each parcel's assessment rate, as depicted in Part C was calculated by using the assessment per parcel formula shown above which evenly distributes the assessment over the number of parcels.

PART E ASSESSMENT DIAGRAM

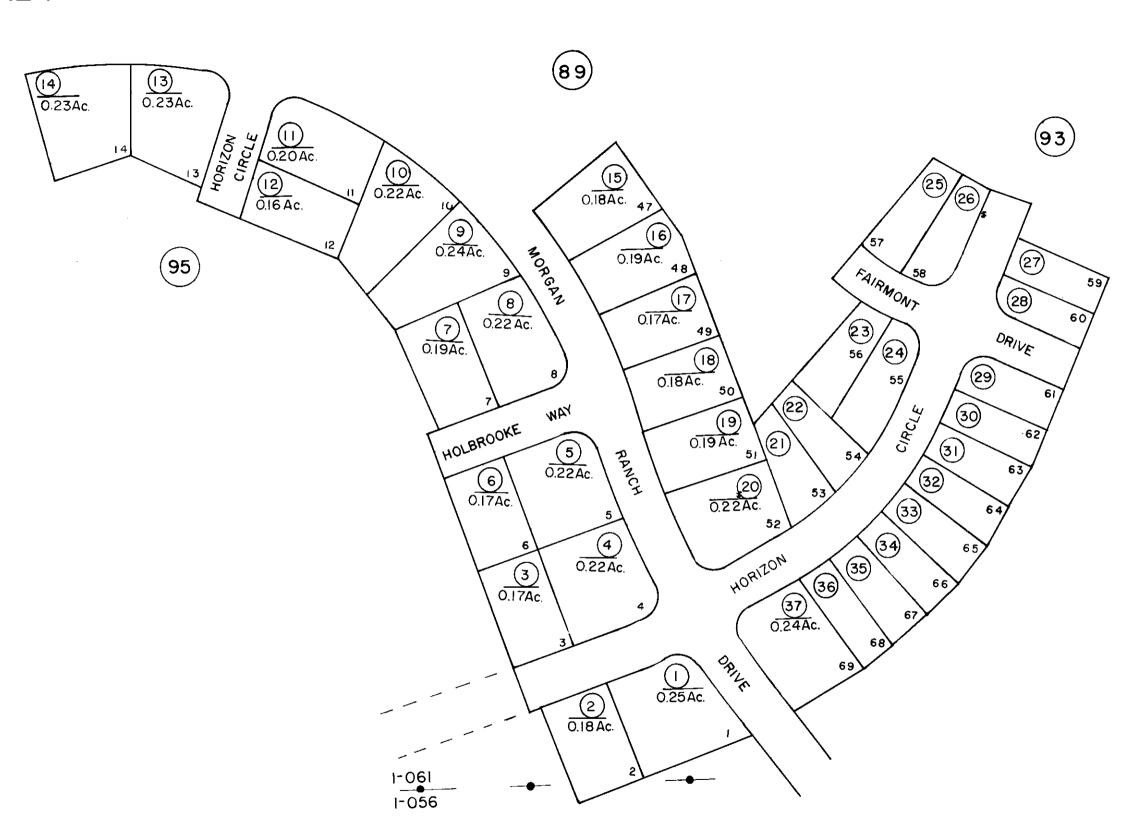
The following pages are excerpts from the latest Assessor's Parcel Maps of the County of Nevada illustrating the approximate location, size and area of the benefiting parcels within the Landscaping and Lighting District.



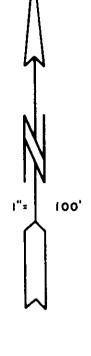


\$

ZONE 1



(6)



ASSESSOR'S PARCEL MAP

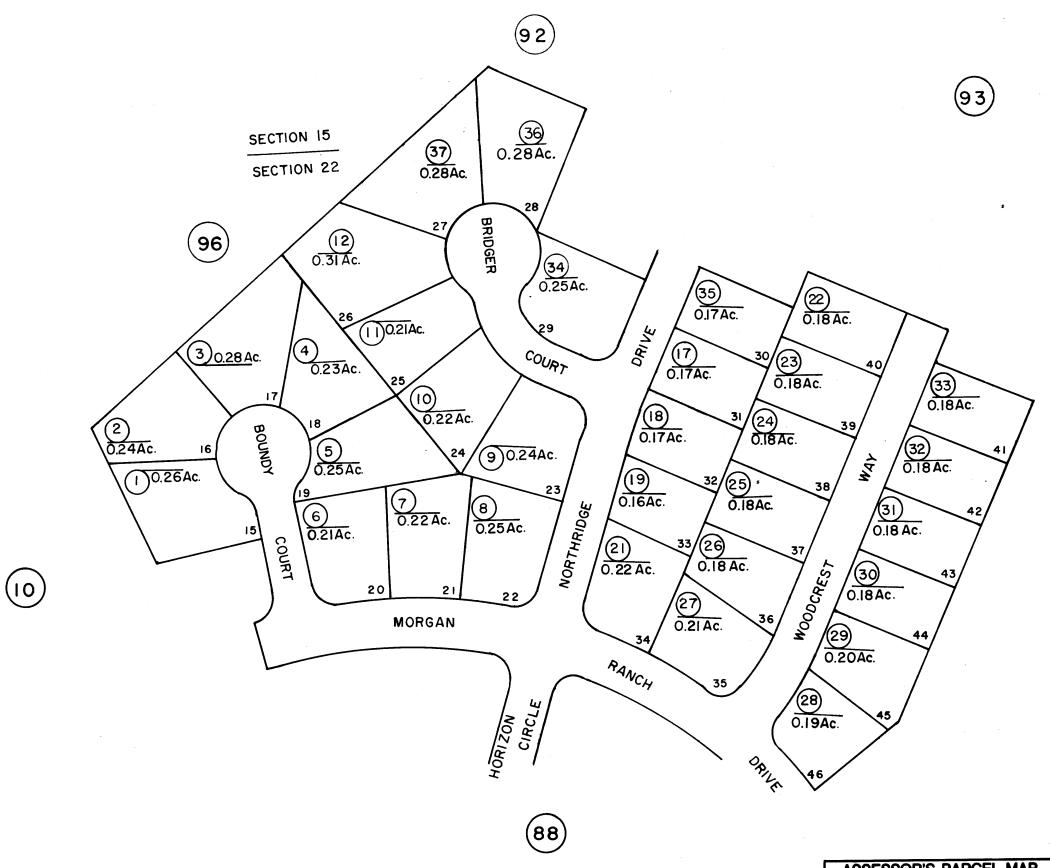
This map was prepared for assessment purposes only. No liability is assumed for the accuracy of data shown. Assessor's parcels may not comply with local lot-split or building ette ordinances.

Assessor's Map Bk. 8 - Pg. 88

County of Nevada, Calif.

100

ZONE 1

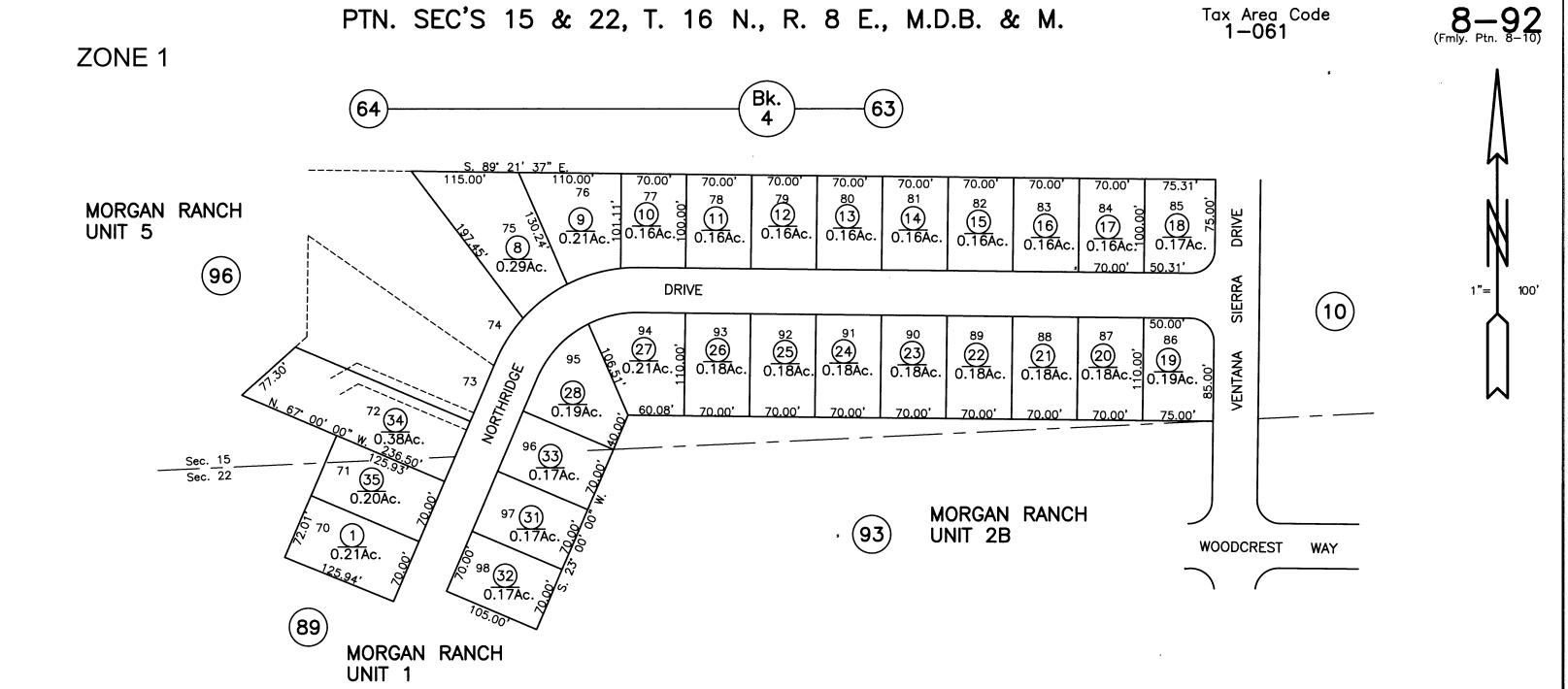


Assessor's Map Bk. 8 - Pg. 89
County of Nevada, Calif.

1988 3-1-89 3-1-90 3-1-3/3

-1-96 -1-97 -1-99 -1-00 7-88 ABE -1-06

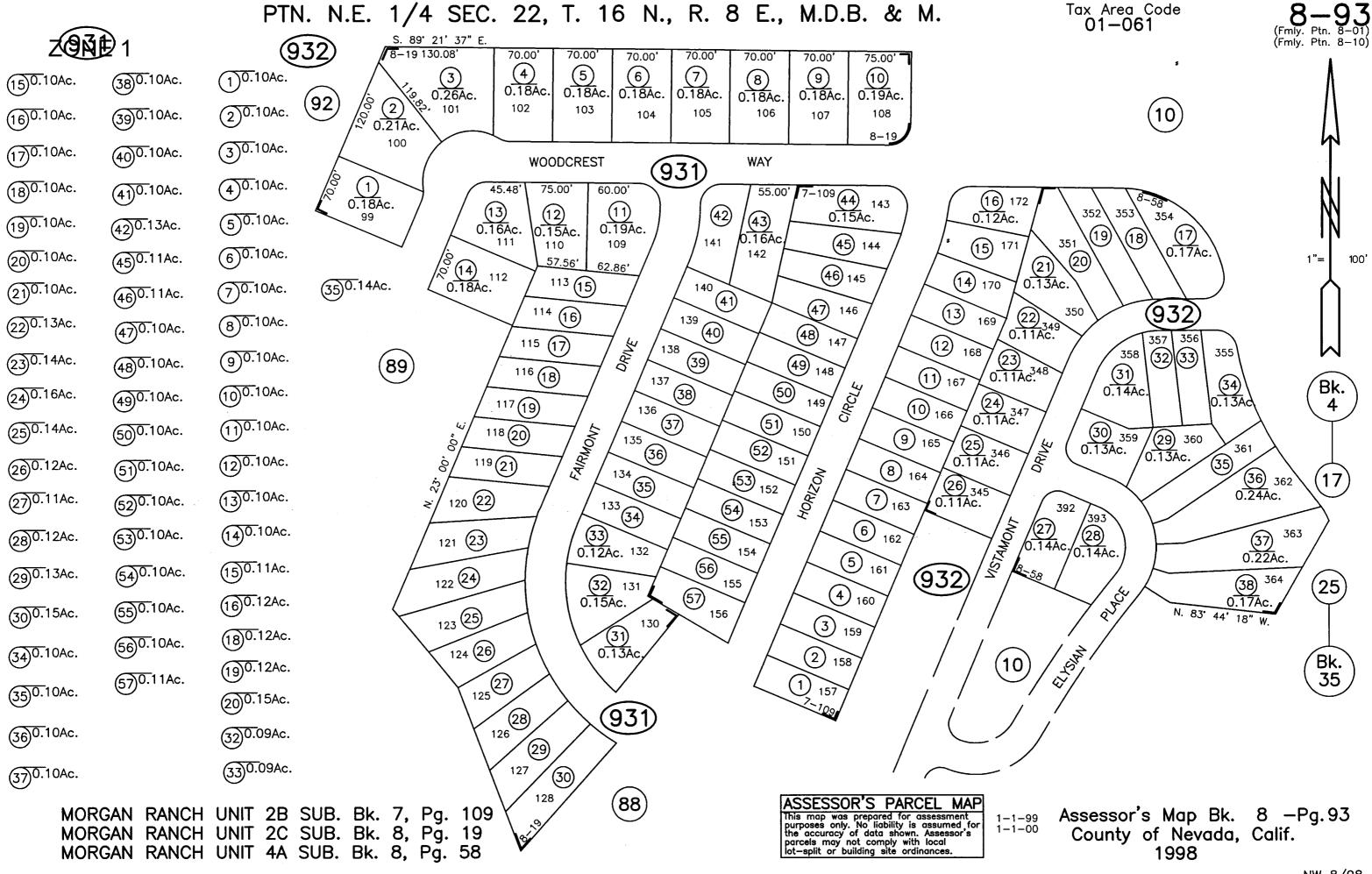
MORGAN RANCH UNIT ONE SUB. Bk. 7 Pg.89

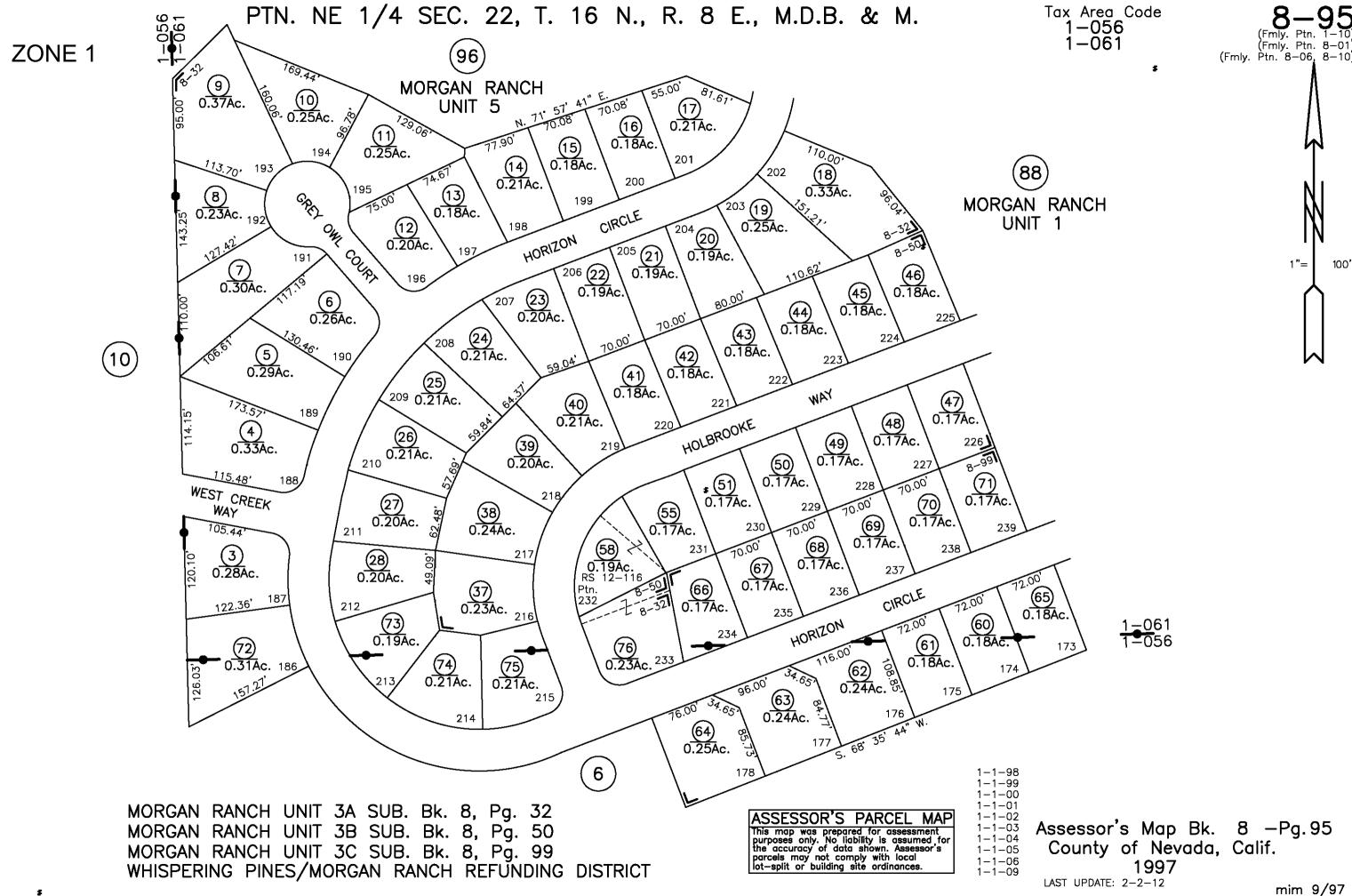


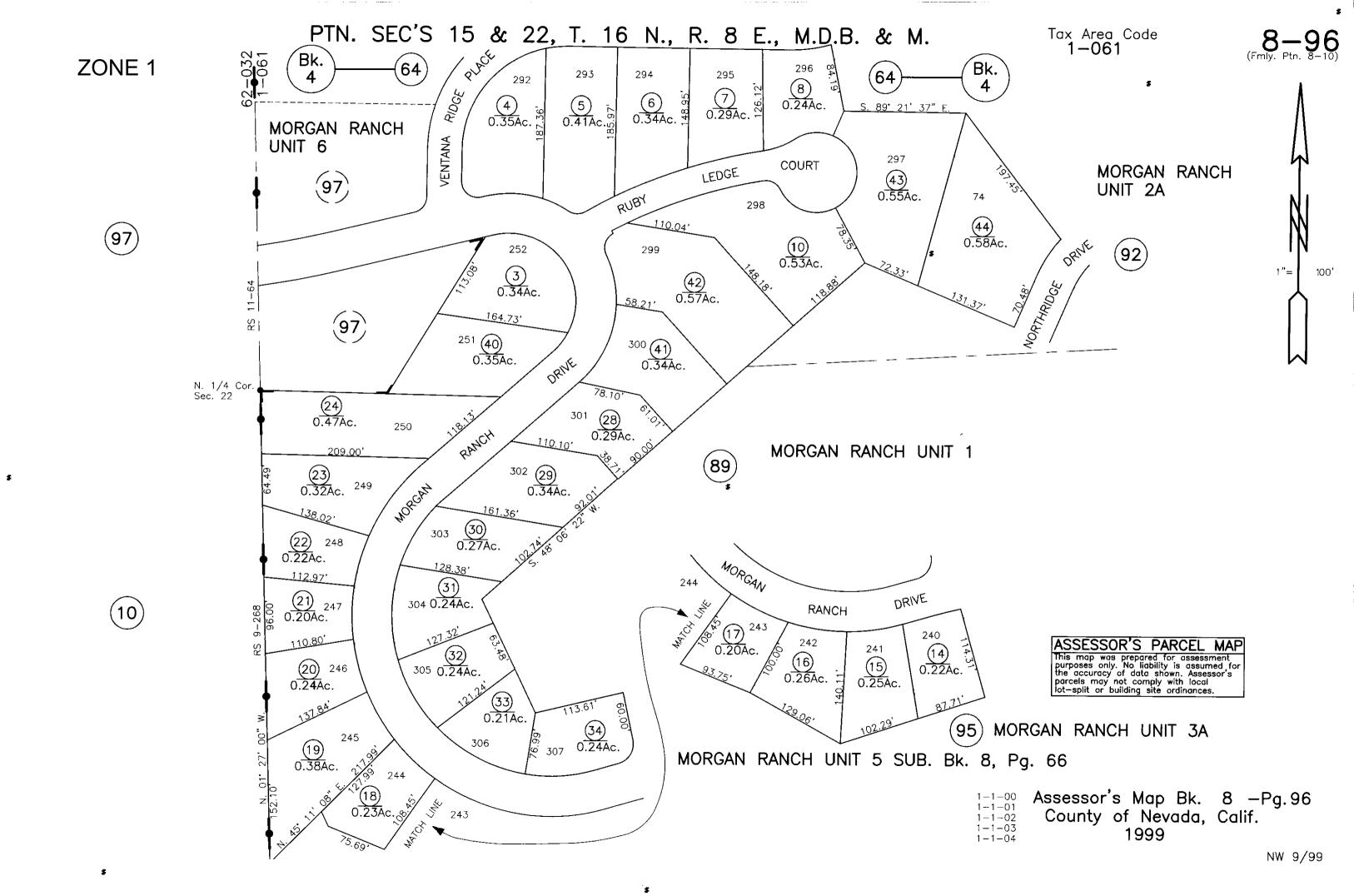
MORGAN RANCH UNIT 2A SUB. Bk. 7, Pg. 100

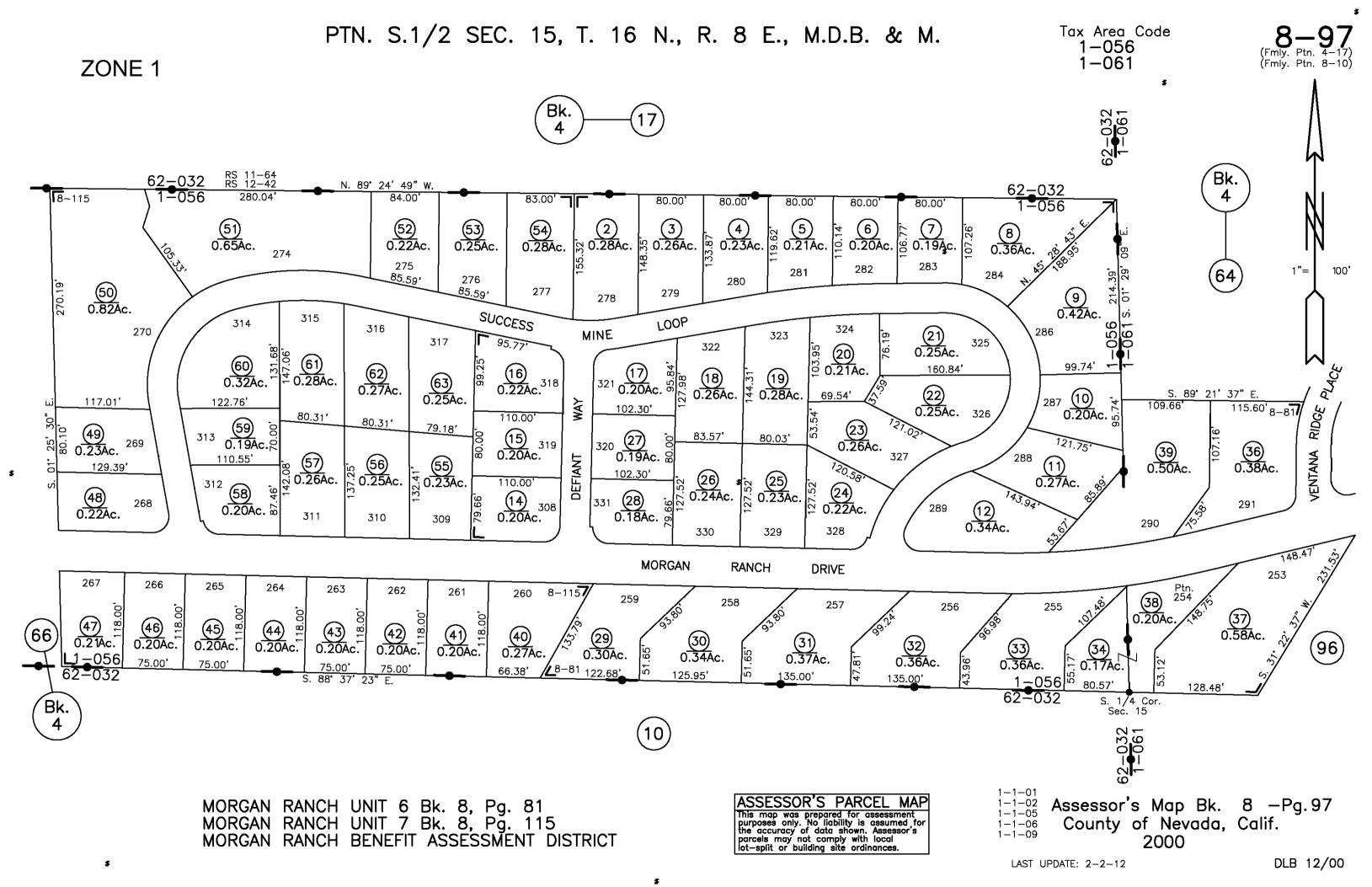
ASSESSOR'S PARCEL MAP
This map was prepared for assessment
purposes only. No liability is assumed for
the accuracy of data shown. Assessor's
parcels may not comply with local
lot—split or building site ordinances.

Assessor's Map Bk. 8 -Pg.92 1-1-00 1-1-01 1-1-02 1-1-03 1-1-06 County of Nevada, Calif. 1999



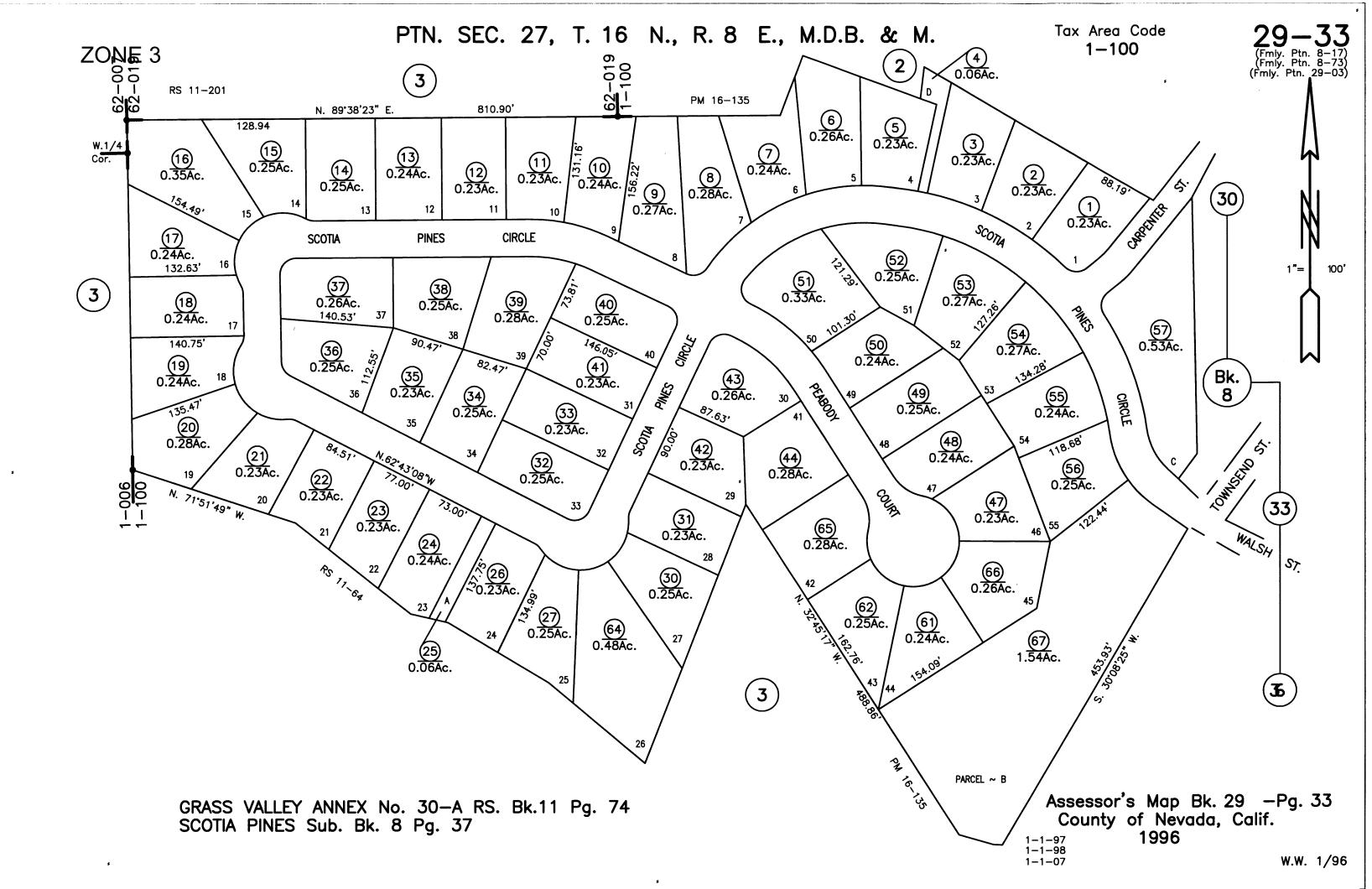


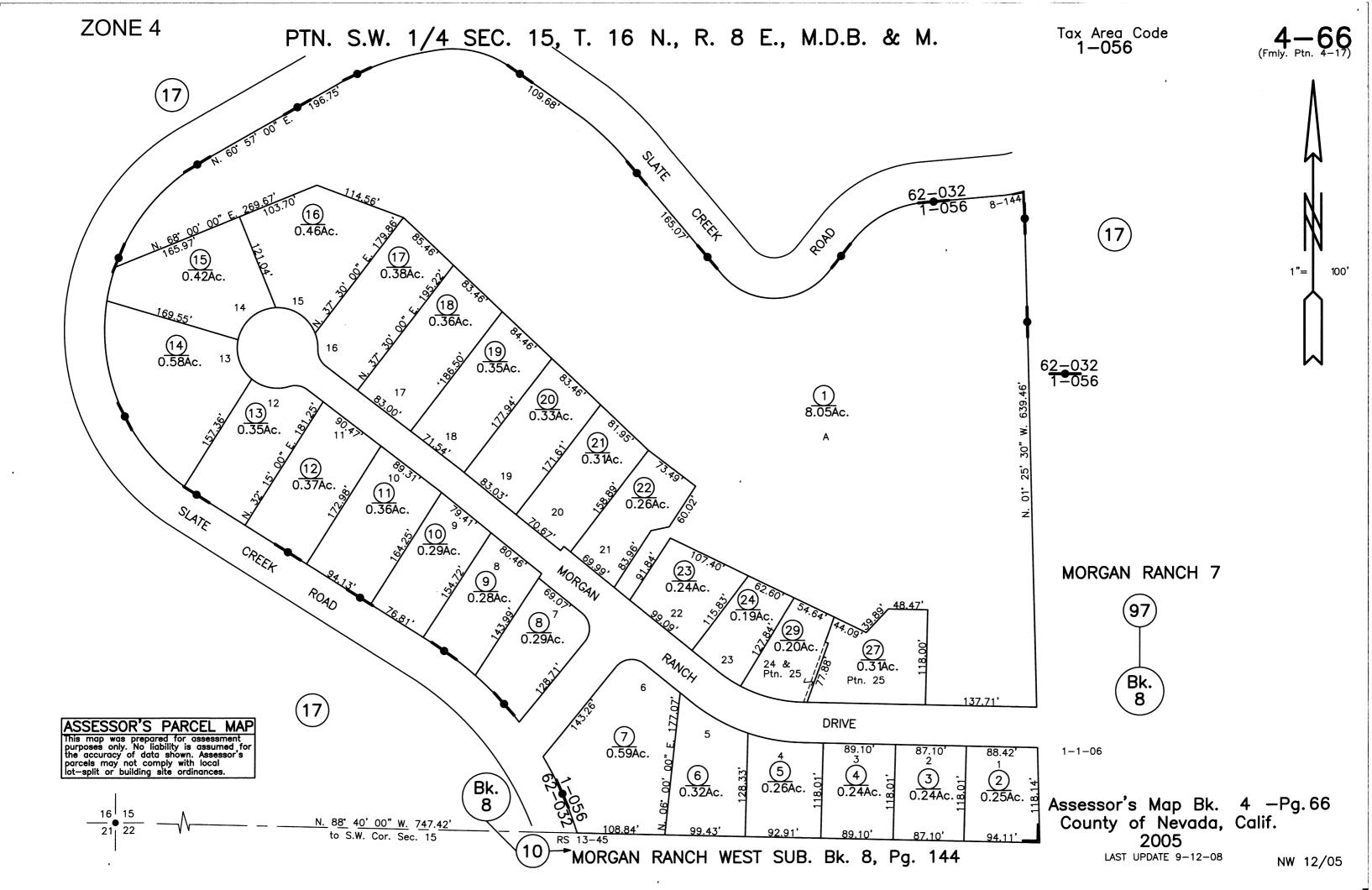




ZONE 2

DLB 11/00



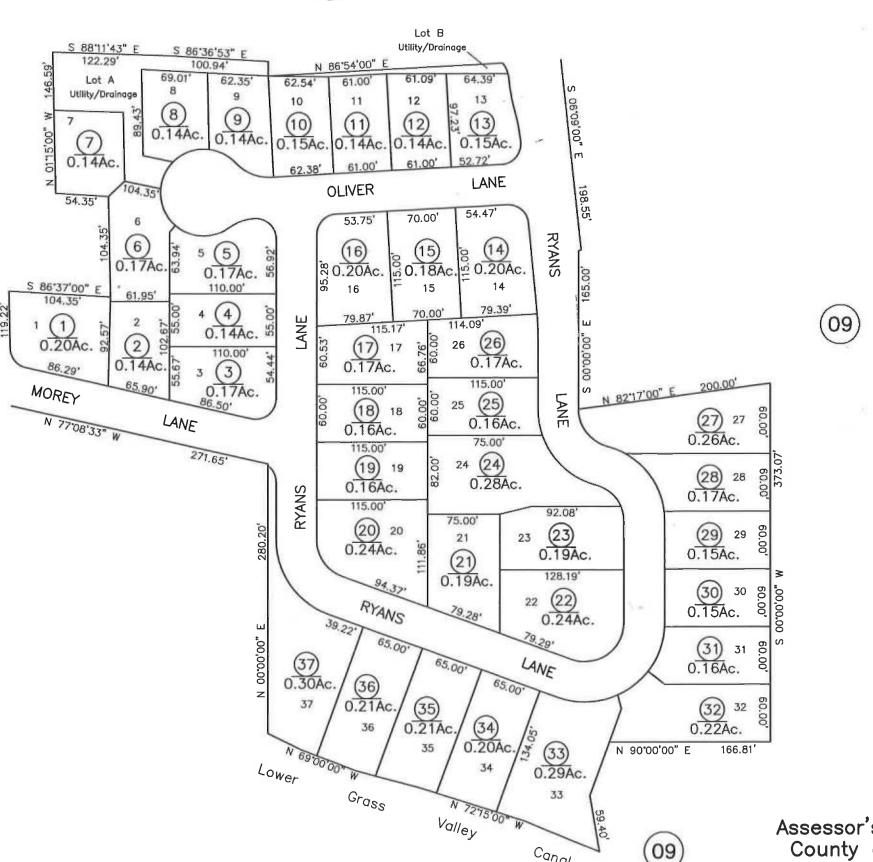


PTN. SE 1/4 SEC. 22, T. 16 N., R. 8 E., M.D.B. & M.

Tax Area Code 1-056

8-98 (Fmly. Ptn. 8-09)





(09)

ASSESSOR'S PARCEL MAP

This map was prepared for assessment purposes only. No liability is assumed for the accuracy of data shown. Assessor's parcels may not comply with local lot—split or building site ordinances.

RIDGE MEADOWS SUB. Bk. 9, Pg. 7

Assessor's Map Bk. 8 -Pg.98 County of Nevada, Calif. 2017

LAST UPDATE: 01-05-17

TM 01/17