

Agenda

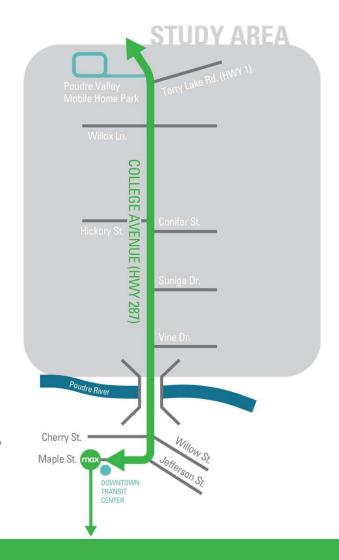
- Overview
 - Purpose
 - Genesis
- Plan development
 - Engagement
 - Vision
- Recommendations
 - Phasing
- Questions/discussion





Project Purpose

- Transit: bring high-frequency bus rapid transit (BRT) to North College Avenue
- Transportation: plan for bicycle and pedestrian infrastructure that is safe and comfortable
- Land Use: encourage transit-oriented development (TOD) and retain affordability





Transit Master Plan (2019)



Why North College Avenue?

Policy Nexus

Transit routes on North College (8 & 81) are fastest growing in Transfort system



- o City Council Priorities & Strategic Plan Objectives
 - Transportation & Mobility 6.3: Invest in equitable access to, and expansion of, sustainable modes of travel with emphasis on growing transit ridership.



o Our Climate Future

Policy Nexus

Unique and changing area of town:

- o 40% area Hispanic v. 11% of greater FC
- o Overall lower income: \$47K/yr. v. \$68/yr.
- o 3 Mobile Home Parks (MHPs) & many social service agencies



- City Council Priorities & Strategic Plan Objectives
 - Neighborhood Livability & Social Health 1.1: Increase housing supply and choice and address inequities in housing to ensure that everyone has healthy, stable housing they can afford.



o Equity, Diversity, and Inclusion





Community Engagement



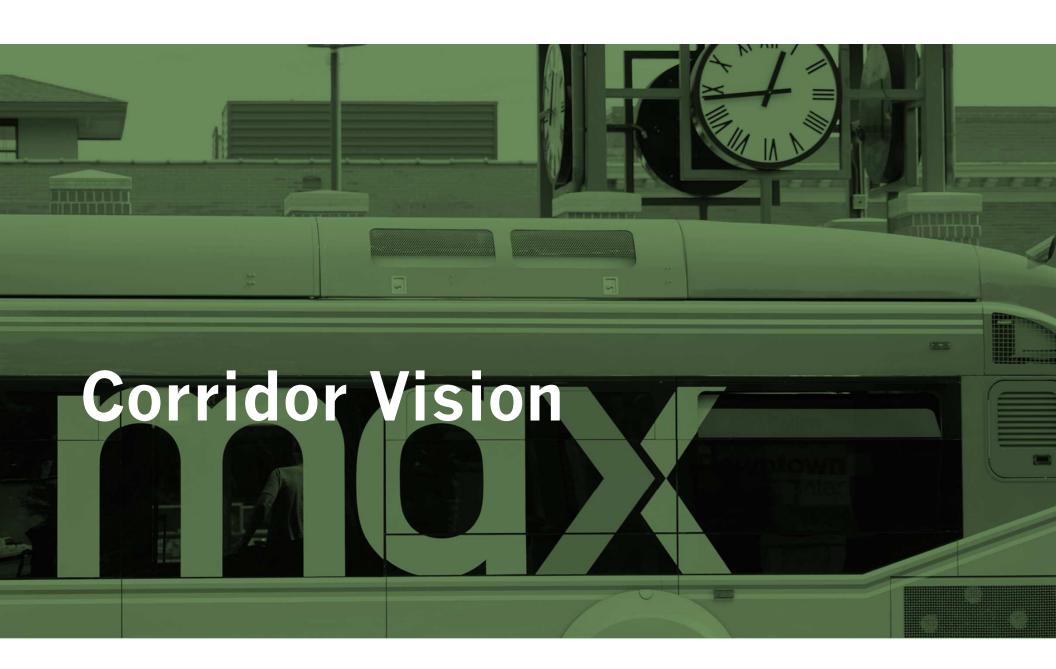













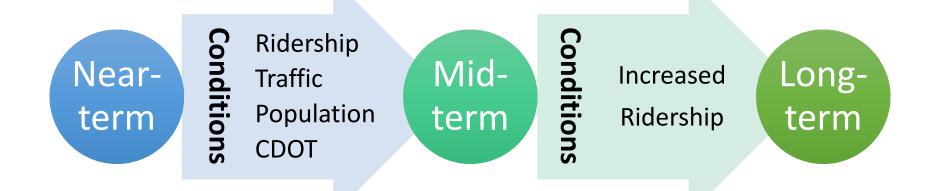
The future vision for the corridor is that it will...

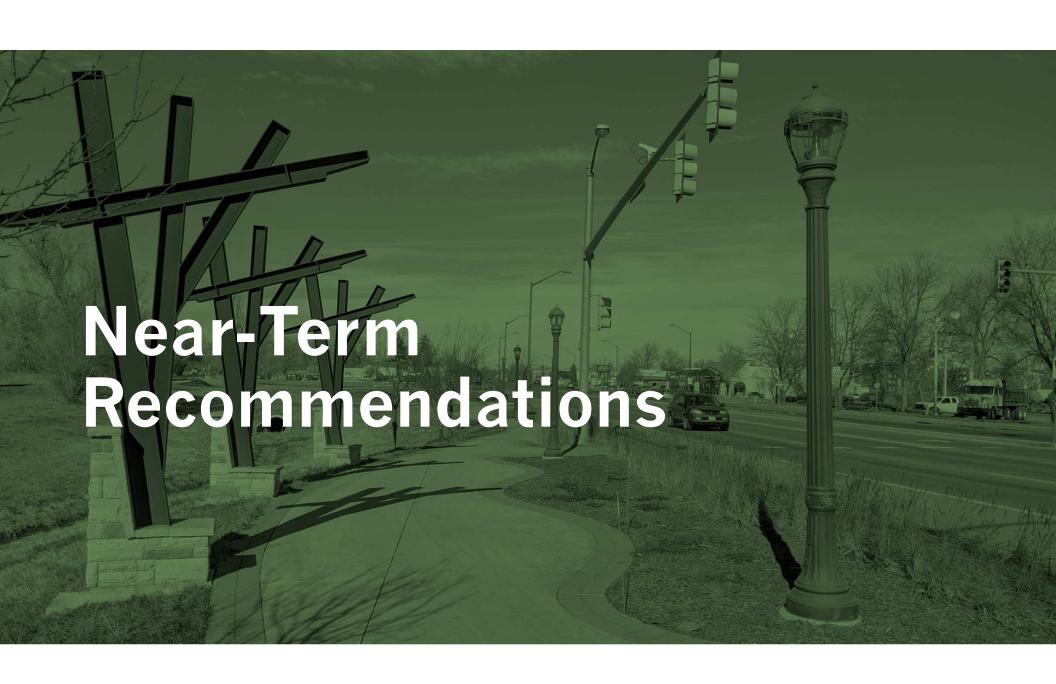




Phased Implementation

- Capital project in last decade (streetscape & medians)
- Mid- & long-term improvements not yet needed
- Does not yet qualify for funding





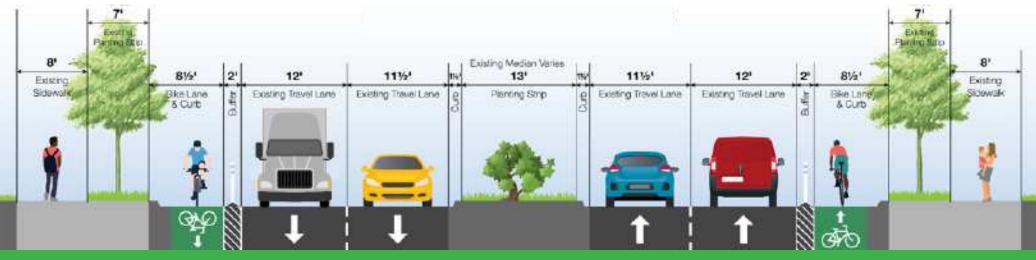
Near-term **Recommendations - Transit**

- North College MAX (in existing travel lanes) – 15-minute frequency
 - Turnaround at Willox roundabout
 - New bus stops at signalized intersections
- Route 8 continue on Blue Spruce 30-minute frequency
 - o Remove route 81
- Innovation Zone micro-transit in areas around North College



Near-term Recommendations – Bike/Ped

- Protected bike lanes on College Avenue
- Parallel low-stress bike network
- Shared-use path on west side of College north of Hibdon Ct.

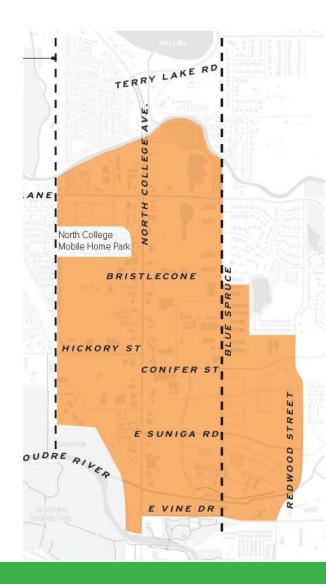


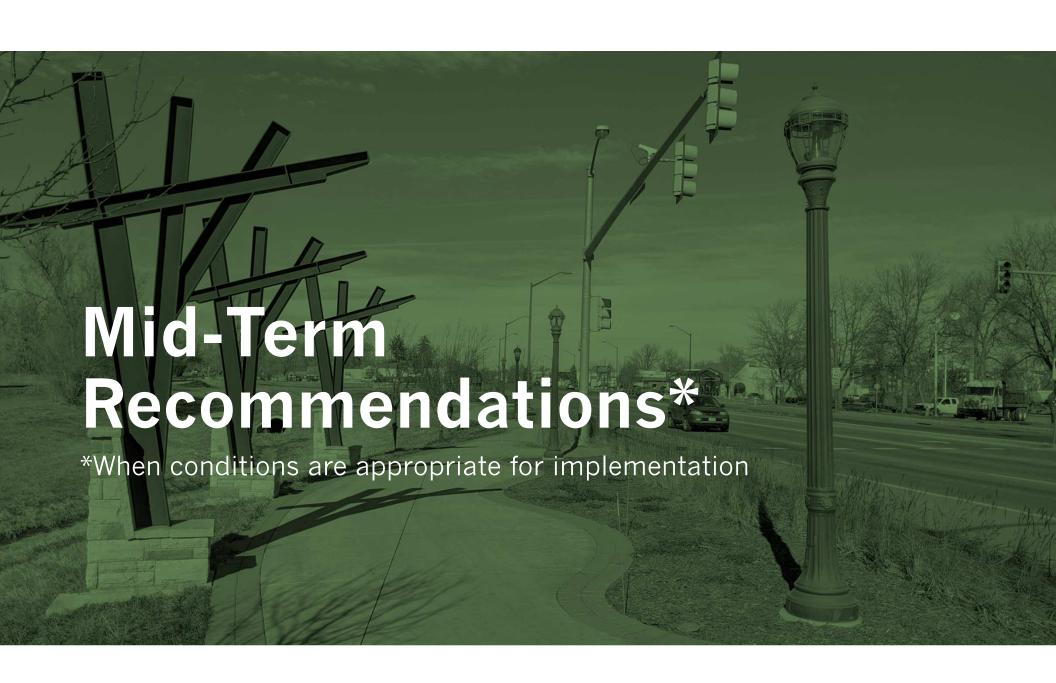
Near-term Recommendations – Land Use

- TOD Overlay Zone
- Re-zone North College MHP
- Affordability strategies

Other:

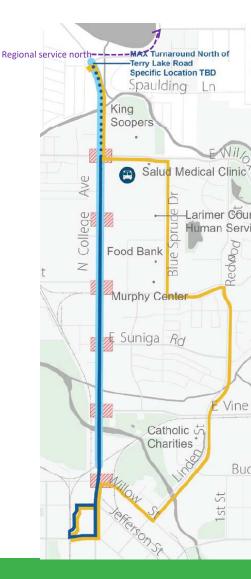
 Amend Master Street Plan o North Mason Street





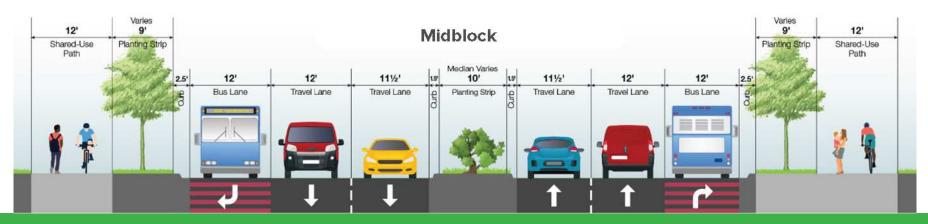
Mid-term **Recommendations - Transit**

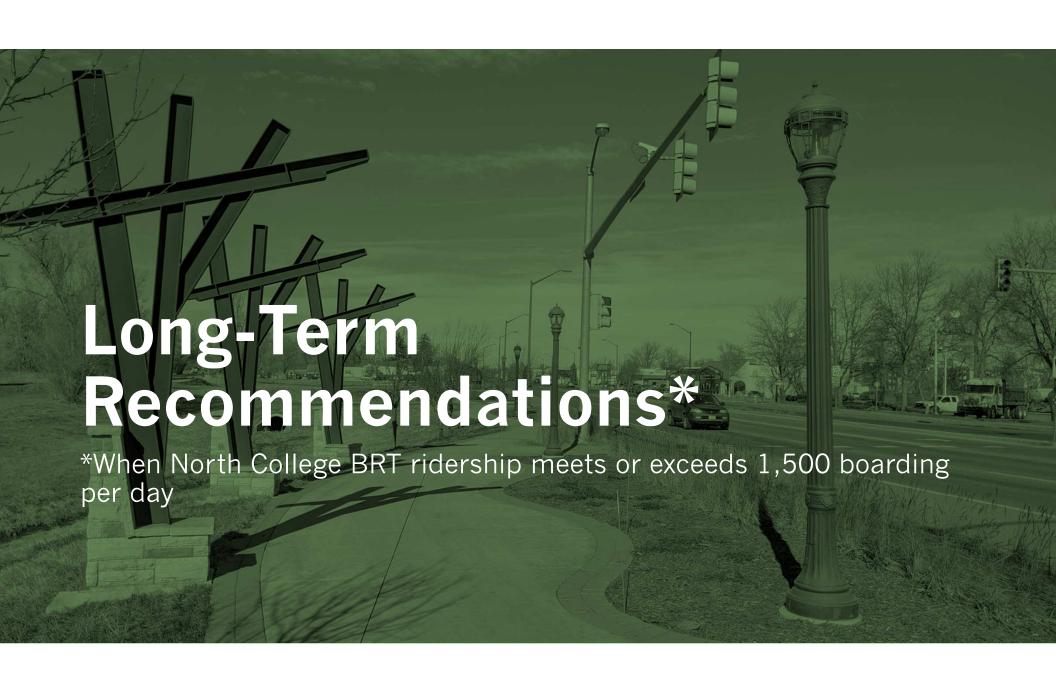
- North College MAX (in BAT lanes) 15-minute frequency
 - o Turnaround at Terry Lake Road
 - New bus stations
- Route 8 on Blue Spruce 15-minute frequency
- Mobility Hub at Willox and/or Terry Lake Road
- Connect to future regional service to Wellington



Mid-term Recommendations - Bike/Ped

- Shared-use path on North College
- Bike/ped improvements with construction of North Mason and Red Cedar





Long-Term Recommendations

- Increase North College MAX frequency to 10 minute
- Interline with Mason Street MAX

Recommended Route 8 Spaulding Ln King Soopers Villox Ln Salud Medical Clinic Larimer County Human Services Food Bank Hickory St Chifer Murphy Cente The Family Center La Familia E Suniga Rd Vine Dr Catholic 5 Charities ' Buckingham St erry St 1st St E Oak St

Recommended Interlined MAX Route

MAX on Mason



