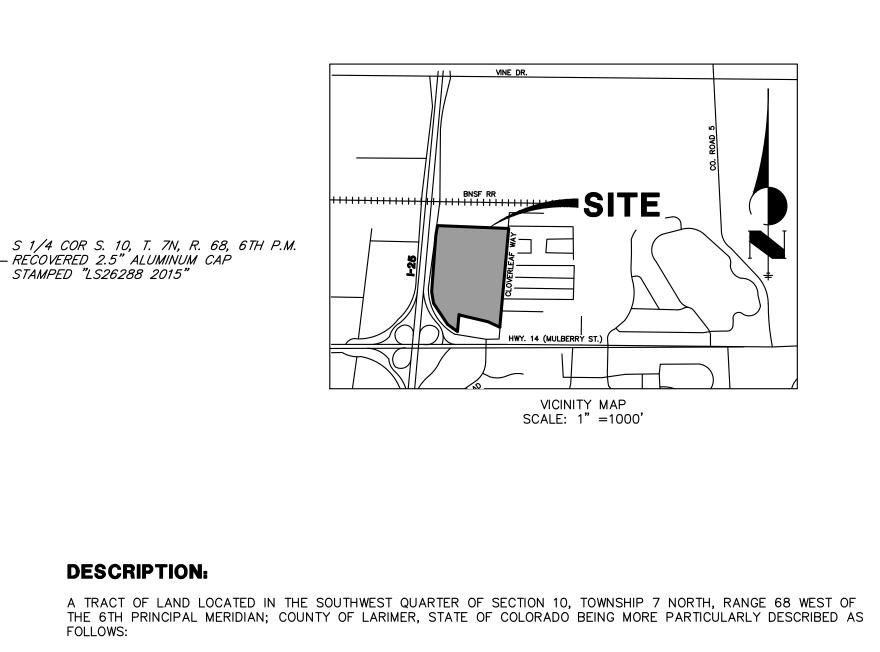


I-25 AND MULBERRY ANNEXATION



BASIS OF BEARINGS: THE WEST LINE OF THE SOUTHWEST QUARTER OF SECTION 10, TOWNSHIP 7 NORTH, RANGE 68 WEST OF THE 6TH PRINCIPAL MERIDIAN BEING MONUMENTED AT THE SOUTHWEST CORNER BY A 3" BRASS CAP STAMPED " LS23503 2007" IN A RANGE BOX, AND AT THE WEST QUARTER CORNER BY A 2"ALUMINUM CAP STAMPED " LS 5028 1998" ASSUMED TO BEAR N00°09'34"W.

COMMENCING AT THE SOUTHWEST CORNER OF SAID SECTION 10, THENCE N70°26'24"E A DISTANCE OF 648.39 FEET TO A POINT ON THE EXISTING CITY OF FORT COLLINS BOUNDARY AS ANNEXED IN ORDINANCE NO. 151 SERIES OF 2017 RECORDED UNDER RECEPTION NO. 20170080964 IN THE RECORDS OF THE LARIMER COUNTY CLERK AND RECORDER, SAID POINT ALSO BEING THE EASTERLY RIGHT-OF-WAY LINE OF INTERSTATE 25, AND THE POINT OF BEGINNING;

THENCE ON SAID EXISTING CITY BOUNDARY LINE, THE FOLLOWING SIX (6) COURSES:

- 1. N58°42'20"W A DISTANCE OF 212.59 FEET;
- 2. N38°22'59"W A DISTANCE OF 442.05 FEET;
- 3. N14"16'20"W A DISTANCE OF 206.20 FEET;
- 4. NO0°13'50"W A DISTANCE OF 37.90 FEET;
- 5. NO0°31'20"W A DISTANCE OF 940.70 FEET;
- 6. N03"19'40"E A DISTANCE OF 245.20 FEET, TO THE SOUTHWESTERLY CORNER OF THAT PROPERTY RECORDED UNDER RECEPTION NO. 20050043464;

THENCE ON THE SOUTHERLY LINE OF SAID PROPERTY, S89'19'40"E A DISTANCE OF 1241.28 FEET, TO A POINT ON THE EXISTING CITY OF FORT COLLINS BOUNDARY AS ANNEXED IN ORDINANCE NO. 103 SERIES OF 2018 RECORDED UNDER RECEPTION NO. 20180054265

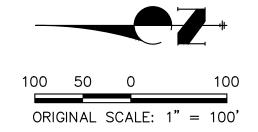
THENCE ON SAID EXISTING CITY BOUNDARY LINE, S00°20'18"W A DISTANCE OF 1727.08 FEET, TO THE NORTHEASTERLY CORNER OF THAT PROPERTY RECORDED UNDER RECEPTION NO. 20120069518:

THENCE ON THE NORTHERLY AND WESTERLY LINES OF SAID PROPERTY, THE FOLLOWING FOUR (4) COURSES:

- 1. N69°41'20"W A DISTANCE OF 224.55 FEET;
- 2. N81°42'20"W A DISTANCE OF 504.90 FEET;
- 3. N58*42'20"W A DISTANCE OF 20.61 FEET;

4. S00"19'40"W A DISTANCE OF 300.00 FEET. TO THE POINT OF BEGINNING.

CONTAINING A CALCULATED AREA OF 2,043,904 SQUARE FEET OR 46.9216 ACRES.



LEGEND

EXISTING CITY BOUNDARY

CONTIGUITY STATEMENT:

• TOTAL PERIMETER OF AREA CONSIDERED FOR ANNEXATION = 6,103.06 FEET. • ONE-SIXTH OF TOTAL PERIMETER OF AREA = 1,017.18 FEET.

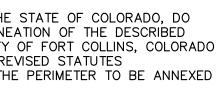
• PERIMETER OF THE AREA CONTIGUOUS WITH EXISTING CITY LIMITS = 3,811.72 FEET. THE TOTAL CONTIGUOUS PERIMETER IS 62.46%, WHICH EXCEEDS THE ONE-SIXTH (1/6) AREA REQUIRED.

> I-25 & MULBERRY 39789.00 8-2-2022 REV. 5-5-2023 SHEET 1 OF 1



I·**R** ENGINEERING A Westrian Company

Centennial 303-740-9393 • Colorado Springs 719-593-2593 Fort Collins 970–491–9888 • www.jrengineering.com





アージ <u>ا ا</u> NA

MULBERRY TATE HWY

Sы