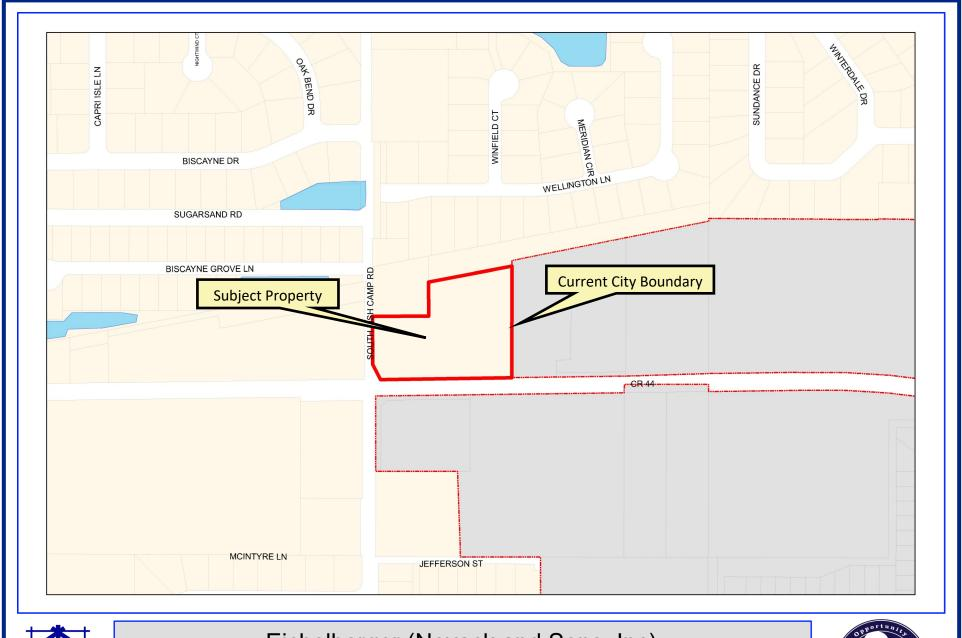




Eichelberger (Novack and Sons, Inc)
Aerial Location

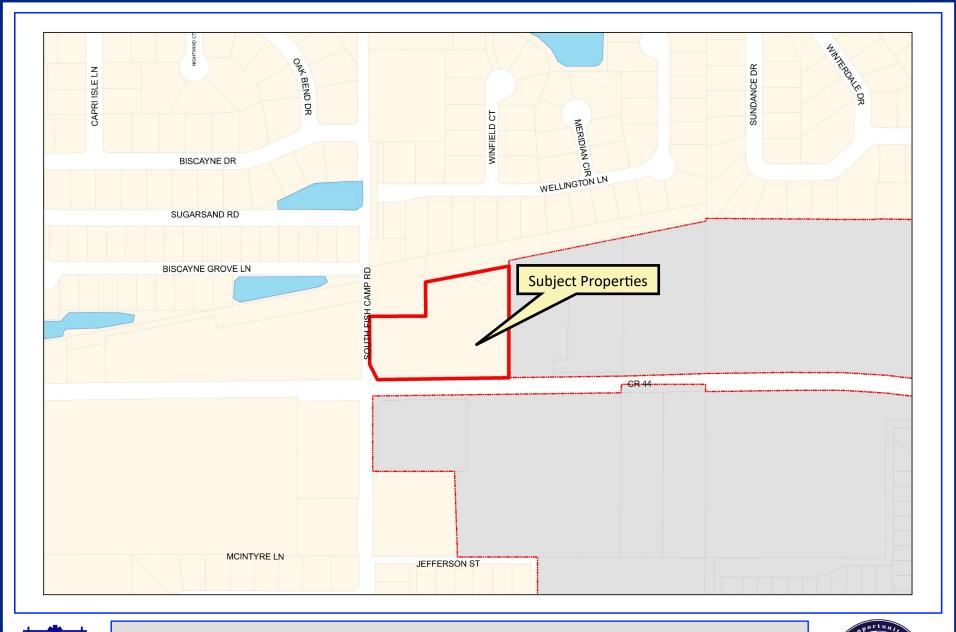






Eichelberger (Novack and Sons, Inc)
Location

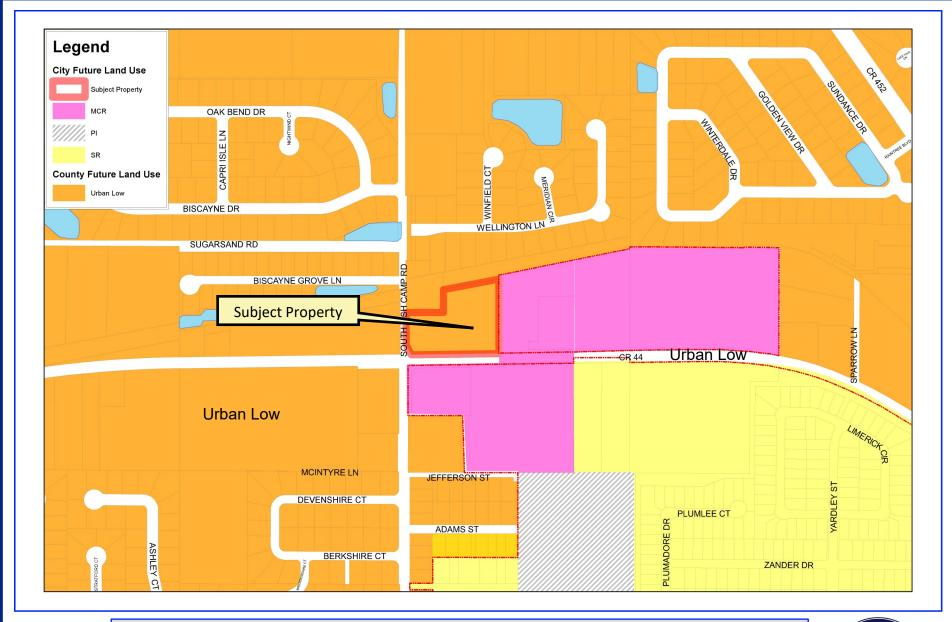






Eichelberger (Novack and Sons, Inc)
Underlying Platted Lots

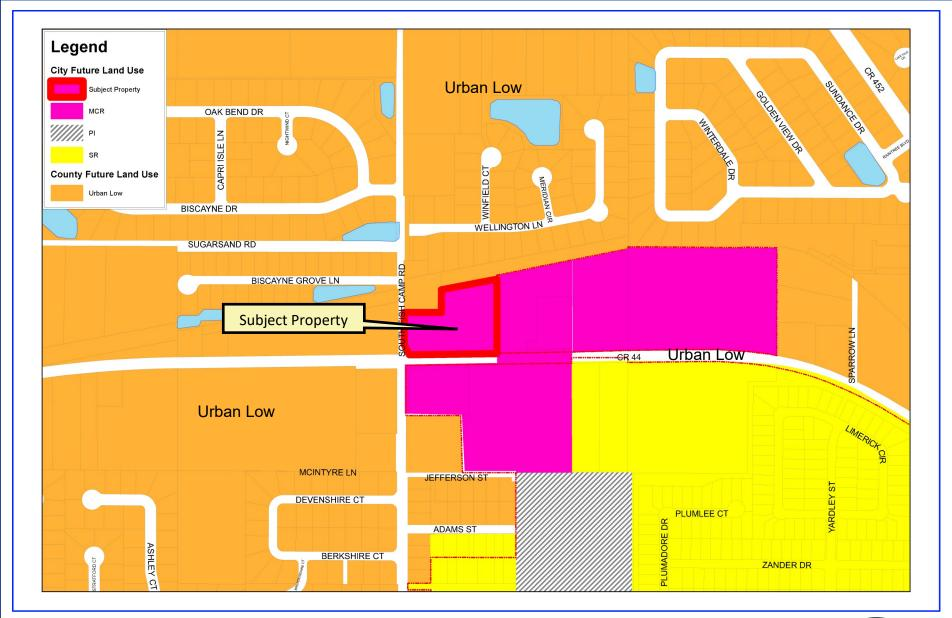






Eichelberger (Novack and Sons, Inc)
Future Land Use (Current)

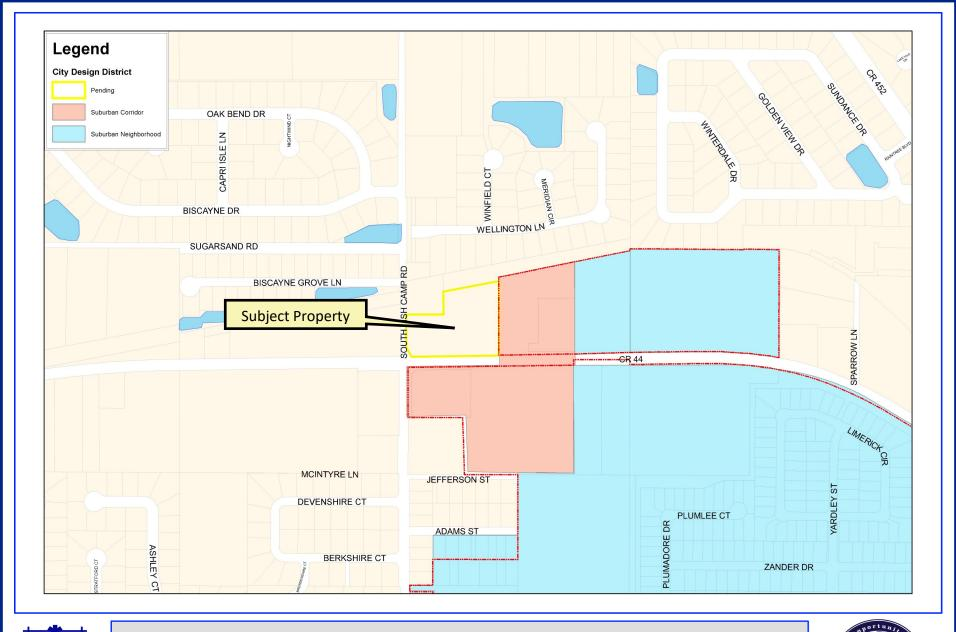






Eichelberger (Novack and Sons, Inc)
Future Land Use (Proposed)



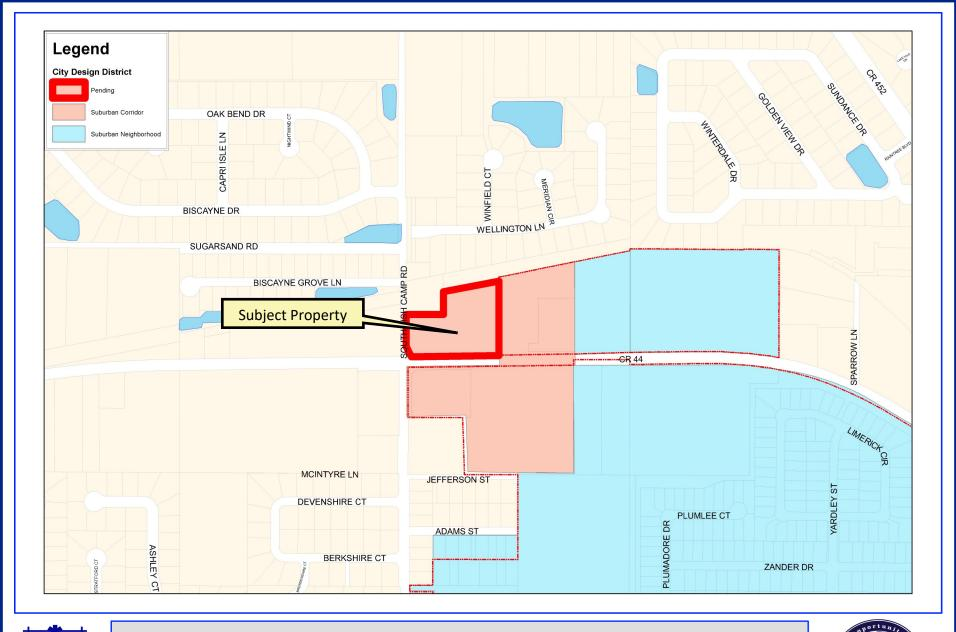




Eichelberger (Novack and Sons, Inc)

Design District (Before)



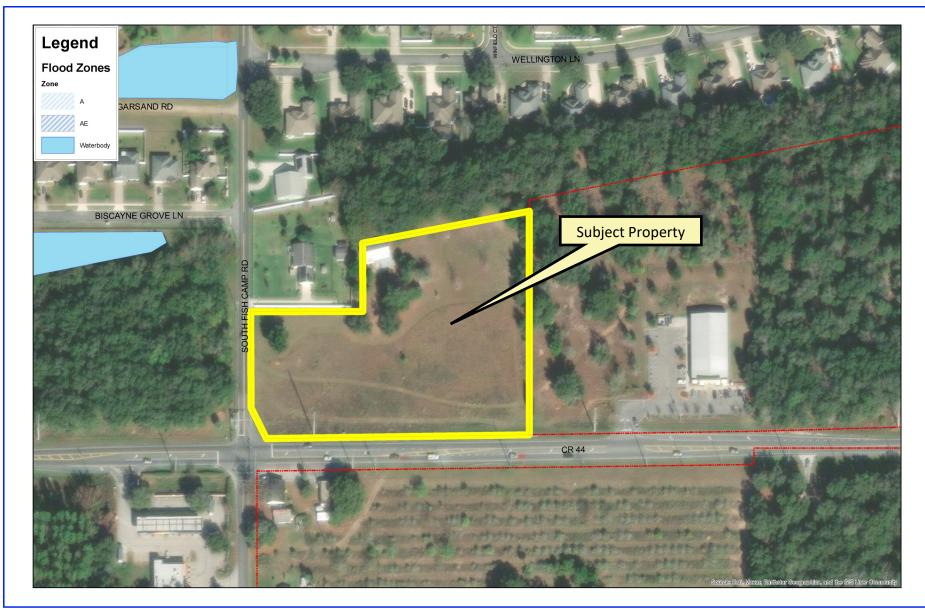




Eichelberger (Novack and Sons, Inc)

Design District (After)







Eichelberger (Novack and Sons, Inc)
Wetland / Flood Zone Map

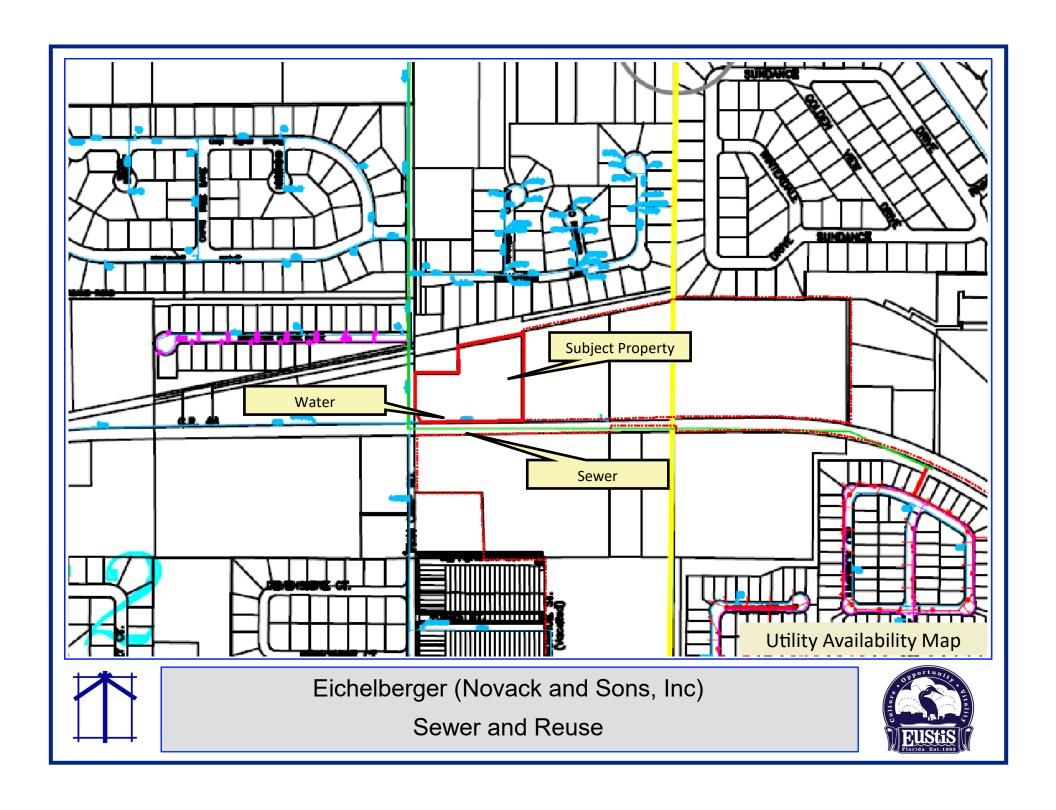


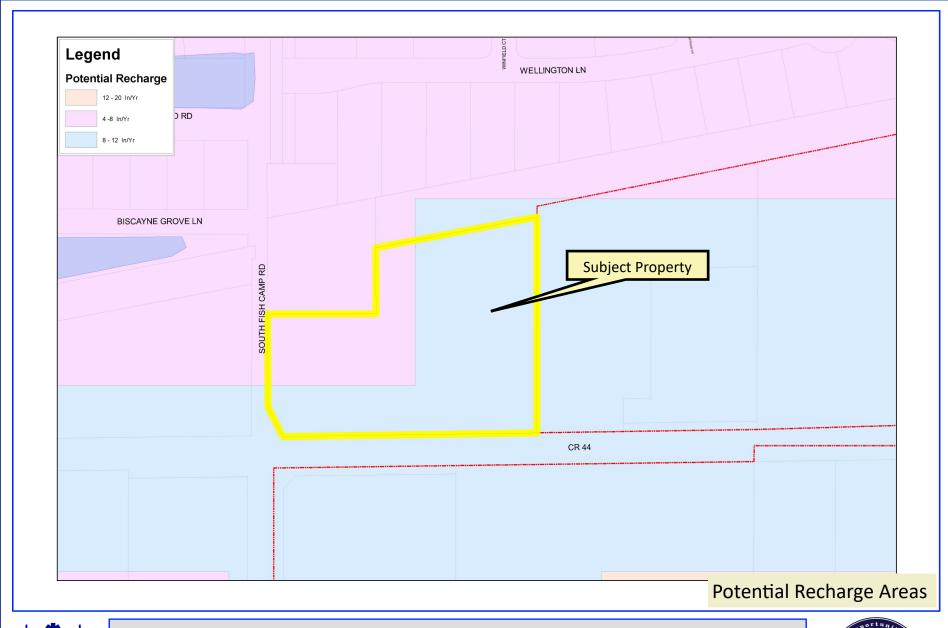




Eichelberger (Novack and Sons, Inc)
Wetland / Flood Zone Map



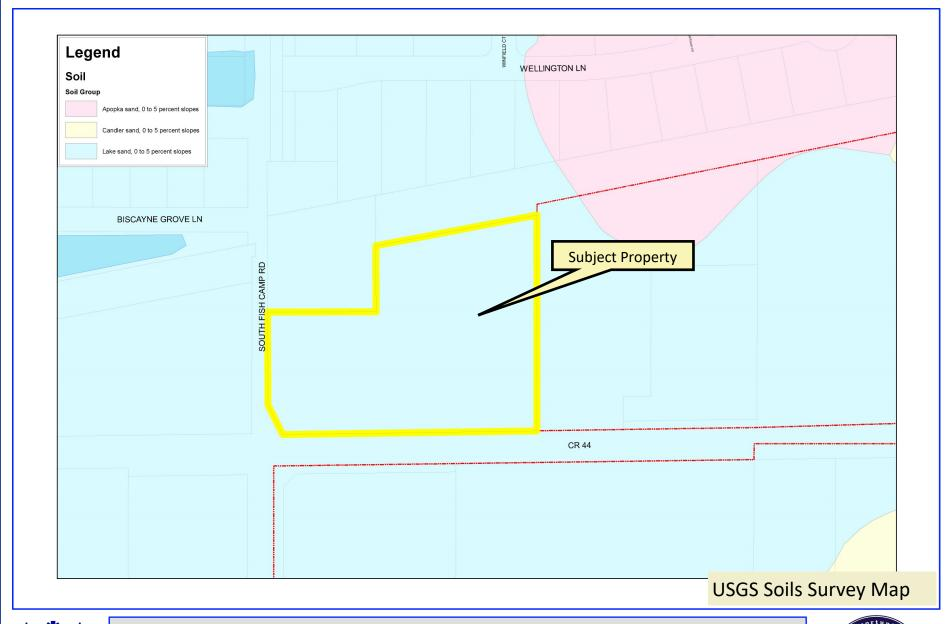






Eichelberger (Novack and Sons, Inc)
Potential Recharge







Eichelberger (Novack and Sons, Inc)
USGS Soils Survey Map







Eichelberger (Novack and Sons, Inc) Municipal Boundaries

