# Prepared for the Effingham County DRI #4234 Old Augusta Industrial Park August 19, 2024



Prepared by: Coastal Regional Commission 1181 Coastal Dr. SW Darien, GA

# **Table of Contents**

1. APPLICATION INFORMATION	1
1.1 Jurisdiction and Local Government Information	1
1.2 Applicant	1
2. PROJECT DESCRIPTION	1
2.1 Summary	1
3. PARCEL DATA	1
3.1 Size of Property	1
3.2 General Location	1
4. LAND USE INFORMATION	2
4.1 Site Map	2
4.2 Built Features	2
4.3 Future Development Map Designation (Character Area)	2
4.4 Zoning District	2
5. CONSISTENCY AND COMPATIBILITY ANALYSIS	2
5.1 Consistency with the Comprehensive PlanPlan	2
6. CONSISTENCY WITH REGIONAL PLAN OF COASTAL GEORGIA	2
6.1 Summary	2
6.2 Regional Land Use Map	3
6.3 Area Requiring Special Attention (ARSA)	4
6.4 Green Infrastructure	4
6.5 Wetlands	5
6.6 Coastal Stormwater Supplement	5
7. COMPREHENSIVE ECONOMIC DEVELOPMENT STRATEGY (CEDS)	5
7.1 Summary	5
7.2 Population and Employment Trends	6
7.3 Economic Impact	6
8. CRC RESOURCES	6
8.1 Georgia Coastal Regional Design Character Guidelines	6
8.2 Regional Commission Recommendations	7
8.3 Public Comment	7

## 1.0 Applicant Information

#### 1.1 Jurisdiction and Local Government Information

Effingham County, Georgia

Chelsie Fernald

cfernald@effinghamcounty.org

912-754-2128 ext. 450

#### 1.2 Applicant

North Point Industrial, LLC

wblalock@northpoint-re.com

912-443-1577 Wrenn B

#### 2.0 Project Description

#### 2.1 Summary

DRI #4234 is a proposed development known as Old Augusta Industrial Park near Old Augusta Parkway, 32 D 16' 21" N 81 D 11' 16" W in Effingham, GA. The development entails approximately 686,500 SF Warehouse Development with associated infrastructure improvements along Old Augusta Parkway. Parcels involved in this development include 04760004A00.

#### 3.0 Parcel Data

#### 3.1 Size of Property

The property is approximately 114.79 acres.

#### 3.2 General Location

The property is located off Old Augusta RD near the Savannah River.

#### 4.0 Land Use Information

#### 4.1 Site Map

The proposed site plan for the property is attached.

#### 4.2 Built Features

The property is developed; however, no developments are present in aerial. Some foliage has been removed, and an unpaved road runs through the parcel.

#### 4.3 Future Development Map Designation (Character Area)

The Character Area Map indicates the project site is designated for Industrial use.

#### 4.4 Zoning District

The existing zoning for the development area is R-1, Single Family Residential. The site will be re-zoned to industrial.

#### 5.0 Consistency and Compatibility Analysis

#### 5.1 Consistency with the Comprehensive Plan

Effingham County's Comprehensive Plan was updated in 2019 and is set to be updated again in late 2024. The Effingham County Character Area Map designates the parcel for industrial use. Therefore, the proposed rezoning and development is generally consistent with the adopted local Comprehensive Plan.

# 6.0 Consistency with the Regional Plan of Coastal Georgia

#### 6.1 Summary

Since 1964, the Coastal Regional Commission of Georgia (CRC) has been dedicated to serving the ten counties and thirty-five cities of Coastal Georgia. The CRC region encompasses Georgia's eastern shore, stretching almost 100 miles from the northern tip of Savannah to the southern city of St. Marys. The region is home to historic towns, industries, military installations, major ports, including the fourth busiest and fastest-growing container terminal in the U.S., and a thriving tourism trade, each driving some of the region's economic engine. Equally important, one finds abundant wildlife, beautiful beaches, and over 2300 miles of tributaries and salt marshes.

In 2022, the CRC Council adopted the updated <u>Coastal Georgia Regional Plan</u> to satisfy planning requirements for regional commissions established under the Georgia Planning Act and the Department of Community Affairs' Regional Planning Requirements. The plan aims to secure a successful future for the region's communities and achieve a shared vision through comprehensive planning and collaborative implementation.

The CRC recommends that the applicant and local government review the Coastal Georgia Regional Plan to ensure that the proposed development is consistent with the Implementation Program in relation to:

- Water and Wastewater
- Stormwater
- Transportation
- Cultural and Historic Resources
- Natural Resources
- Regional Growth Management
- Economic Development
- Tourism
- Quality of Life
- Coastal Vulnerability and
- Governance

#### 6.2 Regional Land Use Map

The Regional Land Use Map analyzes current development patterns in terms of urbanization. Three categories represent these patterns: *conservation, rural, developing, and developed.* 

Conservation areas are to be preserved to protect important regional resources or environmentally sensitive areas of the region.

*Rural* areas are not expected to urbanize or require urban services in the next 20 years. These areas are characterized by sparsely developed non-urban areas where the land is primarily used for farming, forestry, very low-density residential, or open space uses.

Developing areas are expected to urbanize and require provision of new urban services in the next 20 years. These services will include water and sewer service at a minimum.

Developed areas currently exhibit urban-type development patterns and have access to urban services. These areas typically include higher-density residential areas and industrial and commercial developments.

According to the Regional Land Use Map, DRI #4234 is located in a developed area. Therefore, the proposed rezoning and development of the project are consistent with this Map.

#### 6.3 Area Requiring Special Attention (ARSA)

The Areas Requiring Special Attention Map was developed by considering the Regional Land Use Map and incorporating local comprehensive plans and the regionally important resources map to evaluate land use trends within the region and identify areas requiring special attention. These areas include:

- Threatened Regionally Important Resources: Areas where crucial natural or cultural resources are likely to be impacted by development.
- Rapid Development: Areas where rapid development or change of land uses are likely to occur, especially where the rate of development has and/or may outpace the availability of community facilities and services, including transportation.
- Redevelopment: Areas in need of redevelopment and/or significant improvements to aesthetics or attractiveness.

The Areas Requiring Special Attention Defining Narrative includes lists of

- Recommended Development Patterns
- Types of Land Uses, and
- Implementation Measures

According to the ARSA Map, the location of DRI #4234 is partially in an *Area of Significant Natural Resources*. These areas are where Regionally Important Resources (green infrastructure, groundwater recharge areas, wetlands, priority forests, floodplains, and conservation areas) are likely to be threatened by development

#### 6.4 Green Infrastructure

As part of the Conservation area in the Coastal Land Use Map, areas of Green Infrastructure include, but are not limited to, wetlands, flood plains, streams, endangered species and critical habitat and prime agricultural lands, federal or state listed species. These areas include essential buffers along streams and wetlands, and water bodies that require riparian buffers. Identifying and preserving coastal Georgia's Green Infrastructure network will support biodiversity and functional ecosystems, protect native plant and animal species, lessen the disruption to natural landscapes, limit invasive species, which in turn will enhance and support water quality, provide for quality growth land use planning, support the implementation of stormwater management plans and regulations, encourage the creation of transportation corridors and connections, foster ecotourism, tourism and outdoor recreation, enhance the business climate, and ensure a high quality of life for coastal residents.

According to the Green Infrastructure Map, DRI #4234 is in both a core and corridor area.

#### 6.5 Wetlands

The applicant indicated that wetlands are not present in the development area. According to regional maps, wetlands and floodplains are within the parcel and may be impacted. Wetlands have been identified on a portion of the site. They have been verified through a survey and wetlands are shown on the concept plan.

#### 6.6 Coastal Stormwater Supplement

Approximately 50% of the project site is expected to be impervious surface once the development is completed. Detention ponds and buffer areas provided as required by local, state and federal regulations are proposed for the project.

## 7.0 Comprehensive Economic Development Strategy (CEDS)

#### 7.1 Summary

The Coastal Regional Commission serves as the Economic Development District (EDD) for the region's six coastal counties and four inland counties as designated by the U.S. Department of Commerce, Economic Development Administration (EDA).

In accordance with EDA, a <u>Comprehensive Economic Development Strategy (CEDS)</u> is updated and submitted every five years. This important document sets the regional economic development planning process for 2017–2022. The CEDS brings together public and private sectors to create an economic road map to strengthen Coastal Georgia's regional economy.

The CEDS documents provide an analysis of the region's economy, which was used as the guide for establishing regional goals and objectives, developing and implementing a plan of action, and identifying investment priorities and funding sources. Implementing this strategy makes the region eligible for economic development assistance investment from EDA. This investment can help fund local infrastructure projects, technology-led economic development projects, and strategies to respond to sudden and severe economic situations.

#### 7.2 Population and Employment Trends

County	2000	2010	2020	2030
Effingham	37,535	54,478	71,685	79,935

Source: U.S. Census; Georgia Coast 2030: Population Projections for the 10-County Region

The county's population is expected to grow from its 2000 level of 37,535 to 79,935 by 2030, according to the US Census Bureau. The Coastal Region's population in 2030 is projected to be 962,956, which is an increase from the 2000 level of 558,350.

The Coastal Georgia region supported 312,400 jobs in 2000 and is expected to support 435,050 jobs in 2030. The Effingham County unemployment rate was 2.2% In 2022.

#### 7.3 Economic Impact

The estimated value of the project at build-out is \$89,148,000. The estimated annual local tax revenues likely to be generated by the proposed development is \$660,370. The applicant indicates that the regional workforce is sufficient to fill the proposed project's demand and will not displace any existing land uses.

#### 8.0 CRC Resources

#### 8.1 Georgia Coastal Regional Character Design Guidelines

The Georgia Coastal Regional Character Design Guidelines applies primarily to design elements and improvements that influence the public realm. Generally, focus on those influences that impact viewshed, identity, microclimate, sustainability, and, in limited cases, public safety. It should be understood that these guidelines are recommendations only, not development standards, legal ordinances, or conditions that constitute approval or disapproval. They are a suggested framework to meet the State of Georgia's regional planning goals and implied procedures to implement portions of the Coastal Georgia Regional Plan.

The guidelines' primary constituents are the articulation of mass, form, materials, theme, and design methodologies. The public realm is best represented as those areas associated with public rights-of-way and public space. Highways, streets, roads, corridors, trails, thoroughfares, greenways, blueways, and parks are the viewpoint. All areas adjacent to these elements are the viewshed: development parcels, road shoulders, and the edges of private and public lands. In its simplest form, the guideline elements addressed from the viewpoint of the viewshed are as follows:

- Utilizing Vegetation and Landscape
- Signage
- Pavement Surfaces
- Lighting
- Enclosures, Walls, and Fences
- Accessory Structures

<sup>1</sup>U.S. Census Bureau. (2022). Selected Economic Characteristics. *American Community Survey, ACS*1-Year Estimates Data Profiles, Table DP03.

https://data.census.gov/table/ACSDP1Y2022.DP03?t=Employment&g=050XX00US13103.

According to The Coastal Character Design Guidelines, the proposed development is in the *Tidewater Hearth* Character Region and may utilize the Character Key for *Industrial Areas*.

#### 8.2 Regional Commission Recommendations

The following comments from the CRC are recommendations. The CRC is not the approving body for new developments in Effingham County, that authority rests with locally elected representatives. The CRC provides public notice, an opportunity for public comment, and recommendations based on existing comprehensive plans and best planning practices.

The CRC has reviewed the materials provided and concludes that the proposed development is generally consistent with the adopted local comprehensive plan and is located in an area that is likely to be developed according to the adopted Regional Comprehensive Plan. However, special consideration should be given to wetlands when planning any development on this site, as a significant portion of the proposed development site consists of wetlands and other environmentally sensitive areas. Additionally, CRC maps indicate that riverine features may course through the site, further emphasizing the environmental sensitivity of the development site. This site is also adjacent to major wetland areas near the Savannah River which underscores the importance of implementing sustainable development practices that will minimize any adverse impacts to water quality and preserve the natural habitat as much as is reasonable if development is permitted.

#### 8.3 Public Comment

Public comment was received by 08/09/2024. No public comments were submitted.

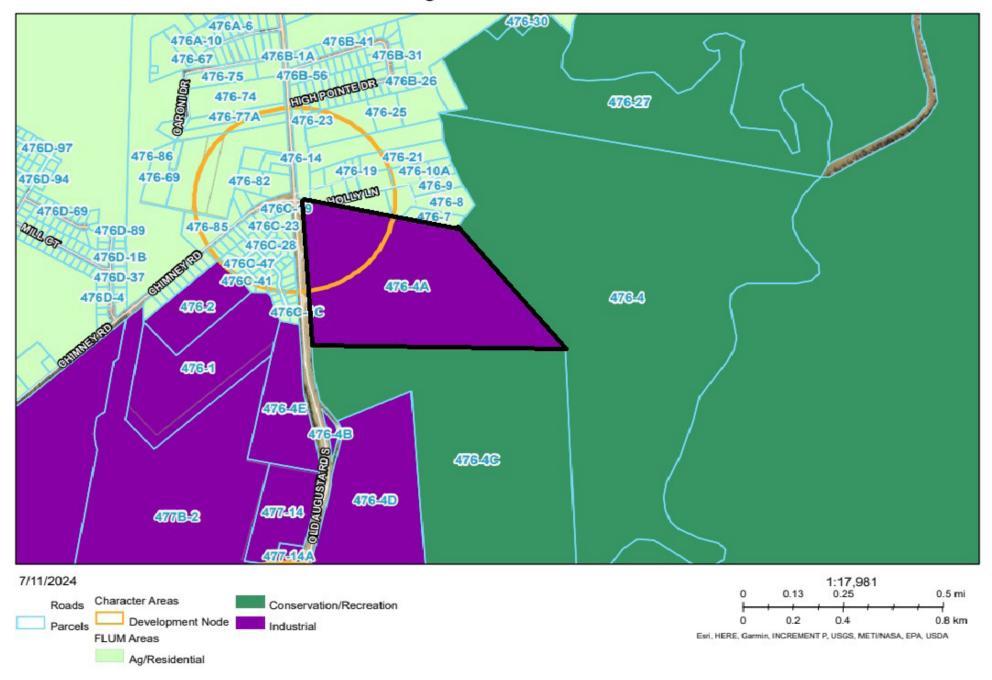
For technical assistance, contact Skye Lewis, Regional Planner, at Slewis@crc.ga.gov.

# CONCPET PLAN - APPLICANT PROVIDED

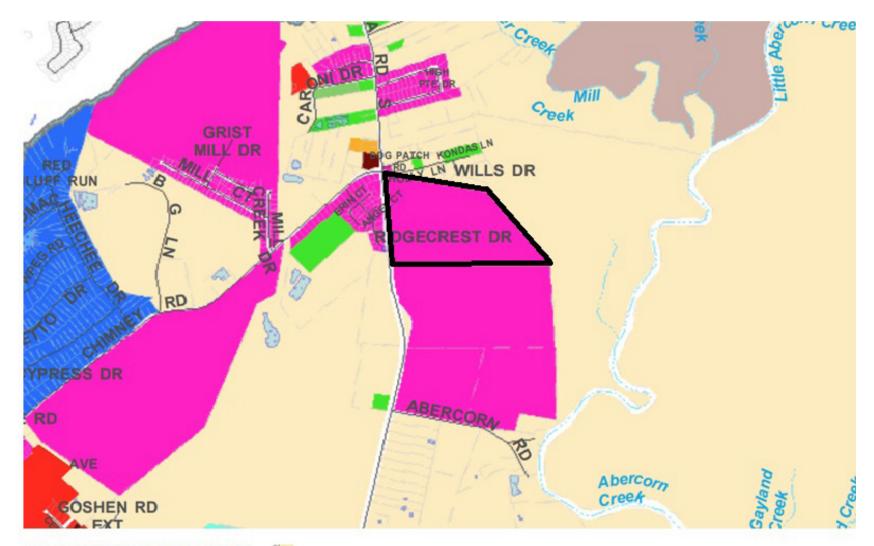


# **CHARACTER AREA MAP**

# Old Augusta Industrial Park



# **ZONING DISTRICTS MAP**

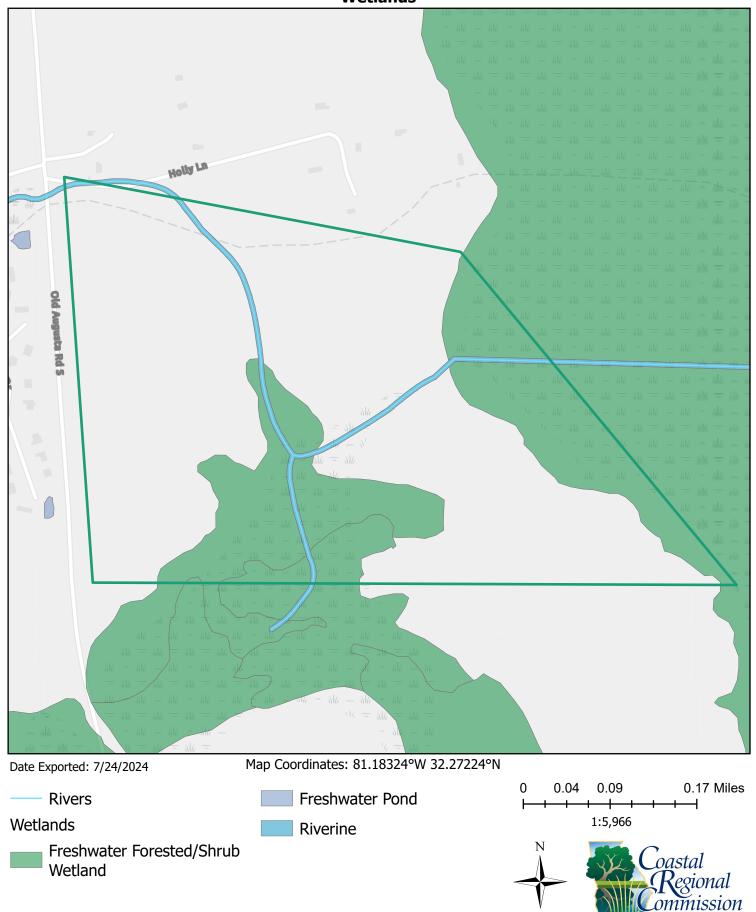


#### ARTICLE IV. ESTABLISHMENT OF DISTRICTS

- AR-1 / Agricultural residential districts (five acres or more)
- AR-2 / Agricultural residential districts (less than five acres)
- R-1 / Single-family residential districts
  - R-1-A / :Single-family residential district (alternative)
- R-2 / Two-family residential districts
- R-3 / Multifamily residential districts
- R-4 / Planned manufactured home community districts
- B-1 / Neighborhood commercial districts.
- B-2 / General commercial districts
- B-3 / Highway commercial districts
- I-1 / Industrial districts
- FH / Flood hazard districts
  - CP / Conservation preservation districts
- PD / Planned Development

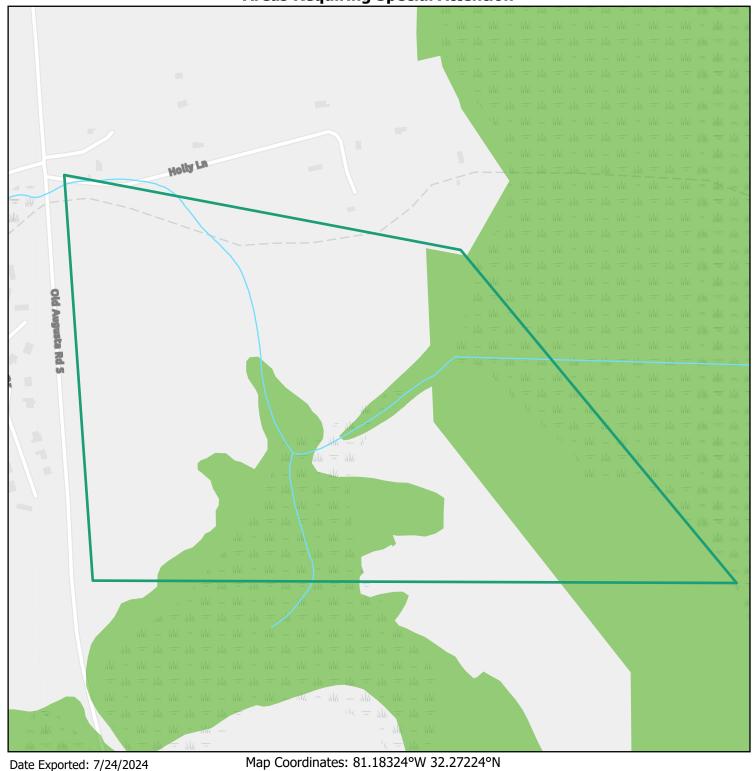
# **REGIONAL IMPACT MAPS**

# DRI #4234 - Old Augusta Industrial Park County: Effingham Wetlands



# DRI #4234 - Old Augusta Industrial Park County: Effingham

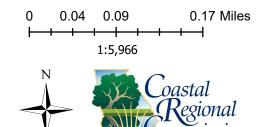
**Areas Requiring Special Attention** 



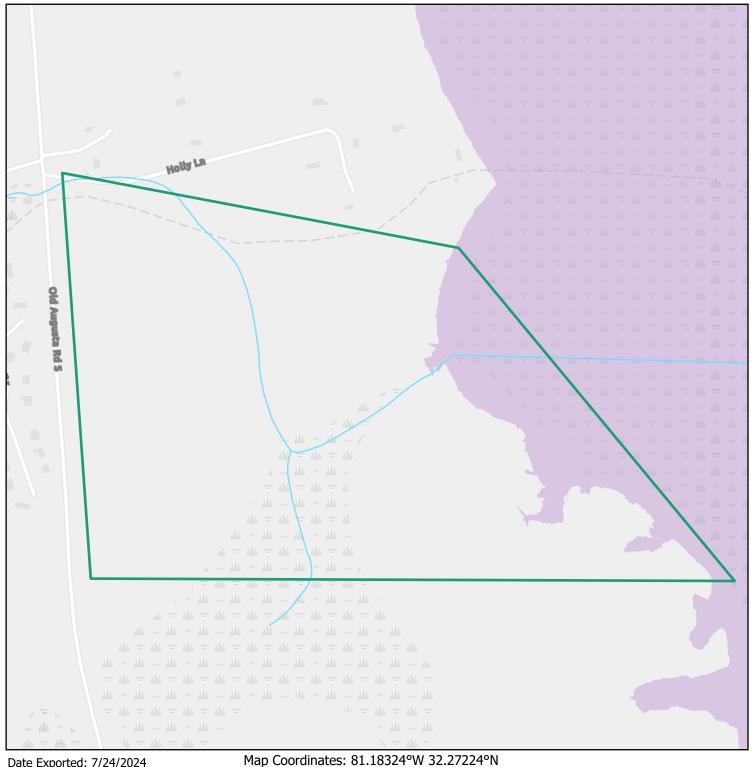
**Rivers** 

Areas Requiring Special Attention

Areas of Significant Natural Resources



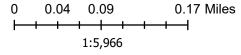
# DRI #4234 - Old Augusta Industrial Park **County: Effingham Flood Hazard**



Date Exported: 7/24/2024

**Rivers** 

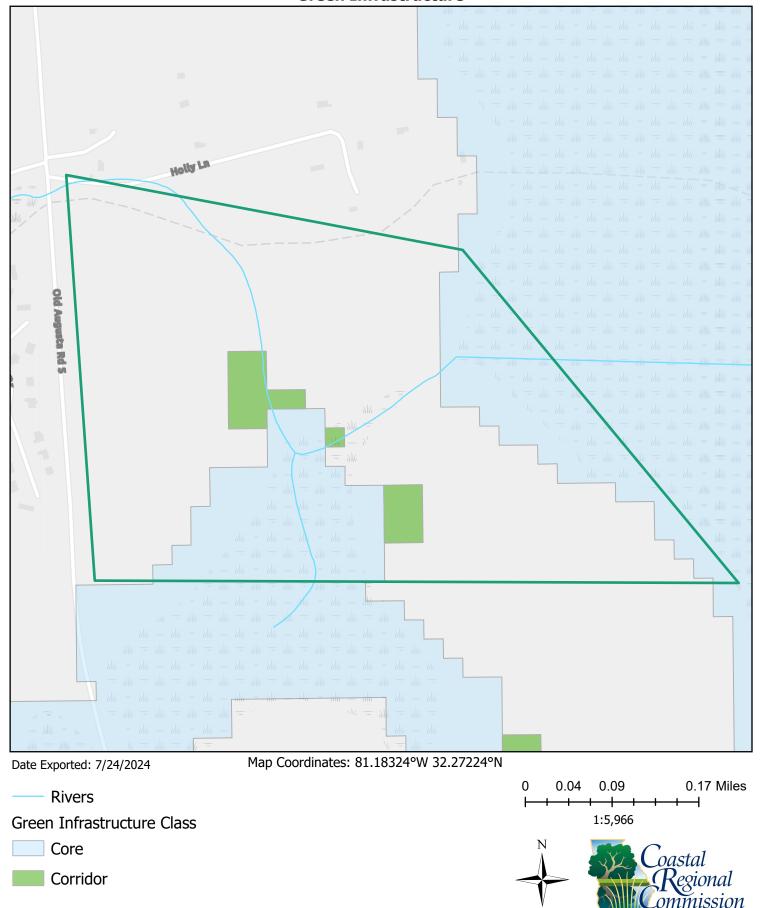
Flood Zone





# DRI #4234 - Old Augusta Industrial Park County: Effingham

#### **Green Infrastructure**



# PROPERTY RECORD CARDS

# Effingham County, GA

#### **Assessment Notice**

2024 Assessment Notice (PDF)

2023 Assessment Notice (PDF)

2022 Assessment Notice (PDF) 2021 Assessment Notice (PDF)

#### **Public Comment Card**

**Public Comment Card** 

#### Sales Questionnaire

Sales Questionnaire

#### **Summary**

04760004A00 Parcel Number Account/Realkey 20738

**Location Address** OLD AUGUSTA RD **Legal Description** 114.79AC TRCT 1

(Note: Not to be used on legal documents)

Class R5-Residential

(Note: This is for tax purposes only. Not to be used for zoning.) R-1

Zoning

**Tax District** Effingham Gateway SSD (District 07)

Millage Rate N/A 114.79 Acres

Neighborhood 04760: LAND: 00000 / BLDG: 00000 (001558)

Homestead Exemption No (S0) Landlot/District N/A / 9TH

View Map

#### Owner

R B BAKER PROPERTIES LLC 70 SHIRLEY B JAMES DR **GARDEN CITY, GA 31408** 

#### **Rural Land**

Type	Description	Calculation Method	Soil Productivity	Acres
RUR	Open Land	Rural	6	9.53
RUR	Woodland	Rural	2	6.4
RUR	Woodland	Rural	5	49.04
RUR	Woodland	Rural	8	35.81
RUR	Woodland	Rural	9	14.01

#### **Accessory Information**

Description	Year Built	Dimensions/Units	Identical Units	Value
FIRE FEE VACANT LAND	2019	0x0 / 0	11479	\$0

#### **Sales**

Sale Date	Deed Book / Page	Plat Book / Page	Sale Price	Reason	Grantor	Grantee
6/15/2023	2863 971	C58 F1	\$0	Sales Under 1000/Quit Claim Deeds	BAKER CONSTRUCTORS INC	R B BAKER PROPERTIES LLC
5/15/2017	2423 494	C 58 F1	\$0	Sales Under 1000/Quit Claim Deeds	BAKER ROBERT B	BAKER CONSTRUCTORS INC
5/1/2017	2421 372	C 58 F1	\$0	Sales Under 1000/Quit Claim Deeds	MORGAN LAND DEVELOPMENT	BAKER ROBERT B
1/31/2008	1721 82	C 58F1	\$2,650,000	Land Market - Vacant		MORGAN LAND DEVELOPMENT

#### Valuation

= Current Value	\$475,090	\$475,090	\$475,090	\$308,809	\$308,809
+ Accessory Value	\$0	\$0	\$0	\$0	\$0
+ Improvement Value	\$0	\$0	\$0	\$0	\$0
Land Value	\$475,090	\$475,090	\$475,090	\$308,809	\$308,809
Previous Value	\$475,090	\$475,090	\$308,809	\$308,809	\$558,930
	2024	2023	2022	2021	2020

No data available for the following modules: Assessment Appeals Process, Homestead Application, Mobile Home Tac Notice, CUVA / FLPA Notices, Land, Conservation Use Rural Land, FLPA Report, Residential Improvement Information, Commercial Improvement Information, Mobile Homes, Prebill Mobile Homes, Permits, Photos, Sketches.

The Effingham County Assessor Office makes every effort to produce the most accurate information possible. No warranties, expressed or implied are provided for the data herein, its use or interpretation.

Contact Us



| User Privacy Policy | GDPR Privacy Notice Last Data Upload: 8/16/2024, 7:10:28 PM

DRI #4234 – Old Augusta Industrial Park–	- Effingham County, GA	7
AFFECTED PARTIES THAT	RECEIVED NOTIFICATION OF THIS DRI AN	ND
	FINAL REPORT	

Email address	First name	Last name
robertplz@yahoo.com	Robert	Parker
ksaunds@crc.ga.gov	Karen	Saunds
kelly.o'rourke@gadnr.org	Kelly	O'Rourke
rbell@frontiernet.net		
angela.wirth@brookletga.us	Angela	Wirth
vickiegdecker@gmail.com	Vickie	Decker
halll@thempc.org	Laura	Hall
recept@planters.net	Lori	Boulineau
achood@dot.ga.gov	Alan	Hood
jmcoughlin@co.camden.ga.us	James	Coughlin
pmonahan@savannahga.gov	Pat	Monahan
mmassey@savannahga.gov	Mark	Massey
director@libertycounty.org	Leah	Poole
bar3134654@gmail.com	Ben	Rozer
president@camdenchamber.com	Allison	Shores
lameisha.kelly@effinghamhospital.o	LaMeisha	Kelly
tconcannon@cityofmetterga.gov	Teresa	Concannon
cakridge@bloomingdale-ga.gov	Charles	Akridge
jehaigler@co.camden.ga.us	Julie	Haigler
mhardin@glynncounty-ga.gov		
sboatright@camdencountyga.gov		
kerriebieber.wcccw@yahoo.com	Kerrie	Bieber
jpope@bullochcounty.net	James	Pope
sleif@glynncounty-ga.gov	Stefanie	Leif
susan@onehundredmiles.org	Susan	Inman
creich@georgiaconservancy.org	Courtney	Reich
fneal@thunderboltga.org	Frank	Neal
pwilson@georgia.org	Pat	Wilson
kquillet@bryan-county.org	Kandi	Quillet
cityofoliver@planters.net	Justine	Brown
sherrell.davis@mcintoshcounty-ga.g	Sherrell	Davis
michalakl@thempc.org	Leah	Michalak
wcorbitt@effinghamcounty.org	Wesley	Corbitt
shardt@crc.ga.gov	Simon	Hardt
dbethune@gardencity-ga.gov	Don	Bethune
meketa.brown@cityofguyton.com	Meketa	Brown
clint.stanley@libertycountyga.com	Clint	Stanley
tcallanan@effinghamcounty.org	Tim	Callanan
rstaffins@bgicoc.com	Ralph	Staffins
craw@planters.net	Carter	Crawford
hhill@gefa.ga.gov		
hannah@onehundredmiles.org	Hannah	Mendillo

		T
director@screvencounty.com	Grace	Waits
cityhall@cityofflemington.org	City Hall	
gnorton@cityofportwentworth.com	Gary	Norton
tharris@glynncounty-ga.gov	Toby	Harris
cityofrockyford@yahoo.com	Ken	Mock
benjy.thompson@statesboro-chamb	Benjy	Thompson
bill.hitchens@house.ga.gov	Bill	Hitchens
bill_frechette@dnr.state.ga.us	Bill	Frechette
cakridge@bloomingdale-ga.com	Charles	Akridge
chap.bennett@amerisbank.com	Chap	Bennett
cityofoliver@planters.net	Justine	Brown
clovell@richmondhill-ga.gov	Chris	Lovell
csylv@planters.net	Stacy	Mathis
cotydan@hotmail.com	Dan	Coty
dorie@screvencountydevelopmentau	Dorie	Bacon
dwaters@bryan-county.org	Donna	Waters
info@ogeecheeriverkeeper.org	Simona	Perry
ezraprice@bellsouth.net	Ezra	Price
gshaw@cityoftybee.org	George	Shaw
district5@co.camden.ga.us		
hparadice@eda.gov	Phil	Paradice
jesse.stone@senate.ga.gov	Jesse	Stone
jill.andrews@dnr.state.ga.us	Jill	Andrews
jleviner@cityoftybee.org	Jan	Leviner
jon.burns@house.ga.gov	Jon	Burns
kberry@co.camden.ga.us	Katie	Bishop
kclark@gefa.ga.gov	Kevin	Clark
kcroasmun@bryan-county.org	Kirk	Croasmun
klee@cityofrincon.com	Ken	Lee
manning@hogarc.org	Brett	Manning
maryann_odum@yahoo.com	Maryann	Odum
mayor@pembrokega.net	Tiffany	Zeigler
patrick.zoucks@mcintoshcounty-ga.	Patrick	Zoucks
sjohnson@effinghamcounty.org	Stephanie	Johnson
rhonda@gardencity-ga.gov	Rhonda	Ferrell-Bowles
riverkeeper@savannahriverkeeper.or	Tonya	Bonitatibus
ron.tolley@lcda.com	Ron	Tolley
ssnow@cityofsylvania.com	Sheila	Snow
susdev@gate.net	Dave	Kyler
townofregister@frontiernet.net	Amanda	Knight
tratcliffe@hinesvillelaw.com	Tom	Ratcliffe
ttollison@seda.org	Trip	Tollison
waltgibson@nctv.com	Walter	Gibson
zoning@screvencounty.org	Tony	Hagan

[		<u> </u>
joey.brown@libertycountyga.com	Joey	Brown
acrosson@csrarc.ga.gov	Andy	Crosson
alscott@chathamcounty.org	Al	Scott
awelch@bullochcounty.net	Andy	Welch
sloper01@windstream.net	Reggie	Loper
alice.vick@dnr.state.ga.us	Alice	Vick
btaylor@bryan-county.org	Ben	Taylor
jfcoley@southernco.com	Jason	Coley
anna.chafin@bryan-county.org	Anna	Chafin
jennifer.fordham@dca.ga.gov	Jennifer	Fordham
jacksonj@thempc.org	Jackie	Jackson
lotsonm@thempc.org	Marcus	Lotson
creed@savannahga.gov	Cornelia	Reed
cmobley@gaconservancy.org	Clay	Mobley
jbocook@chathamcounty.org	Janice	Bocook
apoppell@darientel.net	Adam	Poppell
jlynn@cityofrincon.com	Jonathan	Lynn
director@rhbcchamber.org	Kathryn	Johnson
jricketson@thelcpc.org	Jeff	Ricketson
rfeldner@gardencity-ga.gov	Ron	Feldner
aclement@bryan-county.org	Amanda	Clement
jonathan.mccollar@statesboroga.gov	Jonathan	McCollar
qmoore@bryan-county.org	Quint	Moore
pconner@bullochcounty.net	Paul	Conner
bill.sawyer@cityofguyton.com	Bill	Sawyer
slucki@gefa.ga.gov		
wbboyd@planters.net	Will	Boyd
bnyers@glynncounty-ga.gov	Robert	Nyers
lizlynn@bryan-county.org	Liz	Lynn
longcoappr@windstream.net	Robert	Parker
sctaxassess@planters.net	Stephanie	Lee
mabush2@gmail.com	Mark	Bush
ssessions@cityoftybee.org	Shirley	Sessions
cityofportal@bulloch.net	Mike	Arrieta
dgreene@richmondhill-ga.gov	Dawnne	Greene
tmcouch@bullochcounty.net	Thomas	Couch
dwills@accg.org	Dave	Wills
tmcqueen@dot.ga.gov	T	McQueen
clerk@pembrokega.net	Sharroll	Fanslau
kelly.hill@gadnr.org	Kelly	Hill
kmertz@dot.ga.gov	K	Mertz
mmcclellan@gfc.state.ga.us	Mark	McClellan
tkilmartin@cityofportwentworth.com	Thomas	Kilmartin
mmorris@springfieldga.org	Matt	Morris
oo@opriiigiiotaga.org		51110

	T	T
cfernald@effinghamcounty.org	Chelsie	Fernald
zach.crumpler@gmail.com	Zach	Crumpler
benjy.thompson@advantagebulloch.	com	
cdaniels@co.camden.ga.us		
tgjennings@chathamcounty.org		
joseph.mosley@libertycountyga.com	1	
carmen.cole@comegrow.global		
amiller@bryan-county.org	Audra	Miller
jyacobacci@co.camden.ga.us	Joey	Yacobacci
mkaigler@chathamcounty.org		
wfallon@glynncounty-ga.gov		
rsimmons@longcountyga.gov	Russell	Simmons
andycripps@effinghamcounty.com	Andy	Cripps
georgiayall@gmail.com	Ronda	Durney
gracia.szczech@dhs.gov	Gracia	Szczech
kdunnigan@portwentworthga.gov	Katie	Dunnigan
leah.harden@statesboroga.gov	Leah	Harden
jen@onehundredmiles.org	Jenifer	Hilburn
blidy@savannahga.gov	Bridget	Lidy
lorne.george3@sccpss.com	Lorne	George
bgoette@thunderboltga.org	Beth	Goette
ronald.felder@savannahga.gov		
ddenion@thunderboltga.org	Deathe	Denion
rmcmurry@dot.ga.gov	Russell	McMurry
newington@planters.net	Albert	Perkins
mpostal@glynncounty-ga.gov	Maurice	Postal
ronald.feldner@savannahga.gov	Ronald	Feldner
skirby@pooler-ga.gov	Shannon	Kirby
sscarboro@cityofportwentworth.com	Shanta	Scarboro
kcox@richmondhill-ga.gov	Kristi	Cox
bherndon@effinghamindustry.com	Brandt	Herndon
dariencitymanager@darientel.net	Richard	Braun
townofhiltonia@gmail.com	Bobby	Mobley
khoyt@mcintoshchamber.com	Katarina	Hoyt
christopher.j.fletcher3.civ@mail.mil	Chris	Fletcher
jmclean@savannahairport.com	Jerry	McClean
socsconnection@gmail.com	Connie	Shreve
superintendent@sccpss.com	Ann	Levett, ED.d
npatton@crc.ga.gov	Nikki	Patton
sfalls@bryan-county.org		
ltyson@bryan-county.org		
ppatton@bullochcounty.net		
clerk@bullochcounty.net		
vwhite@bullochcounty.net		
<u> </u>	ļ.	!

1	1			
csteinmann@bullochcounty.net landon@statesborochamber.com				
(ov				
ga.gov				
l.com				
OV				
Reginald	Loper			
David				
Jennifer	Smith			
Katarina	Obermeyer			
Lori	Parks			
Danielle	Budget			
Steve	Candler			
Lee	Smith			
Scott	Allison			
Roy	Thompson			
Jenna	Tidwell			
Richard	Dunn			
Robert	Seamans			
James	Touchton			
Vanessa	Miller-Kaigler			
	David Jennifer Katarina Lori Danielle Steve Lee Scott  Roy Jenna Richard Robert James			

chairman@chathamcounty.org	Chester	Ellis
gary.hankins@usda.gov	Gary	Hankins
carterinfinger@bryan-county.org	Carter	Infinger
romeo.rosa@yahoo.com	Rosa	Romeo
merry@springfieldlegacyfoundation.	Meredith	Belford
kris@ogeecheeriverkeeper.org		
jlaplander@savannahga.gov	Jim	Laplander
rbenton@pooler-ga.gov	Rebecca	Benton
wilsonm@thempc.org	Melanie	Wilson
newington@planters.net	Vonette	Perkins
rglisson@glynncounty-ga.gov	Ron	Glisson
acarpenter@crc.ga.gov	Aaron	Carpenter
lori.phillips@brookletga.us	Lori	Phillips
dking@cityofrincon.com	Dulcia	King
pdees@planters.net	Preston	Dees
dorremae27@gmail.com	Dorre	Miles
keith.payne@mcintoshcounty-ga.gov	Keith	Payne
michael.johnson2@sccpss.com	Michael	Johnson
mayorjohnson@savannahga.gov	Van	Johnson
meaganjones@crc.ga.gov	Meagan	Jones
ben@ogeecheeriverkeeper.org	Ben	Kirsch
talia.levine@dnr.ga.gov	Talia	Levine
tom@mcintoshga.com	Tom	Draffin
cityofportal@bulloch.net	Billy	Boggs
charles.penny@statesboroga.gov	Charles	Penny
rbyrd@pooler-ga.gov	Robert	Byrd
sgillen@cityoftybee.org	Shawn	Gillen
billy.hickman@senate.ga.gov	Billy	Hickman
rcarpenter@richmondhill-ga.gov	Russ	Carpenter