WASTEWATER UTILITY SERVICE AND FEE AGREEMENT

This Wastewater Utility Service and Fee Agreement ("Agreement") is between the City of Dripping Springs, a Type A General Law City located in Hays County, Texas ("City"), and Dripping Springs Partners, LLC, a Texas limited liability company, whose address is 7401 Highway 71 W, Austin, Texas 78735 ("Owner").

RECITALS:

- **A.** Owner is the owner of 95.31 acres, and is purchasing 17.038 acres from 740 Sports Park, LLC 17 acres (the 95.31 acre tract and the 17.038 acre tract are jointly hereinafter referred to as the "Land"), the Land being more particularly described on **Exhibit A**, which Land is located wholly within the City and in Hays County, Texas (the "**County**"); and
- **B.** Owner intends to develop the Land as a master-planned, residential, commercial and governmental/utility/institutional community with improvements and infrastructure pursuant to a series of final plats and approved construction plan to be approved by the City (the "**Project**");
- C. No sewer collection treatment and disposal system presently exists to serve the Land;
- **D.** Owner desires to receive wastewater service for the Land through the System and to connect to the System through the City's South Regional wastewater collection line;
- **E.** Subject to the terms of this Agreement, the City will allow Owner to receive wastewater service for the Land through the System and to connect to the System through the City's East Interceptor wastewater collection line that is yet to be constructed;
- **F.** This Agreement is necessary to protect the health, safety, and general welfare of the community, to limit the harmful effects of substandard subdivisions.

THEREFORE, for good and valuable consideration, the receipt and sufficiency of which are hereby acknowledged, including the agreements set forth below, the City and Owner agree as follows:

ARTICLE I. DEFINITIONS

1.1 <u>Agreement.</u> This agreement between City and Owner, including all Exhibits, which are incorporated herein for all intents and purposes.

1.2 <u>Chapter 395.</u> Chapter 395 of the Texas Local Government Code, as such may be amended from time to time.

1.3 <u>**City.</u>** The City of Dripping Springs, an incorporated Type A, general law municipality located in Hays County, Texas.</u>

1.4 <u>**City Engineer.**</u> The person or firm designated by the City Council as the wastewater engineer for the City.

1.5 <u>City Utility Standards.</u> City standards for design, location, construction, installation and operation of wastewater and drainage utility infrastructure, as of the date of this Agreement, and expressly including the following chapters of the City's Code of Ordinances and all related regulations and permits:

- (a) Utilities (Chapter 20)
- (b) Development and Water Quality Protection (Chapter 22)
- (c) Building Regulations (Chapter 24)
- (d) Subdivision and Site Development (Chapter 28)

1.6 <u>Connection Point.</u> The location where the Onsite Facilities connect to the System (on the East Interceptor Line) as shown on the attached **Exhibit C.**

1.7 <u>Contractor</u>. A person or entity engaged by Owner to design, construct, install, alter or repair infrastructure required to serve the Land, whether located on or outside the Land, as further described in §4.3.

1.8 <u>Development.</u> The development on the Land, consisting of improvements and infrastructure to be constructed in accordance with the final plat and approved construction plan.

1.9 <u>Discharge Permit.</u> The Texas Pollutant Discharge Elimination System (TPDES) Permit No. WQ0014488003. Notwithstanding such authorization, it is City's goal to beneficially reuse all of the treated effluent that is authorized to be discharged by the Discharge Permit.

1.10 East Interceptor Line. The east interceptor wastewater collection line to be constructed to carry sewage to the WWTP. The East Interceptor Line has not yet been constructed and therefore the alignment has not yet been determined by the City.

1.11 <u>Effective Date.</u> The date set forth as the Effective Date in §8.13 below.

1.12 <u>Impact Fees.</u> Impact Fees adopted by City pursuant to Chapter 395 of the Texas Local Government Code and City Ordinance.

1.13 Land. Those certain tracts of land being more particularly described in Exhibit A.

1.14 <u>LUE.</u> Living Unit Equivalent of sewer usage, as established from time to time by City Ordinance.

1.15 <u>Notice.</u> Notice as defined in §8.2 of this Agreement.

1.16 <u>Owner.</u> Dripping Springs Partners, LLC, a Texas limited liability company.

1.17 <u>**Onsite Facilities.**</u> All wastewater facilities, equipment, reuse storage tanks, or related improvements necessary to serve the Land between the structures on the Land. To the extent that any lift stations are required to pump the wastewater to the Connection Point, such lift station would be included in the definition of Onsite Facility.

1.18 Offsite Facilities. All wastewater facilities, equipment or related improvements necessary to serve the Land and not located on the Land and being located between the Onsite Facilities and the Connection Point, if any.

1.19 <u>Package Plant.</u> The temporary wastewater treatment facility operated and maintained by City that will provide wastewater treatment services to the Development until the Discharge Permit is issued and the System facilities are sufficient to accept the wastewater from the Land.

1.20 <u>Party.</u> Individually, City or Owner and any successors and assigns, as permitted by this Agreement.

1.21 <u>South Regional Wastewater Treatment Plant or "WWTP".</u> The wastewater treatment facility that is currently authorized by TCEQ Permit No. WQ0014488001 and that is located approximately 0.55 mile east of the intersection of Ranch Road 12 and Farm-to-Market Road 150, as measured along Farm-to-Market Road 150, and from that point, approximately 1,110 feet south of Farm-to-Market Road 150.

1.22 <u>System.</u> City's South Regional Wastewater Treatment System, including City's WWTP and all of City-owned collection facilities transporting wastewater to that plant, including the East Interceptor Line.

1.23 <u>**TCEQ.**</u> Texas Commission on Environmental Quality, or its successor agencies.

1.24 <u>**Temporary Construction Staging Area.**</u> The temporary construction staging area shown on Exhibit F 9or as otherwise agreed by the Parties) needed for construction of City wastewater facilities.

1.25 <u>TLAP Permit.</u> The Texas Land Application Permit.

1.26 <u>Unit.</u> A structure located on the Land that will be assigned a wastewater LUE by City.

ARTICLE II. SERVICE TO THE DEVELOPMENT

2.1 <u>City Wastewater Service.</u> Notwithstanding anything contained in this Agreement to the contrary, City will be the exclusive provider of wastewater collection and treatment service to the Development through the System or the Package Plant in an amount up to 531residential LUEs, 8

amenity center LUEs and 32 commercial/governmental/utility/institutional LUEs. City will make this retail wastewater service available to the Land upon Owner's construction and connection of the Onsite Facilities to the System or the Package Plant pursuant to this Agreement. Additional LUEs will not be made available to the Land except as may be agreed in writing by City from time to time.

ARTICLE III. WASTEWATER SERVICE, FACILITIES CONSTRUCTION AND OPERATION

3.1 Service.

- Discharge Permit. City has received the Discharge Permit, but due to legal a. proceedings, the City is unable to employ the Discharge Permit. The City is pursuing the acquisition of the necessary easements that will allow the construction of the East Interceptor Line and proposed new wastewater treatment plant (TCEQ Permit No. WQ0014488003) expansion that will allow sewage from the Land to be permanently transported to the East Interceptor Line and ultimately to be treated at City's proposed new wastewater treatment plant facility, as modified in accordance with the Discharge Permit. City pays all costs associated with the Discharge Permit including engineering and legal. City will construct, at its sole cost, the East Interceptor Line. Once the legal proceedings are resolved to allow the Discharge Permit to take effect, and the City has completed construction of the improvements to the System sufficient to accept the wastewater from the Land (including the East Interceptor Line and new wastewater treatment plant facility), City will permanently provide wastewater service from the Development to the System to allow the wastewater from the Land to be treated at the City wastewater facility. Owner shall be responsible for all costs associated with removing any Package Plant facilities and irrigation facilities associated with the Package Plant that are not needed for connection to the System.
- b. <u>TLAP Permit</u>. Subject to receiving City's approvals as described in this paragraph, within 60 days after the approval by City of the initial preliminary plat for the Development, Owner will apply for and use its reasonable efforts to obtain a TLAP Permit to allow (i) the Package Plant to be built and (ii) such other terms as are agreeable to the Parties. Owner must obtain City approval for the phases and size and capacity of the Package Plant associated with each phase that are submitted with the TLAP Permit application which approval shall not be unreasonably withheld, conditioned or delayed. The TLAP Permit will allow for interim irrigation for the disposal of treated effluent. Construction of the Package Plant built pursuant to the TLAP Permit is subject to the terms of this Agreement. City will prepare a letter in support of the TLAP Permit and will otherwise reasonably support and assist in obtaining approval of the application. Without limiting the generality of the prior sentence, City will provide for attendance at TCEQ hearings by its personnel if requested by Owner and will cooperate with Owner in preparing and submitting written

testimony in support of the TLAP Permit. Owner pays all costs associated with the TLAP Permit (and City's reasonable out of pocket costs).

Prior to submission of the TLAP Permit application to TCEQ, City shall promptly review the application and shall provide to Owner its comments and its written approval of the application. City recognizes that time is of the essence once the completed application is prepared by Owner and submitted to City for review and approval, and City's approval (which shall include approval of phasing) shall not be unreasonably withheld, conditioned or delayed. The application will comply with this Agreement and with all TCEQ requirements for such permit applications. Owner shall reimburse City for all necessary and reasonable costs City incurs for its review of and comment on the TLAP Permit application, provided specifically that such expenses shall include but not be limited to attorneys' fees and costs, and expert fees and expenses. Such reimbursement shall not include the time spent by employees of (as distinguished from outside Contractors of) City.

3.2 <u>Temporary Wastewater Service of the Land.</u>

- a. Subject to §3.2.b. below, City will provide wastewater treatment service for the Land utilizing the Package Plant and City will charge its standard retail wastewater service rates to users within the Development. All Onsite Facilities and easements necessary for connection to the System shall be constructed or provided by Owner at no cost to City.
- b. In the event the System cannot receive wastewater flow from the Development then prior to obtaining a Unit building permit in the Development for a Unit that will use a LUE, Owner shall connect the Development's wastewater to the Package Plant. In other words, the Package Plant must be approved by TCEQ, and City and construction started prior to the issuance of any Building Permits. Upon completion of the Package Plant, all flows shall be directed to and treated by the Package Plant until such time as the flows may be diverted to the System authorized by the Discharge Permit.
- c. Within 180 days of the submittal of the TLAP permit to TCEQ as described in §3.1.b, Owner will deliver to City its design calculations and construction documents of the Package Plant and the specifications of the Package Plant. City shall deliver its comments on the design and specifications within 60 days after receipt of same.
- d. Once City and Owner agree on the specifications for the Package Plant, Owner shall be responsible for the following (at no cost to City):
 - (i.) The costs and construction of the collection system from individual lots or properties on the Land to a central location for treatment or removal.

- (ii.) The funding and the mobilization of the Package Plant and related infrastructure for the proper operation of the Package Plant, including irrigation lines thereto and reuse storage tanks as each phase is needed. The term "mobilization" in this sub-paragraph shall mean the delivery of the Package Plant to the Land, its proper set up on the Land as required by City and such other work as may be required by City to make the Package Plant operational, including, but not limited to the phases of the irrigation lines thereto and the reuse storage tanks. Owner shall mobilize the Package Plant and construct the irrigation lines thereto and place the necessary reuse storage tank(s) within 120 days after the later to occur of (A) the approval of the specifications of the Package Plant by City and execution of a construction contract for the irrigation lines, or (B) the approval of the TLAP Permit by TCEQ. All such out of pocket costs for the mobilization of the Package Plant and related infrastructure paid by Owner and shall not be reimbursed by City.
- (iii.) Providing the necessary easements and land (reasonably acceptable to City) needed for siting, construction and operation of all Onsite Facilities and Onsite Treatment Facilities necessary for the operation of the Package Plant.

After construction of the Onsite Facilities and the facilities described in §3.2 d. (ii) above (including the Package Plant), upon acceptance of same by City, all Onsite Facilities and easements shall be turned over to City and City will be solely responsible for the cost, operation, maintenance and repair of the Onsite Facilities; provided, however, City and Owner acknowledge that the some of the easements associated with the Onsite Facilities are temporary and shall be terminated and released, where appropriate, upon the permanent connection to the System.

- e. Owner shall notify City in writing immediately upon receiving a permit from TCEQ that authorizes the use of a Package Plant on the Land. Within 60 days after Owner obtains a permit from TCEQ that authorizes the Package Plant on the Land, City shall operate the Package Plant (no lease shall be executed by Owner or its affiliates for the Package Plant without prior City approval). Furthermore, after construction or installation of the Package Plant, and upon acceptance of same by City, the Package Plant shall be turned over to City and City will be solely responsible for the cost, rent (if applicable), operation, maintenance, and repair of the Package Plant and reuse storage tanks. City will bill retail customers and retain all monies collected from retail customers.
- f. Owner, or its assigns, will remain responsible to mow (and conduct surface maintenance of) the irrigation fields in accordance with the permit issued for the Package Plant as long as the Package Plant is in service.

3.3 <u>Termination of Package Plant.</u> As soon as the East Interceptor Line and the wastewater plant authorized by the Discharge Permit ("Discharge Permit WWTP") is complete and City is authorized to and physically able to receive wastewater from the Development, City will notify Owner and Owner will begin, with deliberate speed, the cessation of the use of the Package Plant in favor of the System. Except for facilities needed to utilize the System (including the reuse storage tanks), all the facilities associated with the Package Plant and the irrigation fields shall be removed at Owner's sole expense (other than reuse facilities) in accordance with 30 Tex. Admin. Code § 222.163 requirements and as approved by the City.

3.4 <u>Stub-Outs for Foster Tract.</u> As part of construction of Phase I of the Development, Owner will install at its expense two water stub-outs and two wastewater stub-outs for possible future water and wastewater service to the property identified as the Foster Tract shown on **Exhibit C**. The stub-outs shall be a size directed by the City.

3.5 <u>**Transfer of Storage Tanks.**</u> Upon completion of all of the phases and the termination of the Package Plant due to the System being able to receive wastewater from the Development, the reuse storage tanks shall be transferred to the City.

ARTICLE IV. INFRASTRUCTURE CONSTRUCTION, CONNECTION AND DEDICATION

4.1 <u>Construction Standards.</u> Owner shall construct all Onsite Facilities in compliance with (a) this Article 4; (b) the City Utility Standards; and (c) the rules and regulations of the Texas Commission on Environmental Quality, or its successor agencies.

4.2 <u>Construction in Phases.</u> The Onsite Facilities may be constructed in separate phases, and as such, the requirements in this Agreement apply separately to each phase.

4.3 <u>**Onsite Facilities.**</u> Owner is required to fund, construct and install the Onsite Facilities within the Development. Except for individual service connections to Units on the Land, upon acceptance by City, the Onsite Facilities shall be dedicated to City and such facilities shall be owned, operated and maintained by City. The Onsite Facilities are to be built at Owner's sole cost.

4.4 <u>**Construction Warranty and Guarantee.**</u> Any facilities to be dedicated to City shall have a contract warranty with a guarantee of 2 years, enforceable by City as both Owner's assignee and as a third-party beneficiary. In addition, Owner's contract(s) with its Contractor for the construction of any facilities to be dedicated to City (including the Offsite Facilities) shall: (i) state that the "OWNER" includes Owner and its permitted assigns, including City, and (ii) include the following provision:

"Immediately before the expiration of the two-year guarantee period, the CONTRACTOR shall make an inspection of the Work in the company of the Engineer and Owner. The Engineer and Owner shall be given not less than 20 days'

notice prior to the anticipated date of Guarantee expiration and the inspection. Failure to comply with these requirements within the guarantee period shall extend the guarantee period until 20-days after the inspection is completed.

During the guarantee period, where any portion of the Work is found to be defective and requires replacement, repair or adjustment (whether as a result of the foregoing inspection or otherwise), the CONTRACTOR shall immediately provide materials and labor necessary to remedy such defective work and shall prosecute such work without delay until completed to the satisfaction of the Engineer and Owner, even though the date of completion of the corrective work may extend beyond the expiration date of the guarantee period.

The CONTRACTOR shall not be responsible for correction of work which has been damaged because of neglect or abuse."

Owner shall provide a copy of the contract to City upon execution, assign the contract to City and shall immediately advise City of any notice it receives under this provision, and send City a copy of the notice as provided in this Agreement.

4.5 <u>Construction Plan Review and Approval.</u> City has the right to review and approve all plans and specifications for the Onsite Facilities and to charge applicable City review and approval fees. Owner shall cause to be filed a copy of each set of approved plans and specifications and a copy of all inspection certificates for the Facilities with City for review and approval. Construction of the Onsite Facilities shall not begin until the plans and specifications have been reviewed and accepted by City for compliance with the construction standards required by this Agreement, a pre-construction conference has been held by Owner's contractor(s) and the City Engineer, and the applicable City fees have been paid. City agrees to provide comments to plans and specifications within twenty (20) days of receipt.

4.6 <u>City Inspections.</u> City has the right, but not the obligation, to inspect and test at any time (including during construction and before beginning operation), and the right to participate in a final inspection of, all Onsite Facilities, including any connections to onsite structures and to City's System. In addition, Owner or its Contractor shall notify City when the Onsite Facilities are ready for final inspection and connection to City's System. If City concurs that construction of the Onsite Facilities is substantially complete, then City will schedule a final inspection by City within twenty (20) days. After such final inspection, Owner shall timely correct any punch list items.

4.7 <u>**Review and Inspection Fees.**</u> Owner shall pay all of the City Engineer's fees for review of plans, and the construction phase(s) and final inspections.

4.8 <u>Connection to the System.</u> After the permanent connection to the System, Owner shall connect all wastewater flows up to 571 LUEs from the Land to the System in compliance with the City's Wastewater Ordinance.

4.9 <u>Delivery of Drawings.</u> Upon completion of the Onsite Facilities, the Developer shall provide to the City: (i) three sets of record drawings of the as-built plans, including complete and accurate locations of all Onsite Facilities (ii) AutoCAD plans; (iii) GPS files noting location of the Onsite Facilities; (iv) a certification sealed by a registered professional engineer stating that the Onsite Facilities are fully completed in substantial compliance with the Plans and Specifications approved by the City and in accordance with the as-built plans; and (v) all items listed in the City's Wastewater Close-Out List (attached as **Exhibit G**).

ARTICLE V. FEES AND CHARGES

5.1 Impact Fees. The payment for the Impact Fees for each LUE will be due upon such time as the permit required for construction of Units for that LUE is submitted to City in an amount required under the Impact Fee Ordinance and shall be \$7,580.00 per LUE. Connection of any structure on the Land to the Package Plant or the System is prohibited until Owner, or its assigns, pays the Impact Fees as required herein. This Agreement is an agreement providing for the time and method of payment of the Impact Fees. Owner is not entitled to any reimbursement of Impact Fees.

5.2 <u>Beneficial Reuse Infrastructure.</u> Rather than provide beneficial reuse infrastructure on the Land, Owner, or its assigns, shall pay \$1,675.00 per LUE for each lot within a final plat approved by City. Such payment is to be used by City in funding beneficial reuse infrastructure at another location. This payment shall be due within sixty (60) days after the recording of each final plat of the Project. City stipulates and confirms that the payment made by Owner pursuant to this paragraph constitutes complete compliance with Chapter 22, Article 22.06.007 of the City's Code of Ordinances.

ARTICLE VI. EASEMENTS

6.1 <u>Onsite Facility Easements.</u> Owner shall dedicate to City all easements necessary for Onsite Facilities at no cost to City.

6.2 <u>Offsite Facilities Easements.</u> City shall acquire all easements necessary for Offsite Facilities at no cost to City, provided however that if City has existing easements that can be used for Offsite Facilities, City shall allow their use at no expense to Owner. If necessary, City will use its eminent domain power to acquire all easements necessary for Offsite Facilities. City shall maintain all acquired easements at City's sole cost. Owner will reimburse City for all reasonable costs of acquisition of easements; provided, however, if the reimbursement to City exceeds \$25,000.00, such excess shall be credited against the Project's wastewater impact fees.

6.3 <u>Easements from Owner.</u> Owner shall provide to City a non-exclusive easement or easements, if necessary, to access the Proposed Development's private roadways to access Onsite Facilities, Offsite Facilities, Wastewater Facilities and Package Plant. Prior to execution of any such easement, Owner agrees that City shall have a reasonable right of access to any roadway or

designated trail on the Land for ingress or egress to Onsite Facilities, Offsite Facilities and Package Plant.

6.4 <u>Provisions Related to Right of Way Identified on Exhibit E.</u> Owner agrees to use its best efforts to obtain the easement and right of way identified at Exhibit E at its cost and convey it to the City. Within 30 days after Owner obtains the easement and right of way, Owner shall convey the easement shown at Exhibit E to the City. Such easement implicates a right-of-way that is both on and off the Land and shall include the full width of the right-of-way wastewater easement. Within thirty (30) days after receiving the easement shown at Exhibit E, City shall pay Owner \$30,000.00 as its contribution towards the acquisition of such easement.

6.5 <u>**Temporary Construction Staging Area.**</u> Within 30 days of the execution of this Agreement, Owner agrees to lease to the City the Temporary Construction Staging Area for construction of City wastewater facilities. The Parties will agree that no rent shall be payable by City during the term of the lease. The Parties will agree upon a timeframe for the duration of the lease.

ARTICLE VII. TERM AND TERMINATION

7.1 <u>Term.</u> This Agreement remains in effect so long as City is providing wastewater service to the Development, unless otherwise expired or terminated under this Article VII or otherwise rendered null and void by the terms of this Agreement.

7.2 <u>Termination for Breach.</u>

- (a) If Owner breaches this Agreement, then City may send a notice of default to Owner. The notice must include a reasonable description of the breach. If Owner fails to cure the breach within 60 days of that notice (including payment of all past-due amounts), then City may send a second notice describing the breach and Owner's failure to cure. Owner's failure to cure the breach within 30 days after the second notice gives City the right to terminate this Agreement by sending a termination notice to Owner. The effective date of the termination will be the date the notice is sent and, as of that date, City will be released from all obligations under this Agreement, and Owner will not receive any refunds of amounts already paid to City under this Agreement. Owner expressly agrees that its forfeiture of such amounts, to be retained by City upon termination under this § 7.2(a), is a reasonable amount of liquidated damages to City for such breach of this Agreement, in addition to actual damages, if any, should Owner improperly connect to or tamper with City's System during construction.
- (b) If City breaches this Agreement, Owner may send a notice of default to City. The notice must include a reasonable description of the breach. If City fails to cure the breach within 60 days of that notice, then Owner may send a second notice describing the breach and City's failure to cure. If City's breach is a failure to commence

wastewater service to the Development as provided in §2.1 or §2.2, and if Owner is not in breach of this Agreement, then City's failure to cure the breach within 30 days after the second notice gives Owner the right to:

- (1) demand City's specific performance, subject to the other terms of this Agreement including Force Majeure; or
- (2) terminate this Agreement by sending a termination notice to City and, upon such notice and termination, to receive a refund (without interest) of all Impact Fees and Delayed Connection Fees paid to City under this Agreement. The effective date of the termination will be the date the notice is sent and, as of that date, City will be released from all obligations under this Agreement except its refund obligation under this §7.2(b)(2).

ARTICLE VIII. MISCELLANEOUS

8.1 <u>**Governing Law, Jurisdiction and Venue.**</u> This Agreement must be construed and enforced in accordance with the laws of the State of Texas, as they apply to contracts performed within the State of Texas and without regard to any choice of law rules or principles to the contrary. The Parties acknowledge that this Agreement is performable in Hays County, Texas and hereby submit to the jurisdiction of the courts of Hays County, and hereby agree that any such court shall be a proper forum for the determination of any dispute arising hereunder.

8.2 <u>Notice.</u> Any notices, approvals, or other communications required to be given by one Party to another under this Agreement (a "Notice") shall be given in writing addressed to the Party to be notified at the address set forth below and shall be deemed given: (a) when the Notice is delivered in person to the person to whose attention the Notice is addressed; (b) when received if the Notice is deposited in the United States Mail, certified or registered mail, return receipt requested, postage prepaid; (c) when the Notice is delivered by Federal Express, UPS, or another nationally recognized courier service with evidence of delivery signed by any person at the delivery address; or (d) five business days after the Notice is sent by FAX (with electronic confirmation by the sending FAX machine) with a confirming copy sent by United States mail within 48 hours after the FAX is sent. If any date or period provided in this Agreement ends on a Saturday, Sunday, or legal holiday, the applicable period for calculating the Notice shall be extended to the first business day following the Saturday, Sunday, or legal holiday. For the purpose of giving any Notice, the addresses of the Parties are set forth below. The Parties may change the information set forth below by sending Notice of such changes to the other Party as provided in this section.

To City: City of Dripping Springs Attn: City Secretary PO Box 384 Dripping Springs, TX 78620

To Owner:

Dripping Springs Partners, LLC Attn: Matthew Scrivener 7401 Highway 71 West Austin, TX 78620 *With Copy to:* City of Dripping Springs, TX Attn: City Administrator PO Box 384 Dripping Springs, TX 78620

With Copy to: Baker & Robertson Attn: Rex G. Baker, III 171 Benney Lane, Building II Dripping Springs, TX 7820

8.3 <u>Assignment.</u> Owner may assign this Agreement to another owner of the Land without the consent of City provided the assignee agrees to be bound by the obligations contained herein. This Agreement is binding on Owners' successors and assigns, including future owners of any land or structures within the Development.

8.4 <u>Amendment.</u> This Agreement may be amended only with the written consent of Owner and approval of the governing body of City.

8.5 <u>No Waiver</u>. Any failure by a Party to insist upon strict performance by the other Party of any provision of this Agreement shall not be deemed a waiver thereof, and the Party shall have the right at any time thereafter to insist upon strict performance of any and all provisions of this Agreement. No provision of this Agreement may be waived except by a writing signed by the Party waiving such provision. Any waiver shall be limited to the specific purposes for which it is given. No waiver by any Party hereto of any term or condition of this Agreement shall be deemed or construed to be a waiver of any other term or condition or subsequent waiver of the same term or condition.

8.6 <u>Severability.</u> The provisions of this Agreement are severable and, in the event any word, phrase, clause, sentence, paragraph, section, or other provision of this Agreement, or the application thereof to any person or circumstance, shall ever be held or determined to be invalid, illegal, or unenforceable for any reason, and the extent of such invalidity or unenforceability does not cause substantial deviation from the underlying intent of the Parties as expressed in this Agreement, then such provision shall be deemed severed from this Agreement with respect to such person, entity or circumstance, without invalidating the remainder of this Agreement or the application of such provision to other persons, entities or circumstances, and a new provision shall be deemed substituted in lieu of the provision so severed which new provision shall, to the extent possible, accomplish the intent of the Parties as evidenced by the provision so severed.

8.7 <u>Captions.</u> Captions and headings used in this Agreement are for reference purposes only and shall not be deemed a part of the agreement.

8.8 <u>Interpretation.</u> The Parties acknowledge that each party and, if it so chooses, its counsel have reviewed and revised this Agreement and that the normal rule of construction to the effect that any ambiguities are to be resolved against the drafting party shall not be employed in the interpretation of this Agreement or any amendments or exhibits hereto. As used in this Agreement, the term "include" or "including" means to include "without limitation." Any provision of this Agreement that provides for the agreement or approval of City staff or City Council, such

agreement or approval may be withheld or conditioned by the staff or City Council in its sole discretion.

8.9 <u>Counterpart Originals.</u> This Agreement may be executed in multiple counterparts, each of which shall be deemed to be an original.

8.10 Force Majeure. If any Party is delayed in meeting, or fails to meet, a deadline required by this Agreement (other than a deadline to pay money due and payable hereunder), and such delay or failure is due to causes beyond that Party's reasonable control, including, without limitation, failure of suppliers, contractors, subcontractors and carriers, then the dates by which performance obligations are scheduled to be met will be extended for a period of time equal to the time lost due to any delay so caused, provided that the Party experiencing the failure or delay gives the other Party reasonably prompt Notice specifically describing the cause relied upon.

8.11 Professional Fees. Owner agrees to place funds into City's escrow account, as necessary from time to time, to pay City's reasonably necessary engineering and legal fees incurred to prepare, negotiate, implement, interpret, or amend this Agreement. City is entitled to reimbursement of such fees plus a 20% administrative charge.

8.12 <u>Incorporation of Exhibits by Reference.</u> All exhibits attached to this Agreement are incorporated into this Agreement by reference for the purposes set forth herein, as follows:

Exhibit A	Survey of the Land
Exhibit B	Legal Description of the Land
Exhibit C	Map of the Connection Point
Exhibit D	Form of Easement
Exhibit E	Right of Way to be Provided to City (through Easement)
Exhibit F	Temporary Construction Staging Area
Exhibit G	City Wastewater Close-Out List

8.13 Effective Date. The Effective Date of this Agreement is June 21, 2022.

[signature pages follows]

CITY OF DRIPPING SPRINGS, TEXAS

Bill Foulds, Jr., Mayor

ATTEST:

Andrea Cunningham, City Secretary




STATE OF TEXAS

COUNTY OF HAYS

This instrument was acknowledged before me on ______, 2022 by Bill Foulds, Mayor of the City of Dripping Springs, Texas general laws municipality, on behalf of said municipality.

Notary Public, State of Texas § · UU

My Commission Expires:



OWNER Dripping Springs Partners, LLC a Texas limited liability company

Matthew Scrivener, Manager

STATE OF TEXAS

COUNTY OF HAYS

This instrument was acknowledged before me on September $\mathcal{A}(e_{1})$, 2022 by Matthew Scrivener, Manager of Dripping Springs Partners, LLC, a Texas limited liability company, on behalf of said limited liability company.

lhno

Notary Public, State of Texas

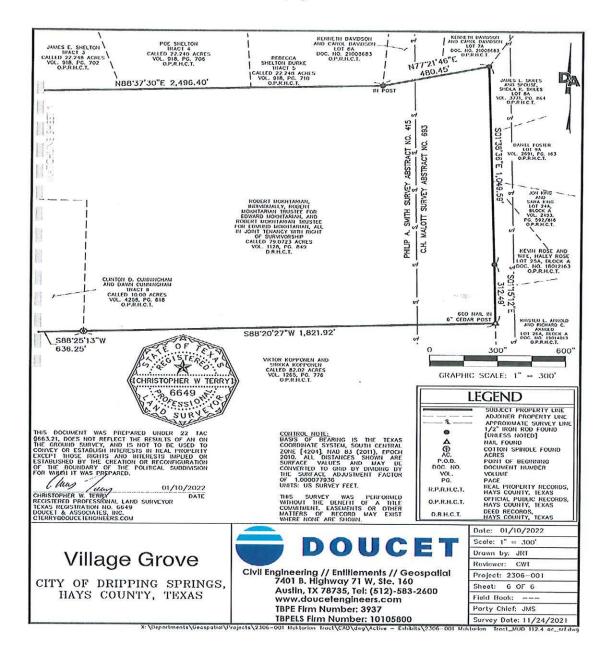
My Commission Expires: 01-23,2024

SONIA ARNOLD My Notary ID # 5577093 Expires January 23, 2026

City of Dripping Springs Document No. DPWWA06212022

EXHIBIT A

Survey of the Land



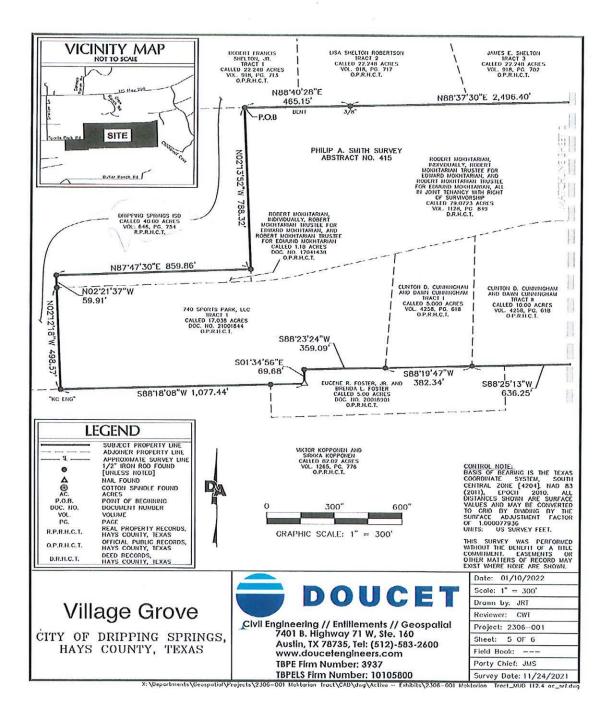


EXHIBIT B

Legal Description of the Land



112.4 Acre Tract Ilays County, Texas 74010 Highway 71 West, Suite 160 Austin, TX 78735 Office: 512.583.2600 Fax: 512.583.2601

Doucetenglaeers.com

D&A Job No. 2306-001 January 10, 2022

DESCRIPTION For a 112.4-Acre

BEING A 112.4-ACRE TRACT OUT OF THE C.H. MALOTT SURVEY, ABSTRACT NUMBER 693 AND THE PHILIP A. SMITH SURVEY, ABSTRACT NO. 415, HAYS COUNTY, TEXAS, SAID 112.4-ACRE TRACT BEING COMPRISED OF FIVE (5) TRACTS OF LAND: 1) A CALLED 79.0723-ACRE TRACT, DESCRIBED AS TRACT 1, CONVEYED TO ROBERT MOKHTARIAN, INDIVIDUALLY, ROBERT MOKHTARIAN TRUSTEE FOR EDWARD MOKHTARIAN, AND ROBERT MOKHTARIAN TRUSTEE FOR EDMUND MOKHTARIAN, ALL IN JOINT TENANCY WITH RIGHT OF SURVIVORSHIP, RECORDED IN VOLUME 1128, PAGE 849 OF THE DEED RECORDS OF HAYS COUNTY, TEXAS [D.R.H.C.T.], 2. A CALLED 1.18-ACRE TRACT, DESCRIBED AS TRACT 2, CONVEYED TO ROBERT MOKHTARIAN, INDIVIDUALLY, ROBERT MOKHTARIAN TRUSTEE FOR EDWARD MOKHTARIAN, AND ROBERT MOKHTARIAN TRUSTEE FOR EDMUND MOKHTARIAN, RECORDED IN INSTRUMENT NO. 17041438 OF THE OFFICIAL PUBLIC RECORDS OF HAYS COUNTY, TEXAS [O.P.R.H.C.T.], 3. A CALLED 17.038-ACRE TRACT, DESCRIBED AS TRACT 1, CONVEYED TO 740 SPORTS PARK, LLC, RECORDED IN DOCUMENT NO. 21001644, O.P.R.H.C.T., 4. A CALLED 5.000-ACRE TRACT, DESCRIBED AS TRACT 1, CONVEYED TO CLINTON D. CUNNINGHAM AND DAWN CUNNINGHAM, RECORDED IN VOLUME 4258, PAGE 618, O.P.R.H.C.T. AND 5. A CALLED 10.00-ACRE TRACT, DESCRIBED AS TRACT II, CONVEYED TO CLINTON D. CUNNINGHAM AND DAWN CUNNINGHAM, RECORDED IN VOLUME 4258, PAGE 618, O.P.R.H.C.T., SAID 112.4-ACRE TRACT BEING MORE PARTICULARLY DESCRIBED BY METES AND BOUNDS AS FOLLOWS:

BEGINNING at a 1/2-inch iron rod found for the northwest corner of said 79.0723-acre tract, same point for the northeast corner of a called 40.00-acre tract conveyed to Dripping Springs ISD, recorded in Volume 646, Page 754 of the Real Property Records of Hays County, Texas [R.P.R.H.C.T.], same point being in the south line of a called 22.248-acre tract, described as "Tract 1", conveyed to Robert Francis Shelton, Jr., recorded in Volume 918, Page 713, O.P.R.H.C.T. and for the northwest corner of the tract described herein;

THENCE with the north line of said 79.0723-acre tract, the following three (3) courses:

 N88°40'28"E, with the south line of said 22.248-acre tract, described as "Tract 1", and with the south line of a called 22.248-acre tract, described as "Tract 2", conveyed to Lisa Shelton Robertson, recorded in Volume 918, Page 717, O.P.R.H.C.T., for a distance of 465.15 feet to a 3/8-inch iron rod found for an angle corner in the tract described herein,

CONTINUED ON NEXT PAGE



- 2) N88°37'30"E, with the south line of said 22.248-acre tract, described as "Tract 2", with the south line of a called 22.248-acre tract, described as "Tract 3", conveyed to James E. Shelton, recorded in Volume 918, Page 702, O.P.R.H.C.T., with the south line of a called 22.248-acre tract, described as "Tract 4", conveyed to Poe Shelton, recorded in Volume 918, Page 706, O.P.R.H.C.T. and with the south line of a called 22.248-acre tract, described as "Tract 5", conveyed to Rebecca Shelton Burke, recorded in Volume 918, Page 710, O.P.R.H.C.T., for a distance of 2,496.40 feet to a 1/2-inch iron rod in a post found for the southeast corner of said 22.248-acre tract, described as "Tract 5", for the southwest corner of Lot 6A, The Preserve Phase One Subdivision, recorded in Volume 10, Page 153 of the Plat Records of Hays County, Texas [P.R.H.C.T.], being that same tract conveyed to Kenneth Davidson and Carol Davidson, recorded in Document No. 21008683, O.P.R.H.C.T., and
- 3) N77°21'46"E, with the south line of said Lot 6A and with the south line of Lot 7A, The Preserve Phase One Subdivision, being that same tract conveyed to Kenneth Davidson and Carol Davidson, recorded in Document No. 21008683, O.P.R.H.C.T., for a distance of 480.45 feet to a 1/2-inch iron rod found for the northeast corner of said 79.0723-acre tract, for the southeast corner of said Lot 7A, for the northwest corner of Lot 8A, The Preserve Phase One Subdivision, being that same tract conveyed to James L. Skiles and Spouse, Sheila K. Skiles, recorded in Volume 3771, Page 864, O.P.R.H.C.T. and for the northeast corner of the tract described herein;

THENCE with the east line of said 79.0723-acre tract, the following two (2) courses:

- S01°38'36"E, with the west line of said Lot 8A, with the west line of Lot 9A, The Preserve Phase One Subdivision, being that same tract conveyed to Daniel Foster, recorded in Volume 2691, Page 163, O.P.R.H.C.T. and with the west line of Lot 25A, Block A, The Preserve Phase Two Subdivision, recorded in Volume 10, Page 321, P.R.H.C.T., being that same tract conveyed to Kevin Rose and wife, Haley Rose, recorded in Document No. 18012163, O.P.R.H.C.T., for a distance of 1,049.59 feet to a 1/2-inch iron rod found for an angle point of the tract described herein, and
- 2) S01°15'12"E, with the west line of said Lot 25A and with the west line of Lot 26A, Block A, The Preserve Phase One Subdivision, being that same tract conveyed to Kristen L. Arnold and Richard C. Arnold, recorded in Document No. 19014013, O.P.R.H.C.T., for a distance of 312.49 feet to a nail found for the southeast corner of said 79.0723-acre tract, for the northeast corner of a called 82.02-acre tract, conveyed to Viktor Kopponen and Sirkka Kopponen, recorded in Volume 1265, Page 776, O.P.R.H.C.T. and for the southeast corner of the tract described herein;

THENCE S88°20'27"W, with the common line of said 79.0723-acre tract and said 82.02-acre tract, for a distance of 1,821.92 feet to a cotton spindle found for the southeast corner of a said 10.00-acre tract, for a southwest corner of said 79.0723-acre tract and for an angle point of the tract described herein;

CONTINUED ON NEXT PAGE

PAGE | 2 of 6



THENCE S88°25'13"W, with the south line of said 10.00-acre tract, partially along the north line of said 82.02acre tract and partially along the north line of a called 5.00-acre tract, conveyed to Eugene R. Foster, Jr. and Brenda L. Foster, recorded in Document No. 20018901, O.P.R.H.C.T., for a distance of 636.25 feet to a 1/2-inch iron rod found for the southwest corner of said 10.00-acre tract (Tract II), the southeast corner of said 5.000-acre tract (Tract I) and for an angle point of the tract described herein;

THENCE S88°19'47"W, with the common line of said 5.00-acre tract and said 5.000-acre tract, for a distance of 382.34 feet to a 1/2-inch iron rod found for the southwest corner of said 5.000-acre tract (Tract I), the southeast corner of said 17.038-acre tract and for an angle point of the tract described herein;

THENCE with the common line of said 17.038-acre tract and said 82.02-acre tract, the following three (3) courses:

- S88°23'24"W, for a distance of 359.09 feet to a 1/2-inch iron rod found for an interior ell corner of said 17.038-acre tract, for an angle corner of said 5.00-acre tract and for an angle point of the tract described herein,
- S01°34'56"E, for a distance of 69.68 feet to a calculated point for an angle corner of said 17.038-acre tract, for an angle corner of said 5.00-acre tract and for an angle corner of the tract described herein, and
- 3) S88°18'08"W, partially along the north line of said 82.02-acre tract, for a distance of 1,077.44 feet to a 1/2-inch iron rod with cap stamped "KC ENG" found for the southwest corner of said 17.038-acre tract, for the southeast corner of said 40.00-acre tract and for the southwest corner of the tract described herein;

THENCE N02°12'18"W, with the common line of said 40.00-acre tract and said 17.038-acre tract, for a distance of 498.57 feet to a 1/2-inch iron rod found for the northwest corner of said 17.038-acre tract, for the southwest corner of said 1.18-acre tract and for an angle point of the tract described herein;

THENCE with the common line of said 1.18-acre tract and said 40.00-acre tract, the following two (2) courses:

- N02°21'37"W, a distance of 59.91 feet to a 1/2-inch iron rod found for the northwest corner said 1.18acre tract, a southeast corner of said 40.00-acre tract and the northwest corner of the tract described herein, and
- N87°47'30"E, a distance of 859.86 feet to a 1/2-inch iron rod found for the northeast corner of said 1.18acre tract, a southeast corner of said 40.00-acre tract, in the west line of said 79.0723-acre tract and for an angle point of the tract described herein;

THENCE N02°13'52"W, with the common line of said 40.00-acre tract and 79.0723-acre tract, for a distance of 788.32 feet to the POINT OF BEGINNING of the tract described herein and containing 112.4-acres.

CONTINUED ON NEXT PAGE

PAGE | 3 of 6



Notes:

Basis of bearings is the Texas Coordinate System, South Central Zone [4204], NAD83 (2011), Epoch 2010. All distances are surface values and may be converted to grid by dividing by the surface adjustment factor of 1.000077936.

Units: U.S. Survey Feet.

I, Christopher W. Terry, Registered Professional Land Surveyor, hereby certify that this document was prepared under 22 tac §663.21, does not reflect the results of an on the ground survey, and is not to be used to convey or establish interests in real property except those rights and interests implied or established by the creation or reconfiguration of the boundary of the political subdivision for which it was prepared.

huns un

01/10/2022

Christopher W. Terry Registered Professional Land Surveyor Texas Registration No. 6649 Doucet & Associates Cterry@DoucetEngineers.com TBPELS Firm Registration No. 10105800 Date



PAGE | 4 of 6

EXHIBIT C *Map of the Connection Point*

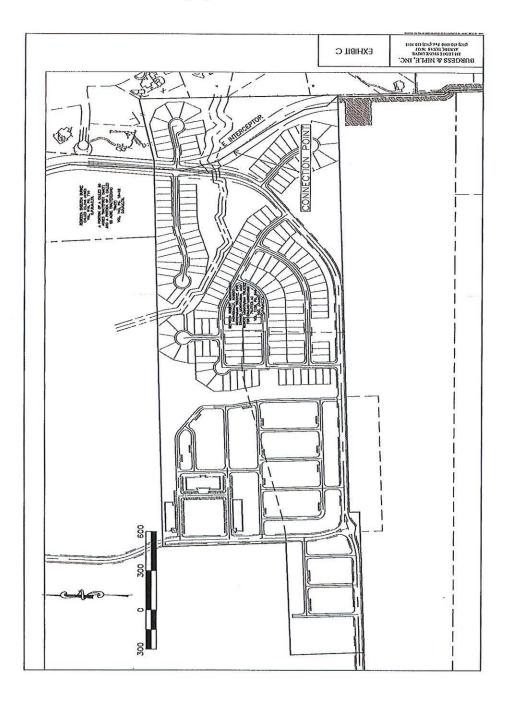


EXHIBIT D

Form of Easement

FORM OF EASEMENT

NOTICE OF CONFIDENTIALITY RIGHTS: IF YOU ARE A NATURAL PERSON, YOU MAY REMOVE OR STRIKE ANY OR ALL OF THE FOLLOWING INFORMATION FROM THIS INSTRUMENT BEFORE IT IS FILED FOR RECORD IN THE PUBLIC RECORDS: YOUR SOCIAL SECURITY NUMBER OR YOUR DRIVER'S LICENSE NUMBER.

<u>SANITARY SEWER EASEM</u> (CORPORATE)	ENT
Date:	
Grantor:	, a Texas
Grantor's Address:	
Grantee:	CITY OF DRIPPING SPRINGS, TEXAS , a General Law municipality situated in Hays County, Texas
Grantee's Address:	P.O. Box 384 511 Mercer Street Dripping Springs, Hays County, Texas 78620
Property:	An exclusive easement and right-of-way in, upon, over, under, along, through, and across the parcel of real property of Grantor ("Easement"), said Easement consisting of approximately acres, more or less, being feet in width and more particularly described on Exhibit "A" , attached hereto and incorporated herein by reference ("Easement Tract").
Consideration:	Ten Dollars (\$10.00) and other good and valuable consideration paid to Grantor for which no lien either express or implied is retained
Permitted Encumbrances:	None
GRANT OF EASEMENT:	

______, a Texas ______ ("Grantor"), for the sum of Ten and No/100 Dollars (\$10.00) and other good and valuable consideration, the receipt and sufficiency of which are hereby acknowledged and confessed, does hereby GRANT, SELL AND CONVEY unto **THE CITY OF DRIPPING SPRINGS, TEXAS**, a General Law municipality located in Hays County, Texas ("Grantee") the Easement in, upon, over, under, along, through, and across the Easement Tract TO HAVE AND TO HOLD the same perpetually to Grantee and its successors and assigns, together with the right and privilege at any and all times to enter the Easement Tract with full rights of ingress and egress from the adjoining property of Grantor, or any part thereof, for the purpose of construction, operation, maintenance,

replacement, upgrade, and repair of the improvements which are constructed and installed therein or thereon under the terms of this Easement.

Grantor, on behalf of Grantor and its successors and assigns, does hereby covenant and agree to WARRANT AND FOREVER DEFEND title to the Easement herein granted on the Easement Tract, unto Grantee, its successors and assigns, against every person whomsoever lawfully claiming or to claim the same.

CHARACTER OF EASEMENT:

The Easement granted herein is "in gross," in that there is no "Benefitted Property." Nevertheless, the Easement rights herein granted shall pass to Grantee's successors and assigns, subject to all of the Terms hereof. The Easement rights of use granted herein are irrevocable. The Easement is for the benefit of Grantee.

PURPOSE OF EASEMENT:

The Easement shall be used by Grantee for public sanitary sewer purposes, including placement, construction, installation, replacement, repair, maintenance, upgrade, relocation, removal, and operation of public sanitary sewer pipelines and related appurtenances, or making connections thereto ("Facilities"). The Easement shall also be used by Grantee for the purpose of providing access for the operation, repair, maintenance, replacement and expansion of the Facilities.

Upon completion of construction, Grantee agrees to restore the surface of the Easement Tract as follows: remove any construction debris or other material remaining on the site after construction, remove any disturbed rock, roots, and soil, remove any temporary barriers, remove any temporary access roads and drainage facilities, revegetate disturbed vegetated areas, and restore roadway surfaces to existing or better condition, unless requested otherwise by Grantor.

DURATION OF EASEMENT:

The Easement shall be perpetual. Grantor hereby binds Grantor and Grantor's successors and assigns, to warrant and forever defend the Easement on the Easement Tract unto Grantee, its successors and assigns, against any person whomsoever lawfully claiming.

GRANTOR USE:

Grantor hereby retains surface use of the Easement Tract and the right to plant and maintain ground cover and grasses only. Grantor relinquishes the authority for planting or cultivation of bushes, trees or other living matter, and building and maintaining any structures within the Easement Tract, and acknowledges that such uses are specifically prohibited. Grantor grants to Grantee the right to remove any living material or structures located within the Easement Tract, without Grantor recourse, to prevent interference with the operation or repairs to Grantee's facilities or use within the Easement Tract.

In witness whereof, this instrument is executed this ____ day of _____, 20__.

GRANTOR:

		Ву:
		Title:
STATE OF TEXAS COUNTY OF HAYS §	§ §	CORPORATE ACKNOWLEDGMENT
This instrument was acknowledged before 20, by,	ore me, th a Texas	ne undersigned authority, this day of,
		Notary Public In and For The State of Texas
		My Commission expires:
AFTER RECORDING RETURN TO:		
City Secretary City of Dripping Springs		

City of Dripping Springs P.O. Box 384 Dripping Springs, Texas 78620

FORM OF EASEMENT

EXHIBIT "A"

EASEMENT TRACT

City of Dripping Springs Document No. DPWWA06212022

EXHBIT E

Burke Easement

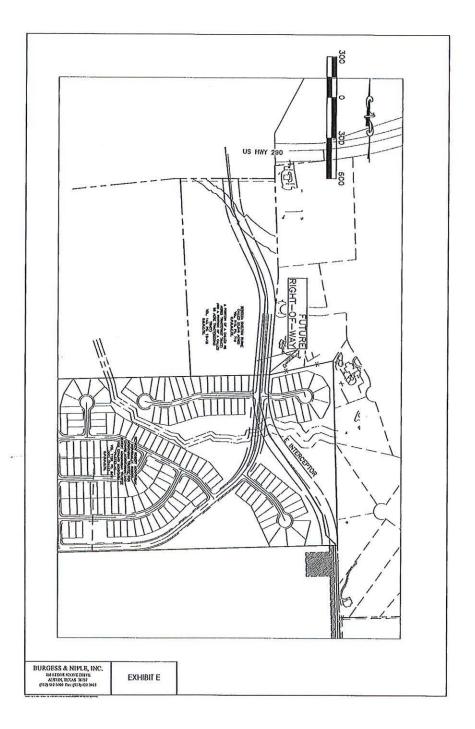


EXHIBIT F

Temporary Staging Area

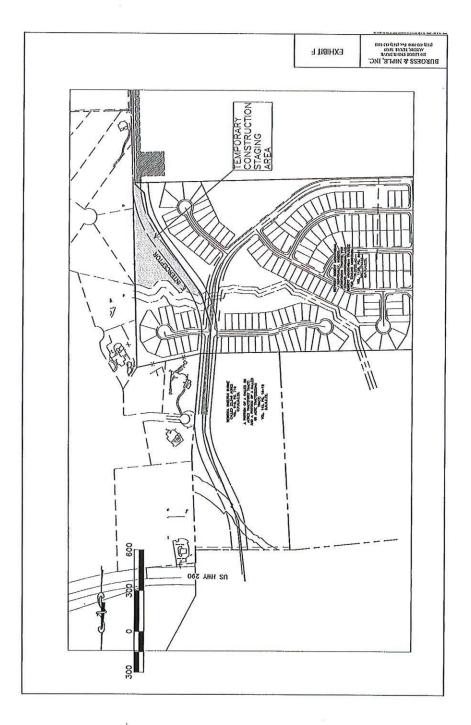


EXHIBIT G

City Wastewater Close-Out List

PROJECT CLOSEOUT CHECKLIST

The following is a list of items needed for the City and DSWSC records and to be completed as a condition of final acceptance:

- □ TCEQ Water and Wastewater Approval Letters.
- □ Provide executed warranty bonds.
- □ Provide final completion letter to the City and DSWSC when all Items are complete with maintenance bonds as appropriate.
- □ Provide proof to the City and DSWSC that notification was made to TCEQ Water Supply Division, Wastewater Permits, and Regional office that construction is substantially complete in accordance with the approved project, the rules of the TCEQ, and any change orders filed with the TCEQ.
- □ Provide approved operation and maintenance manuals (2 Hard copies and PDF).
- \Box Verify that all fees are up to date.
- □ Provide as-built CAD files (3D design files) and PDFs. Do this after as-builts are approved.
- □ Provide PDF of recorded plat.
- □ Conveyance of facilities for the wastewater/water lines located in recorded easements.
- □ Provide legal descriptions (listing of lot block and recording information) for open space lots and easements to be deeded to the City and/DSWSC.

CERTIFICATE OF INTERESTED PARTIES

FORM 1295

1 of 1

							1011	
Complete Nos. 1 - 4 and 6 if there are interested parties.					OFFICE USE ONLY			
1	Complete Nos. 1, 2, 3, 5, and 6 if there are no interested parties.						OF FILING	
1	Name of business entity filing form, and the city, state and country of the business entity's place of business.				Certificate Number: 2022-937604			
	Dripping Springs Partners, LLC							
2	Austin, TX United States	the contract	for which the form		Date Filed: 09/23/2022			
2	2 Name of governmental entity or state agency that is a party to the contract for which the form is being filed.							
	City of Dripping Springs				Date Acknowledged:			
3	Provide the identification number used by the governmental entity or state agency to track or identify the contract, and provide a description of the services, goods, or other property to be provided under the contract.							
	DPWWA06212022							
	Wastewater Agreement							
4					Nature of interest			
	Name of Interested Party	City, State, Country (place of busin					oplicable) Intermediary	
S	crivener, Matthew	Austin.	TX United States	5			Internetiary	
				-				
		-						
5	Check only if there is NO Interested Party.							
6								
	My name is Matthew Scrivener				inth in	6 22 197	8	
			, and m	ly date of b	irun is			
	My address is 7401B Hwy71 West	,	Austin		X,		USA	
	(street)		(city)	(sta	te)	(zip code)	(country)	
	I declare under penalty of perjury that the foregoing is true and corre	ect.						
	Executed inCour	nty, State of	Texas	_, on the	23_ _{day}	of Septemb	er _{, 20} _22	
		-		_	,	(month)	(year)	
			Mani					
		Signatur	e of authorized age (Declar		acting bu	usiness entity		

CERTIFICATE OF INTERESTED PARTIES

FORM 1295

1 of 1

					1011			
	Complete Nos. 1 - 4 and 6 if there are interested parties. Complete Nos. 1, 2, 3, 5, and 6 if there are no interested parties.	OFFICE USE ONLY CERTIFICATION OF FILING						
1	Name of business entity filing form, and the city, state and count of business.	business entity filing form, and the city, state and country of the business entity's place						
	Dripping Springs Partners, LLC		2022	2-937604				
	Austin, TX United States			Filed:				
2	Name of governmental entity or state agency that is a party to the being filed.	governmental entity or state agency that is a party to the contract for which the form is			09/23/2022			
	City of Dripping Springs		Date	Acknowledged:				
				8/2022				
3	Provide the identification number used by the governmental enti description of the services, goods, or other property to be provide		y the c	ontract, and prov	vide a			
	DPWWA06212022							
	Wastewater Agreement							
				Nature of	interest			
4	Name of Interested Party	City, State, Country (place of busin		(check ap				
				Controlling	Intermediary			
Sc	rivener, Matthew	Austin, TX United States		х				
	Check only if there is NO Interested Party.							
-	UNSWORN DECLARATION							
	name is, and my date of birth is							
	My address is(street)	,, ,,	, tate)	(zip code)	, (country)			
	I declare under penalty of perjury that the foregoing is true and correc	t.						
	Evented in	· State of		day of	20			
	Executed inCounty	י, סומופ טו, on the		day of(month)	, 20 (year)			
	Signature of authorized agent of contracting business entity (Declarant)							