CITY OF DRIPPING SPRINGS

CONTENTS

Key Map Existing Sign Type Inventory Existing Signage Inventory by Park Proposed Signage Designs Proposed Signage Locations by Park Appendix: Existing Sign Inventory Photo Array







Park Signage Design Development Package

December 2021

CLIENT City of Dripping Springs 511 Mercer Street Dripping Springs, Texas 78620

DESIGN TEAM Studio16:19 305 W. Liberty Ave, Suite 100 Round Rock, TX 78664



Dripping Springs Key Map (North)



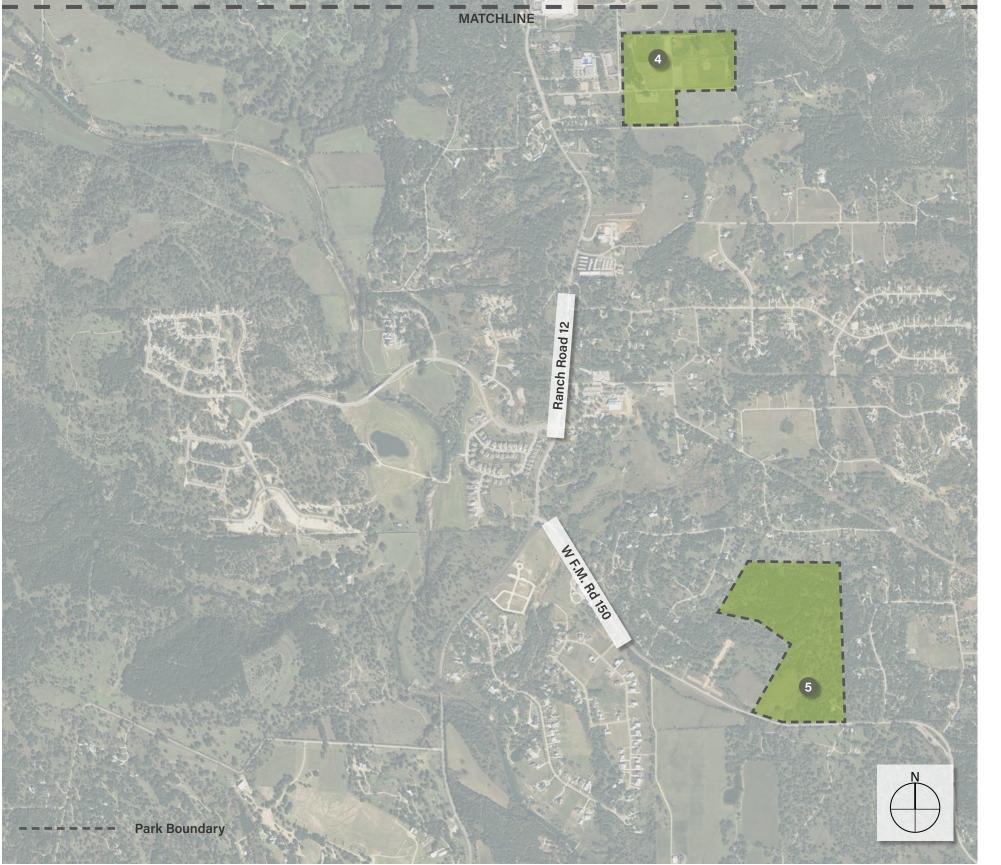







Disclaimer: This document represents design progress and its provision, either electronic or hard copy, is to communicate design intent only. Original and published work may not be duplicated, used, or disclosed without the written consent of Studio16:19.









Dripping Springs Key Map (South)





Disclaimer: This document represents design progress and its provision, either electronic or hard copy, is to communicate design intent only. Original and published work may not be duplicated, used, or disclosed without the written consent of Studio16:19.









PARK RULES/INFO/MISC. SIGNS (12)















Existing Sign Type Inventory - All Parks (Quantity)















Disclaimer:

This document represents design progress and its provision, either electronic or hard copy, is to communicate design intent only. Original and published work may not be duplicated, used, or disclosed without the written consent of Studio16:19.









TRAIL MARKER (1)

Dripping Springs Ranch Park - Existing Signage Inventory (Quantity)



Disclaimer: This document represents design progress and its provision, either electronic or hard copy, is to communicate design intent only. Original and published work may not be duplicated, used, or disclosed without the written consent of Studio16:19.







Founders Memorial Park - Existing Signage Inventory (Quantity)



ENTRANCE MONUMENT SIGN (1)





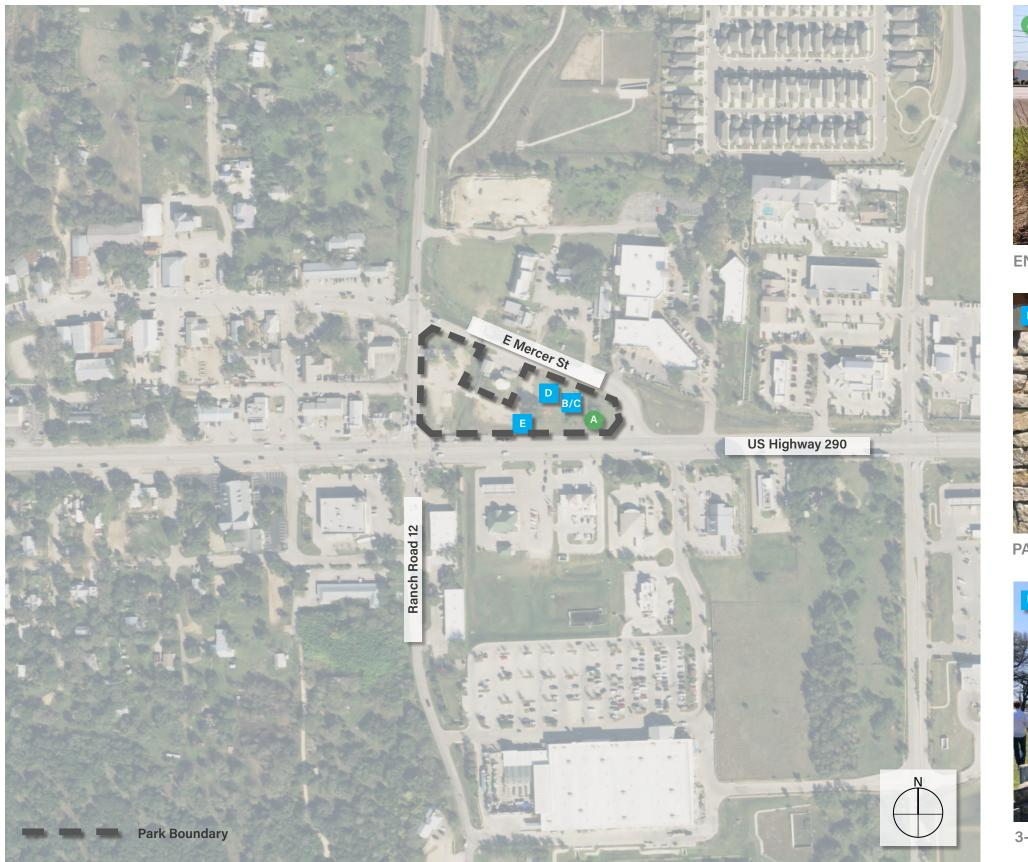
PARK RULES/INFO SIGN (3)






Disclaimer: This document represents design progress and its provision, either electronic or hard copy, is to communicate design intent only. Original and published work may not be duplicated, used, or disclosed without the written consent of Studio16:19.







PARK RULES/INFO SIGN (3)



3-SIDED BANNER SIGN (1)

Veterans Memorial Park - Existing Signage Inventory (Quantity)









Disclaimer: This document represents design progress and its provision, either electronic or hard copy, is to communicate design intent only. Original and published work may not be duplicated, used, or disclosed without the written consent of Studio16:19.







INFO KIOSK (1)



Sports & Recreation Park - Existing Signage Inventory (Quantity)





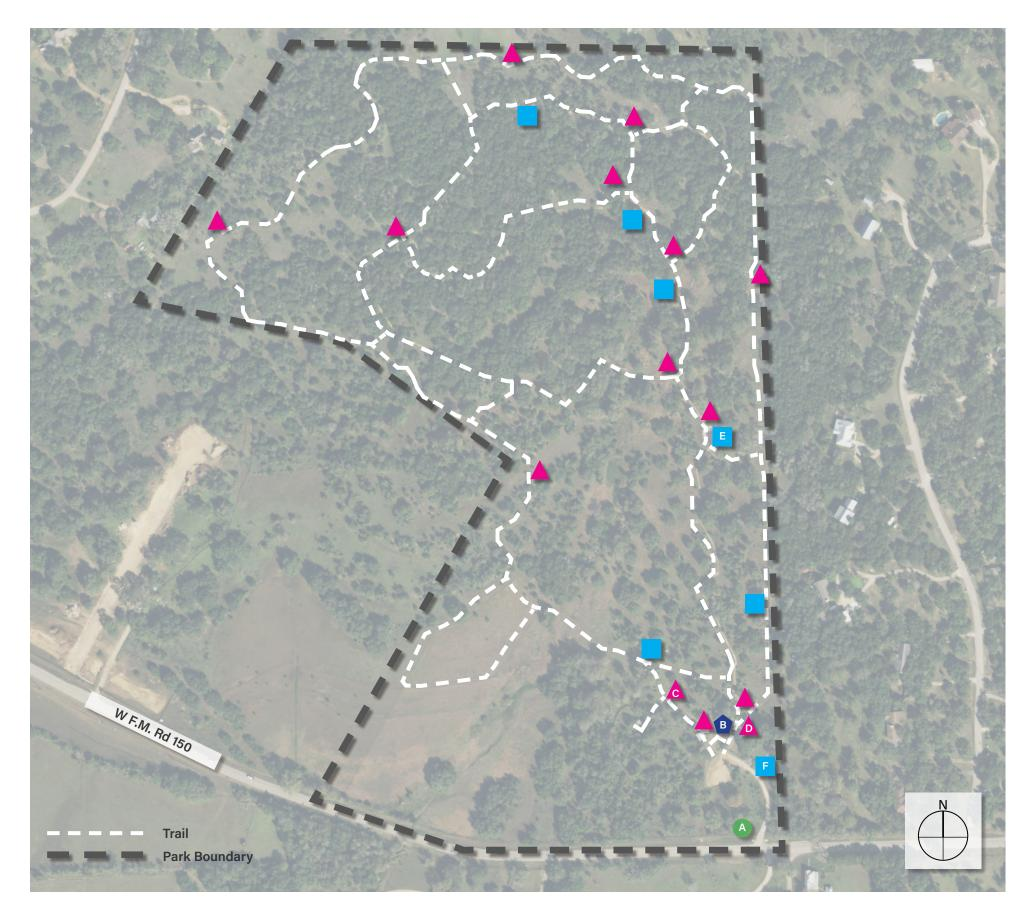


TRAIL MARKERS (3)



Disclaimer: This document represents design progress and its provision, either electronic or hard copy, is to communicate design intent only. Original and published work may not be duplicated, used, or disclosed without the written consent of Studio16:19.







TRAIL MARKERS (14)



PARK RULES/INFO SIGN (7)

Charro Ranch Park - Existing Signage Inventory (Quantity)







INFO KIOSK (1)





Disclaimer: This document represents design progress and its provision, either electronic or hard copy, is to communicate design intent only. Original and published work may not be duplicated, used, or disclosed without the written consent of Studio16:19.



















Inspirational Design Images









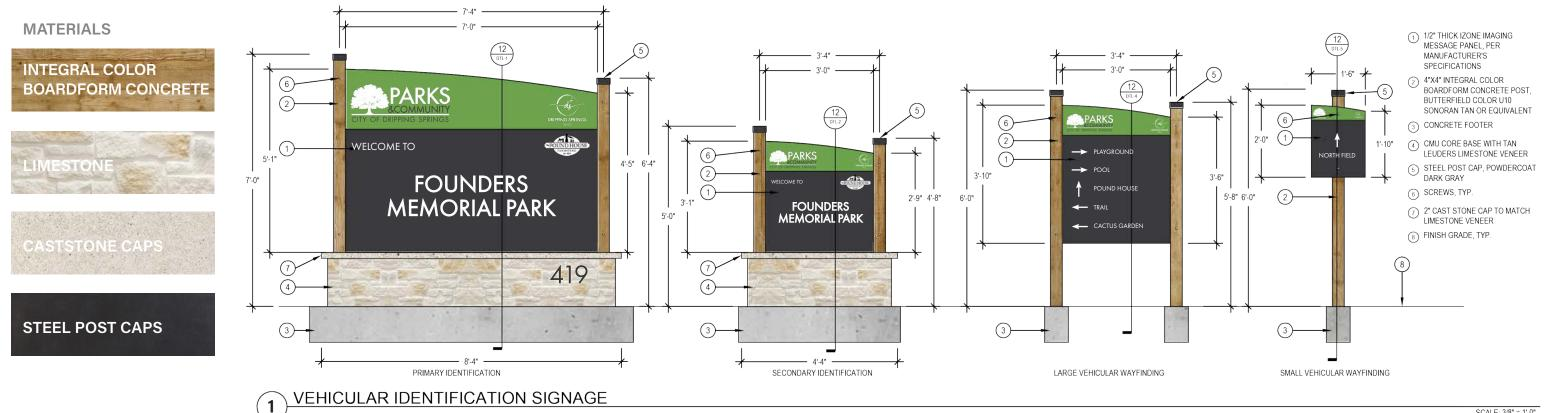






Disclaimer: This document represents design progress and its provision, either electronic or hard copy, is to communicate design intent only. Original and published work may not be duplicated, used, or disclosed without the written consent of Studio16:19.





IZONE PANEL COLORS



Rustic-Modern Sign Design

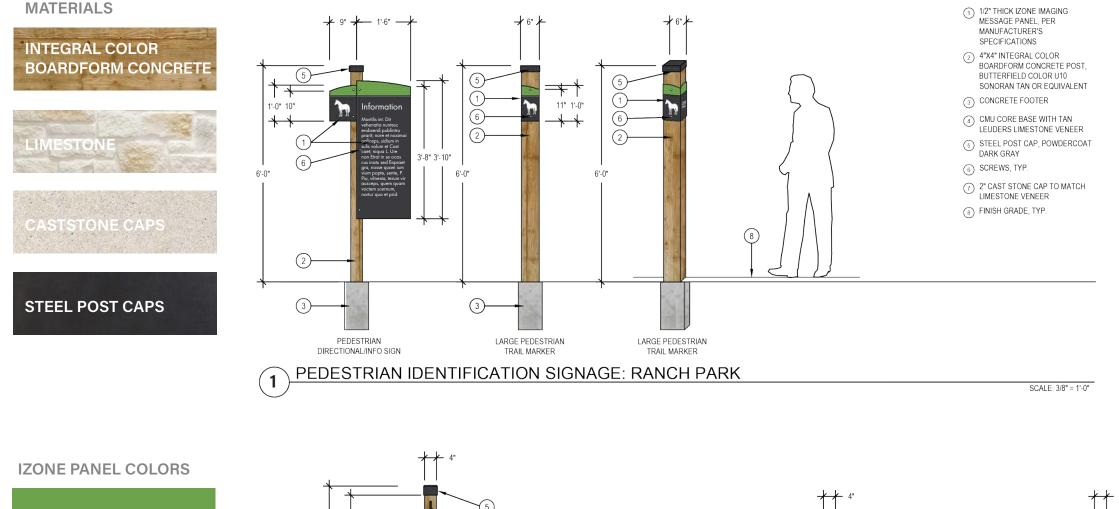


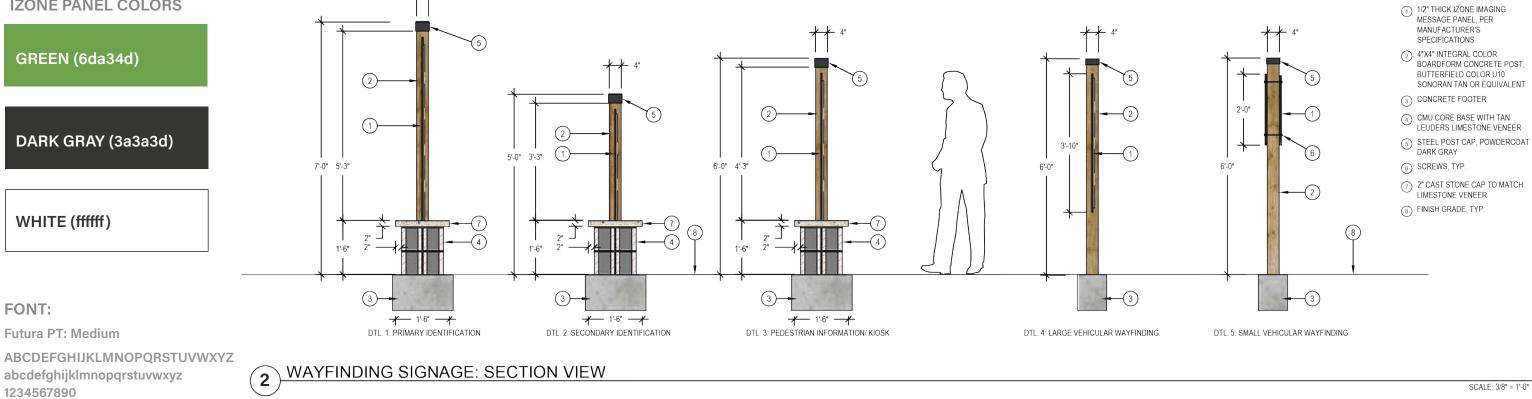
SCALE: 3/8" = 1'-0"

only. Original and published work may not be duplicated, used, or disclosed without the written consent of Studio16:19.







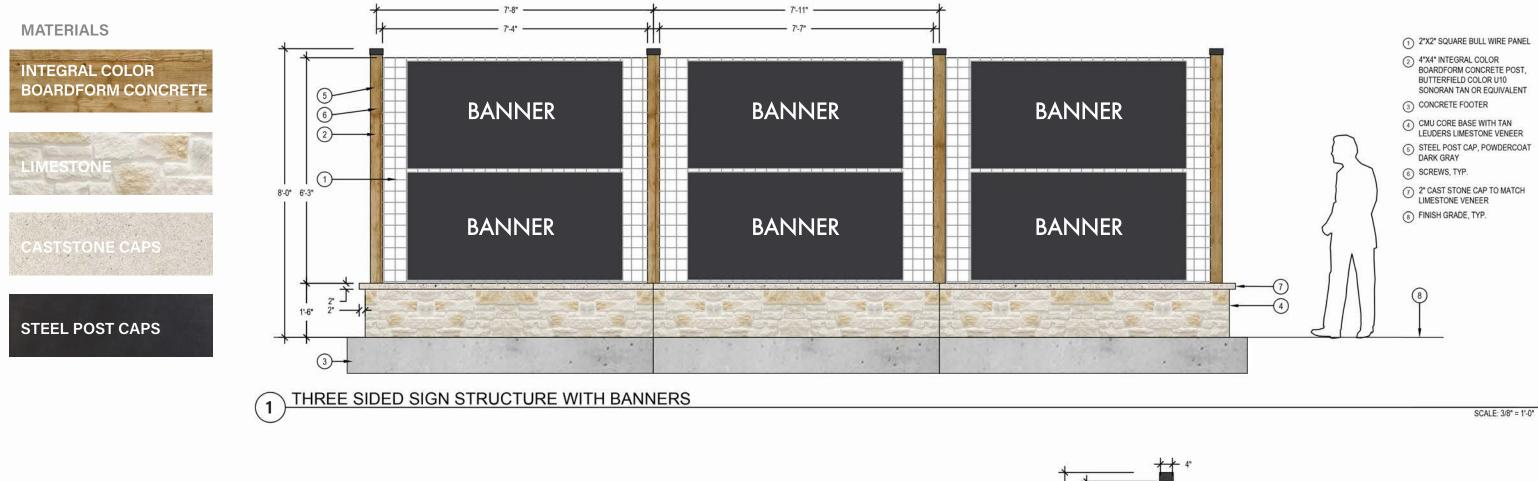


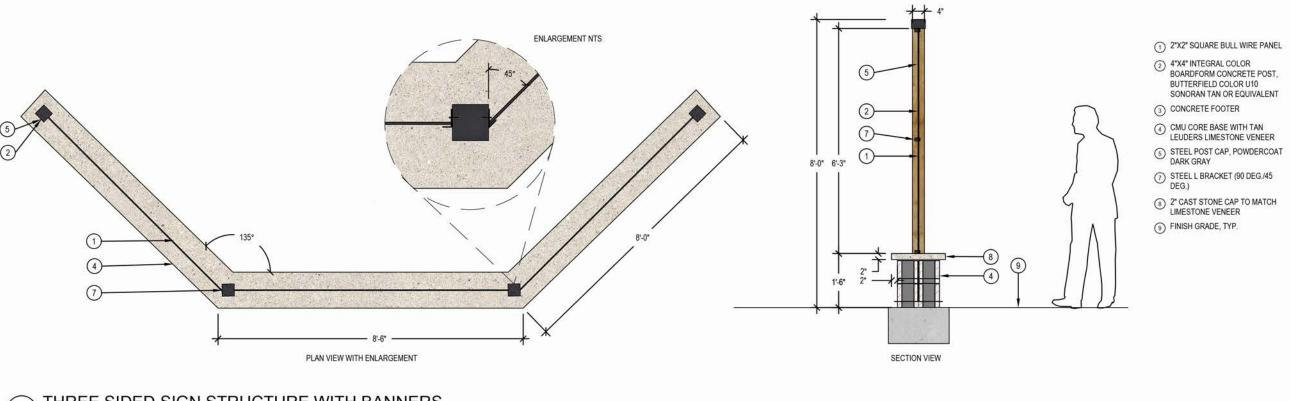
Rustic-Modern Sign Design



Disclaimer: This document represents design progress and its provision, either electronic or hard copy, is to communicate design intent only. Original and published work may not be duplicated, used, or disclosed without the written consent of Studio16:19.







THREE SIDED SIGN STRUCTURE WITH BANNERS (2)

Veterans Memorial Park Specialty Event Sign



SCALE: 3/8" = 1'-0"

Disclaimer: This document represents design progress and its provision, either electronic or hard copy, is to communicate design intent only. Original and published work may not be duplicated, used, or disclosed without the written consent of Studio16:19.





Dripping Springs Ranch Park - Proposed Signage Locations (Quantity)



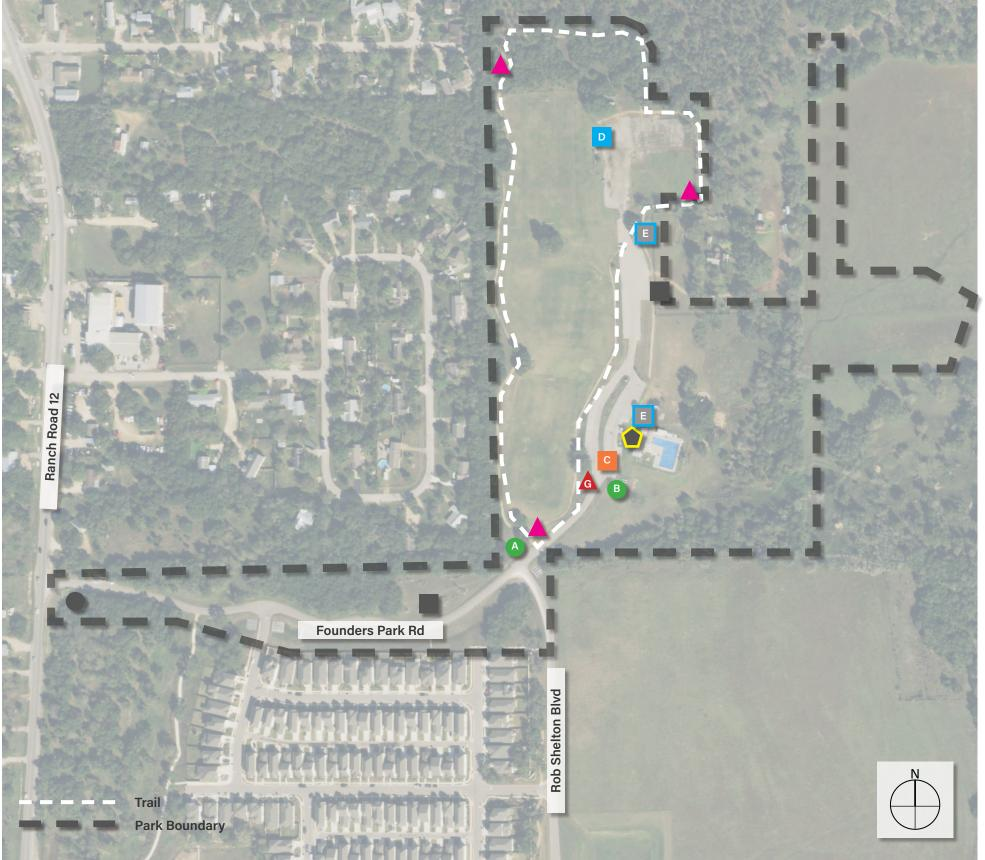
A. Ranch Park Wayfinding

Proposed Vehicular Wayfinding Sign (1)

Existing Signs to Remain (2)

Disclaimer: This document represents design progress and its provision, either electronic or hard copy, is to communicate design intent only. Original and published work may not be duplicated, used, or disclosed without the written consent of Studio16:19.





- South Field
- Cactus Garden

Proposed Park Rules/Info Sign (1)

Trail Map

Replacement Park Rules/Info Sign (2)

- E. Park Rules
- F. Park Rules

Proposed Pedestrian Wayfinding Sign (1) G. Trailhead Cactus Garden

Founders Memorial Park - Proposed Signage Locations (Quantity)



Proposed Vehicular Monument Sign (2)

- Α.
- Β.

Primary Identification Secondary Identification

Proposed Vehicular Wayfinding Sign (1)

- C. Pool/Pavilion
 - Playground
 - **Historical House**
 - North/Middle Field

D. Historical House Info/Visit Times

Park Info/Events

Proposed Mile Marker (3)

Existing Signs to Remain (3)

Existing Sign/Kiosk to be Replaced (1)

Disclaimer This document represents design progress and its provision either electronic or hard copy, is to communicate design intent only. Original and published work may not be duplicated, or disclosed without the written consent of Studio16:1





Veterans Memorial Park - Proposed Signage Locations (Quantity)



Proposed Pedestrian Wayfinding Sign (2)

A. Veterans Park Wayfinding

3-Sided Sign Structure with Banners (1)

B. City Events & Advertisements

Existing Signs to Remain (3)

Disclaimer: This document represents design progress and its provision, either electronic or hard copy, is to communicate design intent only. Original and published work may not be duplicated, used, or disclosed without the written consent of Studio16:19.





Sports & Recreation Park - Proposed Signage Locations (Quantity)



Replacement Vehicular Monument Sign (1)

Proposed Vehicular Wayfinding Sign (2)

- B. Playground

Proposed Park Rules/Info Sign (1)

D. Park Rules

C.

Replacement Park Rules/Info Sign (2)

- E. Park Rules
- F. Park Rules

Proposed Pedestrian Wayfinding Sign (1)

- G. BBQ Grills

A. Primary identification

Basketball/Volleyball Courts Soccer Fields #1-5 Soccer Fields #6-7 Baseball/Softball Fields Baseball/Softball Fields Adult Softball Fields #1-2

Soccer Fields Wayfinding

Park Info/Events

Concession Stand Baseball/Softball Fields

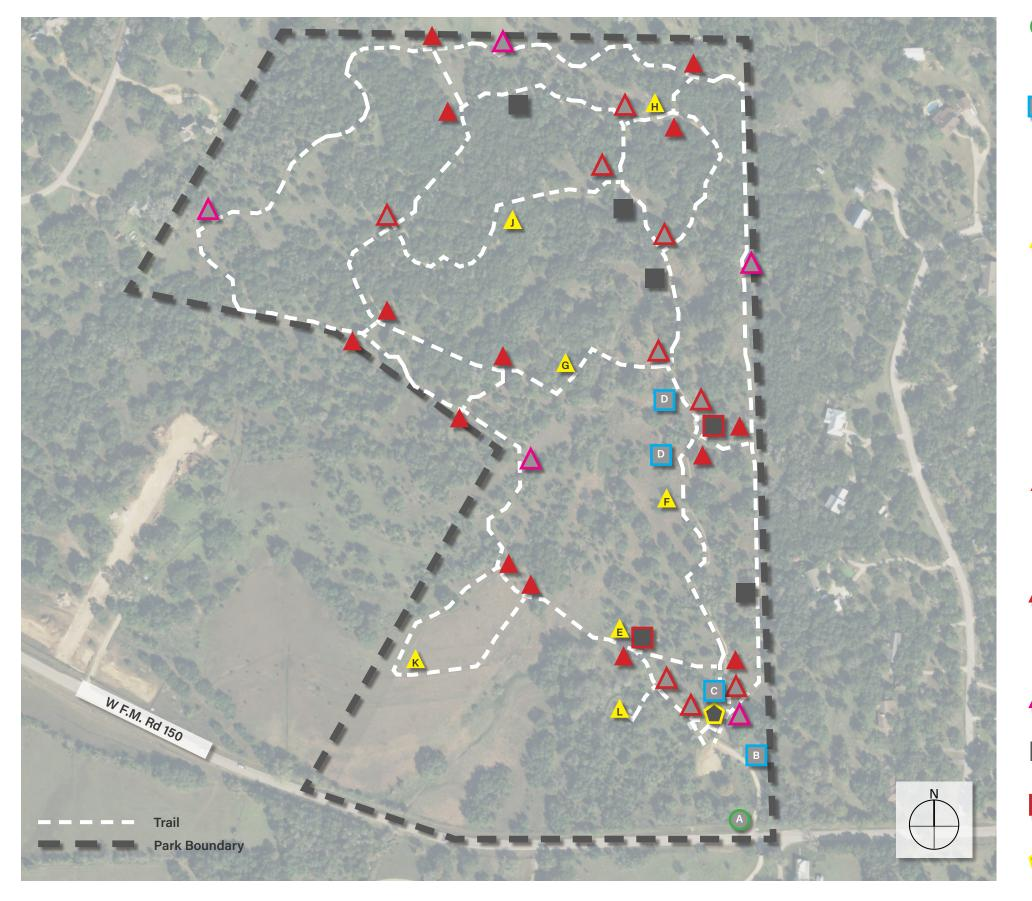
Replacement Mile Marker (3)

Existing Sign to Remain (1)

Existing Sign/Kiosk to be Replaced (1)

Disclaimer: This document represents design progress and its provision either electronic or hard copy, is to communicate design intent only. Original and published work may not be duplicated, disclosed without the written consent of Studio16:1





Charro Ranch Park - Proposed Signage Locations (Quantity)



Replacement Vehicular Monument Sign (1)

A. Primary identification

Replacement Park Rules/Info Sign (4)

- Β.
- C.
- D.

Interpretive Trail Marker (7)

- Ε.
- G.
- Η.
- K.

Ex. Nature Trail

Ex. Map/Nature Trail

Park Rules & Parking Info Park Info/Events Solstice Circle Info Sign

(Cross Country Trail) Chimney Swift Trail Sign (Nature Trail) Grassland Interpretive Trail Sign (Nature Trail) Wetland Interpretive Trail Sign (Peace Trail) Peace Monument Trail Sign (Woodland Trail) Forest Interpretive Trail Sign (Prairie Trail) Prairie Interpretive Trail Sign (Bird Watching Trail) Bird Watching Trail Sign

Proposed Pedestrian Wayfinding Sign (14)

Cross Country Trail

Replacement Pedestrian Wayfinding Sign (9)

Peace/Woodland Trail

Replacement Mile Marker (5)

Existing Signs to Remain (4)

Existing Signs to be Removed (2)

Existing Sign/Kiosk to be Replaced (1)

Disclaimer This document represents design progress either electronic or hard copy, is to communicate design intent only. Original and published work may not be duplicated disclosed without the written consent of





CHARRO RANCH ENTRANCE MONUMENT SIGN



CHARRO RANCH INFO KIOSK



CHARRO RANCH INFO SIGNS



CHARRO RANCH SOLSTICE CIRCLE INFO SIGN



CHARRO RANCH BLACKJACK OAK INFO SIGN



POST OAK INFO SIGN





CHARRO RANCH TX PERSIMMON INFO SIGN



CHARRO RANCH TRAIL SIGN



CHARRO RANCH W. CHINABERRY INFO SIGN



CHARRO RANCH TRAIL SIGN



CHARRO RANCH TRAIL SIGN

CHARRO RANCH TRAIL SIGN

Appendix: Sign Inventory Photo Array for Reference



CHARRO RANCH CHIMNEY SWIFT INFO SIGN



CHARRO RANCH BIRD VIEW TRAIL SIGN



CHARRO RANCH TRAIL SIGN

Disclaimer: This document represents design progress and its provision, either electronic or hard copy, is to communicate design intent only. Original and published work may not be duplicated, used, or disclosed without the written consent of Studio16:19.





CHARRO RANCH TRAIL SIGN



CHARRO RANCH TRAIL SIGN



CHARRO RANCH MILE MARKER 0.00



CHARRO RANCH MILE MARKER 0.25



CHARRO RANCH MILE MARKER 0.75



SPORTS & REC. PARK INFO MONUMENT (TO REMAIN)



CHARRO RANCH MILE MARKER 1.00



SPORTS & REC. PARK MILE MARKER 0.00



SPORTS & REC. PARK ENTRANCE MONUMENT SIGN



SPORTS & REC. PARK MILE MARKER 0.25



SPORTS & REC. PARK INFO KIOSK



SPORTS & REC. PARK MILE MARKER 0.25

Appendix: Sign Inventory Photo Array for Reference





CHARRO RANCH MILE MARKER 0.50



SPORTS & REC. PARK INFO SIGN



VETERANS PARK ENTRANCE MONUMENT SIGN

Disclaimer: This document represents design progress and its provision, either electronic or hard copy, is to communicate design intent only. Original and published work may not be duplicated, used, or disclosed without the written consent of Studio16:19.





VETERANS PARK INFO SIGN (TO REMAIN)



VETERANS PARK INFO SIGN (TO REMAIN)



VETERANS PARK INFO SIGN (TO REMAIN)



FOUNDERS PARK ENTRANCE MONUMENT SIGN (TO REMAIN)



FOUNDERS PARK INFO SIGN



FOUNDERS PARK INFO MONUMENT (TO REMAIN)



FOUNDERS PARK INFO MONUMENT (TO REMAIN)



RANCH PARK ENTRANCE MONUMENT SIGN (TO REMAIN)

Appendix: Sign Inventory Photo Array for Reference





FOUNDERS PARK INFO KIOSK



RANCH PARK TRAIL SIGN

Disclaimer: This document represents design progress and its provision, either electronic or hard copy, is to communicate design intent only. Original and published work may not be duplicated, used, or disclosed without the written consent of Studio16:19.

